## BOARD BOOK OF November 10, 2022



Leo Vasquez III, Chair Kenny Marchant, Vice-Chair Ajay Thomas, Member Brandon Batch, Member Anna Maria Farias, Member

## Texas Department of Housing and Community Affairs PROGRAMMATIC IMPACT

Fiscal Year 2022 Reporting Period (9/1/2021 – 8/31/2022)

#### **Owner Financing and Down Payment**

- 30-year, fixed interest rate mortgage loans
- Mortgage credit certificates
- Down payment, closing cost assistance
- Homebuyer education

#### Programs:

Single Family Homeownership

Expended Funds: \$1,717,482,979

Total Households Served: 7,835

#### **Multifamily New Construction**

Affordable rental units financed and developed

#### Programs:

- 9% Housing Tax Credits (HTC)
- 4% Housing Tax Credits (HTC)
- Multifamily Bonds
- Multifamily Direct Loan Program\*

Expended Funds: \$85,862,149
Total Households Served: 8.362

#### **Multifamily Rehab Construction**

Affordable rental units financed and rehabilitated

#### Programs:

- 9% Housing Tax Credits (HTC)
- 4% Housing Tax Credits (HTC)
- Multifamily Bonds

Expended Funds: \$130,482,633

Total Households Served: 4.225

#### **Owner Rehabilitation Assistance**

- Home rehabilitation, reconstruction
- Manufactured housing unit replacement
- Accessibility modifications e.g., ramp, grab bar installation

#### Programs:

- Homeowner Reconstruction Assistance Program (HRA)\*
- Amy Young Barrier Removal Program

Expended Funds: \$8,171,539

Total Households Served: 104

#### **Single Family Development**

- Single family development, reconstruction, rehabilitation
- NSP, Do-it-yourself, "sweat equity" construction (bootstrap), rehabilitation, Contract for Deed refinance

#### Programs:

- Single Family Development Program (SFD)\*
- Contract for Deed (CFD)

Expended Funds: \$1,633,500

Total Households Served: 33

#### **Energy Related Assistance**

- Utility bill payment assistance
- Energy consumption education
- Weatherization for energy efficiency

#### Programs:

- Comprehensive Energy Assistance Program (CEAP)
- Weatherization Assistance Program (WAP)

Expended CEAP Funds: \$298,315,681 Total Households Served: 225,506

#### **Homelessness Services**

- Shelter building rehabilitation, conversion, operations
- Essential services e.g., health services, transportation, job training, employment services

#### Programs:

- Emergency Solutions Grant Program (ESG)
- Homeless Housing and Services Program (HHSP)

Expended Funds: \$55,595,818
Total Individuals Served: 51,434

#### **Supportive Services**

Provides administrative support for essential services for low income individuals through Community Action Agencies

#### Program:

Community Services Block Grant Program (CSBG)

Expended Funds: \$40,489,171 Total Individuals Served: 426,412

#### **Rental Assistance**

- Short, long term rent payment help
- Assistance linked with services, Transitional assistance
- Security, utility deposits

#### **Programs:**

- Tenant-Based Rental Assistance (TBRA)\*
- Section 8 Housing Choice Vouchers
- Section 811

Expended Funds: \$14,331,454 Total Households Served: 4,294

Total Expended Funds: \$2,373,073,932 Total Households Served: 728,205

All FY2022 data as reported in TDHCA's 2022 performance measures.

Note: Some households may have been served by more than one TDHCA program. For some programs, allocation is used as a proxy for expenditures. Because of timing of funds request, the funds expended for the quarter may be readjusted substantially by year end.

<sup>\*</sup> Administered through the federally funded HOME Investment Partnerships Program

<sup>\*\*</sup>TBRA Funds are reported on an annual basis and are not included in the rental assistance total

## TEXAS DEPARTMENT OF HOUSING AND COMMUNITY AFFAIRS GOVERNING BOARD MEETING

#### A G E N D A 10:00 AM November 10, 2022

#### Capitol Extension, Hearing Room E2.030 1100 Congress Ave Austin, Texas 78701

CALL TO ORDER
ROLL CALL
CERTIFICATION OF QUORUM

Leo Vasquez, Chair

Pledge of Allegiance - I pledge allegiance to the flag of the United States of America, and to the republic for which it stands, one nation under God, indivisible, with liberty and justice for all.

Texas Allegiance - Honor the Texas flag; I pledge allegiance to thee, Texas, one state under God, one and indivisible.

#### **CONSENT AGENDA**

Items on the Consent Agenda may be removed at the request of any Board member and considered at another appropriate time on this agenda. Placement on the Consent Agenda does not limit the possibility of any presentation, discussion or approval at this meeting. Under no circumstances does the Consent Agenda alter any requirements under Chapter 551 of the Tex. Gov't Code, Texas Open Meetings Act. Action may be taken on any item on this agenda, regardless of how designated.

### ITEM 1: APPROVAL OF THE FOLLOWING ITEMS PRESENTED IN THE BOARD MATERIALS: EXECUTIVE

a) Presentation, discussion, and possible action on the Board meeting minutes summary for October 13, 2022

Beau Eccles Board Secretary

#### **COMMUNITY AFFAIRS**

b) Presentation, Discussion, and Possible Action on the 2023 Section 8 Payment Standards for the Housing Choice Voucher Program (HCVP)

Michael De Young Director of Community Affairs

#### ASSET MANAGEMENT

c) Presentation, discussion, and possible action regarding a Material Amendment to the Housing Tax Credit Application

Rosalio Banuelos Director of Asset Management

19330	Avanti Legacy at Emerald Point	McAllen
19331	Avanti at Emerald Point	McAllen
21608	Fiji Lofts	Dallas

d) Presentation, discussion, and possible action regarding a Material Amendment to the Housing Tax Credit Land Use Restriction Agreement

19603 Northgate Village Dallas

This will be an open, public meeting conducted under Tex. Gov't Code, chapter 551, without COVID-19 emergency waivers. There will not be a remote online or telephone option for public participation. The meeting, however, will be streamed online for public viewing. Masks will be available for members of the public who wish to attend this public meeting.

e) Presentation, discussion, and possible action regarding a Material Amendment to the **HOME Land Use Restriction Agreement** 

531001 **Crystal Falls Crossing**  Leander

#### **MULTIFAMILY BOND FINANCE**

f) Presentation, discussion, and possible action on Inducement Resolution No. 23-005 for Multifamily Housing Revenue Bonds Regarding Authorization for Filing an Application for Private Activity Bond Authority for Palladium Oak Grove (#22617) **RULES** 

**Teresa Morales** Director of Multifamily Bond

g) Presentation, discussion, and possible action on amendment to 10 TAC §10.622 Special Rules Regarding Rents and Rent Limit Violations, and directing that this be published for adoption in the *Texas Register* 

Wendy Quackenbush **Director of Multifamily** Compliance

h) Presentation, discussion, and possible action on an order proposing the readoption with amendments of 10 TAC §1.11, Definition of Service-Enriched Housing and directing its publication for public comment in the Texas Register

Elizabeth Yevich, Director of **Housing Resource** Center **Brooke Boston Deputy Director** of Programs

i) Presentation, discussion, and possible action on an order proposing new 10 TAC Chapter 1 Subchapter A, §1.9 Housing Finance Corporation Reporting Requirements and directing that it be published for public comment in the Texas Register

> **Abigail Versyp Director of Single Family** and Homeless Programs

j) Presentation, discussion, and possible action on the proposed repeal and proposed new sections 10 TAC §7.8, §7.25, §7.34, §7.36, §7.39, and §7.40, and directing their publication for public comment in the *Texas Register*.

**Abigail Versyp** 

#### **SINGLE FAMILY & HOMELESS PROGRAMS**

**Director of Single Family** and Homeless Programs

k) Presentation, discussion, and possible action on State Fiscal Year 2021 Homeless Housing and Services Program Reallocations and Authorization to Reallocate Future Deobligated Funds.

> Nina Wiggins Associate General Counsel

#### LEGAL

**Cody Campbell** Director of Multifamily **Programs** 

I) Presentation, discussion, and possible action regarding the adoption of an Agreed Final Order concerning SA Union Pines II (HTC 02092 / CMTS 3243) and Rene O. Campos

#### **MULTIFAMILY FINANCE**

m) Presentation, discussion, and possible action on multiple requests for return and reallocation of tax credits under 10 TAC §11.6(5) related to Credit Returns Resulting from Force Majeure Events for Applications awarded in the 2021 competitive 9% tax credit round

#### **CONSENT AGENDA REPORT ITEMS**

#### ITEM 2: THE BOARD ACCEPTS THE FOLLOWING REPORTS:

a) Media Analysis and Outreach Report, September 2022

### External Affairs

b) Report on TDHCA One-Time or Temporary Allocations – Pandemic Response and Other Initiatives

**Brooke Boston Deputy Director** of Programs

Michael Lyttle

Director of

c) Report on the Department's 4th Quarter Investment Report relating to funds held under Bond Trust Indentures

**Scott Fletcher** Director of Bond

Finance

Finance

d) Report on the closing of the Department's Residential Mortgage Revenue Bonds Series 2022B (Non-AMT) (Social Bonds)

**Scott Fletcher** Director of Bond

e) Report on the Department's 4th Quarter Investment Report in accordance with the Public Funds Investment Act

Joe Guevara Interim Director of Administration

#### **ACTION ITEMS**

Executive Session: the Chair may call an Executive Session at this point in the agenda in accordance with the below-cited provisions<sup>1</sup>

**ITEM 3: EXECUTIVE** 

**Executive Director's Report** 

**Bobby Wilkinson**Executive Director, TDHCA

#### **ITEM 4: ASSET MANAGEMENT**

Presentation, discussion, and possible action regarding a Material Amendment to the Housing Tax Credit Application

Rosalio Banuelos Director of Asset Management

Leo Vasquez Chair

21017 Hughes House

Fort Worth

#### **ITEM 5: LEGAL**

Presentation, discussion, and possible action regarding the adoption of an Agreed Final Order concerning Mission Pointe Club f/k/a Country Villa (HTC 91040 / CMTS 958)

#### Nina Wiggins Associate General Counsel

Scott Fletcher

Finance

Director of Bond

#### **ITEM 6: BOND FINANCE**

- a) Presentation, discussion, and possible action regarding Resolution No. 23-006 authorizing the implementation of Texas Department of Housing and Community Affairs Mortgage Credit Certificate Program 103, approving the form and substance of the program manual and the program summary, authorizing the execution of documents and instruments necessary or convenient to carry out Mortgage Credit Certificate Program 103, and containing other provisions relating to the subject
- b) Presentation, discussion, and possible action on Resolution No. 23-007 authorizing the filing of one or more applications for reservation with the Texas Bond Review Board with respect to qualified mortgage bonds and containing other provisions relating to the subject
- c) Presentation, discussion, and possible action on Resolution No. 23-008 authorizing the issuance, sale and delivery of Texas Department of Housing and Community Affairs Single Family Mortgage Revenue Bonds, 2022 Series B (Non-AMT), approving the form and substance of related documents, authorizing the execution of documents and instruments necessary or convenient to carry out the purposes of this resolution, and containing other provisions relating to the subject
- d) Presentation, discussion, and possible action on Resolution No. 23-009 authorizing the filing of one or more applications for reservation with the Texas Bond Review Board with respect to qualified mortgage bonds, authorizing state debt application, and containing other provisions relating to the subject
- e) Presentation, discussion, and possible action regarding Resolution No. 23-010 authorizing request for Unencumbered State Ceiling and containing other provisions relating to the subject

#### **ITEM 7: RULES**

a) Presentation, discussion, and possible action on an order adopting the repeal of 10 TAC Chapter 12, concerning the Multifamily Housing Revenue Bond Rules, and an order adopting new 10 TAC Chapter 12 concerning the Multifamily Housing Revenue Bond Rules, and directing its publication in the *Texas Register*  Teresa Morales
Director of
Multifamily Bond

<sup>&</sup>lt;sup>1</sup> Note: the Chair is not restricted by this item, and may call for an Executive Session at any time during the posted meeting.

b) Presentation, discussion, and possible action on the adoption of the repeal of 10 TAC Chapter 11 concerning the Housing Tax Credit Program Qualified Allocation Plan, adoption of new 10 TAC Chapter 11 concerning the Housing Tax Credit Program Qualified Allocation Plan, and directing their publication for adoption in the *Texas Register* 

Cody Campbell
Director of Multifamily
Programs

#### **ITEM 8: MULTIFAMILY FINANCE**

Presentation, discussion, and possible action on the timely appeal of termination of HTC application 22106, Mariposa Apartment Homes at Plano Parkway, and waiver of 10 TAC §11.901(6) under the Department's Multifamily Program Rules

Cody Campbell
Director of Multifamily
Programs

#### PUBLIC COMMENT ON MATTERS OTHER THAN ITEMS FOR WHICH THERE WERE POSTED AGENDA ITEMS

The Board may go into Executive Session Pursuant to Tex. Gov't Code §551.074 for the purposes of discussing personnel matters including to deliberate the appointment, employment, evaluation, reassignment, duties, discipline, or dismissal of a public officer or employee;

Pursuant to Tex. Gov't Code §551.071(1) to seek the advice of its attorney about pending or contemplated litigation or a settlement offer;

Pursuant to Tex. Gov't Code §551.071(2) for the purpose of seeking the advice of its attorney about a matter in which the duty of the attorney to the governmental body under the Texas Disciplinary Rules of Professional Conduct of the State Bar of Texas clearly conflicts with Tex. Gov't Code Chapter 551; including seeking legal advice in connection with a posted agenda item;

Pursuant to Tex. Gov't Code §551.072 to deliberate the possible purchase, sale, exchange, or lease of real estate because it would have a material detrimental effect on the Department's ability to negotiate with a third person; and/or

Pursuant to Tex. Gov't Code §2306.039(c) the Department's internal auditor, fraud prevention coordinator or ethics advisor may meet in an executive session of the Board to discuss issues related to fraud, waste or abuse.

#### **OPEN SESSION**

If there is an Executive Session, the Board will reconvene in Open Session. Except as specifically authorized by applicable law, the Board may not take any actions in Executive Session.

#### **ADJOURN**

To access this agenda and details on each agenda item in the board book, please visit our website at <a href="https://www.tdhca.state.tx.us">www.tdhca.state.tx.us</a> or contact Michael Lyttle, 512-475-4542, TDHCA, 221 East 11<sup>th</sup> Street, Austin, Texas 78701, and request the information. If you would like to follow actions taken by the Governing Board during this meeting, please follow TDHCA account (@tdhca) on Twitter.

Individuals who require auxiliary aids, services or sign language interpreters for this meeting should contact Nancy Dennis, at 512-475-3959 or Relay Texas at 1-800-735-2989, at least five days before the meeting so that appropriate arrangements can be made. Non-English speaking individuals who require interpreters for this meeting should contact Danielle Leath, 512-475-4606, at least five days before the meeting so that appropriate arrangements can be made.

Personas que hablan español y requieren un intérprete, favor de llamar a Danielle Leath, al siguiente número 512-475-4606 por lo menos cinco días antes de la junta para hacer los preparativos apropiados.

## CONSENT AGENDA

# 1a

## BOARD ACTION REQUEST BOARD SECRETARY NOVEMBER 10, 2022

Presentation, discussion, and possible action on the Board meeting minutes summary for October 13, 2022

#### RECOMMENDED ACTION

Approve the Board meeting minutes summary for October 13, 2022

**RESOLVED**, that the Board meeting minutes summary for October 13, 2022, is hereby approved as presented.

## Texas Department of Housing and Community Affairs Governing Board Board Meeting Minutes Summary October 13, 2022

On Thursday, the thirteenth day of October 2022, at 10:00 a.m., the regular meeting of the Governing Board (Board) of the Texas Department of Housing and Community Affairs (TDHCA or the Department) was held in Capitol Extension Hearing Room E2.030 of the Texas Capitol, 1100 Congress Avenue, Austin, Texas.

The following members, constituting a quorum, were present and voting:

- Leo Vasquez, III, Chair
- Kenny Marchant, Vice Chair
- Anna Maria Farias
- Ajay Thomas

Mr. Vasquez served as Chair, and James "Beau" Eccles, TDHCA General Counsel, served as Secretary.

- 1) The Board unanimously approved the Consent Agenda and Consent Agenda Report Items as presented.
- 2) Action Item 3 Executive Director's Report was presented by Bobby Wilkinson, TDHCA Executive Director. The Board heard the report and took no further action.
- 3) Action Item 4 Report on the status of Coppertree Village in Houston was presented by Wendy Quackenbush, TDHCA Director of Multifamily Compliance, with additional information from Mr. Wilkinson. The Board heard the report and took no further action.
- 4) Spencer Duran, TDHCA Director of the Section 811 Program, presented Action Item 5(a) Presentation, discussion, and possible action authorizing staff to submit a Registration of Interest, and subsequent Application if applicable, to the U. S. Department of Housing and Urban Development to receive an allocation of Stability Vouchers funded by the Consolidated Appropriations Act, 2021, and to take other actions as needed to implement, if awarded, a Stability Voucher Program.

The Board unanimously approved staff recommendation to grant the Executive Director and his designees the authority to submit a Registration of Interest to the Department of Housing and Urban Development, regarding an allocation of Stability Vouchers, enter into a memoranda of understanding with one or more COC lead agencies, make any required changes related to the Stability Voucher Program in the Section 8 administrative plan, and release a competitive NOFA to identify properties to receive project-based stability vouchers, all as fully described in the Board item.

- 5) Action Item 5(b) Presentation, discussion, and possible action on a recommendation to the Governor to select an Eligible Entity to administer the Community Services Block Grant Program in Lubbock County (the service area previously served by City of Lubbock) was presented by Michael De Young, TDHCA Director of Community Affairs. The Board unanimously approved staff recommendation that, subject to the approval by Governor Abbott of Guadalupe Economic Services Corporation as an eligible entity for purposes of administering federal CSBG funds for Lubbock County, the Board award GESC the remaining 2022 CSBG funds for Lubbock County and designate GESC as the eligible entity for Lubbock County for purposes of administering CSBG funds, all as fully described in the Board item.
- 6) Action Item 6(a) Presentation, discussion, and possible action on adoption of amendments to 10 TAC §10.601 Compliance Monitoring Objectives and Applicability; §10.602 Notice to Owners and Corrective Action Periods; §10.604 Options for Review; §10.607 Reporting Requirements; §10.608 Record Keeping Requirements; §10.609 Notices to the Department; §10.610 Written Policies and Procedures; §10.611 Determination, Documentation and Certification of Annual Income; §10.612 Tenant File Requirements; §10.613 Lease Requirements; §10.614 Utility Allowances; §10.615 Elections under IRC §42(g) and Additional Income and Rent Restrictions for HTC, Exchange, and TCAP Developments; §10.616 Household Unit Transfer Requirements for All Programs; §10.618 Onsite Monitoring; §10.619 Monitoring for Social Services; §10.621 Property Condition Standards; §10.622 Special Rules Regarding Rents and Rent Limits Violations; §10.623 Monitoring Procedures for Housing Tax Credit Properties After the Compliance Period; §10.624 Compliance Requirements for Developments with 811 PRA Units; and Figure §10.625; and directing that they be published for adoption in the Texas Register – was presented by Ms. Quackenbush with additional information from Mr. Eccles; Mr. Wilkinson; Megan Sylvester, TDHCA Federal Compliance Counsel; and Brooke Boston, TDHCA Deputy Executive Director.

Following public comment (listed below), the Board did not accept staff recommendation as presented. Instead, the Board unanimously adopted the proposed amendments to the Department's Compliance Monitoring Rules with the exception of Section 10.622, special rules regarding rents and rent limitation -- rent limit violations, which was returned to staff for revision in line with public comment, and presentation to the Board at a later date.

- Megan Lasch, O-SDA Industries, testified in opposition to staff recommendation
- Stephanie Naquin, Texas Affiliation of Affordable Housing Providers, testified in opposition to staff recommendation
- 7) Action Item 6(b) Presentation, discussion, and possible action on the proposed repeal of 10 TAC Chapter 13, the Multifamily Direct Loan Rule, proposed new 10 TAC Chapter 13, Multifamily Direct Loan Rule, and directing their publication for public comment in the Texas Register was presented by Cody Campbell, TDHCA Director of Multifamily Finance. The Board unanimously adopted staff recommendation to approve the proposed repeal and proposed new 10 TAC Chapter 13 for publication in the *Texas Register* for public comment as presented and conditioned in the Board action request and resolutions of this item.

- 8) Action Item 6(c) Presentation, discussion, and possible action on the proposed amendment to specific sections of 10 TAC Chapter 10 Subchapter E, Post Award and Asset Management Requirements, and directing its publication for public comment in the Texas Register was presented by Rosalio Banuelos, TDHCA Director of Asset Management. The Board unanimously adopted staff recommendation regarding the proposed repeal and proposed amendment to the specific sections of 10 TAC Chapter 10, Subchapter E, post award and asset management requirements for publication in the *Texas Register* for public comment as presented in the Board item.
- 9) Mr. Banuelos, with additional information from Mr. Wilkinson and Mr. Eccles, also presented Action Item 7 Presentation, discussion, and possible action regarding a Material Amendment to the Housing Tax Credit Application for Houston 150 Bayou (HTC #21038). Following public comment (listed below), the Board unanimously approved staff recommendation to deny the requested material amendment to the housing tax credit application for Houston 150 Bayou.
  - Cynthia Bast, Locke Lord attorney representing the applicant, testified in opposition to staff recommendation
  - Rene Campos, Eureka Holdings and representing the applicant, testified in opposition to staff recommendation
  - Sarah André, tax credit consultant with the applicant, testified in opposition to staff recommendation
- 10) Action Item 8 Presentation, discussion and possible action authorizing amendments to the Notice of Funding Availability for HAF Subrecipient Activities, approving submittal of a Plan Amendment to Treasury to shift funds among Subrecipient funding categories, and approving a second round of contract awards to Subrecipients contingent on Treasury approval was presented by Ms. Boston with additional information from Mr. Wilkinson.

The Board unanimously adopted staff recommendation to grant the Executive Director and his designees the authority to contract with the subrecipients recommended for award in this item, submit a HAF plan amendment reflecting the revised allocation amounts, and release a NOFA for the remaining funds available all as fully described in the Board item.

- 11) Action Item 9(a) Presentation, discussion, and possible action on Program Year 2022 Emergency Solutions Grants Program Awards was presented by Abigail Versyp, TDHCA Director of Single Family and Homeless Programs. The Board unanimously approved staff recommendation to grant the Executive Director and his designees the authority to effectuate the awards totaling \$9,381,281 for ESG funding recommended under the ESG NOFA et al. as fully described in the Board item.
- 12) Action Item 9(b) Presentation, discussion, and possible action to authorize the issuance of the 2023 HOME Investment Partnerships Program Single Family General Set-Aside Notice of Funding Availability and publication of the NOFA in the *Texas Register* was presented by Ms.

Versyp. The Board unanimously approved staff recommendation to grant the Executive Director and his designees the authority to post and publish a 2023 HOME Single Family general setaside NOFA in the manner and funding amounts as fully described in the Board item.

- 13) Action Item 9(c) Presentation, discussion, and possible action to authorize the issuance of the 2023 HOME Investment Partnerships Program Single Family Contract for Deed Set-Aside Notice of Funding Availability and publication of the NOFA in the *Texas Register* was presented by Ms. Versyp. The Board unanimously approved staff recommendation to grant the Executive Director and his designees the authority to post and publish a 2023 HOME Single Family contract-for-deed set-aside NOFA, in the manner and funding amounts as fully described in the Board item.
- 14) Action Item 9(d) Presentation, discussion, and possible action to authorize the issuance of the 2023 HOME Investment Partnerships Program Single Family Persons with Disabilities Set-Aside Notice of Funding Availability and publication of the NOFA in the *Texas Register* was presented by Ms. Versyp. The Board unanimously approved staff recommendation to grant the Executive Director and his designees the authority to post and publish a 2023 HOME Single Family persons with disabilities set-aside NOFA, in the manner and funding amounts as fully described in the Board item.
- 15) Teresa Morales, TDHCA Director of Multifamily Bonds, presented Action Item 10(a) Presentation, discussion, and possible action on Inducement Resolution No. 23-003 for Multifamily Housing Revenue Bonds regarding authorization for filing applications for private activity bond authority. The Board unanimously adopted staff recommendation to approve Inducement Resolution 23-003 to proceed with the application submission to the Bond Review Board for possible receipt of state volume cap issuance authority regarding the pre-applications as fully described in the Board item.
- 16) Action Item 10(b) Presentation, discussion, and possible action regarding the Issuance of Multifamily Housing Revenue Bonds (Palladium Oak Grove) Series 2022 Resolution No. 23-004, and a Determination Notice of Housing Tax Credits was presented by Ms. Morales. The Board unanimously approved staff recommendation to issue a determination notice of 4 percent housing tax credits for Palladium Oak Grove in Fort Worth and approve Resolution 23-004, regarding the issuance of tax exempt multifamily housing revenue bonds Series 2022, all as expressed and subject to the conditions in the Board item.
- 17) Action Item 11 Presentation, discussion, and possible action regarding awards from the Multifamily Direct Loan (MFDL) 2022-1 Notice of Funding Availability (NOFA) was presented by Mr. Campbell. The Board unanimously adopted staff recommendation to approve the 2022-1 NOFA applications as expressed and subject to the conditions in the Board item.
- 18) In the general public comment portion of the meeting, the following persons provided comments:

- Lora Myrick, BETCO Consulting, provided comments on the draft 2023 Qualified Allocation Plan (QAP)
- Chris Manning, Farmstead and current owner of Coppertree Village, provided comments of appreciation to the TDHCA Board and compliance staff

Except as noted otherwise, all materials presented to and reports made to the Board were approved, adopted, and accepted. These minutes constitute a summary of actions taken. The full transcript of the meeting, reflecting who made motions, offered seconds, etc., questions and responses, and details of comments, is retained by TDHCA as an official record of the meeting.

There being no further business to come before the Board, the meeting adjourned at 12:07 p.m. The next meeting is set for Thursday, November 10, 2022.

Secretary		
Approved:		
Chair	 	

# 1b

#### **BOARD ACTION REQUEST**

#### **COMMUNITY AFFAIRS DIVISION**

#### NOVEMBER 10, 2022

Presentation, Discussion, and Possible Action on the 2023 Section 8 Payment Standards for the Housing Choice Voucher Program (HCVP)

#### RECOMMENDED ACTION

WHEREAS, the Department is designated as a Public Housing Authority (PHA) and operates a HCVP; and

WHEREAS, 24 CFR §982.503 requires PHAs to establish Payment Standards annually for areas served by its vouchers;

NOW, therefore, it is hereby,

RESOLVED, that the 2023 HCVP Payment Standards for the Department in its role as a PHA, and in accordance with 24 CFR §982.505, are hereby approved in the form presented to this meeting.

#### **BACKGROUND**

The U.S. Department of Housing and Urban Development (HUD) requires PHAs to adopt a payment standard schedule annually that establishes voucher payment standard amounts for each Fair Market Rent (FMR) area in the PHA jurisdiction. The PHA must establish payment standard amounts for each "unit size," defined as the number of bedrooms (one-bedroom, two-bedrooms, etc.) in each housing unit.

The Department, operating as a PHA, may establish the payment standard amount at any level between 90% and 110% of the published FMR for that unit size. The establishment of the standard is important because it essentially determines whether a household will be able to find a unit that they can afford with the voucher. In areas where market rents are high and there is high demand for rental units, it can be a challenge for voucher holders to find a unit. Increased FMRs will aid in areas where voucher holders have had difficulty in finding acceptable units or affording units in more desirable areas. Higher FMRs provide additional choices and opportunities to tenants in highly competitive rental markets.

The importance of trying to ensure that a household's voucher provides enough assistance to house them is balanced with the importance of beneficiaries of vouchers not being oversubsidized. Providing more assistance per household than is truly needed to find a decent, safe affordable housing unit means fewer total households can be assisted. It is through these payment standards that the balance is established.

The approach the Department has taken in setting the payment standards is by evaluating the HUD released FMRs against HUD's Small Area FMRs (SAFMRs). SAFMRs were created by HUD, in response to increasing demand for more localized measures of rents, and are published at the ZIP code level for all metro areas; it should be noted that not all areas served by TDHCA have published SAFMRs. HUD suggests that PHAs can use the SAFMRs as a guide to setting their payment standards so long as the payment standards remain within the basic range (90%-110%) of the HUD published FMRs. By using the SAFMRs as a benchmark, clients are provided with access to a broader range of neighborhoods, thus allowing them the choice to move into areas with more employment, transportation and educational opportunities. HUD also considers the impact that the use of Small Area FMRs may have when payment standards can be reduced (to below 100% of the FMR) to prevent undue subsidy in lower-rent neighborhoods.

The Department has authority in 34 counties where it is required to set the payment standard for Housing Choice Vouchers. Staff has compared the counties in its jurisdiction to SAFMRs, when available, to generate recommended payment standards. Additionally, HUD requires that PHAs managing programs in the Dallas, TX HUD Metropolitan Fair Market Rent Area (FMR Area), which the Department does, utilize its published SAFMR instead of FMRs. HUD also requires PHAs managing programs in the San Antonio-New Braunfels, TX FMR Area and Fort Worth-Arlington, TX FMR Area to adopt SAFMR, and the Department is proposing to do so.

It should be noted that some ZIP codes cross county lines; HUD generates one SAFMR for that ZIP code, but because the FMRs for each county may vary, the resulting payment standard may be different in one part of the ZIP code from another, based on the following analysis being applied.

For 2023, staff recommends establishing the payment standard as follows:

- For ZIP codes in which the FMR falls below the SAFMR by more than 10%, staff adjusted the payment standard to 95% of FMR. These standards are identified in green.
- For ZIP codes in which the FMR falls above the SAFMR by more than 10%, staff adjusted the payment standard to 105% of FMR. These standards are identified in red.
- For ZIP codes in which the FMR falls between 90% to 110% of the SAFMR, staff set the payment standard at 97% of the FMR. These areas are identified in white.
- For ZIP codes in which no SAFMR is available by HUD, the HUD FMR was utilized at 100% of FMR. These areas are identified in gray.
- For counties within HUD's Dallas Metro FMR Area, Fort Worth-Arlington FMR Area or the San Antonio-New Braunfels Metro FMR Area, the Small Area FMRs are used at 100% of the SAFMR. These are identified in blue.
- For counties within the Houston Metropolitan Statistical Area (MSA), Austin, Chambers,

Fort Bend, and Galveston counties, the highest of the SAFMR or FMR are used. The Department will be submitting an email to HUD notifying our local field office that it has adopted an exception to the payment standard based on the SAFMR. These are identified in orange.

These new payment standards will become effective on January 1, 2023, and will be applied at the first annual reexamination following the effective date of the increase in the payment standard. This will affect the tenant upon a subsequent change to the Housing Assistance Payment (HAP) contract such as relocating to a new unit or a change in the family's household composition. The FMRs for unit sizes larger than four bedrooms are calculated by adding 15% of for each extra bedroom to the four-bedroom FMR. If a zip code is not reflected in the attached list, but is within the Department's jurisdiction, the payment standard will be 97% of the FMR. Household and property owners are being given notice at the date of this posting, approximately 30 days prior to the change.

Staff recommends adopting these Payment Standards because they allow current tenants continued affordability in the units they have selected and help new tenants find decent, safe, sanitary, and affordable units.

For areas outside of these 34 counties, the Department serves a Project Access program. The Department will adopt the regular Section 8 payment standards in use by the applicable PHA for its Section 8 program, except that if the PHA has received a waiver from HUD to use a higher or lower Payment Standard the Department will apply the Payment Standard within its authority that is closest to the Payment Standard used by the applicable PHA. If there is no applicable PHA in the area, the Department will use 100% of the FMR or SAFMR (in an area that is required to use SAFMR).

The Department also operates an Emergency Housing Voucher (EHV) program statewide for persons experiencing homelessness; persons at risk of homelessness; persons fleeing, or attempting to flee, domestic violence, dating violence, sexual assault, stalking or human trafficking; or those who are recently homeless and for who providing rental assistance will prevent the family's homelessness or those having high risk of housing instability. HUD permits PHAs, to set EHV program payment standard at or between 90% to a maximum of 120% of the current published FMRs or SAFMR for Zip codes statewide.

In addition, the Department operates a Veterans Assistance Supportive Housing program. For the VASH program administered at Freedom's Path in Kerrville, and Fort-Bend/ Galveston County area, the Department will utilize FMR at 100% for the county. The Department may request an exception payment standard above 110% of FMR, up to 120% of FMR, by submitting a request to the HUD Field Office. The Field Office has authority to approve such a request for a designated part of the FMR area, such as particular zip codes, neighborhoods, or townships, if it is supported by an appropriate program justification and market data.

These Payment Standards are proposed based on HUD's publication of FMRs and SAFMRs in the Federal Register. If any FMR or SAFMR changes in the final version adopted by HUD, the Department will adopt HUD's final adopted FMR or SAFMR, but will leave the payment standard rate as that adopted in this board action. If needed, a utility allowance will be established.

	Legend					
0 = Gray = Zip	Codes with no	SAFMR availa	ble. 100% FMF	?		
1 = Red = FMR	R < 90% SAFMR	2. 105% FMR				
2 = Green = F	MR > 110% SA	FMR. 95% FM	R			
3 = White = SA	AFMR between	90% and 1109	% FMR. 97% F	MR		
4 = Blue = San	Antonio, Dalla	as MSA. 100%	SAFMR			
5 = Orange = H	Houston MSA,	Highest of SAF	MR or FMR			
Zip Codes Spa	<mark>nning Multiple</mark>	Counties High	<mark>ilighted in Yell</mark> d	ow		
		Atas	cosa			
	0 Bedroom	1 Bedroom	2 Bedroom	3 Bedroom	4 Bedroom	
HUD FMR	\$725	\$897	\$1,013	\$1,233	\$1,670	
78002	\$760	\$870	\$1,060	\$1,350	\$1,640	
78005	\$600	\$730	\$840	\$1,040	\$1,360	
78008	\$720	\$890	\$1,010	\$1,230	\$1,660	
78011	\$590	\$730	\$830	\$1,020	\$1,360	
78012	\$800	\$990	\$1,120	\$1,360	\$1,840	
78026	\$760	\$940	\$1,060	\$1,290	\$1,750	
78050	\$810	\$990	\$1,130	\$1,370	\$1,860	
78052	\$690	\$820	\$960	\$1,190	\$1,510	
78064	\$860	\$1,060	\$1,200	\$1,460	\$1,980	
78065	\$590	\$730	\$830	\$1,020	\$1,360	
78069	\$590	\$720	\$830	\$1,020	\$1,340	
78073	\$700	\$820	\$980	\$1,230	\$1,530	
78113	\$860	\$1,000	\$1,200	\$1,520	\$1,870	
78114	\$820	\$940	\$1,140	\$1,450	\$1,770	
78118	\$720	\$890	\$1,010	\$1,230	\$1,660	
78264	\$820	\$950	\$1,140	\$1,450	\$1,780	
		Au	stin			
	0 Bedroom	1 Bedroom	2 Bedroom	3 Bedroom	4 Bedroom	
HUD FMR	\$639	\$826	\$955	\$1,357	\$1,627	
77418	\$639	\$826	\$955	\$1,357	\$1,627	
77426	\$700	\$840	\$980	\$1,360	\$1,670	
77452	\$639	\$826	\$955	\$1,357	\$1,627	
77473	\$730	\$940	\$1,090	\$1,550	\$1,860	
77474	\$730	\$940	\$1,090	\$1,550	\$1,860	
77485	\$740	\$826	\$960	\$1,357	\$1,630	
77833	\$660	\$850	\$980	\$1,390	\$1,670	
77835	\$670	\$840	\$970	\$1,370	\$1,627	
78931	\$639	\$826	\$955	\$1,357	\$1,627	
78933	\$640	\$830	\$960	\$1,360	\$1,640	

78940	\$640	\$830	\$960	\$1,360	\$1,640
78944	\$660	\$850	\$980	\$1,300	
					\$1,670
78950 78954	\$640	\$830	\$960	\$1,360	\$1,640
78934	\$640	\$830 Ran	\$960 dera	\$1,360	\$1,640
	0 Bedroom	1 Bedroom	2 Bedroom	3 Bedroom	4 Bedroom
HUD FMR	\$918	\$1,057	\$1,282	\$1,631	\$1,987
78003	\$790	\$910	\$1,110	\$1,410	\$1,710
78010	\$790	\$910	\$1,100	\$1,400	\$1,710
78023	\$1,370	\$1,580	\$1,910	\$2,430	\$2,960
78055	\$610	\$700	\$850	\$1,080	\$1,320
78063	\$940	\$1,090	\$1,320	\$1,680	\$2,050
78883	\$670	\$760	\$940	\$1,200	\$1,430
78884	\$790	\$910	\$1,100	\$1,400	\$1,710
78885	\$790	\$910	\$1,100	\$1,400	\$1,710
		Bos	que		_
	0 Bedroom	1 Bedroom	2 Bedroom	3 Bedroom	4 Bedroom
HUD FMR	\$623	\$628	\$826	\$1,143	\$1,162
76043	\$623	\$628	\$826	\$1,143	\$1,162
76457	\$623	\$628	\$826	\$1,143	\$1,162
76528	\$605	\$610	\$802	\$1,109	\$1,221
76633	\$655	\$660	\$868	\$1,201	\$1,221
76634	\$605	\$610	\$802	\$1,109	\$1,221
76637	\$623	\$628	\$826	\$1,143	\$1,162
76649	\$623	\$628	\$826	\$1,143	\$1,162
76652	\$623	\$628	\$826	\$1,143	\$1,162
76665	\$623	\$628	\$826	\$1,143	\$1,162
76671	\$623	\$628	\$826	\$1,143	\$1,162
76689	\$655	\$660	\$868	\$1,201	\$1,221
76690	\$623	\$628	\$826	\$1,143	\$1,162
	T T	Cald			
	0 Bedroom	1 Bedroom	2 Bedroom	3 Bedroom	4 Bedroom
HUD FMR	\$1,253	\$1,386	\$1,626	\$2,088	\$2,416
78610	\$1,216	\$1,345	\$1,578	\$2,026	\$2,344
78616	\$1,191	\$1,317	\$1,545	\$1,984	\$2,296
78622	\$1,191	\$1,317	\$1,545	\$1,984	\$2,296
78632	\$1,191	\$1,317	\$1,545	\$1,984	\$2,296
78640	\$1,216	\$1,345	\$1,578	\$2,026	\$2,344
78644	\$1,191	\$1,317	\$1,545	\$1,984	\$2,296
78648	\$1,191	\$1,317	\$1,545	\$1,984	\$2,296
78655	\$1,191	\$1,317	\$1,545	\$1,984	\$2,296
78656	\$1,191	\$1,317	\$1,545	\$1,984	\$2,296
78661	\$1,191	\$1,317	\$1,545	\$1,984	\$2,296
78662	\$1,191	\$1,317	\$1,545	\$1,984	\$2,296

78666	\$1,191	\$1,317	\$1,545	\$1,984	\$2,296
78953	\$1,216	\$1,345	\$1,578	\$2,026	\$2,344
78959	\$1,191	\$1,317	\$1,545	\$1,984	\$2,296
			nbers		
	0 Bedroom	1 Bedroom	2 Bedroom	3 Bedroom	4 Bedroom
HUD FMR	\$1,030	\$1,095	\$1,307	\$1,722	\$2,226
77514	\$1,030	\$1,095	\$1,307	\$1,722	\$2,226
77521	\$1,030	\$1,095	\$1,307	\$1,722	\$2,226
77523	\$1,030	\$1,095	\$1,307	\$1,722	\$2,226
77535	\$1,030	\$1,095	\$1,307	\$1,722	\$2,226
77560	\$1,030	\$1,095	\$1,307	\$1,722	\$2,226
77575	\$1,030	\$1,095	\$1,307	\$1,722	\$2,226
77580	\$1,030	\$1,095	\$1,307	\$1,722	\$2,226
77597	\$1,030	\$1,095	\$1,307	\$1,722	\$2,226
77661	\$1,030	\$1,095	\$1,307	\$1,722	\$2,226
77665	\$1,030	\$1,095	\$1,307	\$1,722	\$2,226
		Colo	rado		
	0 Bedroom	1 Bedroom	2 Bedroom	3 Bedroom	4 Bedroom
HUD FMR	\$672	\$677	\$891	\$1,115	\$1,311
77412	\$672	\$677	\$891	\$1,115	\$1,311
77434	\$672	\$677	\$891	\$1,115	\$1,311
77435	\$706	\$711	\$936	\$1,171	\$1,377
77442	\$672	\$677	\$891	\$1,115	\$1,311
77460	\$672	\$677	\$891	\$1,115	\$1,311
77470	\$672	\$677	\$891	\$1,115	\$1,311
77474	\$652	\$711	\$936	\$1,171	\$1,377
77475	\$672	\$677	\$891	\$1,115	\$1,311
77964	\$672	\$677	\$891	\$1,115	\$1,311
78933	\$652	\$711	\$865	\$1,171	\$1,377
78934	\$672	\$677	\$891	\$1,115	\$1,311
78935	\$672	\$677	\$891	\$1,115	\$1,311
78940	\$652	\$711	\$865	\$1,171	\$1,377
78943	\$672	\$677	\$891	\$1,115	\$1,311
78950	\$652	\$711	\$865	\$1,171	\$1,377
78951	\$672	\$677	\$891	\$1,115	\$1,311
78956	\$672	\$677	\$891	\$1,115	\$1,311
78962	\$672	\$677	\$891	\$1,115	\$1,311
	0.0.1	ı	mal	0.0.1	
11115 51 15	0 Bedroom	1 Bedroom	2 Bedroom	3 Bedroom	4 Bedroom
HUD FMR	\$918	\$1,057	\$1,282	\$1,631	\$1,987
78006	\$1,030	\$1,240	\$1,530	\$1,870	\$2,340
78015	\$1,380	\$1,610	\$1,960	\$2,470	\$3,040
78070	\$1,110	\$1,280	\$1,550	\$1,970	\$2,400
78108	\$1,370	\$1,580	\$1,920	\$2,440	\$2,980

78130	\$1,000	\$1,150	\$1,400	\$1,780	\$2,170
78131	\$1,020	\$1,180	\$1,430	\$1,820	\$2,220
78132	\$1,040	\$1,200	\$1,450	\$1,840	\$2,250
78133	\$920	\$1,060	\$1,290	\$1,640	\$2,000
78135	\$918	\$1,057	\$1,282	\$1,631	\$1,987
78154	\$1,160	\$1,340	\$1,620	\$2,060	\$2,510
78163	\$1,020	\$1,180	\$1,430	\$1,820	\$2,220
78266	\$1,370	\$1,580	\$1,920	\$2,440	\$2,980
78606	\$690	\$830	\$1,010	\$1,250	\$1,560
78623	\$1,020	\$1,160	\$1,390	\$1,770	\$2,110
78666	\$980	\$1,090	\$1,280	\$1,640	\$1,910
78676	\$1,200	\$1,330	\$1,560	\$2,000	\$2,320
			anche		
	0 Bedroom	1 Bedroom	2 Bedroom	3 Bedroom	4 Bedroom
HUD FMR	\$623	\$731	\$826	\$1,174	\$1,231
76432	\$623	\$731	\$826	\$1,174	\$1,231
76436	\$623	\$731	\$826	\$1,174	\$1,231
76442	\$623	\$731	\$826	\$1,174	\$1,231
76444	\$623	\$731	\$826	\$1,174	\$1,231
76445	\$623	\$731	\$826	\$1,174	\$1,231
76446	\$623	\$731	\$826	\$1,174	\$1,231
76452	\$623	\$731	\$826	\$1,174	\$1,231
76454	\$623	\$731	\$826	\$1,174	\$1,231
76455	\$623	\$731	\$826	\$1,174	\$1,231
76468	\$623	\$731	\$826	\$1,174	\$1,231
76471	\$623	\$731	\$826	\$1,174	\$1,231
76474	\$623	\$731	\$826	\$1,174	\$1,231
76857	\$623	\$731	\$826	\$1,174	\$1,231
76890	\$623	\$731	\$826	\$1,174	\$1,231
		Croc	kett		
	0 Bedroom	1 Bedroom	2 Bedroom	3 Bedroom	4 Bedroom
HUD FMR	\$623	\$658	\$826	\$1,084	\$1,215
76943	\$623	\$658	\$826	\$1,084	\$1,215
	T		nton	<u> </u>	
	0 Bedroom	1 Bedroom	2 Bedroom	3 Bedroom	4 Bedroom
HUD FMR	\$1,259	\$1,326	\$1,565	\$1,972	\$2,572
75007	\$1,340	\$1,410	\$1,660	\$2,090	\$2,730
75009	\$1,710	\$1,800	\$2,120	\$2,670	\$3,480
75010	\$1,440	\$1,520	\$1,790	\$2,260	\$2,940
75011	\$1,240	\$1,310	\$1,540	\$1,950	\$2,540
75019	\$1,540	\$1,630	\$1,920	\$2,420	\$3,160
75022	\$1,880	\$1,990	\$2,340	\$2,960	\$3,850
75024	\$1,800	\$1,900	\$2,240	\$2,820	\$3,680
75027	\$1,320	\$1,390	\$1,640	\$2,070	\$2,700

75028	\$1,880	\$1,980	\$2,340	\$2,950	\$3,850	
75029	\$1,320	\$1,390	\$1,640	\$2,070	\$2,700	
75033	\$1,360	\$1,440	\$1,690	\$2,130	\$2,780	
75034	\$1,640	\$1,730	\$2,040	\$2,570	\$3,350	
75035	\$1,890	\$1,990	\$2,350	\$2,960	\$3,860	
75036	\$1,320	\$1,390	\$1,640	\$2,070	\$2,700	
75056	\$1,500	\$1,580	\$1,860	\$2,340	\$3,060	
75057	\$1,320	\$1,390	\$1,640	\$2,070	\$2,700	
75065	\$1,340	\$1,410	\$1,660	\$2,090	\$2,730	
75067	\$1,380	\$1,450	\$1,710	\$2,150	\$2,810	
75068	\$1,830	\$1,930	\$2,280	\$2,870	\$3,750	
75077	\$1,570	\$1,650	\$1,950	\$2,460	\$3,200	
75078	\$1,690	\$1,780	\$2,100	\$2,650	\$3,450	
75093	\$1,700	\$1,790	\$2,110	\$2,660	\$3,470	
75287	\$1,420	\$1,490	\$1,760	\$2,220	\$2,890	
76052	\$1,550	\$1,720	\$2,030	\$2,670	\$3,320	
76078	\$1,150	\$1,180	\$1,340	\$1,870	\$1,970	
76092	\$1,450	\$1,620	\$1,910	\$2,530	\$3,130	
76177	\$1,440	\$1,600	\$1,880	\$2,480	\$3,090	
76201	\$1,130	\$1,190	\$1,410	\$1,780	\$2,320	
76202	\$1,320	\$1,390	\$1,640	\$2,070	\$2,700	
76203	\$1,259	\$1,326	\$1,565	\$1,972	\$2,572	
76204	\$1,320	\$1,390	\$1,640	\$2,070	\$2,700	
76205	\$1,170	\$1,240	\$1,460	\$1,840	\$2,400	
76206	\$1,320	\$1,390	\$1,640	\$2,070	\$2,700	
76207	\$1,290	\$1,360	\$1,600	\$2,020	\$2,630	
76208	\$1,340	\$1,410	\$1,660	\$2,090	\$2,730	
76209	\$1,170	\$1,230	\$1,450	\$1,830	\$2,380	
76210	\$1,530	\$1,610	\$1,900	\$2,390	\$3,120	
76226	\$1,890	\$1,990	\$2,350	\$2,960	\$3,860	
76227	\$1,800	\$1,900	\$2,240	\$2,820	\$3,680	
76234	\$980	\$1,000	\$1,130	\$1,610	\$1,640	
76247	\$1,530	\$1,610	\$1,900	\$2,390	\$3,120	
76249	\$1,350	\$1,420	\$1,680	\$2,120	\$2,760	
76258	\$1,140	\$1,210	\$1,420	\$1,800	\$2,340	
76259	\$1,340	\$1,410	\$1,660	\$2,090	\$2,730	
76262	\$1,320	\$1,430	\$1,680	\$2,160	\$2,760	
76266	\$1,280	\$1,350	\$1,590	\$2,000	\$2,610	
76272	\$1,320	\$1,390	\$1,640	\$2,070	\$2,700	
Ellis						
	0 Bedroom	1 Bedroom	2 Bedroom	3 Bedroom	4 Bedroom	
HUD FMR	\$1,259	\$1,326	\$1,565	\$1,972	\$2,572	
75101	\$1,000	\$1,050	\$1,240	\$1,560	\$2,040	
75104	\$1,500	\$1,580	\$1,870	\$2,360	\$3,070	

_					
75119	\$1,010	\$1,070	\$1,260	\$1,590	\$2,070
75125	\$1,150	\$1,210	\$1,430	\$1,800	\$2,350
75146	\$1,250	\$1,320	\$1,560	\$1,970	\$2,560
75152	\$1,290	\$1,360	\$1,600	\$2,020	\$2,630
75154	\$1,330	\$1,400	\$1,650	\$2,080	\$2,710
75165	\$1,080	\$1,140	\$1,340	\$1,690	\$2,200
75167	\$1,560	\$1,640	\$1,940	\$2,440	\$3,190
75168	\$1,150	\$1,210	\$1,430	\$1,800	\$2,350
76041	\$1,110	\$1,170	\$1,380	\$1,730	\$2,260
76050	\$950	\$1,070	\$1,260	\$1,670	\$2,070
76055	\$1,150	\$1,210	\$1,430	\$1,800	\$2,350
76063	\$1,380	\$1,550	\$1,830	\$2,420	\$3,000
76064	\$1,160	\$1,220	\$1,440	\$1,810	\$2,370
76065	\$1,290	\$1,360	\$1,600	\$2,020	\$2,630
76084	\$980	\$1,100	\$1,290	\$1,700	\$2,120
76623	\$960	\$1,010	\$1,200	\$1,510	\$1,970
76626	\$1,150	\$1,210	\$1,430	\$1,800	\$2,350
76641	\$1,150	\$1,210	\$1,430	\$1,800	\$2,350
76651	\$930	\$970	\$1,150	\$1,450	\$1,890
76670	\$970	\$1,030	\$1,210	\$1,520	\$1,990
		Era	ath		<b>,</b>
	0 Bedroom	1 Bedroom	2 Bedroom	3 Bedroom	4 Bedroom
HUD FMR	\$766	\$771	\$949	\$1,349	\$1,485
76401	\$766	\$771	\$949	\$1,349	\$1,485
76402	\$766	\$771	\$949	\$1,349	\$1,485
76433	\$766	\$771	\$949	\$1,349	\$1,485
76436	\$766	\$771	\$949	\$1,349	\$1,485
76444	\$766	\$771	\$949	\$1,349	\$1,485
76445	\$766	\$771	\$949	\$1,349	\$1,485
76446	\$766	\$771	\$949	\$1,349	\$1,485
76453	\$766	\$771	\$949	\$1,349	\$1,485
76457	\$766	\$771	\$949	\$1,349	\$1,485
76461	\$766	\$771	\$949	\$1,349	\$1,485
76462	\$744	\$810	\$997	\$1,309	\$1,560
76463					
	\$766	\$771	\$949	\$1,349	\$1,485
76465	\$766	\$771 \$771	\$949 \$949	\$1,349	\$1,485
76465 76470	\$766 \$766	\$771 \$771 \$771	\$949 \$949 \$949	\$1,349 \$1,349	\$1,485 \$1,485
76465 76470 76649	\$766 \$766 \$766	\$771 \$771 \$771 \$771	\$949 \$949 \$949 \$949	\$1,349 \$1,349 \$1,349	\$1,485 \$1,485 \$1,485
76465 76470	\$766 \$766	\$771 \$771 \$771 \$771 \$771	\$949 \$949 \$949 \$949 \$949	\$1,349 \$1,349	\$1,485 \$1,485
76465 76470 76649	\$766 \$766 \$766 \$766	\$771 \$771 \$771 \$771 \$771 Fa	\$949 \$949 \$949 \$949 \$949	\$1,349 \$1,349 \$1,349 \$1,349	\$1,485 \$1,485 \$1,485 \$1,485
76465 76470 76649 76690	\$766 \$766 \$766 \$766	\$771 \$771 \$771 \$771 \$771 Fa 1 Bedroom	\$949 \$949 \$949 \$949 \$949 Ills 2 Bedroom	\$1,349 \$1,349 \$1,349 \$1,349 3 Bedroom	\$1,485 \$1,485 \$1,485 \$1,485 4 Bedroom
76465 76470 76649 76690 HUD FMR	\$766 \$766 \$766 \$766 0 Bedroom \$589	\$771 \$771 \$771 \$771 \$771 Fa 1 Bedroom \$687	\$949 \$949 \$949 \$949 \$11s 2 Bedroom \$826	\$1,349 \$1,349 \$1,349 \$1,349 3 Bedroom \$1,174	\$1,485 \$1,485 \$1,485 \$1,485 4 Bedroom \$1,407
76465 76470 76649 76690	\$766 \$766 \$766 \$766	\$771 \$771 \$771 \$771 \$771 Fa 1 Bedroom	\$949 \$949 \$949 \$949 \$949 Ills 2 Bedroom	\$1,349 \$1,349 \$1,349 \$1,349 3 Bedroom	\$1,485 \$1,485 \$1,485 \$1,485 4 Bedroom

17/570	¢/10	¢722	¢0/0	¢1 222	¢1.470
76570	\$619	\$722	\$868	\$1,233	\$1,478
76579	\$619	\$722	\$868	\$1,233	\$1,478
76629	\$619	\$667	\$802	\$1,139	\$1,365
76630	\$619	\$722	\$868	\$1,233	\$1,365
76632	\$619	\$722	\$868	\$1,233	\$1,478
76642	\$572	\$667	\$802	\$1,139	\$1,365
76653	\$619	\$722	\$868	\$1,233	\$1,478
76655	\$619	\$722	\$868	\$1,233	\$1,478
76656	\$619	\$722	\$868	\$1,233	\$1,478
76661	\$572	\$667	\$802	\$1,139	\$1,365
76664	\$619	\$667	\$868	\$1,139	\$1,337
76680	\$572	\$667	\$802	\$1,139	\$1,365
76682	\$619	\$722	\$868	\$1,233	\$1,365
76685	\$619	\$722	\$868	\$1,233	\$1,478
76706	\$619	\$722	\$868	\$1,233	\$1,365
		Fort	Bend		
	0 Bedroom	1 Bedroom	2 Bedroom	3 Bedroom	4 Bedroom
HUD FMR	\$1,030	\$1,095	\$1,307	\$1,722	\$2,226
77031	\$1,030	\$1,095	\$1,307	\$1,722	\$2,226
77053	\$1,140	\$1,210	\$1,450	\$1,910	\$2,470
77082	\$1,170	\$1,250	\$1,490	\$1,960	\$2,540
77083	\$1,030	\$1,095	\$1,307	\$1,722	\$2,226
77085	\$1,030	\$1,100	\$1,310	\$1,730	\$2,230
77099	\$1,030	\$1,095	\$1,307	\$1,722	\$2,226
77406	\$1,270	\$1,350	\$1,610	\$2,120	\$2,740
77407	\$1,410	\$1,500	\$1,790	\$2,360	\$3,050
77417	\$1,030	\$1,095	\$1,307	\$1,722	\$2,226
77420	\$1,320	\$1,410	\$1,680	\$2,210	\$2,860
77423	\$1,030	\$1,095	\$1,307	\$1,722	\$2,226
77430	\$1,030	\$1,095	\$1,307	\$1,722	\$2,226
77435	\$1,030	\$1,095	\$1,307	\$1,722	\$2,226
77441	\$1,030	\$1,110	\$1,320	\$1,760	\$2,260
77444	\$1,030	\$1,095	\$1,307	\$1,722	\$2,226
77450	\$1,310	\$1,390	\$1,660	\$2,190	\$2,830
77451	\$1,030	\$1,095	\$1,307	\$1,722	\$2,226
77459	\$1,540	\$1,640	\$1,960	\$2,580	\$3,340
77461	\$1,030	\$1,095	\$1,307	\$1,722	\$2,226
77464	\$1,030	\$1,095	\$1,307	\$1,722	\$2,226
77469	\$1,060	\$1,130	\$1,350	\$1,780	\$2,300
77471	\$1,030	\$1,095	\$1,307	\$1,722	\$2,226
77476	\$1,030	\$1,095	\$1,307	\$1,722	\$2,226
77477	\$1,240	\$1,310	\$1,570	\$2,070	\$2,670
77478	\$1,420	\$1,510	\$1,800	\$2,370	\$3,070
11410	\$1,420	\$1,310	\$1,000	\$2,370	\$3,070

77479	\$1,540	\$1,640	\$1,960	\$2,580	\$3,340
77481	\$1,120	\$1,220	\$1,450	\$1,900	\$2,470
77485	\$1,030	\$1,095	\$1,307	\$1,722	\$2,226
77487	\$1,320	\$1,410	\$1,680	\$2,210	\$2,860
77489	\$1,310	\$1,390	\$1,660	\$2,190	\$2,830
77493	\$1,330	\$1,420	\$1,690	\$2,230	\$2,880
77494	\$1,540	\$1,640	\$1,960	\$2,580	\$3,340
77496	\$1,320	\$1,410	\$1,680	\$2,210	\$2,860
77497	\$1,320	\$1,410	\$1,680	\$2,210	\$2,860
77498	\$1,460	\$1,550	\$1,850	\$2,440	\$3,150
77545	\$1,450	\$1,540	\$1,840	\$2,420	\$3,130
77583	\$1,030	\$1,095	\$1,307	\$1,722	\$2,226
77584	\$1,100	\$1,430	\$1,620	\$2,090	\$2,760
		Frees	stone		
	0 Bedroom	1 Bedroom	2 Bedroom	3 Bedroom	4 Bedroom
HUD FMR	\$623	\$628	\$826	\$1,017	\$1,215
75831	\$623	\$628	\$826	\$1,017	\$1,215
75838	\$623	\$628	\$826	\$1,017	\$1,215
75840	\$623	\$628	\$826	\$1,017	\$1,215
75848	\$623	\$628	\$826	\$1,017	\$1,215
75855	\$623	\$628	\$826	\$1,017	\$1,215
75859	\$623	\$628	\$826	\$1,017	\$1,215
75860	\$623	\$628	\$826	\$1,017	\$1,215
76667	\$623	\$628	\$826	\$1,017	\$1,215
76693	\$623	\$628	\$826	\$1,017	\$1,215
		Fr	io		
	0 Bedroom	1 Bedroom	2 Bedroom	3 Bedroom	4 Bedroom
HUD FMR	\$711	\$835	\$943	\$1,177	\$1,606
78005	\$676	\$794	\$896	\$1,119	\$1,526
78016	\$676	\$794	\$915	\$1,142	\$1,526
78017	\$711	\$835	\$943	\$1,177	\$1,606
78057	\$690	\$810	\$915	\$1,236	\$1,526
78061	\$711	\$835	\$943	\$1,177	\$1,606
		Galve	eston		
	0 Bedroom	1 Bedroom	2 Bedroom	3 Bedroom	4 Bedroom
HUD FMR	\$1,030	\$1,095	\$1,307	\$1,722	\$2,226
77510	\$1,030	\$1,095	\$1,307	\$1,722	\$2,226
77511	\$1,030	\$1,095	\$1,307	\$1,722	\$2,226
77517	\$1,070	\$1,140	\$1,360	\$1,790	\$2,320
77518	\$1,030	\$1,095	\$1,307	\$1,722	\$2,226
77539	\$1,030	\$1,095	\$1,307	\$1,722	\$2,226
77546	\$1,280	\$1,370	\$1,630	\$2,150	\$2,780
77549	\$1,030	\$1,095	\$1,307	\$1,722	\$2,226
77550	\$1,030	\$1,095	\$1,307	\$1,722	\$2,226

77551	\$1,030	\$1,095	\$1,307	\$1,722	\$2,226
77552	\$1,030	\$1,095	\$1,307	\$1,722	\$2,226
77553	\$1,030	\$1,095	\$1,307	\$1,722	\$2,226
77554	\$1,060	\$1,130	\$1,350	\$1,780	\$2,300
77555	\$1,030	\$1,095	\$1,307	\$1,722	\$2,226
77563	\$1,030	\$1,095	\$1,307	\$1,722	\$2,226
77565	\$1,170	\$1,240	\$1,480	\$1,950	\$2,520
77568	\$1,030	\$1,095	\$1,307	\$1,722	\$2,226
77573	\$1,300	\$1,380	\$1,650	\$2,170	\$2,810
77574	\$1,030	\$1,095	\$1,307	\$1,722	\$2,226
77581	\$1,030	\$1,170	\$1,330	\$1,722	\$2,260
77590	\$1,030	\$1,095	\$1,307	\$1,722	\$2,226
77591	\$1,030	\$1,095	\$1,307	\$1,722	\$2,226
77623	\$1,030	\$1,095	\$1,307	\$1,722	\$2,226
77650	\$1,030	\$1,095	\$1,307	\$1,722	\$2,226
		Gille	espie		
	0 Bedroom	1 Bedroom	2 Bedroom	3 Bedroom	4 Bedroom
HUD FMR	\$835	\$841	\$1,107	\$1,573	\$1,628
76856	\$835	\$841	\$1,107	\$1,573	\$1,628
78028	\$835	\$841	\$1,107	\$1,573	\$1,628
78058	\$835	\$841	\$1,107	\$1,573	\$1,628
78618	\$835	\$841	\$1,107	\$1,573	\$1,628
78624	\$810	\$884	\$1,074	\$1,526	\$1,710
78631	\$835	\$841	\$1,107	\$1,573	\$1,628
78635	\$835	\$841	\$1,107	\$1,573	\$1,628
78671	\$835	\$841	\$1,107	\$1,573	\$1,628
78675	\$835	\$841	\$1,107	\$1,573	\$1,628
	1		mes		1
	0 Bedroom	1 Bedroom	2 Bedroom	3 Bedroom	4 Bedroom
HUD FMR	\$665	\$702	\$882	\$1,073	\$1,239
77316	\$699	\$738	\$927	\$1,127	\$1,301
77356	\$699	\$738	\$927	\$1,127	\$1,301
77363	\$699	\$738	\$927	\$1,127	\$1,301
77484	\$699	\$738	\$927	\$1,127	\$1,301
77830	\$665	\$702	\$882	\$1,073	\$1,239
77831	\$665	\$702	\$882	\$1,073	\$1,239
77861	\$665	\$702	\$882	\$1,073	\$1,239
77868	\$699	\$738	\$856	\$1,127	\$1,301
77872	\$665	\$702	\$882	\$1,073	\$1,239
77873	\$699	\$738	\$856	\$1,127	\$1,301
77875	\$665	\$702	\$882	\$1,073	\$1,239
77876	\$665	\$702	\$882	\$1,073	\$1,239
			alupe	0.0.1	1 D 1
	0 Bedroom	1 Bedroom	2 Bedroom	3 Bedroom	4 Bedroom

HUD FMR	\$918	\$1,057	\$1,282	\$1,631	\$1,987
78108	\$1,370	\$1,580	\$1,920	\$2,440	\$2,980
78115	\$1,010	\$1,160	\$1,410	\$1,790	\$2,190
78121	\$940	\$1,080	\$1,310	\$1,670	\$2,030
78123	\$790	\$920	\$1,110	\$1,410	\$1,720
78124	\$860	\$990	\$1,200	\$1,530	\$1,860
78130	\$1,000	\$1,150	\$1,400	\$1,780	\$2,170
78132	\$1,040	\$1,200	\$1,450	\$1,840	\$2,250
78140	\$770	\$890	\$1,080	\$1,370	\$1,670
78150	\$910	\$1,050	\$1,270	\$1,620	\$1,970
78154	\$1,160	\$1,340	\$1,620	\$2,060	\$2,510
78155	\$820	\$950	\$1,150	\$1,460	\$1,780
78156	\$1,010	\$1,160	\$1,410	\$1,790	\$2,190
78638	\$1,020	\$1,180	\$1,430	\$1,820	\$2,220
78648	\$850	\$940	\$1,110	\$1,420	\$1,650
78655	\$870	\$980	\$1,160	\$1,480	\$1,750
78666	\$980	\$1,090	\$1,280	\$1,640	\$1,910
78670	\$910	\$1,030	\$1,220	\$1,560	\$1,850
		Johr	nson		
	0 Bedroom	1 Bedroom	2 Bedroom	3 Bedroom	4 Bedroom
HUD FMR	\$1,101	\$1,234	\$1,456	\$1,927	\$2,385
76009	\$1,068	\$1,197	\$1,413	\$1,870	\$2,314
76028	\$1,068	\$1,197	\$1,413	\$1,870	\$2,314
76031	\$1,046	\$1,173	\$1,384	\$1,831	\$2,266
76033	\$1,046	\$1,173	\$1,384	\$1,831	\$2,266
76035	\$1,068	\$1,197	\$1,413	\$1,870	\$2,314
76036	\$1,157	\$1,296	\$1,529	\$2,024	\$2,505
76044	\$1,046	\$1,173	\$1,384	\$1,831	\$2,266
76049	\$1,068	\$1,197	\$1,413	\$1,870	\$2,314
76050	\$1,046	\$1,173	\$1,384	\$1,831	\$2,266
76058	\$1,068	\$1,197	\$1,413	\$1,870	\$2,314
76059	\$1,046	\$1,173	\$1,384	\$1,831	\$2,266
76061	\$1,068	\$1,197	\$1,413	\$1,870	\$2,314
76063	\$1,157	\$1,296	\$1,529	\$2,024	\$2,505
76070	\$1,068	\$1,197	\$1,413	\$1,870	\$2,314
76084	\$1,046	\$1,173	\$1,384	\$1,831	\$2,266
76093	\$1,046	\$1,173	\$1,384	\$1,831	\$2,266
76097	\$1,068	\$1,197	\$1,413	\$1,870	\$2,314
		Kar	nes		
	0 Bedroom	1 Bedroom	2 Bedroom	3 Bedroom	4 Bedroom
HUD FMR	\$647	\$778	\$879	\$1,234	\$1,340
78062	\$647	\$778	\$879	\$1,234	\$1,340
78111	\$647	\$778	\$879	\$1,234	\$1,340
78113	\$680	\$817	\$923	\$1,296	\$1,407

İ					
78116	\$647	\$778	\$879	\$1,234	\$1,340
78117	\$647	\$778	\$879	\$1,234	\$1,340
78118	\$680	\$817	\$923	\$1,197	\$1,407
78119	\$628	\$755	\$853	\$1,197	\$1,300
78141	\$647	\$778	\$879	\$1,234	\$1,340
78144	\$647	\$778	\$879	\$1,234	\$1,340
78151	\$647	\$778	\$879	\$1,234	\$1,340
	<del>,</del>	Ken	idall	<b>.</b>	
	0 Bedroom	1 Bedroom	2 Bedroom	3 Bedroom	4 Bedroom
HUD FMR	\$1,004	\$1,216	\$1,502	\$1,828	\$2,299
78004	\$1,060	\$1,250	\$1,540	\$1,900	\$2,360
78006	\$1,030	\$1,240	\$1,530	\$1,870	\$2,340
78013	\$820	\$980	\$1,230	\$1,520	\$1,920
78015	\$1,380	\$1,610	\$1,960	\$2,470	\$3,040
78027	\$910	\$1,080	\$1,320	\$1,640	\$2,030
78070	\$1,110	\$1,280	\$1,550	\$1,970	\$2,400
78074	\$1,000	\$1,210	\$1,500	\$1,830	\$2,300
78606	\$690	\$830	\$1,010	\$1,250	\$1,560
78624	\$820	\$980	\$1,230	\$1,520	\$1,920
		Ke	err		
	0 Bedroom	1 Bedroom	2 Bedroom	3 Bedroom	4 Bedroom
HUD FMR	\$777	\$848	\$1,031	\$1,367	\$1,579
76849	\$777	\$848	\$1,031	\$1,367	\$1,579
78003	\$754	\$823	\$1,001	\$1,326	\$1,532
78010	\$754	\$823	\$1,001	\$1,326	\$1,532
78013	\$754	\$891	\$1,083	\$1,436	\$1,658
78024	\$777	\$848	\$1,031	\$1,367	\$1,579
78025	\$777	\$848	\$1,031	\$1,367	\$1,579
78028	\$777	\$848	\$1,031	\$1,367	\$1,579
78029	\$777	\$848	\$1,031	\$1,367	\$1,579
78055	\$739	\$806	\$980	\$1,299	\$1,501
78058	\$777	\$848	\$1,031	\$1,367	\$1,579
78063	\$816	\$891	\$1,083	\$1,436	\$1,658
78624	\$754	\$891	\$1,083	\$1,436	\$1,658
78631	\$777	\$848	\$1,031	\$1,367	\$1,579
		Le	ee		
	0 Bedroom	1 Bedroom	2 Bedroom	3 Bedroom	4 Bedroom
HUD FMR	\$814	\$896	\$1,079	\$1,313	\$1,587
76567	\$774	\$852	\$1,026	\$1,274	\$1,508
76578	\$855	\$941	\$1,133	\$1,379	\$1,667
77853	\$814	\$896	\$1,079	\$1,313	\$1,587
78621	\$855	\$941	\$1,133	\$1,379	\$1,667
78650	\$855	\$941	\$1,133	\$1,379	\$1,667
78659	\$855	\$941	\$1,133	\$1,379	\$1,667

78742         \$885         \$941         \$1,133         \$1,379         \$1,667           78946         \$814         \$896         \$1,079         \$1,313         \$1,587           78947         \$814         \$896         \$1,079         \$1,313         \$1,587           78948         \$814         \$896         \$1,079         \$1,313         \$1,587           78948         \$814         \$896         \$1,079         \$1,313         \$1,587           78948         \$814         \$896         \$1,079         \$1,313         \$1,587           78948         \$814         \$896         \$1,079         \$1,313         \$1,587           78048         \$810         \$1,066         \$1,297         \$1,577           76831         \$804         \$810         \$1,066         \$1,297         \$1,577           76869         \$804         \$810         \$1,066         \$1,297         \$1,577           76867         \$804         \$810         \$1,066         \$1,297         \$1,577           78607         \$804         \$810         \$1,066         \$1,297         \$1,577           78611         \$804         \$810         \$1,066         \$1,297         \$1,577	78942	\$855	\$941	\$1,133	\$1,379	\$1,667						
78946         \$814         \$896         \$1,079         \$1,313         \$1,587           78948         \$814         \$896         \$1,079         \$1,313         \$1,587           78948         \$814         \$896         \$1,079         \$1,313         \$1,587           78948         \$810         \$1,066         \$1,297         \$1,577           8080         \$804         \$810         \$1,066         \$1,297         \$1,577           76831         \$804         \$810         \$1,066         \$1,297         \$1,577           76869         \$804         \$810         \$1,066         \$1,297         \$1,577           76865         \$804         \$810         \$1,066         \$1,297         \$1,577           78607         \$804         \$810         \$1,066         \$1,297         \$1,577           78609         \$804         \$810         \$1,066         \$1,297         \$1,577           78611         \$804         \$810         \$1,066         \$1,297         \$1,577           78624         \$780         \$851         \$1,120         \$1,362         \$1,577           78675         \$804         \$810         \$1,066         \$1,297         \$1,577												
78947         \$814         \$896         \$1,079         \$1,313         \$1,587           78948         \$814         \$896         \$1,079         \$1,313         \$1,587           Lance           Usedroom         3 Bedroom         4 Bedroom           HUD FMR         \$804         \$810         \$1,066         \$1,297         \$1,577           76831         \$804         \$810         \$1,066         \$1,297         \$1,577           76869         \$804         \$810         \$1,066         \$1,297         \$1,577           76807         \$804         \$810         \$1,066         \$1,297         \$1,577           78607         \$804         \$810         \$1,066         \$1,297         \$1,577           78609         \$804         \$810         \$1,066         \$1,297         \$1,577           78611         \$804         \$810         \$1,066         \$1,297         \$1,577           78624         \$780         \$851         \$1,120         \$1,362         \$1,577           78639         \$804         \$810         \$1,066         \$1,297         \$1,577           78643         \$804         \$810         \$1,066         \$1,297         \$1,												
T8948												
Bedroom												
HUD FMR	70740	ψ014			ψ1,515	\$1,507						
HUD FMR		0 Redroom	1		3 Redroom	4 Redroom						
76831         \$804         \$810         \$1,066         \$1,297         \$1,577           76869         \$804         \$810         \$1,066         \$1,297         \$1,577           76885         \$804         \$810         \$1,066         \$1,297         \$1,577           78607         \$804         \$810         \$1,066         \$1,297         \$1,577           78609         \$804         \$810         \$1,066         \$1,297         \$1,577           78611         \$804         \$810         \$1,066         \$1,297         \$1,577           78624         \$780         \$851         \$1,100         \$1,362         \$1,656           78639         \$804         \$810         \$1,066         \$1,297         \$1,577           78643         \$804         \$810         \$1,066         \$1,297         \$1,577           78657         \$804         \$810         \$1,066         \$1,297         \$1,577           78672         \$804         \$810         \$1,066         \$1,297         \$1,577           78672         \$804         \$810         \$1,066         \$1,297         \$1,577           76524         \$689         \$764         \$967         \$1,268         \$1,314	HIID EMB	+										
76869         \$804         \$810         \$1,066         \$1,297         \$1,577           76885         \$804         \$810         \$1,066         \$1,297         \$1,577           78607         \$804         \$810         \$1,066         \$1,297         \$1,577           78609         \$804         \$810         \$1,066         \$1,297         \$1,577           78611         \$804         \$810         \$1,066         \$1,297         \$1,577           78624         \$780         \$851         \$1,120         \$1,362         \$1,656           78639         \$804         \$810         \$1,066         \$1,297         \$1,577           78643         \$804         \$810         \$1,066         \$1,297         \$1,577           78657         \$804         \$810         \$1,066         \$1,297         \$1,577           78672         \$804         \$810         \$1,066         \$1,297         \$1,577           78672         \$804         \$810         \$1,066         \$1,297         \$1,577           78672         \$804         \$810         \$1,066         \$1,297         \$1,577           76524         \$689         \$764         \$967         \$1,307         \$1,354				-								
76885         \$804         \$810         \$1,066         \$1,297         \$1,577           78607         \$804         \$810         \$1,066         \$1,297         \$1,577           78609         \$804         \$810         \$1,066         \$1,297         \$1,577           78611         \$804         \$810         \$1,066         \$1,297         \$1,577           78624         \$780         \$851         \$1,120         \$1,362         \$1,565           78639         \$804         \$810         \$1,066         \$1,297         \$1,577           78643         \$804         \$810         \$1,066         \$1,297         \$1,577           78657         \$804         \$810         \$1,066         \$1,297         \$1,577           78672         \$804         \$810         \$1,066         \$1,297         \$1,577           78672         \$804         \$810         \$1,066         \$1,297         \$1,577           78672         \$804         \$810         \$1,066         \$1,297         \$1,577           76524         \$689         \$764         \$967         \$1,268         \$1,422           76557         \$675         \$748         \$947         \$1,242         \$1,314												
78607         \$804         \$810         \$1,066         \$1,297         \$1,577           78609         \$804         \$810         \$1,066         \$1,297         \$1,577           78611         \$804         \$810         \$1,066         \$1,297         \$1,577           78624         \$780         \$851         \$1,120         \$1,362         \$1,565           78639         \$804         \$810         \$1,066         \$1,297         \$1,577           78643         \$804         \$810         \$1,066         \$1,297         \$1,577           78657         \$804         \$810         \$1,066         \$1,297         \$1,577           78672         \$804         \$810         \$1,066         \$1,297         \$1,577           78672         \$804         \$810         \$1,066         \$1,297         \$1,577           78672         \$804         \$810         \$1,066         \$1,297         \$1,577           78672         \$804         \$810         \$1,066         \$1,297         \$1,577           76524         \$689         \$764         \$967         \$1,268         \$1,422           76557         \$675         \$748         \$947         \$1,242         \$1,314												
78609         \$804         \$810         \$1,066         \$1,297         \$1,577           78611         \$804         \$810         \$1,066         \$1,297         \$1,577           78624         \$780         \$851         \$1,120         \$1,362         \$1,656           78639         \$804         \$810         \$1,066         \$1,297         \$1,577           78643         \$804         \$810         \$1,066         \$1,297         \$1,577           78657         \$804         \$810         \$1,066         \$1,297         \$1,577           78672         \$804         \$810         \$1,066         \$1,297         \$1,577           McLeman           McLeman           McLeman           HUD FMR         \$710         \$787         \$996         \$1,307         \$1,354           76524         \$689         \$764         \$967         \$1,268         \$1,422           76557         \$675         \$748         \$947         \$1,242         \$1,314           76621         \$689         \$764         \$967         \$1,268         \$1,314           76622         \$689         \$764         \$967         \$1,268 <t< td=""><td></td><td></td><td></td><td></td><td></td><td></td></t<>												
78611         \$804         \$810         \$1,066         \$1,297         \$1,577           78624         \$780         \$851         \$1,120         \$1,362         \$1,656           78639         \$804         \$810         \$1,066         \$1,297         \$1,577           78643         \$804         \$810         \$1,066         \$1,297         \$1,577           78657         \$804         \$810         \$1,066         \$1,297         \$1,577           78672         \$804         \$810         \$1,066         \$1,297         \$1,577           MCLeman           MCLeman <td <="" colspan="6" td=""><td></td><td></td><td></td><td></td><td></td><td></td></td>	<td></td> <td></td> <td></td> <td></td> <td></td> <td></td>											
78624         \$780         \$851         \$1,120         \$1,362         \$1,666           78639         \$804         \$810         \$1,066         \$1,297         \$1,577           78643         \$804         \$810         \$1,066         \$1,297         \$1,577           78657         \$804         \$810         \$1,066         \$1,297         \$1,577           McLemnan           McLemnan           O Bedroom         1 Bedroom         2 Bedroom         3 Bedroom         4 Bedroom           HUD FMR         \$710         \$787         \$996         \$1,307         \$1,354           76524         \$689         \$764         \$967         \$1,268         \$1,422           76557         \$675         \$748         \$947         \$1,242         \$1,314           76661         \$689         \$748         \$947         \$1,242         \$1,314           76621         \$689         \$764         \$967         \$1,268         \$1,314           76622         \$689         \$764         \$967         \$1,268         \$1,314           76630         \$746         \$764         \$967         \$1,268         \$1,314           76633												
78639         \$804         \$810         \$1,066         \$1,297         \$1,577           78643         \$804         \$810         \$1,066         \$1,297         \$1,577           78657         \$804         \$810         \$1,066         \$1,297         \$1,577           78672         \$804         \$810         \$1,066         \$1,297         \$1,577           McLeman           Mcleman           HUD FMR         \$710         \$787         \$996         \$1,307         \$1,354           76524         \$689         \$764         \$967         \$1,268         \$1,422           76557         \$675         \$748         \$947         \$1,242         \$1,314           76561         \$689         \$764         \$967         \$1,268         \$1,314           76621         \$689         \$764         \$967         \$1,268         \$1,314           76622         \$689         \$764         \$967         \$1,268         \$1,314           76630         \$746         \$967         \$1,268         \$1,314           76631         \$689         \$764         \$967         \$1,268         \$1,314           76633         \$689												
78643         \$804         \$810         \$1,066         \$1,297         \$1,577           78657         \$804         \$810         \$1,066         \$1,297         \$1,577           78672         \$804         \$810         \$1,066         \$1,297         \$1,577           MCLeman           MCLeman           MID FMR         \$710         \$787         \$996         \$1,307         \$1,354           76524         \$689         \$764         \$967         \$1,268         \$1,422           76557         \$675         \$748         \$947         \$1,242         \$1,314           76561         \$689         \$764         \$967         \$1,268         \$1,314           76621         \$689         \$764         \$967         \$1,268         \$1,314           76622         \$689         \$764         \$967         \$1,268         \$1,314           76630         \$746         \$764         \$967         \$1,268         \$1,314           76633         \$689         \$764         \$967         \$1,268         \$1,314           76633         \$689         \$764         \$967         \$1,268         \$1,314           76638												
78657         \$804         \$810         \$1,066         \$1,297         \$1,577           78672         \$804         \$810         \$1,066         \$1,297         \$1,577           MCLEman												
78672         \$804         \$810         \$1,066         \$1,297         \$1,577           McLeman           0 Bedroom         1 Bedroom         2 Bedroom         3 Bedroom         4 Bedroom           HUD FMR         \$710         \$787         \$996         \$1,307         \$1,354           76524         \$689         \$764         \$967         \$1,268         \$1,422           76557         \$675         \$748         \$947         \$1,242         \$1,314           76561         \$689         \$764         \$967         \$1,268         \$1,314           76621         \$689         \$764         \$967         \$1,268         \$1,314           76622         \$689         \$764         \$967         \$1,268         \$1,314           76624         \$689         \$764         \$967         \$1,268         \$1,314           76630         \$746         \$764         \$967         \$1,268         \$1,314           76633         \$689         \$764         \$967         \$1,268         \$1,314           76638         \$746         \$827         \$1,046         \$1,373         \$1,422           76640         \$689         \$764         \$967         \$1												
MCLennan           HUD FMR         \$710         \$787         \$996         \$1,307         \$1,354           76524         \$689         \$764         \$967         \$1,268         \$1,422           76557         \$675         \$748         \$947         \$1,242         \$1,314           76561         \$689         \$748         \$947         \$1,242         \$1,314           76621         \$689         \$764         \$967         \$1,268         \$1,314           76622         \$689         \$764         \$967         \$1,268         \$1,314           76630         \$746         \$967         \$1,268         \$1,314           76633         \$689         \$764         \$967         \$1,268         \$1,314           76638         \$746         \$967         \$1,268         \$1,314           76638         \$746         \$967         \$1,268         \$1,314           76638         \$746         \$967         \$1,268         \$1,314           76638         \$746         \$967         \$1,268         \$1,314           76640         \$689         \$764         \$967         \$1,268         \$1,314           76654         \$689         \$												
HUD FMR         \$710         \$787         \$996         \$1,307         \$1,354           76524         \$689         \$764         \$967         \$1,268         \$1,422           76557         \$675         \$748         \$947         \$1,242         \$1,314           76561         \$689         \$748         \$947         \$1,242         \$1,314           76621         \$689         \$764         \$967         \$1,268         \$1,314           76622         \$689         \$764         \$967         \$1,268         \$1,314           76624         \$689         \$764         \$967         \$1,268         \$1,314           76630         \$746         \$764         \$967         \$1,268         \$1,314           76633         \$689         \$764         \$967         \$1,268         \$1,314           76638         \$746         \$827         \$1,046         \$1,373         \$1,422           76640         \$689         \$764         \$967         \$1,268         \$1,314           76654         \$689         \$764         \$967         \$1,268         \$1,314           76655         \$746         \$827         \$1,046         \$1,373         \$1,422	70072	ψ <b>0</b> 01			ΨΙ,Ζ/Ι	Ψίζονν						
HUD FMR         \$710         \$787         \$996         \$1,307         \$1,354           76524         \$689         \$764         \$967         \$1,268         \$1,422           76557         \$675         \$748         \$947         \$1,242         \$1,314           76561         \$689         \$748         \$947         \$1,242         \$1,314           76621         \$689         \$764         \$967         \$1,268         \$1,314           76622         \$689         \$764         \$967         \$1,268         \$1,314           76630         \$746         \$764         \$967         \$1,268         \$1,314           76630         \$746         \$764         \$967         \$1,268         \$1,314           76633         \$689         \$764         \$967         \$1,268         \$1,314           76638         \$746         \$827         \$1,046         \$1,373         \$1,422           76640         \$689         \$764         \$967         \$1,268         \$1,314           76654         \$889         \$764         \$967         \$1,268         \$1,314           76655         \$746         \$827         \$1,046         \$1,373         \$1,422		0 Bedroom			3 Bedroom	4 Bedroom						
76524         \$689         \$764         \$967         \$1,268         \$1,422           76557         \$675         \$748         \$947         \$1,242         \$1,314           76561         \$689         \$748         \$947         \$1,242         \$1,314           76621         \$689         \$764         \$967         \$1,268         \$1,314           76622         \$689         \$764         \$967         \$1,268         \$1,314           76630         \$746         \$764         \$967         \$1,268         \$1,314           76633         \$689         \$764         \$967         \$1,268         \$1,314           76638         \$746         \$827         \$1,046         \$1,373         \$1,422           76640         \$689         \$764         \$967         \$1,268         \$1,314           76638         \$746         \$827         \$1,046         \$1,373         \$1,422           76654         \$689         \$764         \$967         \$1,268         \$1,314           76655         \$746         \$827         \$1,046         \$1,373         \$1,422           76657         \$746         \$827         \$1,046         \$1,373         \$1,422	HUD FMR											
76557         \$675         \$748         \$947         \$1,242         \$1,314           76561         \$689         \$748         \$947         \$1,242         \$1,314           76621         \$689         \$764         \$967         \$1,268         \$1,314           76622         \$689         \$764         \$967         \$1,268         \$1,314           76624         \$689         \$764         \$967         \$1,268         \$1,314           76630         \$746         \$764         \$967         \$1,268         \$1,314           76633         \$689         \$764         \$967         \$1,268         \$1,314           76638         \$746         \$827         \$1,046         \$1,373         \$1,422           76640         \$689         \$764         \$967         \$1,268         \$1,314           76643         \$746         \$827         \$1,046         \$1,373         \$1,422           76654         \$689         \$764         \$967         \$1,268         \$1,314           76655         \$746         \$827         \$1,046         \$1,373         \$1,422           76667         \$746         \$827         \$1,046         \$1,373         \$1,422			\$764									
76561         \$689         \$748         \$947         \$1,242         \$1,314           76621         \$689         \$764         \$967         \$1,268         \$1,314           76622         \$689         \$764         \$967         \$1,268         \$1,314           76624         \$689         \$764         \$967         \$1,268         \$1,314           76630         \$746         \$764         \$967         \$1,268         \$1,314           76633         \$689         \$764         \$967         \$1,268         \$1,314           76638         \$746         \$827         \$1,046         \$1,373         \$1,422           76640         \$689         \$764         \$967         \$1,268         \$1,314           76643         \$746         \$827         \$1,046         \$1,373         \$1,422           76654         \$689         \$764         \$967         \$1,268         \$1,314           76655         \$746         \$827         \$1,046         \$1,373         \$1,422           76664         \$689         \$764         \$967         \$1,268         \$1,314           76673         \$746         \$827         \$1,046         \$1,373         \$1,422	76557	\$675	\$748	\$947								
76622         \$689         \$764         \$967         \$1,268         \$1,314           76624         \$689         \$764         \$967         \$1,268         \$1,314           76630         \$746         \$764         \$967         \$1,268         \$1,314           76633         \$689         \$764         \$967         \$1,268         \$1,314           76638         \$746         \$827         \$1,046         \$1,373         \$1,422           76640         \$689         \$764         \$967         \$1,268         \$1,314           76643         \$746         \$827         \$1,046         \$1,373         \$1,422           76654         \$689         \$764         \$967         \$1,268         \$1,314           76655         \$746         \$827         \$1,046         \$1,373         \$1,422           76657         \$746         \$827         \$1,046         \$1,373         \$1,422           76664         \$689         \$764         \$967         \$1,268         \$1,314           76673         \$746         \$827         \$1,046         \$1,373         \$1,422           76678         \$710         \$787         \$996         \$1,307         \$1,354 <t< td=""><td>76561</td><td></td><td>\$748</td><td>\$947</td><td>\$1,242</td><td>\$1,314</td></t<>	76561		\$748	\$947	\$1,242	\$1,314						
76624         \$689         \$764         \$967         \$1,268         \$1,314           76630         \$746         \$764         \$967         \$1,268         \$1,314           76633         \$689         \$764         \$967         \$1,268         \$1,314           76638         \$746         \$827         \$1,046         \$1,373         \$1,422           76640         \$689         \$764         \$967         \$1,268         \$1,314           76643         \$746         \$827         \$1,046         \$1,373         \$1,422           76654         \$689         \$764         \$967         \$1,268         \$1,314           76655         \$746         \$827         \$1,046         \$1,373         \$1,422           76657         \$746         \$827         \$1,046         \$1,373         \$1,422           76664         \$689         \$764         \$967         \$1,268         \$1,314           76673         \$675         \$748         \$947         \$1,268         \$1,314           76678         \$710         \$787         \$996         \$1,307         \$1,354           76684         \$710         \$787         \$996         \$1,307         \$1,354	76621	\$689	\$764	\$967	\$1,268	\$1,314						
76630         \$746         \$764         \$967         \$1,268         \$1,314           76633         \$689         \$764         \$967         \$1,268         \$1,314           76638         \$746         \$827         \$1,046         \$1,373         \$1,422           76640         \$689         \$764         \$967         \$1,268         \$1,314           76643         \$746         \$827         \$1,046         \$1,373         \$1,422           76654         \$689         \$764         \$967         \$1,268         \$1,314           76655         \$746         \$827         \$1,046         \$1,373         \$1,422           76657         \$746         \$827         \$1,046         \$1,373         \$1,422           76664         \$689         \$764         \$967         \$1,268         \$1,314           76673         \$675         \$748         \$947         \$1,242         \$1,287           76678         \$710         \$787         \$996         \$1,307         \$1,354           76684         \$710         \$787         \$996         \$1,307         \$1,354           76689         \$689         \$764         \$967         \$1,268         \$1,314	76622	\$689	\$764	\$967	\$1,268	\$1,314						
76633         \$689         \$764         \$967         \$1,268         \$1,314           76638         \$746         \$827         \$1,046         \$1,373         \$1,422           76640         \$689         \$764         \$967         \$1,268         \$1,314           76643         \$746         \$827         \$1,046         \$1,373         \$1,422           76654         \$689         \$764         \$967         \$1,268         \$1,314           76655         \$746         \$827         \$1,046         \$1,373         \$1,422           76657         \$746         \$827         \$1,046         \$1,373         \$1,422           76664         \$689         \$764         \$967         \$1,268         \$1,314           76673         \$675         \$748         \$947         \$1,268         \$1,314           76678         \$710         \$787         \$996         \$1,307         \$1,354           76682         \$689         \$764         \$967         \$1,268         \$1,422           76684         \$710         \$787         \$996         \$1,307         \$1,354           76689         \$689         \$764         \$967         \$1,268         \$1,314	76624	\$689	\$764	\$967	\$1,268	\$1,314						
76638         \$746         \$827         \$1,046         \$1,373         \$1,422           76640         \$689         \$764         \$967         \$1,268         \$1,314           76643         \$746         \$827         \$1,046         \$1,373         \$1,422           76654         \$689         \$764         \$967         \$1,268         \$1,314           76655         \$746         \$827         \$1,046         \$1,373         \$1,422           76657         \$746         \$827         \$1,046         \$1,373         \$1,422           76664         \$689         \$764         \$967         \$1,268         \$1,314           76673         \$675         \$748         \$947         \$1,242         \$1,287           76678         \$710         \$787         \$996         \$1,307         \$1,354           76682         \$689         \$764         \$967         \$1,268         \$1,422           76684         \$710         \$787         \$996         \$1,307         \$1,354           76689         \$689         \$764         \$967         \$1,268         \$1,314           76691         \$689         \$764         \$967         \$1,268         \$1,314	76630	\$746	\$764	\$967	\$1,268	\$1,314						
76640         \$689         \$764         \$967         \$1,268         \$1,314           76643         \$746         \$827         \$1,046         \$1,373         \$1,422           76654         \$689         \$764         \$967         \$1,268         \$1,314           76655         \$746         \$827         \$1,046         \$1,373         \$1,422           76657         \$746         \$827         \$1,046         \$1,373         \$1,422           76664         \$689         \$764         \$967         \$1,268         \$1,314           76673         \$675         \$748         \$947         \$1,242         \$1,287           76678         \$710         \$787         \$996         \$1,307         \$1,354           76682         \$689         \$764         \$967         \$1,268         \$1,422           76684         \$710         \$787         \$996         \$1,307         \$1,354           76689         \$689         \$764         \$967         \$1,268         \$1,314           76691         \$689         \$764         \$967         \$1,268         \$1,314	76633	\$689	\$764	\$967	\$1,268	\$1,314						
76643         \$746         \$827         \$1,046         \$1,373         \$1,422           76654         \$689         \$764         \$967         \$1,268         \$1,314           76655         \$746         \$827         \$1,046         \$1,373         \$1,422           76657         \$746         \$827         \$1,046         \$1,373         \$1,422           76664         \$689         \$764         \$967         \$1,268         \$1,314           76673         \$675         \$748         \$947         \$1,242         \$1,287           76678         \$710         \$787         \$996         \$1,307         \$1,354           76682         \$689         \$764         \$967         \$1,268         \$1,422           76684         \$710         \$787         \$996         \$1,307         \$1,354           76689         \$689         \$764         \$967         \$1,268         \$1,314           76691         \$689         \$764         \$967         \$1,268         \$1,314           76691         \$689         \$764         \$967         \$1,268         \$1,314	76638	\$746	\$827	\$1,046	\$1,373	\$1,422						
76654         \$689         \$764         \$967         \$1,268         \$1,314           76655         \$746         \$827         \$1,046         \$1,373         \$1,422           76657         \$746         \$827         \$1,046         \$1,373         \$1,422           76664         \$689         \$764         \$967         \$1,268         \$1,314           76673         \$675         \$748         \$947         \$1,242         \$1,287           76678         \$710         \$787         \$996         \$1,307         \$1,354           76682         \$689         \$764         \$967         \$1,268         \$1,422           76684         \$710         \$787         \$996         \$1,307         \$1,354           76689         \$689         \$764         \$967         \$1,268         \$1,314           76691         \$689         \$764         \$967         \$1,268         \$1,314	76640	\$689	\$764	\$967	\$1,268	\$1,314						
76655         \$746         \$827         \$1,046         \$1,373         \$1,422           76657         \$746         \$827         \$1,046         \$1,373         \$1,422           76664         \$689         \$764         \$967         \$1,268         \$1,314           76673         \$675         \$748         \$947         \$1,242         \$1,287           76678         \$710         \$787         \$996         \$1,307         \$1,354           76682         \$689         \$764         \$967         \$1,268         \$1,354           76684         \$710         \$787         \$996         \$1,307         \$1,354           76689         \$689         \$764         \$967         \$1,268         \$1,314           76691         \$689         \$764         \$967         \$1,268         \$1,314	76643	\$746	\$827	\$1,046	\$1,373	\$1,422						
76657         \$746         \$827         \$1,046         \$1,373         \$1,422           76664         \$689         \$764         \$967         \$1,268         \$1,314           76673         \$675         \$748         \$947         \$1,242         \$1,287           76678         \$710         \$787         \$996         \$1,307         \$1,354           76682         \$689         \$764         \$967         \$1,268         \$1,422           76684         \$710         \$787         \$996         \$1,307         \$1,354           76689         \$689         \$764         \$967         \$1,268         \$1,314           76691         \$689         \$764         \$967         \$1,268         \$1,314	76654	\$689	\$764	\$967	\$1,268	\$1,314						
76664         \$689         \$764         \$967         \$1,268         \$1,314           76673         \$675         \$748         \$947         \$1,242         \$1,287           76678         \$710         \$787         \$996         \$1,307         \$1,354           76682         \$689         \$764         \$967         \$1,268         \$1,422           76684         \$710         \$787         \$996         \$1,307         \$1,354           76689         \$689         \$764         \$967         \$1,268         \$1,314           76691         \$689         \$764         \$967         \$1,268         \$1,314	76655	\$746	\$827	\$1,046	\$1,373	\$1,422						
76673         \$675         \$748         \$947         \$1,242         \$1,287           76678         \$710         \$787         \$996         \$1,307         \$1,354           76682         \$689         \$764         \$967         \$1,268         \$1,422           76684         \$710         \$787         \$996         \$1,307         \$1,354           76689         \$689         \$764         \$967         \$1,268         \$1,314           76691         \$689         \$764         \$967         \$1,268         \$1,314	76657	\$746	\$827	\$1,046	\$1,373	\$1,422						
76678         \$710         \$787         \$996         \$1,307         \$1,354           76682         \$689         \$764         \$967         \$1,268         \$1,422           76684         \$710         \$787         \$996         \$1,307         \$1,354           76689         \$689         \$764         \$967         \$1,268         \$1,314           76691         \$689         \$764         \$967         \$1,268         \$1,314	76664	\$689	\$764	\$967	\$1,268	\$1,314						
76682       \$689       \$764       \$967       \$1,268       \$1,422         76684       \$710       \$787       \$996       \$1,307       \$1,354         76689       \$689       \$764       \$967       \$1,268       \$1,314         76691       \$689       \$764       \$967       \$1,268       \$1,314	76673	\$675	\$748	\$947	\$1,242	\$1,287						
76684         \$710         \$787         \$996         \$1,307         \$1,354           76689         \$689         \$764         \$967         \$1,268         \$1,314           76691         \$689         \$764         \$967         \$1,268         \$1,314	76678	\$710	\$787	\$996	\$1,307	\$1,354						
76689         \$689         \$764         \$967         \$1,268         \$1,314           76691         \$689         \$764         \$967         \$1,268         \$1,314	76682	\$689	\$764	\$967	\$1,268	\$1,422						
76691 \$689 \$764 \$967 \$1,268 \$1,314	76684	\$710	\$787	\$996	\$1,307	\$1,354						
	76689	\$689	\$764	\$967	\$1,268	\$1,314						
76701         \$746         \$827         \$1,046         \$1,373         \$1,422	76691	\$689	\$764	\$967	\$1,268	\$1,314						
	76701	\$746	\$827	\$1,046	\$1,373	\$1,422						

76702	\$689	\$764	\$967	\$1,268	\$1,314
76703	\$689	\$764	\$967	\$1,268	\$1,314
76704	\$675	\$748	\$947	\$1,242	\$1,287
76705	\$675	\$748	\$947	\$1,242	\$1,287
76706	\$689	\$764	\$967	\$1,268	\$1,314
76707	\$689	\$764	\$967	\$1,268	\$1,314
76708	\$689	\$764	\$967	\$1,268	\$1,314
76710	\$675	\$748	\$947	\$1,242	\$1,287
76711	\$746	\$827	\$1,046	\$1,373	\$1,422
76712	\$746	\$827	\$1,046	\$1,373	\$1,422
76714	\$689	\$764	\$967	\$1,268	\$1,314
76716	\$689	\$764	\$967	\$1,268	\$1,314
76797	\$710	\$787	\$996	\$1,307	\$1,354
76798	\$689	\$764	\$967	\$1,268	\$1,314
76799	\$710	\$787	\$996	\$1,307	\$1,354
	_	McM	lullen		
	0 Bedroom	1 Bedroom	2 Bedroom	3 Bedroom	4 Bedroom
HUD FMR	\$667	\$705	\$885	\$1,161	\$1,302
78007	\$667	\$705	\$885	\$1,161	\$1,302
78026	\$701	\$741	\$930	\$1,127	\$1,368
78071	\$667	\$705	\$885	\$1,161	\$1,302
78072	\$667	\$705	\$885	\$1,161	\$1,302
	1		dina		
	0 Bedroom	1 Bedroom	2 Bedroom	3 Bedroom	4 Bedroom
HUD FMR	\$720	\$763	\$1,005	\$1,318	<b>Φ1 2EA</b>
					\$1,350
78003	\$790	\$910	\$1,110	\$1,410	\$1,710
78009	\$790 \$840	\$910 \$890	\$1,110 \$1,170	\$1,410 \$1,530	\$1,710 \$1,570
78009 78016	\$790 \$840 \$620	\$910 \$890 \$660	\$1,110 \$1,170 \$870	\$1,410 \$1,530 \$1,140	\$1,710 \$1,570 \$1,180
78009 78016 78023	\$790 \$840 \$620 \$1,370	\$910 \$890 \$660 \$1,580	\$1,110 \$1,170 \$870 \$1,910	\$1,410 \$1,530 \$1,140 \$2,430	\$1,710 \$1,570 \$1,180 \$2,960
78009 78016 78023 78039	\$790 \$840 \$620 \$1,370 \$590	\$910 \$890 \$660 \$1,580 \$630	\$1,110 \$1,170 \$870 \$1,910 \$830	\$1,410 \$1,530 \$1,140 \$2,430 \$1,080	\$1,710 \$1,570 \$1,180 \$2,960 \$1,120
78009 78016 78023 78039 78052	\$790 \$840 \$620 \$1,370 \$590 \$690	\$910 \$890 \$660 \$1,580 \$630 \$820	\$1,110 \$1,170 \$870 \$1,910 \$830 \$960	\$1,410 \$1,530 \$1,140 \$2,430 \$1,080 \$1,190	\$1,710 \$1,570 \$1,180 \$2,960 \$1,120 \$1,510
78009 78016 78023 78039 78052 78056	\$790 \$840 \$620 \$1,370 \$590 \$690 \$920	\$910 \$890 \$660 \$1,580 \$630 \$820 \$1,040	\$1,110 \$1,170 \$870 \$1,910 \$830 \$960 \$1,290	\$1,410 \$1,530 \$1,140 \$2,430 \$1,080 \$1,190 \$1,650	\$1,710 \$1,570 \$1,180 \$2,960 \$1,120 \$1,510 \$1,930
78009 78016 78023 78039 78052 78056 78057	\$790 \$840 \$620 \$1,370 \$590 \$690 \$920 \$720	\$910 \$890 \$660 \$1,580 \$630 \$820 \$1,040 \$770	\$1,110 \$1,170 \$870 \$1,910 \$830 \$960 \$1,290 \$1,010	\$1,410 \$1,530 \$1,140 \$2,430 \$1,080 \$1,190 \$1,650 \$1,320	\$1,710 \$1,570 \$1,180 \$2,960 \$1,120 \$1,510 \$1,930 \$1,360
78009 78016 78023 78039 78052 78056 78057 78059	\$790 \$840 \$620 \$1,370 \$590 \$690 \$920 \$720 \$670	\$910 \$890 \$660 \$1,580 \$630 \$820 \$1,040 \$770 \$710	\$1,110 \$1,170 \$870 \$1,910 \$830 \$960 \$1,290 \$1,010 \$930	\$1,410 \$1,530 \$1,140 \$2,430 \$1,080 \$1,190 \$1,650 \$1,320 \$1,220	\$1,710 \$1,570 \$1,180 \$2,960 \$1,120 \$1,510 \$1,930 \$1,360 \$1,250
78009 78016 78023 78039 78052 78056 78057 78059 78063	\$790 \$840 \$620 \$1,370 \$590 \$690 \$920 \$720 \$670 \$940	\$910 \$890 \$660 \$1,580 \$630 \$820 \$1,040 \$770 \$710	\$1,110 \$1,170 \$870 \$1,910 \$830 \$960 \$1,290 \$1,010 \$930 \$1,320	\$1,410 \$1,530 \$1,140 \$2,430 \$1,080 \$1,190 \$1,650 \$1,320 \$1,220 \$1,680	\$1,710 \$1,570 \$1,180 \$2,960 \$1,120 \$1,510 \$1,930 \$1,360 \$1,250 \$2,050
78009 78016 78023 78039 78052 78056 78057 78059 78063 78066	\$790 \$840 \$620 \$1,370 \$590 \$690 \$920 \$720 \$670 \$940 \$960	\$910 \$890 \$660 \$1,580 \$630 \$820 \$1,040 \$770 \$710 \$1,090 \$1,060	\$1,110 \$1,170 \$870 \$1,910 \$830 \$960 \$1,290 \$1,010 \$930 \$1,320 \$1,330	\$1,410 \$1,530 \$1,140 \$2,430 \$1,080 \$1,190 \$1,650 \$1,320 \$1,220 \$1,680 \$1,730	\$1,710 \$1,570 \$1,180 \$2,960 \$1,120 \$1,510 \$1,930 \$1,360 \$1,250 \$2,050 \$1,930
78009 78016 78023 78039 78052 78056 78057 78059 78063 78066 78253	\$790 \$840 \$620 \$1,370 \$590 \$690 \$920 \$720 \$670 \$940 \$960 \$1,210	\$910 \$890 \$660 \$1,580 \$630 \$820 \$1,040 \$770 \$710 \$1,090 \$1,060 \$1,390	\$1,110 \$1,170 \$870 \$1,910 \$830 \$960 \$1,290 \$1,010 \$930 \$1,320 \$1,330 \$1,690	\$1,410 \$1,530 \$1,140 \$2,430 \$1,080 \$1,190 \$1,650 \$1,320 \$1,220 \$1,680 \$1,730 \$2,160	\$1,710 \$1,570 \$1,180 \$2,960 \$1,120 \$1,510 \$1,930 \$1,360 \$1,250 \$2,050 \$1,930 \$2,600
78009 78016 78023 78039 78052 78056 78057 78059 78063 78066 78253 78254	\$790 \$840 \$620 \$1,370 \$590 \$690 \$920 \$720 \$670 \$940 \$960 \$1,210	\$910 \$890 \$660 \$1,580 \$630 \$820 \$1,040 \$770 \$1,090 \$1,090 \$1,390 \$1,340	\$1,110 \$1,170 \$870 \$1,910 \$830 \$960 \$1,290 \$1,010 \$930 \$1,320 \$1,330 \$1,630	\$1,410 \$1,530 \$1,140 \$2,430 \$1,080 \$1,190 \$1,650 \$1,320 \$1,680 \$1,730 \$2,160 \$2,070	\$1,710 \$1,570 \$1,180 \$2,960 \$1,120 \$1,510 \$1,930 \$1,360 \$1,250 \$2,050 \$1,930 \$2,600 \$2,530
78009 78016 78023 78039 78052 78056 78057 78059 78063 78066 78253 78254 78850	\$790 \$840 \$620 \$1,370 \$590 \$690 \$920 \$720 \$670 \$940 \$960 \$1,210 \$1,170	\$910 \$890 \$660 \$1,580 \$630 \$820 \$1,040 \$770 \$710 \$1,090 \$1,390 \$1,340 \$770	\$1,110 \$1,170 \$870 \$1,910 \$830 \$960 \$1,290 \$1,010 \$930 \$1,320 \$1,330 \$1,690 \$1,630 \$1,010	\$1,410 \$1,530 \$1,140 \$2,430 \$1,080 \$1,080 \$1,650 \$1,650 \$1,320 \$1,220 \$1,680 \$1,730 \$2,160 \$2,070 \$1,320	\$1,710 \$1,570 \$1,180 \$2,960 \$1,120 \$1,510 \$1,930 \$1,360 \$1,250 \$2,050 \$1,930 \$2,600 \$2,530 \$1,360
78009 78016 78023 78039 78052 78056 78057 78059 78063 78066 78253 78254 78850 78861	\$790 \$840 \$620 \$1,370 \$590 \$690 \$920 \$720 \$670 \$940 \$960 \$1,210 \$1,170 \$720 \$680	\$910 \$890 \$660 \$1,580 \$630 \$820 \$1,040 \$770 \$1,090 \$1,060 \$1,390 \$1,340 \$770 \$720	\$1,110 \$1,170 \$870 \$1,910 \$830 \$960 \$1,290 \$1,010 \$930 \$1,320 \$1,330 \$1,690 \$1,630 \$1,010 \$950	\$1,410 \$1,530 \$1,140 \$2,430 \$1,080 \$1,190 \$1,650 \$1,320 \$1,680 \$1,730 \$2,160 \$2,070 \$1,320 \$1,320	\$1,710 \$1,570 \$1,180 \$2,960 \$1,120 \$1,510 \$1,360 \$1,250 \$2,050 \$1,930 \$2,600 \$2,530 \$1,360 \$1,280
78009 78016 78023 78039 78052 78056 78057 78059 78063 78066 78253 78254 78850 78861 78884	\$790 \$840 \$620 \$1,370 \$590 \$690 \$920 \$720 \$670 \$940 \$960 \$1,210 \$1,170 \$720 \$680 \$790	\$910 \$890 \$660 \$1,580 \$630 \$820 \$1,040 \$770 \$710 \$1,090 \$1,390 \$1,340 \$770 \$720 \$910	\$1,110 \$1,170 \$870 \$1,910 \$830 \$960 \$1,290 \$1,010 \$930 \$1,320 \$1,330 \$1,690 \$1,690 \$1,630 \$1,010	\$1,410 \$1,530 \$1,140 \$2,430 \$1,080 \$1,080 \$1,650 \$1,650 \$1,320 \$1,680 \$1,730 \$2,160 \$2,070 \$1,320 \$1,320 \$1,320 \$1,400	\$1,710 \$1,570 \$1,180 \$2,960 \$1,120 \$1,510 \$1,930 \$1,360 \$1,250 \$2,050 \$1,930 \$2,600 \$2,530 \$1,360 \$1,280 \$1,280
78009 78016 78023 78039 78052 78056 78057 78059 78063 78066 78253 78254 78850 78861	\$790 \$840 \$620 \$1,370 \$590 \$690 \$920 \$720 \$670 \$940 \$960 \$1,210 \$1,170 \$720 \$680	\$910 \$890 \$660 \$1,580 \$630 \$820 \$1,040 \$770 \$1,090 \$1,060 \$1,390 \$1,340 \$770 \$720 \$910	\$1,110 \$1,170 \$870 \$1,910 \$830 \$960 \$1,290 \$1,010 \$930 \$1,320 \$1,330 \$1,690 \$1,630 \$1,010 \$950 \$1,100	\$1,410 \$1,530 \$1,140 \$2,430 \$1,080 \$1,190 \$1,650 \$1,320 \$1,680 \$1,730 \$2,160 \$2,070 \$1,320 \$1,320	\$1,710 \$1,570 \$1,180 \$2,960 \$1,120 \$1,510 \$1,360 \$1,250 \$2,050 \$1,930 \$2,600 \$2,530 \$1,360 \$1,280
78009 78016 78023 78039 78052 78056 78057 78059 78063 78066 78253 78254 78850 78861 78884	\$790 \$840 \$620 \$1,370 \$590 \$690 \$920 \$720 \$670 \$940 \$960 \$1,210 \$1,170 \$720 \$680 \$790	\$910 \$890 \$660 \$1,580 \$630 \$820 \$1,040 \$770 \$1,090 \$1,060 \$1,390 \$1,340 \$770 \$720 \$910	\$1,110 \$1,170 \$870 \$1,910 \$830 \$960 \$1,290 \$1,010 \$930 \$1,320 \$1,330 \$1,690 \$1,690 \$1,630 \$1,010	\$1,410 \$1,530 \$1,140 \$2,430 \$1,080 \$1,080 \$1,650 \$1,650 \$1,320 \$1,680 \$1,730 \$2,160 \$2,070 \$1,320 \$1,320 \$1,320 \$1,400	\$1,710 \$1,570 \$1,180 \$2,960 \$1,120 \$1,510 \$1,930 \$1,360 \$1,250 \$2,050 \$1,930 \$2,600 \$2,530 \$1,360 \$1,280 \$1,280

LILIDEMD	¢1 020	¢1.00E	¢1 207	¢1 700	¢2 224
HUD FMR	\$1,030	\$1,095	\$1,307	\$1,722	\$2,226
77355	\$1,050	\$1,110	\$1,330	\$1,750	\$2,270
77363	\$1,030	\$1,095	\$1,307	\$1,722	\$2,226
77423	\$1,030	\$1,095	\$1,307	\$1,722	\$2,226
77445	\$1,030	\$1,095	\$1,307	\$1,722	\$2,226
77446	\$1,030	\$1,095	\$1,307	\$1,722	\$2,226
77447	\$1,160	\$1,230	\$1,470	\$1,940	\$2,500
77466	\$1,030	\$1,095	\$1,307	\$1,722	\$2,226
77484	\$1,030	\$1,095	\$1,307	\$1,722	\$2,226
77493	\$1,330	\$1,420	\$1,690	\$2,230	\$2,880
77494	\$1,540	\$1,640	\$1,960	\$2,580	\$3,340
77868	\$1,030	\$1,095	\$1,307	\$1,722	\$2,226
	_	Wha	rton		
	0 Bedroom	1 Bedroom	2 Bedroom	3 Bedroom	4 Bedroom
HUD FMR	\$658	\$713	\$873	\$1,241	\$1,439
77420	\$691	\$749	\$917	\$1,304	\$1,511
77432	\$658	\$713	\$873	\$1,241	\$1,439
77434	\$658	\$713	\$873	\$1,241	\$1,439
77435	\$691	\$749	\$917	\$1,304	\$1,511
77436	\$658	\$713	\$873	\$1,241	\$1,439
77437	\$658	\$713	\$873	\$1,241	\$1,439
77443	\$658	\$713	\$873	\$1,241	\$1,439
77448	\$658	\$713	\$873	\$1,241	\$1,439
77453	\$658	\$713	\$873	\$1,241	\$1,439
77454	\$658	\$713	\$873	\$1,241	\$1,439
77455	\$658	\$713	\$873	\$1,241	\$1,439
77467	\$658	\$713	\$873	\$1,241	\$1,439
77485	\$691	\$749	\$847	\$1,204	\$1,511
77488	\$658	\$713	\$873	\$1,241	\$1,439
		Wil	son		
	0 Bedroom	1 Bedroom	2 Bedroom	3 Bedroom	4 Bedroom
HUD FMR	\$918	\$1,057	\$1,282	\$1,631	\$1,987
78064	\$860	\$1,060	\$1,200	\$1,460	\$1,980
78101	\$890	\$1,030	\$1,250	\$1,590	\$1,930
78112	\$840	\$970	\$1,180	\$1,500	\$1,830
78113	\$860	\$1,000	\$1,200	\$1,520	\$1,870
78114	\$820	\$940	\$1,140	\$1,450	\$1,770
78121	\$940	\$1,080	\$1,310	\$1,670	\$2,030
78140	\$770	\$890	\$1,080	\$1,370	\$1,670
78143	\$780	\$900	\$1,090	\$1,390	\$1,690
78147	\$770	\$890	\$1,080	\$1,370	\$1,670
78152	\$960	\$1,110	\$1,340	\$1,700	\$2,080
78160	\$780	\$900	\$1,090	\$1,390	\$1,690
78161	\$870	\$1,010	\$1,220	\$1,550	\$1,890
70101	Ψ070	Ψ1,010	Ψ1,ΖΖ0	ψ 1,JJU	Ψ1,070

78223	\$790	\$910	\$1,100	\$1,400	\$1,710			
Wise								
	0 Bedroom	1 Bedroom	2 Bedroom	3 Bedroom	4 Bedroom			
HUD FMR	\$925	\$946	\$1,068	\$1,517	\$1,544			
76020	\$910	\$1,020	\$1,200	\$1,590	\$1,960			
76023	\$980	\$1,010	\$1,140	\$1,610	\$1,660			
76052	\$1,550	\$1,720	\$2,030	\$2,670	\$3,320			
76071	\$830	\$850	\$970	\$1,360	\$1,410			
76073	\$900	\$920	\$1,040	\$1,480	\$1,500			
76078	\$1,150	\$1,180	\$1,340	\$1,870	\$1,970			
76082	\$1,030	\$1,150	\$1,340	\$1,790	\$2,180			
76225	\$780	\$790	\$900	\$1,210	\$1,260			
76234	\$980	\$1,000	\$1,130	\$1,610	\$1,640			
76246	\$930	\$950	\$1,070	\$1,520	\$1,550			
76247	\$1,530	\$1,610	\$1,900	\$2,390	\$3,120			
76249	\$1,350	\$1,420	\$1,680	\$2,120	\$2,760			
76259	\$1,340	\$1,410	\$1,660	\$2,090	\$2,730			
76267	\$930	\$950	\$1,070	\$1,520	\$1,550			
76270	\$820	\$860	\$1,000	\$1,390	\$1,500			
76426	\$850	\$870	\$980	\$1,390	\$1,420			
76431	\$890	\$910	\$1,030	\$1,460	\$1,490			
76458	\$930	\$950	\$1,070	\$1,520	\$1,550			
76487	\$1,170	\$1,300	\$1,520	\$2,030	\$2,460			

<sup>\*</sup> The FMRs for unit sizes larger than four bedrooms are calculated by adding 15% of for each extra bedroom to the four-bedroom FMR.

### Payment Standards for TDHCA's Statewide Emergency Housing Choice Vouchers

#### Anderson

HUD FMR	0 Bedroom	1 Bedroom	2 Bedroom	3 Bedroom	4 Bedroom
75802	738	822	997	1397	1666
75770	738	822	997	1397	1666
75861	738	822	997	1397	1666
75844	738	822	997	1397	1666
75763	738	822	997	1397	1666
75779	738	822	997	1397	1666
75886	738	822	997	1397	1666
75839	738	822	997	1397	1666
75751	738	822	997	1397	1666
75752	738	822	997	1397	1666
75880	738	822	997	1397	1666
75801	738	822	997	1397	1666
75884	738	822	997	1397	1666
75853	738	822	997	1397	1666
75832	738	822	997	1397	1666
75803	738	822	997	1397	1666
75882	738	822	997	1397	1666

#### Andrews

Zip Code	0 Bedroom	1 Bedroom	2 Bedroom	3 Bedroom	4 Bedroom
79714	958	1082	1295	1678	1950
75903	884	889	1057	1321	1434
75901	884	889	1057	1321	1434
75969	884	889	1057	1321	1434
75902	884	889	1057	1321	1434
75980	884	889	1057	1321	1434
75951	884	889	1057	1321	1434
75949	884	889	1057	1321	1434
75941	884	889	1057	1321	1434
75915	884	889	1057	1321	1434
75904	884	889	1057	1321	1434

#### Aransas

Zip Code	0 Bedroom	1 Bedroom	2 Bedroom	3 Bedroom	4 Bedroom
78336	924	1020	1260	1656	1944
78381	876	1013	1183	1681	1728
78382	876	1013	1183	1681	1728
78390	852	936	1176	1548	1848
78358	876	1013	1183	1681	1728

Archer

Zip Code	0 Bedroom	1 Bedroom	2 Bedroom	3 Bedroom	4 Bedroom	
76360	696	768	948	1296	1476	
76389	660	732	912	1260	1512	
76351	660	732	912	1236	1464	
76310	780	864	1068	1452	1656	
76366	672	732	912	1248	1464	
76370	660	732	912	1236	1464	
76374	660	732	912	1236	1464	
76379	660	732	912	1236	1464	
76308	780	864	1068	1452	1656	
76302	792	864	1080	1476	1680	
Armetropa						

Armstrong

Zip Code	0 Bedroom	1 Bedroom	2 Bedroom	3 Bedroom	4 Bedroom
79039	684	768	984	1344	1524
79042	684	768	984	1344	1524
79094	708	816	1032	1404	1620
79226	684	768	984	1344	1524
79118	888	1020	1296	1752	2028
79019	756	864	1104	1500	1728

Atascosa

Zip Code	0 Bedroom	1 Bedroom	2 Bedroom	3 Bedroom	4 Bedroom
78026	864	1080	1236	1524	2040
78073	732	876	1056	1344	1680
78065	660	840	960	1188	1536
78113	960	1140	1368	1752	2184
78114	876	1044	1260	1620	2004
78011	660	840	960	1188	1536
78012	864	1080	1236	1524	2040
78264	912	1080	1296	1668	2064
78052	672	816	960	1200	1536
78064	864	1080	1236	1524	2040
78118	768	960	1092	1344	1800
78005	660	840	960	1188	1536
78050	816	1020	1176	1440	1932
78069	636	780	912	1140	1476
78008	768	960	1092	1344	1800
78002	792	936	1140	1464	1812

Austin

Zip Code	0 Bedroom	1 Bedroom	2 Bedroom	3 Bedroom	4 Bedroom
77833	732	936	1104	1524	1884
77474	804	1032	1212	1668	2076
77485	984	1068	1272	1704	2172
78940	708	912	1068	1476	1824
78954	720	936	1092	1512	1872

77418	708	876	1044	1428	1776
78944	732	936	1104	1524	1884
78933	720	936	1092	1512	1872
77426	780	936	1104	1512	1884
77473	804	1032	1212	1668	2076
77452	727	934	1094	1510	1873
78950	780	936	1092	1512	1872
77835	732	912	1080	1500	1824
78931	708	912	1068	1476	1824

Bailey

Zip Code	0 Bedroom	1 Bedroom	2 Bedroom	3 Bedroom	4 Bedroom
79324	672	720	908	1195	1326
79371	672	720	908	1195	1326
79325	672	720	908	1195	1326
79344	672	720	908	1195	1326
79346	672	720	908	1195	1326
79031	672	720	908	1195	1326
79347	672	720	908	1195	1326

Bandera

Zip Code	0 Bedroom	1 Bedroom	2 Bedroom	3 Bedroom	4 Bedroom
78883	768	912	1116	1452	1800
78003	888	1044	1272	1632	2016
78055	708	828	1008	1296	1596
78885	864	1020	1236	1596	1956
78010	864	1020	1236	1596	1956
78884	864	1020	1236	1596	1956
78063	912	1080	1308	1680	2076
78023	1464	1728	2088	2700	3312

Bastrop

Zip Code	0 Bedroom	1 Bedroom	2 Bedroom	3 Bedroom	4 Bedroom
78659	1152	1320	1560	2004	2388
78662	1152	1320	1560	2004	2388
78617	1428	1620	1896	2436	2868
78959	1152	1320	1560	2004	2388
78616	1152	1320	1560	2004	2388
78650	1152	1320	1560	2004	2388
78602	1152	1320	1560	2004	2388
78957	1152	1320	1560	2004	2388
78941	1152	1320	1560	2004	2388
78621	1152	1320	1560	2004	2388
78953	1476	1668	1956	2520	2964
78612	1356	1536	1800	2316	2724
78942	1152	1320	1560	2004	2388
78653	1464	1656	1944	2496	2940

			ваую		
Zip Code	0 Bedroom	1 Bedroom	2 Bedroom	3 Bedroom	4 Bedroom
76380	672	780	908	1290	1326
			Bee		
Zip Code	0 Bedroom	1 Bedroom	2 Bedroom	3 Bedroom	4 Bedroom
78104	858	882	1160	1608	1835
78368	852	936	1176	1548	1848
78145	858	882	1160	1608	1835
78389	960	1068	1308	1728	2016
78125	858	882	1160	1608	1835
78071	858	882	1160	1608	1835
78391	858	882	1160	1608	1835
78142	858	882	1160	1608	1835
78146	858	882	1160	1608	1835
78162	858	882	1160	1608	1835
78102	858	882	1160	1608	1835
78119	792	912	1116	1440	1596
78387	852	936	1176	1548	1848
		•	Bell		
Zip Code	0 Bedroom	1 Bedroom	2 Bedroom	3 Bedroom	4 Bedroom
76534	708	720	912	1296	1560
76548	756	768	972	1380	1668
76559	744	744	948	1344	1620
76513	756	756	960	1368	1644
76537	1188	1344	1584	2040	2400
76570	768	876	1044	1488	1788
76502	900	912	1152	1632	1968
76504	840	852	1080	1536	1848
76547	756	768	972	1380	1668
76511	1152	1320	1560	2004	2388
76519	744	780	972	1380	1668
76579	828	828	1056	1500	1812
76557	744	780	1020	1356	1524
76554	768	780	984	1392	1680
76528	708	720	912	1296	1560
76539	732	732	948	1308	1524
76543	756	768	972	1380	1668
76544	924	924	1176	1668	2016
76542	828	828	1056	1500	1812
76540	756	768	972	1380	1668
76656	696	768	924	1308	1584
76503	756	768	972	1380	1668
76527	1152	1320	1560	2004	2388
76533	756	768	972	1380	1668
<u> </u>		i .		1	

76501	708	720	912	1296	1560
76549	816	816	1044	1488	1788
76541	708	720	912	1296	1560
76569	732	732	936	1332	1608
76571	1152	1320	1560	2004	2388
76508	840	852	1080	1536	1848
76564	764	769	978	1390	1674

Bexar

			Bexar		
Zip Code	0 Bedroom	1 Bedroom	2 Bedroom	3 Bedroom	4 Bedroom
78006	1092	1308	1632	2016	2556
78112	876	1032	1248	1608	1980
78052	672	816	960	1200	1536
78251	1116	1320	1596	2052	2532
78250	1008	1188	1440	1860	2280
78239	1128	1332	1608	2076	2556
78201	840	984	1200	1548	1908
78225	792	936	1140	1464	1812
78222	912	1068	1296	1668	2052
78217	972	1152	1392	1788	2208
78270	972	1152	1392	1788	2208
78268	972	1152	1392	1788	2208
78002	792	936	1140	1464	1812
78150	948	1116	1356	1752	2148
78263	948	1116	1356	1752	2148
78236	1464	1728	2100	2700	3336
78248	1248	1464	1776	2292	2820
78256	1284	1512	1836	2364	2916
78237	804	948	1152	1488	1824
78255	1428	1680	2040	2628	3240
78209	1104	1296	1572	2028	2496
78223	852	996	1212	1560	1920
78202	792	936	1128	1452	1788
78215	1380	1620	1968	2532	3120
78212	912	1068	1296	1668	2052
78233	1044	1224	1488	1920	2364
78224	912	1080	1308	1680	2076
78108	1464	1728	2100	2700	3336
78284	978	1153	1398	1800	2219
78294	972	1152	1392	1788	2208
78283	972	1152	1392	1788	2208
78241	972	1152	1392	1788	2208
78285	972	1152	1392	1788	2208
78101	948	1128	1368	1752	2160
78240	1104	1296	1572	2028	2496

78261	1440	1704	2064	2664	3276
78266	1464	1728	2100	2700	3336
78243	996	1176	1428	1836	2268
78234	1464	1728	2100	2700	3336
78232	1152	1356	1644	2112	2604
78231	1128	1332	1620	2088	2568
78296	972	1152	1392	1788	2208
78299	972	1152	1392	1788	2208
78291	972	1152	1392	1788	2208
78023	1464	1728	2088	2700	3312
78258	1368	1608	1956	2520	3108
78265	972	1152	1392	1788	2208
78216	1008	1188	1440	1860	2280
78220	900	1056	1284	1656	2040
78205	780	924	1116	1440	1776
78227	852	1008	1224	1572	1944
78206	972	1152	1392	1788	2208
78295	972	1152	1392	1788	2208
78009	888	972	1272	1632	1836
78073	732	876	1056	1344	1680
78260	1464	1728	2100	2700	3336
78252	1164	1380	1668	2148	2652
78207	768	900	1092	1404	1728
78203	804	948	1152	1488	1824
78221	828	972	1176	1512	1872
78204	876	1044	1260	1620	2004
78069	636	780	912	1140	1476
78279	972	1152	1392	1788	2208
78297	972	1152	1392	1788	2208
78288	972	1152	1392	1788	2208
78163	1080	1272	1548	1992	2460
78109	1188	1404	1704	2196	2700
78154	1224	1440	1752	2256	2784
78253	1344	1572	1920	2472	3036
78254	1248	1464	1776	2292	2820
78247	1128	1332	1608	2076	2556
78249	1212	1428	1728	2220	2748
78229	1044	1224	1488	1920	2364
78230	1080	1272	1548	1992	2460
78226	720	852	1032	1332	1644
78124	912	1068	1296	1668	2052
78278	972	1152	1392	1788	2208
78148	948	1116	1356	1752	2148
78152	996	1176	1428	1836	2268

78292	972	1152	1392	1788	2208
78238	936	1104	1344	1728	2136
78298	972	1152	1392	1788	2208
78259	1224	1440	1752	2256	2784
78213	996	1176	1428	1836	2268
78218	924	1092	1320	1704	2100
78208	768	900	1092	1404	1728
78210	792	936	1140	1464	1812
78214	816	960	1164	1500	1848
78228	828	984	1188	1536	1884
78246	972	1152	1392	1788	2208
78269	972	1152	1392	1788	2208
78235	1212	1428	1728	2220	2748
78293	972	1152	1392	1788	2208
78054	972	1152	1392	1788	2208
78015	1476	1764	2160	2736	3420
78245	1068	1260	1524	1968	2424
78257	1164	1380	1668	2148	2652
78244	1200	1416	1716	2208	2724
78264	912	1080	1296	1668	2064
78242	792	936	1140	1464	1812
78280	972	1152	1392	1788	2208
78211	828	984	1188	1536	1884
78219	912	1080	1308	1680	2076
78039	636	696	912	1164	1308

## Blanco

Zip Code	0 Bedroom	1 Bedroom	2 Bedroom	3 Bedroom	4 Bedroom
78606	780	924	1140	1440	1800
78671	863	924	1166	1442	1613
78669	1176	1332	1584	2040	2436
78070	1212	1440	1740	2244	2760
78027	996	1188	1464	1848	2304
78620	1224	1392	1632	2100	2472
78663	1260	1428	1680	2148	2532
78636	1188	1344	1584	2040	2400
78635	863	924	1166	1442	1613
78676	1332	1512	1776	2280	2688

## Borden

Zip Code	0 Bedroom	1 Bedroom	2 Bedroom	3 Bedroom	4 Bedroom
79351	636	744	912	1296	1536
79511	730	782	986	1301	1440
79356	696	792	972	1392	1680
79527	730	782	986	1301	1440
79738	730	782	986	1301	1440

79517	730	782	986	1301	1440
79713	732	732	912	1296	1560
			Bosque		
Zip Code	0 Bedroom	1 Bedroom	2 Bedroom	3 Bedroom	4 Bedroom
76457	689	708	931	1208	1262
76634	792	792	1008	1428	1728
76649	689	708	931	1208	1262
76652	689	708	931	1208	1262
76689	804	852	1080	1452	1572
76043	689	708	931	1208	1262
76633	900	960	1224	1620	1740
76690	689	708	931	1208	1262
76528	708	720	912	1296	1560
76637	689	708	931	1208	1262
76671	689	708	931	1208	1262
76665	689	708	931	1208	1262
			Bowie		
Zip Code	0 Bedroom	1 Bedroom	2 Bedroom	3 Bedroom	4 Bedroom
75567	984	984	1236	1548	1980
75570	720	720	912	1128	1452
75501	756	756	948	1188	1524
75561	768	768	960	1200	1536
75505	816	816	1020	1272	1632
75573	900	900	1128	1416	1812
75569	948	948	1188	1488	1908
75554	720	720	912	1128	1452
75504	816	816	1020	1272	1632
75599	803	804	1006	1255	1613
75503	936	936	1176	1464	1884
75559	720	720	912	1128	1452
75574	780	780	972	1212	1560
			Brazoria		
Zip Code	0 Bedroom	1 Bedroom	2 Bedroom	3 Bedroom	4 Bedroom
77581	1032	1344	1536	2004	2616
77430	984	1092	1272	1704	2172
77588	936	1248	1416	1848	2424
77578	900	1164	1332	1740	2280
77510	996	1080	1272	1704	2172
77584	1248	1632	1860	2436	3192
77583	984	1080	1272	1704	2172
77541	816	1080	1236	1656	2136
77515	816	1080	1236	1656	2136
77546	1392	1488	1776	2352	3024
77463	940	1242	1415	1852	2422

77480	816	1080	1236	1656	2136	
77511	984	1152	1308	1716	2244	
77566	984	1308	1488	1944	2544	
77516	936	1248	1416	1848	2424	
77517	1176	1260	1500	1992	2556	
77486	948	1248	1428	1872	2448	
77534	816	1080	1236	1656	2136	
77577	864	1128	1284	1692	2208	
77542	936	1248	1416	1848	2424	
77422	816	1080	1236	1656	2136	
77545	1536	1656	1968	2616	3348	
77512	936	1248	1416	1848	2424	
77444	984	1080	1272	1704	2172	
77431	940	1242	1415	1852	2422	
77531	816	1080	1236	1656	2136	
Drozonia						

Brazoria

Zip Code	0 Bedroom	1 Bedroom	2 Bedroom	3 Bedroom	4 Bedroom
77845	960	1068	1236	1752	2004
77802	948	1044	1212	1716	1968
77844	911	1009	1170	1662	1898
77840	936	1032	1200	1704	1944
77801	852	936	1092	1548	1776
77862	911	1009	1170	1662	1898
77807	912	1020	1176	1668	1908
77808	1020	1128	1308	1860	2124
77805	924	1020	1188	1692	1932
77881	924	1020	1188	1692	1932
77868	984	1068	1272	1704	2172
77803	840	936	1080	1536	1752
77842	924	1020	1188	1692	1932
77866	911	1009	1170	1662	1898
77843	924	1020	1188	1692	1932
77841	924	1020	1188	1692	1932
77806	924	1020	1188	1692	1932
77856	900	996	1152	1632	1872
77859	744	840	984	1416	1704

Brewster

Zip Code	0 Bedroom	1 Bedroom	2 Bedroom	3 Bedroom	4 Bedroom
79842	773	838	1045	1297	1525
79832	773	838	1045	1297	1525
79830	773	838	1045	1297	1525
79834	773	838	1045	1297	1525
79852	773	838	1045	1297	1525

Briscoe

Zip Code	0 Bedroom	1 Bedroom	2 Bedroom	3 Bedroom	4 Bedroom
79088	672	720	908	1290	1326
79257	672	720	908	1290	1326
79255	672	720	908	1290	1326
79226	684	768	984	1344	1524
			Brooks		
Zip Code	0 Bedroom	1 Bedroom	2 Bedroom	3 Bedroom	4 Bedroom
78355	672	720	908	1124	1326
78353	672	720	908	1124	1326
			Brown		
Zip Code	0 Bedroom	1 Bedroom	2 Bedroom	3 Bedroom	4 Bedroom
76827	680	778	1024	1366	1511
76804	680	778	1024	1366	1511
76471	680	778	1024	1366	1511
76474	680	778	1024	1366	1511
76432	680	778	1024	1366	1511
76890	680	778	1024	1366	1511
76442	680	778	1024	1366	1511
76803	680	778	1024	1366	1511
76802	680	778	1024	1366	1511
76857	680	778	1024	1366	1511
76443	768	792	1032	1392	1776
76878	680	778	1024	1366	1511
76801	680	778	1024	1366	1511
76823	680	778	1024	1366	1511
			Brown		
Zip Code	0 Bedroom	1 Bedroom	2 Bedroom	3 Bedroom	4 Bedroom
76567	744	840	984	1416	1704
76556	756	840	984	1416	1704
77878	888	984	1140	1620	1848
77836	768	852	984	1416	1704
77863	756	840	984	1416	1704
77852	911	1009	1170	1662	1898
77838	911	1009	1170	1662	1898
77879	744	840	984	1416	1704
		1	Burnet	'	
Zip Code	0 Bedroom	1 Bedroom	2 Bedroom	3 Bedroom	4 Bedroom
76550	684	696	912	1236	1248
76549	816	816	1044	1488	1788
78605	1344	1524	1788	2304	2700
78608	835	935	1090	1517	1523
76539	732	732	948	1308	1524
78657	835	935	1090	1517	1523
78654	1152	1320	1560	2004	2388

78669	1176	1332	1584	2040	2436
76527	1152	1320	1560	2004	2388
78611	835	935	1090	1517	1523
78639	835	935	1090	1517	1523
78642	1152	1320	1560	2004	2388
78663	1260	1428	1680	2148	2532
"		•	Caldwell		
Zip Code	0 Bedroom	1 Bedroom	2 Bedroom	3 Bedroom	4 Bedroon
78640	1476	1680	1968	2532	2976
78644	1152	1320	1560	2004	2388
78662	1152	1320	1560	2004	2388
78953	1476	1668	1956	2520	2964
78616	1152	1320	1560	2004	2388
78959	1152	1320	1560	2004	2388
78622	1152	1320	1560	2004	2388
78656	1152	1320	1560	2004	2388
78661	1152	1320	1560	2004	2388
78632	1152	1320	1560	2004	2388
78655	888	1020	1200	1548	1848
78666	1032	1176	1380	1776	2100
78648	840	948	1116	1440	1692
78610	1332	1512	1776	2280	2688
			Calhoun		
Zip Code	0 Bedroom	1 Bedroom	2 Bedroom	3 Bedroom	4 Bedroon
77978	658	869	990	1385	1446
77982	658	869	990	1385	1446
77979	792	912	1116	1440	1596
77983	658	869	990	1385	1446
77990	658	869	990	1385	1446
77465	658	869	990	1385	1446
			Callahan		
Zip Code	0 Bedroom	1 Bedroom	2 Bedroom	3 Bedroom	4 Bedroon
76464	768	792	1032	1392	1776
79510	768	792	1032	1392	1776
79504	768	792	1032	1392	1776
79601	768	792	1032	1392	1776
76437	768	792	1032	1392	1776
76469	768	792	1032	1392	1776
76443	768	792	1032	1392	1776
		792	1032	1392	1776
79602	768	1 / 2			
79602 79541	780	816	1056	1440	1800

70502					
78583	708	744	960	1236	1440
78526	876	924	1176	1524	1764
78550	732	768	984	1272	1476
78586	672	708	912	1176	1368
78593	672	708	912	1176	1368
78567	672	708	912	1176	1368
78568	718	757	964	1252	1447
78575	888	936	1188	1548	1788
78597	1020	1080	1368	1776	2052
78520	696	732	936	1212	1404
78592	672	708	912	1176	1368
78570	708	708	912	1176	1308
78559	672	708	912	1176	1368
78521	696	732	936	1212	1404
78535	756	792	1008	1308	1512
78569	744	768	972	1272	1428
78553	720	756	960	1248	1440
78566	756	792	1008	1308	1512
78552	828	876	1116	1452	1680
78551	720	756	960	1248	1440
78522	720	756	960	1248	1440
78523	720	756	960	1248	1440
			Camp		
Zip Code	0 Bedroom	1 Bedroom	2 Bedroom	3 Bedroom	4 Bedroom
75451	816	936	1104	1524	1752
75686	780	888	1044	1440	1656
75644	744	852	1008	1392	1596
75494	700			4 4 4 4 4	
	780	888	1044	1440	1656
	780	888	1044 Carson	1440	1656
Zip Code	0 Bedroom	1 Bedroom		3 Bedroom	1656 4 Bedroom
79068	I	1	Carson		4 Bedroom 1560
	0 Bedroom	1 Bedroom	Carson 2 Bedroom	3 Bedroom	4 Bedroom
79068	0 Bedroom 684	1 Bedroom 780	Carson 2 Bedroom 996	3 Bedroom 1344	4 Bedroom 1560
79068 79039	0 Bedroom 684 684	1 Bedroom 780 768	Carson 2 Bedroom 996 984	3 Bedroom 1344 1344	4 Bedroom 1560 1524
79068 79039 79097	0 Bedroom 684 684 768	1 Bedroom 780 768 876	Carson 2 Bedroom 996 984 1116	3 Bedroom 1344 1344 1512	4 Bedroom 1560 1524 1752
79068 79039 79097 79108	0 Bedroom 684 684 768	1 Bedroom 780 768 876	Carson 2 Bedroom 996 984 1116 1116	3 Bedroom 1344 1344 1512 1512	4 Bedroom 1560 1524 1752 1752
79068 79039 79097 79108 79080	0 Bedroom 684 684 768 768 708	1 Bedroom 780 768 876 876 804 780	Carson 2 Bedroom 996 984 1116 1116 1032 996 Cass	3 Bedroom 1344 1344 1512 1512 1404	4 Bedroom 1560 1524 1752 1752 1620
79068 79039 79097 79108 79080 79036	0 Bedroom 684 684 768 768 708 684	1 Bedroom 780 768 876 876 804 780  1 Bedroom	Carson 2 Bedroom 996 984 1116 1116 1032 996 Cass 2 Bedroom	3 Bedroom 1344 1344 1512 1512 1404 1344 3 Bedroom	4 Bedroom 1560 1524 1752 1752 1620 1560 4 Bedroom
79068 79039 79097 79108 79080 79036 Zip Code 75555	0 Bedroom 684 684 768 768 708 684	1 Bedroom 780 768 876 876 804 780	Carson 2 Bedroom 996 984 1116 1116 1032 996 Cass 2 Bedroom 908	3 Bedroom 1344 1344 1512 1512 1404 1344	4 Bedroom 1560 1524 1752 1752 1620 1560
79068 79039 79097 79108 79080 79036	0 Bedroom 684 684 768 768 708 684	1 Bedroom 780 768 876 876 804 780  1 Bedroom	Carson 2 Bedroom 996 984 1116 1116 1032 996 Cass 2 Bedroom	3 Bedroom 1344 1344 1512 1512 1404 1344 3 Bedroom	4 Bedroom 1560 1524 1752 1752 1620 1560 4 Bedroom
79068 79039 79097 79108 79080 79036 Zip Code 75555	0 Bedroom 684 684 768 768 708 684 0 Bedroom 672	1 Bedroom 780 768 876 876 804 780  1 Bedroom 690	Carson 2 Bedroom 996 984 1116 1116 1032 996 Cass 2 Bedroom 908	3 Bedroom  1344  1344  1512  1512  1404  1344  3 Bedroom  1273	4 Bedroom 1560 1524 1752 1752 1620 1560 4 Bedroom 1459
79068 79039 79097 79108 79080 79036 Zip Code 75555 75630 75638 75562	0 Bedroom 684 684 768 768 708 684  0 Bedroom 672 672 672 672	1 Bedroom 780 768 876 876 804 780  1 Bedroom 690 690	Carson 2 Bedroom 996 984 1116 1116 1032 996 Cass 2 Bedroom 908	3 Bedroom  1344  1344  1512  1512  1404  1344  3 Bedroom  1273  1273	4 Bedroom 1560 1524 1752 1752 1620 1560 4 Bedroom 1459 1459
79068 79039 79097 79108 79080 79036 Zip Code 75555 75630 75638	0 Bedroom 684 684 768 768 708 684  0 Bedroom 672 672 672	1 Bedroom 780 768 876 876 804 780  1 Bedroom 690 690 690	Carson 2 Bedroom 996 984 1116 1116 1032 996 Cass 2 Bedroom 908 908	3 Bedroom 1344 1344 1512 1512 1404 1344  3 Bedroom 1273 1273 1273	4 Bedroom 1560 1524 1752 1752 1620 1560  4 Bedroom 1459 1459

75566	672	690	908	1273	1459
75656	672	690	908	1273	1459
75551	672	690	908	1273	1459
75560	672	690	908	1273	1459
75572	672	690	908	1273	1459
75657	744	840	1056	1308	1428
75556	780	792	984	1224	1572
75568	672	690	908	1273	1459
			0 1		

#### Castro

Zip Code	0 Bedroom	1 Bedroom	2 Bedroom	3 Bedroom	4 Bedroom
79085	672	797	908	1290	1326
79045	672	797	908	1290	1326
79035	672	797	908	1290	1326
79347	672	797	908	1290	1326
79088	672	797	908	1290	1326
79043	672	797	908	1290	1326
79027	672	797	908	1290	1326
79042	684	768	984	1344	1524
79031	672	797	908	1290	1326
79052	672	797	908	1290	1326
79063	672	797	908	1290	1326

## Chambers

Zip Code	0 Bedroom	1 Bedroom	2 Bedroom	3 Bedroom	4 Bedroom
77661	984	1068	1272	1704	2172
77514	984	1068	1272	1704	2172
77535	984	1068	1272	1704	2172
77523	1116	1200	1428	1896	2436
77560	984	1068	1272	1704	2172
77580	1044	1128	1344	1776	2292
77521	1008	1092	1296	1716	2208
77597	984	1068	1272	1704	2172
77575	984	1068	1272	1704	2172
77665	984	1068	1272	1704	2172

### Cherokee

Zip Code	0 Bedroom	1 Bedroom	2 Bedroom	3 Bedroom	4 Bedroom
75766	617	709	928	1253	1258
75784	792	792	1044	1320	1596
75780	617	709	928	1253	1258
75925	617	709	928	1253	1258
75976	617	709	928	1253	1258
75789	984	996	1200	1512	1932
75764	617	709	928	1253	1258
75785	617	709	928	1253	1258
75969	617	709	928	1253	1258

1	1	1	1	1	
75772	617	709	928	1253	1258
75757	972	972	1176	1476	1920
75759	617	709	928	1253	1258
			Cherokee		
Zip Code	0 Bedroom	1 Bedroom	2 Bedroom	3 Bedroom	4 Bedroom
79259	782	804	1057	1307	1543
79230	782	804	1057	1307	1543
79095	782	804	1057	1307	1543
79201	782	804	1057	1307	1543
			Clay		
Zip Code	0 Bedroom	1 Bedroom	2 Bedroom	3 Bedroom	4 Bedroom
76228	816	900	1116	1524	1728
76305	660	732	912	1236	1464
76377	660	732	912	1236	1464
76261	792	876	1080	1476	1680
76379	660	732	912	1236	1464
76352	708	780	972	1320	1512
76389	660	732	912	1260	1512
76365	732	804	996	1356	1548
76310	780	864	1068	1452	1656
76357	672	744	924	1260	1464
76230	864	948	1176	1608	1824
			Cochran		
Zip Code	0 Bedroom	1 Bedroom	2 Bedroom	3 Bedroom	4 Bedroom
79314	672	720	908	1123	1354
79346	672	720	908	1123	1354
79336	672	720	908	1123	1354
79379	672	720	908	1123	1354
			Coke		
Zip Code	0 Bedroom	1 Bedroom	2 Bedroom	3 Bedroom	4 Bedroom
76933	672	690	908	1123	1326
76945	792	948	1188	1572	1956
76949	672	690	908	1123	1326
76905	912	1104	1380	1824	2268
76861	708	828	1068	1404	1704
			Coleman		
Zip Code	0 Bedroom	1 Bedroom	2 Bedroom	3 Bedroom	4 Bedroom
76845	722	742	976	1211	1322
76828	722	742	976	1211	1322
76884	722	742	976	1211	1322
79510	768	792	1032	1392	1776
79538	722	742	976	1211	1322
76443	768	792	1032	1392	1776
76823	722	742	976	1211	1322

76834	722	742	976	1211	1322
76882	722	742	976	1211	1322
76878	722	742	976	1211	1322
76888	722	742	976	1211	1322
76873	722	742	976	1211	1322
79519	780	816	1056	1440	1800

Collin

Zip Code	0 Bedroom	1 Bedroom	2 Bedroom	3 Bedroom	4 Bedroom
75070	1632	1740	2064	2628	3456
75023	1512	1620	1920	2448	3216
75013	1644	1752	2076	2652	3480
75093	1740	1860	2208	2820	3696
75078	1668	1788	2112	2688	3540
75071	1740	1848	2196	2796	3672
75094	1932	2064	2448	3120	4104
75495	996	1236	1464	1956	2340
75002	1692	1800	2136	2724	3576
75035	1932	2064	2448	3120	4104
75098	1656	1776	2100	2676	3516
75407	1344	1440	1704	2172	2856
75048	1596	1704	2016	2568	3372
75485	1512	1620	1920	2448	3216
75082	1740	1860	2208	2820	3696
75379	1512	1620	1920	2448	3216
75026	1512	1620	1920	2448	3216
75248	1500	1596	1896	2412	3180
75058	1008	1260	1500	2004	2388
75164	1272	1356	1608	2052	2688
75173	1260	1344	1596	2040	2676
75024	1884	2016	2388	3048	3996
75033	1392	1488	1764	2256	2952
75080	1380	1476	1752	2232	2928
75086	1512	1620	1920	2448	3216
75074	1452	1548	1836	2340	3072
75252	1452	1548	1836	2340	3072
75121	1291	1380	1634	2083	2736
75069	1296	1392	1644	2100	2748
75189	1608	1728	2040	2604	3420
75025	1644	1752	2076	2652	3480
75034	1680	1788	2124	2712	3552
75424	1260	1344	1596	2040	2676
75166	1932	2064	2448	3120	4104
75075	1440	1536	1824	2328	3048
75072	1512	1620	1920	2448	3216

75409	1920	2052	2424	3084	4056
75044	1416	1524	1800	2292	3012
75452	888	948	1128	1440	1884
75491	672	840	996	1332	1584
75009	1740	1848	2196	2796	3672
75370	1512	1620	1920	2448	3216
75007	1368	1464	1728	2208	2892
75087	1560	1668	1980	2520	3312
75442	1200	1272	1512	1932	2532
75454	1824	1956	2316	2952	3876
75287	1452	1548	1836	2340	3072
75097	1512	1620	1920	2448	3216

### Collinsworth

Zip Code	0 Bedroom	1 Bedroom	2 Bedroom	3 Bedroom	4 Bedroom
79230	672	720	908	1195	1326
79095	672	720	908	1195	1326
79251	672	720	908	1195	1326
79245	672	720	908	1195	1326
79079	672	720	908	1195	1326
79057	672	720	908	1195	1326

## Colorado

Zip Code	0 Bedroom	1 Bedroom	2 Bedroom	3 Bedroom	4 Bedroom
78935	722	742	976	1297	1424
78951	722	742	976	1297	1424
77475	722	742	976	1297	1424
78933	720	936	1092	1512	1872
78956	722	742	976	1297	1424
77434	722	742	976	1297	1424
77442	722	742	976	1297	1424
77474	804	1032	1212	1668	2076
77460	722	742	976	1297	1424
78962	722	742	976	1297	1424
78943	722	742	976	1297	1424
77964	722	742	976	1297	1424
78934	722	742	976	1297	1424
77435	984	1068	1272	1704	2172
77412	722	742	976	1297	1424
78950	780	936	1092	1512	1872
77470	722	742	976	1297	1424
78940	708	912	1068	1476	1824

### Comal

Zip Code	0 Bedroom	1 Bedroom	2 Bedroom	3 Bedroom	4 Bedroom
78623	1116	1296	1548	1992	2412
78163	1080	1272	1548	1992	2460

78135	978	1153	1398	1800	2219
78070	1212	1440	1740	2244	2760
78130	1080	1272	1548	1992	2460
78133	984	1152	1404	1812	2232
78006	1092	1308	1632	2016	2556
78015	1476	1764	2160	2736	3420
78154	1224	1440	1752	2256	2784
78131	1104	1296	1572	2028	2496
78132	1128	1332	1608	2076	2556
78266	1464	1728	2100	2700	3336
78108	1464	1728	2100	2700	3336
78676	1332	1512	1776	2280	2688
78606	780	924	1140	1440	1800
78666	1032	1176	1380	1776	2100

# Commanche

Zip Code	0 Bedroom	1 Bedroom	2 Bedroom	3 Bedroom	4 Bedroom
76471	672	797	908	1290	1378
76452	672	797	908	1290	1378
76446	672	797	908	1290	1378
76445	672	797	908	1290	1378
76468	672	797	908	1290	1378
76890	672	797	908	1290	1378
76444	672	797	908	1290	1378
76436	672	797	908	1290	1378
76432	672	797	908	1290	1378
76857	672	797	908	1290	1378
76455	672	797	908	1290	1378
76454	672	797	908	1290	1378
76442	672	797	908	1290	1378
76474	672	797	908	1290	1378

### Concho

Zip Code	0 Bedroom	1 Bedroom	2 Bedroom	3 Bedroom	4 Bedroom
76837	832	892	1124	1483	1642
76937	792	948	1188	1572	1956
76866	832	892	1124	1483	1642
76862	832	892	1124	1483	1642
76940	792	948	1188	1572	1956
76861	708	828	1068	1404	1704
76875	832	892	1124	1483	1642

# Cooke

Zip Code	0 Bedroom	1 Bedroom	2 Bedroom	3 Bedroom	4 Bedroom
76252	828	919	1120	1513	1518
76234	1092	1104	1260	1692	1788
76265	828	919	1120	1513	1518

76241	828	919	1120	1513	1518
76238	828	919	1120	1513	1518
76266	1356	1452	1716	2184	2868
76271	936	1176	1392	1860	2220
76271	828	919	1120	1513	1518
76240	792	996	1188	1513	1896
76272	1356	1452	1716	2184	2868
76272	1188	1272	1512	1932	2532
76263	828	919	1120	1513	1518
76273	888	1116	1320	-	
76273	828	919	1120	1764 1513	2100 1518
	948			-	
76233		1188	1416	1896	2256
76253	828	919	1120	1513	1518
Zip Code	0 Bedroom	1 Bedroom	Coryell 2 Bedroom	3 Bedroom	4 Bedroom
76566	708	708	912	1284	4 Beardoni 1536
76525	708	708	912	1284	1524
76634	792	792	1008	1428	1728
76598	792	792	1008	1428	1728
76549	816	816	1044	1488	1788
76599	792	792	1008	1428	1728
76526	764	769	978	1390	1674
76557	744	780	1020	1356	1524
76538	816	816	1044	1488	1800
76539	732	732	948	1308	1524
76522	744	744	948	1344	1608
76544	924	924	1176	1668	2016
76528	708	720	912	1296	1560
76689	804	852	1080	1452	1572
76596	792	792	1008	1428	1728
76597	708	720	912	1296	1560
76638	924	984	1260	1668	1788
76657	912	960	1236	1644	1752
76561	744	780	1020	1356	1560
76558	764	769	978	1390	1674
7:m 0! -	O Do di	1 De d	Cottle	2 Dad	4 D a alia
Zip Code	0 Bedroom	1 Bedroom	2 Bedroom	3 Bedroom	4 Bedroom
79252	672	720	908	1123	1555
79223	672	720	908 Crano	1123	1555
Zip Code	0 Bedroom	1 Bedroom	Crane 2 Bedroom	3 Bedroom	4 Bedroom
79731	686	736	928	1272	1355
79766	1212	1224	1512	1872	2544
77700	1212	1224	Crockett	1072	2044
Zip Code	0 Bedroom	1 Bedroom	2 Bedroom	3 Bedroom	4 Bedroom
Lip code	ס חבמו ממווו	ו חבמו ממווו	Z DEGLOUIII	2 DEGLOCITI	T DEGLOCITI

76943	672	720	908	1198	1326		
			Crosby				
Zip Code	0 Bedroom	1 Bedroom	2 Bedroom	3 Bedroom	4 Bedroom		
79357	696	792	972	1392	1680		
79243	696	792	972	1392	1680		
79235	696	792	972	1392	1680		
79356	696	792	972	1392	1680		
79343	696	792	972	1392	1680		
79370	696	792	972	1392	1680		
79322	696	792	972	1392	1680		
			Culberson				
Zip Code	0 Bedroom	1 Bedroom	2 Bedroom	3 Bedroom	4 Bedroom		
79855	600	756	912	1128	1560		
79847	912	1140	1368	1692	2340		
		•	Dallam				
Zip Code	0 Bedroom	1 Bedroom	2 Bedroom	3 Bedroom	4 Bedroom		
79022	679	805	918	1135	1414		
79084	679	805	918	1135	1414		
79087	679	805	918	1135	1414		
79051	679	805	918	1135	1414		
		Dallas					
Zip Code	0 Bedroom	1 Bedroom	2 Bedroom	3 Bedroom	4 Bedroom		
75043	1272	1356	1608	2052	2688		
75054	1692	1908	2280	3024	3768		
75049	1224	1308	1548	1968	2592		
75041	1152	1224	1452	1848	2436		
75039	1932	2064	2448	3120	4104		
75115	1320	1404	1668	2124	2796		
75172	1008	1068	1272	1620	2124		
75212	996	1068	1260	1608	2112		
75219	1824	1956	2316	2952	3876		
75203	972	1044	1236	1572	2064		
75251	1500	1596	1896	2412	3180		
75233	1116	1200	1416	1800	2376		
75253	1152	1236	1464	1872	2448		
75053	1188	1296	1536	1992	2568		
75315	1224	1308	1548	1968	2592		
75342	1224	1308	1548	1968	2592		
75016	1224	1308	1548	1968	2592		
75380	1224	1308	1548	1968	2592		
75398	1224	1308	1548	1968	2592		
75015	1224	1308	1548	1968	2592		
75042	1056	1128	1332	1692	2232		
75048	1596	1704	2016	2568	3372		

		1	1	l I	
75038	1356	1452	1716	2184	2868
75044	1416	1524	1800	2292	3012
75134	1200	1272	1512	1932	2532
75180	1164	1248	1476	1884	2472
75181	1932	2064	2448	3120	4104
75019	1584	1692	2004	2556	3360
75011	1272	1356	1608	2052	2688
75080	1380	1476	1752	2232	2928
75214	1392	1488	1764	2244	2952
75229	1176	1260	1488	1896	2496
75225	1932	2064	2448	3120	4104
75240	1212	1296	1536	1956	2568
75241	1092	1164	1380	1764	2316
75238	1200	1272	1512	1932	2532
75356	1224	1308	1548	1968	2592
75082	1740	1860	2208	2820	3696
76065	1332	1428	1692	2160	2832
75336	1224	1308	1548	1968	2592
75099	1224	1308	1548	1968	2592
75250	1224	1308	1548	1968	2592
75061	1164	1248	1476	1884	2472
75001	1776	1896	2244	2856	3756
75014	1224	1308	1548	1968	2592
75081	1560	1668	1980	2520	3312
75088	1776	1896	2244	2856	3756
75211	1032	1104	1308	1668	2184
75217	972	1032	1224	1560	2052
75216	912	972	1152	1464	1932
75222	1224	1308	1548	1968	2592
75224	972	1032	1224	1560	2052
75207	1836	1968	2328	2964	3900
75254	1416	1512	1788	2280	2988
75236	1104	1176	1392	1776	2328
75235	1428	1524	1812	2304	3036
75246	936	1008	1188	1512	1992
75154	1344	1440	1704	2172	2856
75187	1224	1308	1548	1968	2592
75354	1224	1308	1548	1968	2592
75017	1224	1308	1548	1968	2592
75030	1224	1308	1548	1968	2592
75242	1224	1308	1548	1968	2592
75047	1224	1308	1548	1968	2592
75146	1224	1308	1548	1968	2592
				+	
75201	1932	2064	2448	3120	4104

75116	1164	1248	1476	1884	2472
75098	1656	1776	2100	2676	3516
75244	1608	1728	2040	2604	3420
75234	1320	1404	1668	2124	2796
75046	1224	1308	1548	1968	2592
75125	1188	1272	1500	1908	2508
75339	1224	1308	1548	1968	2592
76051	1488	1692	2016	2676	3336
75040	1188	1272	1500	1908	2508
75141	1152	1224	1452	1848	2436
75006	1332	1428	1692	2160	2832
75089	1896	2028	2400	3060	4020
75223	1056	1128	1332	1692	2232
75226	1392	1488	1764	2244	2952
75237	1056	1128	1332	1692	2232
75374	1224	1308	1548	1968	2592
75360	1224	1308	1548	1968	2592
75045	1224	1308	1548	1968	2592
75138	1224	1308	1548	1968	2592
75287	1452	1548	1836	2340	3072
75390	1224	1308	1548	1968	2592
75378	1224	1308	1548	1968	2592
75052	1356	1488	1764	2280	2940
75149	1164	1248	1476	1884	2472
75159	1140	1212	1440	1836	2412
75182	1680	1836	2196	2832	3756
75106	1224	1308	1548	1968	2592
75218	1308	1392	1656	2112	2772
75204	1932	2064	2448	3120	4104
75206	1596	1716	2028	2580	3396
75205	1764	1884	2232	2844	3732
75210	852	912	1080	1380	1812
75227	1056	1128	1332	1692	2232
75248	1500	1596	1896	2412	3180
75232	1104	1188	1404	1788	2352
75249	1680	1788	2124	2712	3552
75085	1224	1308	1548	1968	2592
75270	1224	1308	1548	1968	2592
75261	1128	1284	1524	2028	2520
75260	1291	1380	1634	2083	2736
75372	1224	1308	1548	1968	2592
75062	1200	1272	1512	1932	2532
75208	1236	1332	1572	2004	2628
70200					

75231	1164	1248	1476	1884	2472
75243	1200	1272	1512	1932	2532
75247	984	1056	1248	1596	2088
75376	1224	1308	1548	1968	2592
75381	1224	1308	1548	1968	2592
75357	1224	1308	1548	1968	2592
75367	1224	1308	1548	1968	2592
75382	1224	1308	1548	1968	2592
75313	1224	1308	1548	1968	2592
75252	1452	1548	1836	2340	3072
75221	1224	1308	1548	1968	2592
75059	1291	1380	1634	2083	2736
75050	1224	1320	1572	2016	2616
75060	1092	1164	1380	1764	2316
75051	1044	1128	1332	1704	2232
75063	1656	1776	2100	2676	3516
75137	1440	1536	1824	2328	3048
75150	1284	1380	1632	2076	2736
75007	1368	1464	1728	2208	2892
75083	1224	1308	1548	1968	2592
75104	1536	1644	1944	2472	3252
75215	924	996	1176	1500	1968
75202	1740	1848	2196	2796	3672
75220	1140	1212	1440	1836	2412
75228	1044	1116	1320	1680	2208
75230	1200	1284	1524	1944	2556
75123	1224	1308	1548	1968	2592
75185	1224	1308	1548	1968	2592
75067	1416	1524	1800	2292	3012
75355	1224	1308	1548	1968	2592
75371	1224	1308	1548	1968	2592
			Dawson		
7ip Code	0 Bedroom	1 Bedroom	2 Bedroom	3 Bedroom	4 Bedroom

Zip Code	0 Bedroom	1 Bedroom	2 Bedroom	3 Bedroom	4 Bedroom
79377	672	797	908	1228	1232
79351	636	744	912	1296	1536
79331	732	732	912	1296	1560
79713	732	732	912	1296	1560

## Deaf Smith

Zip Code	0 Bedroom	1 Bedroom	2 Bedroom	3 Bedroom	4 Bedroom
79035	816	822	1081	1337	1466
79098	816	936	1200	1548	1872
79045	816	822	1081	1337	1466
79001	816	936	1188	1464	1860
79015	720	828	1056	1428	1656

79092	840	960	1224	1512	1920
79025	816	822	1081	1337	1466
		•	Delta	1	
Zip Code	0 Bedroom	1 Bedroom	2 Bedroom	3 Bedroom	4 Bedroon
75469	1020	1080	1284	1632	2148
75441	672	768	908	1290	1326
75415	672	768	908	1290	1326
75432	672	768	908	1290	1326
75450	672	768	908	1290	1326
75428	1020	1080	1284	1632	2148
75448	1020	1080	1284	1632	2148
			Delta		
Zip Code	0 Bedroom	1 Bedroom	2 Bedroom	3 Bedroom	4 Bedroor
75022	1932	2064	2448	3120	4092
75034	1680	1788	2124	2712	3552
76209	1176	1260	1488	1896	2496
76227	1920	2052	2424	3084	4056
75078	1668	1788	2112	2688	3540
75056	1584	1692	2004	2556	3360
75065	1404	1500	1776	2268	2976
75028	1932	2064	2448	3120	4104
75287	1452	1548	1836	2340	3072
76208	1380	1464	1740	2220	2916
76249	1380	1476	1752	2232	2928
76258	1188	1272	1512	1932	2532
75007	1368	1464	1728	2208	2892
76177	1464	1644	1956	2580	3240
76234	1092	1104	1260	1692	1788
75068	1872	2004	2376	3024	3972
75036	1356	1452	1716	2184	2868
75029	1356	1452	1716	2184	2868
76052	1620	1812	2160	2856	3564
76207	1332	1416	1680	2136	2808
76210	1572	1680	1992	2544	3336
76262	1380	1512	1788	2316	2988
76226	1932	2064	2448	3120	4104
76202	1356	1452	1716	2184	2868
75010	1488	1596	1884	2400	3156
75033	1392	1488	1764	2256	2952
75077	1656	1776	2100	2676	3516
75093	1740	1860	2208	2820	3696
7/047	4507	1 / 1 /	1011	0.470	0050

76205	1236	1332	1572	2004	2628
75019	1584	1692	2004	2556	3360
76272	1356	1452	1716	2184	2868
75067	1416	1524	1800	2292	3012
75011	1272	1356	1608	2052	2688
76266	1356	1452	1716	2184	2868
76078	1260	1284	1464	1956	2112
76206	1356	1452	1716	2184	2868
76203	1291	1380	1634	2083	2736
75024	1884	2016	2388	3048	3996
75027	1356	1452	1716	2184	2868
76092	1572	1776	2112	2796	3492
76201	1164	1248	1476	1884	2472
76259	1368	1464	1740	2220	2904
76204	1356	1452	1716	2184	2868
75035	1932	2064	2448	3120	4104
			Dewitt		
Zip Code	0 Bedroom	1 Bedroom	2 Bedroom	3 Bedroom	4 Bedroor
77995	792	912	1116	1440	1596
77984	781	913	1056	1388	1522
77994	781	913	1056	1388	1522
77967	781	913	1056	1388	1522
78151	781	913	1056	1388	1522
77954	781	913	1056	1388	1522
78141	781	913	1056	1388	1522
77989	781	913	1056	1388	1522
77974	948	1032	1284	1644	1884
78629	781	913	1056	1388	1522
78164	804	912	1116	1440	1596
			Dickens		
Zip Code	0 Bedroom	1 Bedroom	2 Bedroom	3 Bedroom	4 Bedroor
79220	672	720	908	1198	1326
79229	672	720	908	1198	1326
79243	696	792	972	1392	1680
79256	672	720	908	1198	1326
79370	696	792	972	1392	1680
	•	•	Dimmit		
Zip Code	0 Bedroom	1 Bedroom	2 Bedroom	3 Bedroom	4 Bedroor
78830	696	715	941	1241	1374

Donley

Zip Code	0 Bedroom	1 Bedroom	2 Bedroom	3 Bedroom	4 Bedroom
79226	684	768	984	1344	1524
79237	672	690	908	1217	1326
79057	672	690	908	1217	1326
79240	672	690	908	1217	1326
79065	672	690	908	1217	1326
			Duval		
Zip Code	0 Bedroom	1 Bedroom	2 Bedroom	3 Bedroom	4 Bedroom
78376	672	720	908	1272	1277
78332	672	720	908	1272	1277
78349	672	720	908	1272	1277
78357	672	720	908	1272	1277
78341	672	720	908	1272	1277
78384	672	720	908	1272	1277
		1	Eastland		
Zip Code	0 Bedroom	1 Bedroom	2 Bedroom	3 Bedroom	4 Bedroom
76437	768	792	1032	1392	1776
76445	604	797	908	1123	1232
76454	604	797	908	1123	1232
76464	768	792	1032	1392	1776
76470	604	797	908	1123	1232
76442	604	797	908	1123	1232
76471	604	797	908	1123	1232
76466	604	797	908	1123	1232
76435	604	797	908	1123	1232
76448	604	797	908	1123	1232
		1	Ector	1	
Zip Code	0 Bedroom	1 Bedroom	2 Bedroom	3 Bedroom	4 Bedroom
79769	1068	1116	1476	1824	2124
79707	1440	1440	1776	2196	3036
79760	1068	1116	1476	1824	2124
79758	1212	1224	1512	1872	2544
79741	1044	1104	1452	1800	2088
79765	1524	1584	2052	2532	3108
79768	1068	1116	1476	1824	2124
79763	984	1044	1368	1692	2004
79764	1044	1104	1452	1800	2088
79766	1212	1224	1512	1872	2544
79776	1061	1121	1475	1823	2125
79761	972	1032	1356	1680	2004
79762	1140	1200	1584	1956	2280
79759	984	1032	1356	1680	2004
		1	Edwards		
			Luvvarus		

78828	730	782	986	1301	1440
78840	730	782	986	1301	1440
78833	730	782	986	1301	1440
78880	730	782	986	1301	1440

El Paso

Zip Code	0 Bedroom	1 Bedroom	2 Bedroom	3 Bedroom	4 Bedroom
79922	696	876	1056	1476	1812
79916	1008	1260	1512	2112	2592
79911	1008	1260	1512	2112	2592
79821	600	756	912	1272	1560
79926	672	840	1008	1404	1728
79943	672	840	1008	1404	1728
79947	672	840	1008	1404	1728
79940	672	840	1008	1404	1728
79905	600	756	912	1272	1560
79907	624	780	936	1308	1608
79928	756	948	1140	1596	1956
79915	600	756	912	1272	1560
79918	672	840	1008	1404	1728
79948	672	840	1008	1404	1728
79951	672	840	1008	1404	1728
79838	600	756	912	1272	1560
79950	672	840	1008	1404	1728
79910	672	840	1008	1404	1728
79836	600	756	912	1272	1560
79913	672	840	1008	1404	1728
79914	672	840	1008	1404	1728
79931	672	840	1008	1404	1728
79953	672	840	1008	1404	1728
79901	600	756	912	1272	1560
79906	1008	1260	1512	2112	2592
79835	600	756	912	1272	1560
79912	792	996	1188	1656	2028
79997	672	840	1008	1404	1728
79929	672	840	1008	1404	1728
79954	672	840	1008	1404	1728
79942	672	840	1008	1404	1728
79968	672	840	1008	1404	1728
79849	600	756	912	1272	1560
79903	600	756	912	1272	1560
79936	804	1008	1212	1692	2076
79924	672	840	1008	1404	1728
79932	696	876	1044	1464	1788
79941	672	840	1008	1404	1728

79927	600	756	912	1272	1560
79925	768	960	1152	1608	1968
79930	672	840	1008	1404	1728
79952	672	840	1008	1404	1728
79853	600	756	912	1272	1560
79945	672	840	1008	1404	1728
79904	612	768	924	1296	1584
79938	840	1056	1260	1764	2160
79996	672	840	1008	1404	1728
79908	1008	1260	1512	2112	2592
79937	672	840	1008	1404	1728
79917	672	840	1008	1404	1728
79995	672	840	1008	1404	1728
79944	672	840	1008	1404	1728
79949	672	840	1008	1404	1728
79902	600	756	912	1272	1560
79935	660	828	996	1392	1704
79934	912	1140	1368	1908	2340
79923	672	840	1008	1404	1728
79946	672	840	1008	1404	1728
79955	672	840	1008	1404	1728

Ellis

Zip Code	0 Bedroom	1 Bedroom	2 Bedroom	3 Bedroom	4 Bedroom
75167	1656	1776	2100	2676	3516
76050	960	1092	1296	1716	2148
76041	1152	1236	1464	1860	2448
75154	1344	1440	1704	2172	2856
75165	1128	1200	1428	1824	2388
76651	948	1008	1200	1524	2004
76626	1188	1272	1500	1908	2508
76670	1116	1200	1416	1800	2376
76063	1428	1620	1932	2568	3192
76064	1116	1200	1416	1800	2376
76623	984	1056	1248	1596	2088
76055	1188	1272	1500	1908	2508
75125	1188	1272	1500	1908	2508
76641	1188	1272	1500	1908	2508
75152	1260	1344	1596	2040	2676
76065	1332	1428	1692	2160	2832
75119	1044	1116	1320	1680	2208
75146	1224	1308	1548	1968	2592
75168	1188	1272	1500	1908	2508
76084	1020	1152	1368	1812	2268
75104	1536	1644	1944	2472	3252

75101	1032	1104	1308	1668	2184
		•	Erath		
Zip Code	0 Bedroom	1 Bedroom	2 Bedroom	3 Bedroom	4 Bedroom
76457	860	866	1050	1418	1424
76433	860	866	1050	1418	1424
76444	860	866	1050	1418	1424
76436	860	866	1050	1418	1424
76402	860	866	1050	1418	1424
76470	860	866	1050	1418	1424
76446	860	866	1050	1418	1424
76401	860	866	1050	1418	1424
76462	960	1068	1272	1692	2100
76445	860	866	1050	1418	1424
76649	860	866	1050	1418	1424
76690	860	866	1050	1418	1424
76465	860	866	1050	1418	1424
76453	860	866	1050	1418	1424
76461	860	866	1050	1418	1424
76463	860	866	1050	1418	1424
		1 222	Falls		
Zip Code	0 Bedroom	1 Bedroom	2 Bedroom	3 Bedroom	4 Bedroom
76685	840	948	1140	1620	1944
76629	744	840	984	1416	1704
76682	852	924	1164	1572	1752
76706	816	864	1104	1464	1572
76630	864	924	1176	1560	1668
76642	672	768	912	1296	1560
76579	828	828	1056	1500	1812
76519	744	780	972	1380	1668
76570	768	876	1044	1488	1788
76661	672	756	912	1296	1560
76653	864	984	1176	1668	2016
76632	1008	1140	1368	1944	2340
76656	696	768	924	1308	1584
76524	888	960	1212	1620	1776
76655	948	1020	1296	1728	1860
76680	708	792	948	1344	1596
76664	756	804	1032	1368	1512
		1 35.	Fannin		
Zip Code	0 Bedroom	1 Bedroom	2 Bedroom	3 Bedroom	4 Bedroom
75424	1260	1344	1596	2040	2676
75452	888	948	1128	1440	1884
75490	996	1260	1488	1992	2376
75446	728	748	984	1398	1482

75413	728	748	984	1398	1482
75443	728	748	984	1398	1482
75447	728	748	984	1398	1482
75488	728	748	984	1398	1482
75438	728	748	984	1398	1482
75449	924	996	1176	1500	1968
75423	1068	1140	1356	1728	2268
75492	728	748	984	1398	1482
75491	672	840	996	1332	1584
75476	728	748	984	1398	1482
75479	792	996	1188	1584	1896
75439	728	748	984	1398	1482
75475	728	748	984	1398	1482
75496	876	948	1116	1428	1872
75418	728	748	984	1398	1482
75414	720	864	1044	1404	1620

Fayette

Zip Code	0 Bedroom	1 Bedroom	2 Bedroom	3 Bedroom	4 Bedroom
78954	720	936	1092	1512	1872
78956	749	769	1012	1367	1372
78938	749	769	1012	1367	1372
78949	749	769	1012	1367	1372
78952	749	769	1012	1367	1372
78941	1152	1320	1560	2004	2388
78946	749	769	1012	1367	1372
78959	1152	1320	1560	2004	2388
78950	780	936	1092	1512	1872
78940	708	912	1068	1476	1824
78962	749	769	1012	1367	1372
78945	1152	1320	1560	2004	2388
78963	749	769	1012	1367	1372
78932	749	769	1012	1367	1372
78942	1152	1320	1560	2004	2388
78934	749	769	1012	1367	1372
78935	749	769	1012	1367	1372
78960	749	769	1012	1367	1372
78957	1152	1320	1560	2004	2388

Fisher

Zip Code	0 Bedroom	1 Bedroom	2 Bedroom	3 Bedroom	4 Bedroom
79546	672	720	908	1225	1326
79556	672	720	908	1225	1326
79534	672	720	908	1225	1326
79520	768	792	1032	1392	1776
79545	672	720	908	1225	1326

79526	672	720	908	1225	1326
79543	672	720	908	1225	1326
79561	768	792	1032	1392	1776
79560	780	828	1068	1452	1800

Floyd

Zip Code	0 Bedroom	1 Bedroom	2 Bedroom	3 Bedroom	4 Bedroom
79258	731	750	988	1220	1442
79231	731	750	988	1220	1442
79241	731	750	988	1220	1442
79235	696	792	972	1392	1680
79221	731	750	988	1220	1442
79227	730	782	986	1301	1440
79248	730	782	986	1301	1440
76384	730	782	986	1301	1440

Fort Bend

Zip Code	0 Bedroom	1 Bedroom	2 Bedroom	3 Bedroom	4 Bedroom
77471	1092	1164	1392	1848	2376
77450	1452	1560	1860	2472	3168
77545	1536	1656	1968	2616	3348
77085	1188	1272	1512	2004	2580
77417	1020	1104	1308	1740	2232
77053	1260	1356	1608	2136	2736
77477	1380	1476	1764	2340	3000
77497	1452	1560	1860	2472	3168
77082	1284	1380	1644	2184	2796
77479	1704	1824	2172	2880	3696
77494	1704	1824	2172	2880	3696
77423	984	1068	1272	1704	2172
77435	984	1068	1272	1704	2172
77476	984	1068	1272	1728	2172
77083	1128	1212	1440	1908	2448
77478	1572	1680	2004	2664	3420
77461	1008	1080	1284	1704	2184
77485	984	1068	1272	1704	2172
77584	1248	1632	1860	2436	3192
77459	1704	1824	2172	2880	3696
77498	1608	1728	2052	2724	3492
77406	1392	1500	1788	2376	3048
77441	1152	1248	1488	1992	2544
77430	984	1092	1272	1704	2172
77493	1488	1608	1908	2532	3252
77481	1212	1332	1572	2088	2688
77031	984	1068	1272	1704	2172
77420	1452	1560	1860	2472	3168

77099	1068	1152	1368	1812	2328
77583	984	1080	1272	1704	2172
77489	1440	1536	1836	2436	3132
77496	1452	1560	1860	2472	3168
77464	984	1068	1272	1728	2172
77407	1596	1716	2040	2712	3480
77444	984	1080	1272	1704	2172
77487	1452	1560	1860	2472	3168
77469	1176	1260	1500	1992	2556
77451	996	1080	1284	1728	2184

### Franklin

Zip Code	0 Bedroom	1 Bedroom	2 Bedroom	3 Bedroom	4 Bedroom
75494	780	888	1044	1440	1656
75478	767	793	1037	1313	1577
75487	767	793	1037	1313	1577
75480	767	793	1037	1313	1577
75455	767	793	1037	1313	1577
75481	767	793	1037	1313	1577
75457	767	793	1037	1313	1577

#### Freestone

Zip Code	0 Bedroom	1 Bedroom	2 Bedroom	3 Bedroom	4 Bedroom
75859	672	690	908	1229	1373
75860	672	690	908	1229	1373
75840	672	690	908	1229	1373
76693	672	690	908	1229	1373
75831	672	690	908	1229	1373
75838	672	690	908	1229	1373
75848	672	690	908	1229	1373
75855	672	690	908	1229	1373
76667	672	690	908	1229	1373

### Frio

Zip Code	0 Bedroom	1 Bedroom	2 Bedroom	3 Bedroom	4 Bedroom
78017	763	905	1031	1384	1505
78057	768	828	1092	1404	1572
78005	660	840	960	1188	1536
78061	763	905	1031	1384	1505
78016	660	720	936	1224	1440

## Gaines

Zip Code	0 Bedroom	1 Bedroom	2 Bedroom	3 Bedroom	4 Bedroom
79323	672	720	908	1265	1326
79359	672	720	908	1265	1326
79342	672	720	908	1265	1326
79360	672	720	908	1265	1326

Galveston

77565         1332         1428         1704         2256         2904           77539         1080         1164         1380         1836         2352           77546         1392         1488         1776         2352         3024           77558         984         1068         1272         1704         2172           77518         984         1068         1272         1704         2172           77551         1104         1188         1416         1884         2412           77550         1104         1188         1416         1884         2412           77590         984         1068         1272         1704         2172           77510         996         1080         1272         1704         2172           77551         1996         1188         1416         1884         2412           77551         1996         1188         1416         1884         2412           77553         1104         1188         1416         1884         2412           77553         1092         1176         1404         1860         2388           77581         1032         1344 </th <th>Zip Code</th> <th>0 Bedroom</th> <th>1 Bedroom</th> <th>2 Bedroom</th> <th>3 Bedroom</th> <th>4 Bedroom</th>	Zip Code	0 Bedroom	1 Bedroom	2 Bedroom	3 Bedroom	4 Bedroom
77546         1392         1488         1776         2352         3024           77568         984         1068         1272         1704         2172           77518         984         1068         1272         1704         2172           77552         1104         1188         1416         1884         2412           77550         984         1068         1272         1704         2172           77510         996         1080         1272         1704         2172           77510         996         1080         1272         1704         2172           77554         1140         1224         1464         1944         2496           77553         1104         1188         1416         1884         2412           77551         1092         1176         1404         1860         2388           77581         1032         1344         1536         2004         2616           77523         984         1068         1272         1704         2172           77517         1176         1260         1500         1992         2556           77553         1440         1548 <td>77565</td> <td>1332</td> <td>1428</td> <td>1704</td> <td>2256</td> <td>2904</td>	77565	1332	1428	1704	2256	2904
77568         984         1068         1272         1704         2172           77518         984         1068         1272         1704         2172           77552         1104         1188         1416         1884         2412           77650         1104         1188         1416         1884         2412           77590         984         1068         1272         1704         2172           77510         996         1080         1272         1704         2172           77554         1140         1224         1464         1944         2496           77553         1104         1188         1416         1884         2412           77551         1092         1176         1404         1860         2388           77581         1032         1344         1536         2004         2616           77623         984         1068         1272         1704         2172           77517         1176         1260         1500         1992         2556           77563         984         1068         1272         1704         2172           77571         1176         1260 <td>77539</td> <td>1080</td> <td>1164</td> <td>1380</td> <td>1836</td> <td>2352</td>	77539	1080	1164	1380	1836	2352
77568         984         1068         1272         1704         2172           77518         984         1068         1272         1704         2172           77552         1104         1188         1416         1884         2412           77650         1104         1188         1416         1884         2412           77590         984         1068         1272         1704         2172           77510         996         1080         1222         1704         2172           77554         1140         1224         1464         1944         2496           77553         1104         1188         1416         1884         2412           77551         1092         1176         1404         1860         2388           77581         1032         1344         1536         2004         2616           77633         984         1068         1272         1704         2172           77517         1176         1260         1500         1992         2556           77553         984         1068         1272         1704         2172           77573         1440         1548 <td>77546</td> <td>1392</td> <td>1488</td> <td>1776</td> <td>2352</td> <td>3024</td>	77546	1392	1488	1776	2352	3024
77518         984         1068         1272         1704         2172           77552         1104         1188         1416         1884         2412           77550         1104         1188         1416         1884         2412           77590         984         1068         1272         1704         2172           77510         996         1080         1272         1704         2172           77554         1140         1224         1464         1944         2496           77553         1104         1188         1416         1884         2412           77551         1092         1176         1404         1860         2388           77551         1092         1176         1404         1860         2388           77551         1032         1344         1536         2004         2616           77623         984         1068         1272         1704         2172           77517         1176         1260         1500         1992         2556           77563         984         1068         1272         1704         2172           77577         1173         1440 <td>77568</td> <td>984</td> <td>1068</td> <td>1272</td> <td>1704</td> <td></td>	77568	984	1068	1272	1704	
77650         1104         1188         1416         1884         2412           77590         984         1068         1272         1704         2172           77510         996         1080         1272         1704         2172           77554         1140         1224         1464         1944         2496           77553         1104         1188         1416         1884         2412           77551         1092         1176         1404         1860         2388           77581         1032         1344         1536         2004         2616           77623         984         1068         1272         1704         2172           77517         1176         1260         1500         1992         2556           77563         984         1068         1272         1704         2172           77517         1176         1260         1500         1992         2556           77553         1440         1548         1848         2448         3144           77591         1032         1104         1320         1752         2244           77549         1104         1188 </td <td>77518</td> <td>984</td> <td>1068</td> <td>1272</td> <td>1704</td> <td></td>	77518	984	1068	1272	1704	
77590         984         1068         1272         1704         2172           77510         996         1080         1272         1704         2172           77554         1140         1224         1464         1944         2496           77553         1104         1188         1416         1884         2412           77551         1092         1176         1404         1860         2388           77581         1032         1344         1536         2004         2616           77623         984         1068         1272         1704         2172           77517         1176         1260         1500         1992         2556           77563         984         1068         1272         1704         2172           77573         1440         1548         1848         2448         3144           77573         1440         1548         1848         2448         3144           77573         1440         1188         1416         1884         2412           77549         1104         1188         1416         1884         2412           77550         1008         1092 </td <td>77552</td> <td>1104</td> <td>1188</td> <td>1416</td> <td>1884</td> <td>2412</td>	77552	1104	1188	1416	1884	2412
77510         996         1080         1272         1704         2172           77554         1140         1224         1464         1944         2496           77553         1104         1188         1416         1884         2412           77551         1092         1176         1404         1860         2388           77581         1032         1344         1536         2004         2616           77623         984         1068         1272         1704         2172           77517         1176         1260         1500         1992         2556           77563         984         1068         1272         1704         2172           77573         1440         1548         1848         2448         3144           77591         1032         1104         1320         1752         2244           77594         1104         1188         1416         1884         2412           77550         1008         1092         1296         1716         2208           77511         984         1152         1308         1716         2244           77574         1104         1188 </td <td>77650</td> <td>1104</td> <td>1188</td> <td>1416</td> <td>1884</td> <td>2412</td>	77650	1104	1188	1416	1884	2412
77554         1140         1224         1464         1944         2496           77553         1104         1188         1416         1884         2412           77551         1092         1176         1404         1860         2388           77581         1032         1344         1536         2004         2616           77623         984         1068         1272         1704         2172           77517         1176         1260         1500         1992         2556           77563         984         1068         1272         1704         2172           77573         1440         1548         1848         2448         3144           77591         1032         1104         1320         1752         2244           77549         1104         1188         1416         1884         2412           77555         1133         1217         1450         1924         2470           77550         1008         1092         1296         1716         2244           77574         1104         1188         1416         1884         2412           Cip Code         0 Bedroom </td <td>77590</td> <td>984</td> <td>1068</td> <td>1272</td> <td>1704</td> <td>2172</td>	77590	984	1068	1272	1704	2172
77553         1104         1188         1416         1884         2412           77551         1092         1176         1404         1860         2388           77581         1032         1344         1536         2004         2616           77623         984         1068         1272         1704         2172           77571         1176         1260         1500         1992         2556           77563         984         1068         1272         1704         2172           77573         1440         1548         1848         2448         3144           77591         1032         1104         1320         1752         2244           77549         1104         1188         1416         1884         2412           77555         1133         1217         1450         1924         2470           77550         1008         1092         1296         1716         2208           77511         984         1152         1308         1716         2244           77574         1104         1188         1416         1884         2412           Cip Code         0 Bedroom <td>77510</td> <td>996</td> <td>1080</td> <td>1272</td> <td>1704</td> <td>2172</td>	77510	996	1080	1272	1704	2172
77551         1092         1176         1404         1860         2388           77581         1032         1344         1536         2004         2616           77623         984         1068         1272         1704         2172           77517         1176         1260         1500         1992         2556           77563         984         1068         1272         1704         2172           77573         1440         1548         1848         2448         3144           77591         1032         1104         1320         1752         2244           77549         1104         1188         1416         1884         2412           77555         1133         1217         1450         1924         2470           77550         1008         1092         1296         1716         2208           77511         984         1152         1308         1716         2244           77574         1104         1188         1416         1884         2412           Cip Code         0 Bedroom         1 Bedroom         2 Bedroom         3 Bedroom         4 Bedroom           79356	77554	1140	1224	1464	1944	2496
77581         1032         1344         1536         2004         2616           77623         984         1068         1272         1704         2172           77517         1176         1260         1500         1992         2556           77563         984         1068         1272         1704         2172           77573         1440         1548         1848         2448         3144           77591         1032         1104         1320         1752         2244           77549         1104         1188         1416         1884         2412           77555         1133         1217         1450         1924         2470           77550         1008         1092         1296         1716         2208           77511         984         1152         1308         1716         2244           77574         1104         1188         1416         1884         2412           Carza           Zip Code         0 Bedroom         1 Bedroom         2 Bedroom         3 Bedroom         4 Bedroom           79356         696         792         972         1392         1680	77553	1104	1188	1416	1884	2412
77623         984         1068         1272         1704         2172           77517         1176         1260         1500         1992         2556           77563         984         1068         1272         1704         2172           77573         1440         1548         1848         2448         3144           77591         1032         1104         1320         1752         2244           77549         1104         1188         1416         1884         2412           77555         1133         1217         1450         1924         2470           77550         1008         1092         1296         1716         2208           77511         984         1152         1308         1716         2244           77574         1104         1188         1416         1884         2412           Carza           Zip Code         0 Bedroom         1 Bedroom         2 Bedroom         3 Bedroom         4 Bedroom           79356         696         792         972         1392         1680           79330         706         756         954         1181         146	77551	1092	1176	1404	1860	2388
77517         1176         1260         1500         1992         2556           77563         984         1068         1272         1704         2172           77573         1440         1548         1848         2448         3144           77591         1032         1104         1320         1752         2244           77549         1104         1188         1416         1884         2412           77555         1133         1217         1450         1924         2470           77550         1008         1092         1296         1716         2208           77511         984         1152         1308         1716         2244           77574         1104         1188         1416         1884         2412           Garza           Zip Code         0 Bedroom         1 Bedroom         2 Bedroom         3 Bedroom         4 Bedroom           79330         706         756         954         1181         1469           79364         696         792         972         1392         1680           Zip Code         0 Bedroom         1 Bedroom         2 Bedroom         3 Bedr	77581	1032	1344	1536	2004	2616
77563         984         1068         1272         1704         2172           77573         1440         1548         1848         2448         3144           77591         1032         1104         1320         1752         2244           77549         1104         1188         1416         1884         2412           77555         1133         1217         1450         1924         2470           77550         1008         1092         1296         1716         2208           77511         984         1152         1308         1716         2244           77574         1104         1188         1416         1884         2412           Garza           Zip Code         0 Bedroom         1 Bedroom         2 Bedroom         3 Bedroom         4 Bedroom           79356         696         792         972         1392         1680           79330         706         756         954         1181         1469           79364         696         792         972         1392         1680           Zip Code         0 Bedroom         1 Bedroom         2 Bedroom         3 Bedroom	77623	984	1068	1272	1704	2172
77573         1440         1548         1848         2448         3144           77591         1032         1104         1320         1752         2244           77549         1104         1188         1416         1884         2412           77555         1133         1217         1450         1924         2470           77550         1008         1092         1296         1716         2208           77511         984         1152         1308         1716         2244           77574         1104         1188         1416         1884         2412           Garza           Zip Code         0 Bedroom         1 Bedroom         2 Bedroom         3 Bedroom         4 Bedroom           79356         696         792         972         1392         1680           79330         706         756         954         1181         1469           79364         696         792         972         1392         1680           Gillespie           Zip Code         0 Bedroom         1 Bedroom         2 Bedroom         3 Bedroom         4 Bedroom           78631         912 <td>77517</td> <td>1176</td> <td>1260</td> <td>1500</td> <td>1992</td> <td>2556</td>	77517	1176	1260	1500	1992	2556
77591         1032         1104         1320         1752         2244           77549         1104         1188         1416         1884         2412           77555         1133         1217         1450         1924         2470           77550         1008         1092         1296         1716         2208           77511         984         1152         1308         1716         2244           77574         1104         1188         1416         1884         2412           Garza           Zip Code         0 Bedroom         1 Bedroom         2 Bedroom         3 Bedroom         4 Bedroom           79330         706         756         954         1181         1469           79364         696         792         972         1392         1680           Zip Code         0 Bedroom         1 Bedroom         2 Bedroom         3 Bedroom         4 Bedroom           78631         912         918         1208         1716         1871           78028         912         918         1208         1716         1871           78618         912         918         1208         1	77563	984	1068	1272	1704	2172
77549         1104         1188         1416         1884         2412           77555         1133         1217         1450         1924         2470           77550         1008         1092         1296         1716         2208           77511         984         1152         1308         1716         2244           77574         1104         1188         1416         1884         2412           Garza           Zip Code         0 Bedroom         1 Bedroom         2 Bedroom         3 Bedroom         4 Bedroom           79330         706         756         954         1181         1469           79364         696         792         972         1392         1680           Gillespie           Zip Code         0 Bedroom         1 Bedroom         2 Bedroom         3 Bedroom         4 Bedroom           78631         912         918         1208         1716         1871           78028         912         918         1208         1716         1871           78058         912         918         1208         1716         1871           78618         912	77573	1440	1548	1848	2448	3144
77555         1133         1217         1450         1924         2470           77550         1008         1092         1296         1716         2208           77511         984         1152         1308         1716         2244           77574         1104         1188         1416         1884         2412           Garza           Zip Code         0 Bedroom         1 Bedroom         2 Bedroom         3 Bedroom         4 Bedroom           79356         696         792         972         1392         1680           79330         706         756         954         1181         1469           79364         696         792         972         1392         1680           Gillespie           Zip Code         0 Bedroom         1 Bedroom         2 Bedroom         3 Bedroom         4 Bedroom           78631         912         918         1208         1716         1871           78028         912         918         1208         1716         1871           78058         912         918         1208         1716         1871           78671	77591	1032	1104	1320	1752	2244
77550         1008         1092         1296         1716         2208           77511         984         1152         1308         1716         2244           77574         1104         1188         1416         1884         2412           Garza           Zip Code         0 Bedroom         1 Bedroom         2 Bedroom         3 Bedroom         4 Bedroom           79356         696         792         972         1392         1680           79330         706         756         954         1181         1469           79364         696         792         972         1392         1680           Gillespie           Zip Code         0 Bedroom         1 Bedroom         2 Bedroom         3 Bedroom         4 Bedroom           78631         912         918         1208         1716         1871           78635         912         918         1208         1716         1871           78028         912         918         1208         1716         1871           78618         912         918         1208         1716         1871           78671         91	77549	1104	1188	1416	1884	2412
77511         984         1152         1308         1716         2244           77574         1104         1188         1416         1884         2412           Garza           Zip Code         0 Bedroom         1 Bedroom         2 Bedroom         3 Bedroom         4 Bedroom           79356         696         792         972         1392         1680           79330         706         756         954         1181         1469           79364         696         792         972         1392         1680           Gillespie           Zip Code         0 Bedroom         1 Bedroom         2 Bedroom         3 Bedroom         4 Bedroom           78631         912         918         1208         1716         1871           78635         912         918         1208         1716         1871           78028         912         918         1208         1716         1871           78058         912         918         1208         1716         1871           78618         912         918         1208         1716         1871           78624         960	77555	1133	1217	1450	1924	2470
77574         1104         1188         1416         1884         2412           Garza           Zip Code         0 Bedroom         1 Bedroom         2 Bedroom         3 Bedroom         4 Bedroom           79356         696         792         972         1392         1680           79330         706         756         954         1181         1469           79364         696         792         972         1392         1680           Gillespie           Zip Code         0 Bedroom         1 Bedroom         2 Bedroom         3 Bedroom         4 Bedroom           78631         912         918         1208         1716         1871           78635         912         918         1208         1716         1871           78028         912         918         1208         1716         1871           78058         912         918         1208         1716         1871           78618         912         918         1208         1716         1871           78671         912         918         1208         1716         1871           78624         960         1152 <td>77550</td> <td>1008</td> <td>1092</td> <td>1296</td> <td>1716</td> <td>2208</td>	77550	1008	1092	1296	1716	2208
Zip Code         0 Bedroom         1 Bedroom         2 Bedroom         3 Bedroom         4 Bedroom           79356         696         792         972         1392         1680           79330         706         756         954         1181         1469           79364         696         792         972         1392         1680           Gillespie           Zip Code         0 Bedroom         1 Bedroom         2 Bedroom         3 Bedroom         4 Bedroom           78631         912         918         1208         1716         1871           78635         912         918         1208         1716         1871           78028         912         918         1208         1716         1871           78058         912         918         1208         1716         1871           78618         912         918         1208         1716         1871           78671         912         918         1208         1716         1871           78624         960         1152         1404         1740         2232           78675         912         918         1208         1716 <td>77511</td> <td>984</td> <td>1152</td> <td>1308</td> <td>1716</td> <td>2244</td>	77511	984	1152	1308	1716	2244
Zip Code         0 Bedroom         1 Bedroom         2 Bedroom         3 Bedroom         4 Bedroom           79356         696         792         972         1392         1680           79330         706         756         954         1181         1469           79364         696         792         972         1392         1680           Gillespie           Zip Code         0 Bedroom         1 Bedroom         2 Bedroom         3 Bedroom         4 Bedroom           78631         912         918         1208         1716         1871           78635         912         918         1208         1716         1871           78028         912         918         1208         1716         1871           78058         912         918         1208         1716         1871           78618         912         918         1208         1716         1871           78671         912         918         1208         1716         1871           78624         960         1152         1404         1740         2232           78675         912         918         1208         1716 <td>77574</td> <td>1104</td> <td>1188</td> <td>1416</td> <td>1884</td> <td>2412</td>	77574	1104	1188	1416	1884	2412
79356         696         792         972         1392         1680           79330         706         756         954         1181         1469           79364         696         792         972         1392         1680           Gillespie           Gillespie           Zip Code         0 Bedroom         1 Bedroom         2 Bedroom         3 Bedroom         4 Bedroom           78631         912         918         1208         1716         1871           78635         912         918         1208         1716         1871           78028         912         918         1208         1716         1871           78058         912         918         1208         1716         1871           78618         912         918         1208         1716         1871           78671         912         918         1208         1716         1871           78624         960         1152         1404         1740         2232           78675         912         918         1208         1716         1871           76856         912         918         12				Garza		
79330         706         756         954         1181         1469           79364         696         792         972         1392         1680           Gillespie           Zip Code         0 Bedroom         1 Bedroom         2 Bedroom         3 Bedroom         4 Bedroom           78631         912         918         1208         1716         1871           78635         912         918         1208         1716         1871           78028         912         918         1208         1716         1871           78058         912         918         1208         1716         1871           78618         912         918         1208         1716         1871           78671         912         918         1208         1716         1871           78624         960         1152         1404         1740         2232           78675         912         918         1208         1716         1871           76856         912         918         1208         1716         1871           76856         912         918         1208         1716         1871     <	Zip Code	0 Bedroom	1 Bedroom	2 Bedroom	3 Bedroom	4 Bedroom
79364         696         792         972         1392         1680           Gillespie           Zip Code         0 Bedroom         1 Bedroom         2 Bedroom         3 Bedroom         4 Bedroom           78631         912         918         1208         1716         1871           78635         912         918         1208         1716         1871           78028         912         918         1208         1716         1871           78058         912         918         1208         1716         1871           78618         912         918         1208         1716         1871           78671         912         918         1208         1716         1871           78624         960         1152         1404         1740         2232           78675         912         918         1208         1716         1871           76856         912         918         1208         1716         1871           76856         912         918         1208         1716         1871           Glasscock           Zip Code         0 Bedroom         1 Bedroom         <	79356	696	792	972	1392	1680
Zip Code         0 Bedroom         1 Bedroom         2 Bedroom         3 Bedroom         4 Bedroom           78631         912         918         1208         1716         1871           78635         912         918         1208         1716         1871           78028         912         918         1208         1716         1871           78058         912         918         1208         1716         1871           78618         912         918         1208         1716         1871           78671         912         918         1208         1716         1871           78624         960         1152         1404         1740         2232           78675         912         918         1208         1716         1871           76856         912         918         1208         1716         1871           76856         912         918         1208         1716         1871           Glasscock           Zip Code         0 Bedroom         1 Bedroom         2 Bedroom         3 Bedroom         4 Bedroom           79720         730         782         986         1301         1440 <td>79330</td> <td>706</td> <td>756</td> <td>954</td> <td>1181</td> <td>1469</td>	79330	706	756	954	1181	1469
Zip Code         0 Bedroom         1 Bedroom         2 Bedroom         3 Bedroom         4 Bedroom           78631         912         918         1208         1716         1871           78635         912         918         1208         1716         1871           78028         912         918         1208         1716         1871           78058         912         918         1208         1716         1871           78618         912         918         1208         1716         1871           78671         912         918         1208         1716         1871           78624         960         1152         1404         1740         2232           78675         912         918         1208         1716         1871           76856         912         918         1208         1716         1871           76856         912         918         1208         1716         1871           Glasscock           Zip Code         0 Bedroom         1 Bedroom         2 Bedroom         3 Bedroom         4 Bedroom           79720         730         782         986         1301         1440 <td>79364</td> <td>696</td> <td>792</td> <td>972</td> <td>1392</td> <td>1680</td>	79364	696	792	972	1392	1680
78631         912         918         1208         1716         1871           78635         912         918         1208         1716         1871           78028         912         918         1208         1716         1871           78058         912         918         1208         1716         1871           78618         912         918         1208         1716         1871           78671         912         918         1208         1716         1871           78624         960         1152         1404         1740         2232           78675         912         918         1208         1716         1871           76856         912         918         1208         1716         1871           Glasscock           Zip Code         0 Bedroom         1 Bedroom         2 Bedroom         3 Bedroom         4 Bedroom           79720         730         782         986         1301         1440				Gillespie		
78635         912         918         1208         1716         1871           78028         912         918         1208         1716         1871           78058         912         918         1208         1716         1871           78618         912         918         1208         1716         1871           78671         912         918         1208         1716         1871           78624         960         1152         1404         1740         2232           78675         912         918         1208         1716         1871           76856         912         918         1208         1716         1871           Glasscock           Zip Code         0 Bedroom         1 Bedroom         2 Bedroom         3 Bedroom         4 Bedroom           79720         730         782         986         1301         1440	Zip Code	0 Bedroom	1 Bedroom	2 Bedroom	3 Bedroom	4 Bedroom
78028         912         918         1208         1716         1871           78058         912         918         1208         1716         1871           78618         912         918         1208         1716         1871           78671         912         918         1208         1716         1871           78624         960         1152         1404         1740         2232           78675         912         918         1208         1716         1871           76856         912         918         1208         1716         1871           Glasscock           Zip Code         0 Bedroom         1 Bedroom         2 Bedroom         3 Bedroom         4 Bedroom           79720         730         782         986         1301         1440	78631	912	918	1208	1716	1871
78058         912         918         1208         1716         1871           78618         912         918         1208         1716         1871           78671         912         918         1208         1716         1871           78624         960         1152         1404         1740         2232           78675         912         918         1208         1716         1871           76856         912         918         1208         1716         1871           Glasscock           Zip Code         0 Bedroom         1 Bedroom         2 Bedroom         3 Bedroom         4 Bedroom           79720         730         782         986         1301         1440	78635	912	918	1208	1716	1871
78618         912         918         1208         1716         1871           78671         912         918         1208         1716         1871           78624         960         1152         1404         1740         2232           78675         912         918         1208         1716         1871           76856         912         918         1208         1716         1871           Glasscock           Zip Code         0 Bedroom         1 Bedroom         2 Bedroom         3 Bedroom         4 Bedroom           79720         730         782         986         1301         1440	78028	912	918	1208	1716	1871
78671         912         918         1208         1716         1871           78624         960         1152         1404         1740         2232           78675         912         918         1208         1716         1871           76856         912         918         1208         1716         1871           Glasscock           Zip Code         0 Bedroom         1 Bedroom         2 Bedroom         3 Bedroom         4 Bedroom           79720         730         782         986         1301         1440	78058	912	918	1208	1716	1871
78624         960         1152         1404         1740         2232           78675         912         918         1208         1716         1871           76856         912         918         1208         1716         1871           Glasscock           Zip Code         0 Bedroom         1 Bedroom         2 Bedroom         3 Bedroom         4 Bedroom           79720         730         782         986         1301         1440	78618	912	918	1208	1716	1871
78675         912         918         1208         1716         1871           76856         912         918         1208         1716         1871           Glasscock           Zip Code         0 Bedroom         1 Bedroom         2 Bedroom         3 Bedroom         4 Bedroom           79720         730         782         986         1301         1440	78671	912	918	1208	1716	1871
76856         912         918         1208         1716         1871           Glasscock           Zip Code         0 Bedroom         1 Bedroom         2 Bedroom         3 Bedroom         4 Bedroom           79720         730         782         986         1301         1440	78624	960	1152	1404	1740	2232
Glasscock           Zip Code         0 Bedroom         1 Bedroom         2 Bedroom         3 Bedroom         4 Bedroom           79720         730         782         986         1301         1440	78675	912	918	1208	1716	1871
Zip Code         0 Bedroom         1 Bedroom         2 Bedroom         3 Bedroom         4 Bedroom           79720         730         782         986         1301         1440	76856	912	918	1208	1716	1871
79720 730 782 986 1301 1440				Glasscock		
	Zip Code	0 Bedroom	1 Bedroom	2 Bedroom	3 Bedroom	4 Bedroom
79739 730 782 986 1301 1440	79720	730	782	986	1301	1440
1 1 1 1 1 1 1 1 1 1 1 1 1 1 1 1 1 1 1 1	79739	730	782	986	1301	1440

$\sim$		
(¬∩	เเวก	
いれい	nau	

			Goliad		
Zip Code	0 Bedroom	1 Bedroom	2 Bedroom	3 Bedroom	4 Bedroom
77960	852	936	1152	1476	1680
78107	792	912	1116	1440	1596
78119	792	912	1116	1440	1596
77993	816	912	1116	1440	1620
78164	804	912	1116	1440	1596
77963	840	924	1140	1464	1668
77905	864	948	1176	1500	1716
	1	1	Gonzales		
Zip Code	0 Bedroom	1 Bedroom	2 Bedroom	3 Bedroom	4 Bedroon
77954	769	794	947	1345	1382
78614	769	794	947	1345	1382
78159	769	794	947	1345	1382
78629	769	794	947	1345	1382
77984	769	794	947	1345	1382
78604	769	794	947	1345	1382
78959	1152	1320	1560	2004	2388
78941	1152	1320	1560	2004	2388
78648	840	948	1116	1440	1692
78122	769	794	947	1345	1382
78632	1152	1320	1560	2004	2388
77994	769	794	947	1345	1382
78140	852	996	1212	1560	1920
78677	769	794	947	1345	1382
		1	Gray		
Zip Code	0 Bedroom	1 Bedroom	2 Bedroom	3 Bedroom	4 Bedroor
79061	689	785	1033	1280	1402
79066	689	785	1033	1280	1402
79065	689	785	1033	1280	1402
79059	689	785	1033	1280	1402
79054	689	785	1033	1280	1402
79097	768	876	1116	1512	1752
79039	684	768	984	1344	1524
79057	689	785	1033	1280	1402
79002	689	785	1033	1280	1402
	•	•	Grayson	•	
Zip Code	0 Bedroom	1 Bedroom	2 Bedroom	3 Bedroom	4 Bedroor
76258	1188	1272	1512	1932	2532
75090	792	996	1176	1572	1872
76245	720	864	1044	1404	1584
76240	792	996	1188	1584	1896
75000	017	1000	1004	1/00	105/

75479	792	996	1188	1584	1896
76271	936	1176	1392	1860	2220
75058	1008	1260	1500	2004	2388
75491	672	840	996	1332	1584
76268	828	1044	1236	1644	1968
75020	744	936	1104	1476	1764
75076	864	1092	1296	1728	2064
75490	996	1260	1488	1992	2376
75495	996	1236	1464	1956	2340
75489	840	1056	1248	1668	1992
75021	768	972	1152	1536	1836
75459	720	888	1056	1416	1680
76273	888	1116	1320	1764	2100
76233	948	1188	1416	1896	2256

Gregg

Zip Code	0 Bedroom	1 Bedroom	2 Bedroom	3 Bedroom	4 Bedroom
75645	936	1068	1260	1740	2004
75603	780	864	1056	1404	1632
75606	816	936	1104	1524	1752
75641	816	828	1092	1380	1644
75601	732	840	996	1356	1548
75691	816	816	1080	1368	1644
75605	864	996	1176	1608	1836
75647	972	1068	1248	1716	1992
75662	972	972	1176	1476	1920
75608	816	936	1104	1524	1752
75607	816	936	1104	1524	1752
75660	816	936	1104	1524	1752
75604	852	972	1140	1572	1812
75602	744	852	1008	1368	1548
75693	984	1128	1332	1836	2112
75663	816	936	1104	1524	1752
75615	816	936	1104	1524	1752

Grimes

Zip Code	0 Bedroom	1 Bedroom	2 Bedroom	3 Bedroom	4 Bedroom
77484	984	1068	1272	1704	2172
77873	984	1068	1272	1704	2172
77875	724	743	978	1208	1326
77363	1128	1212	1440	1908	2448
77831	724	743	978	1208	1326
77872	724	743	978	1208	1326
77876	724	743	978	1208	1326
77316	1164	1248	1488	1980	2532
77868	984	1068	1272	1704	2172

77830	724	743	978	1208	1326
77861	724	743	978	1208	1326
77356	1356	1464	1740	2304	2964
			Guadalupe		
Zip Code	0 Bedroom	1 Bedroom	2 Bedroom	3 Bedroom	4 Bedroom
78108	1464	1728	2100	2700	3336
78670	924	1056	1236	1596	1896
78124	912	1068	1296	1668	2052
78130	1080	1272	1548	1992	2460
78155	864	1020	1236	1596	1956
78666	1032	1176	1380	1776	2100
78638	900	1032	1236	1584	1908
78132	1128	1332	1608	2076	2556
78154	1224	1440	1752	2256	2784
78121	1032	1212	1476	1896	2340
78655	888	1020	1200	1548	1848
78123	852	996	1212	1560	1920
78648	840	948	1116	1440	1692
78156	1080	1272	1536	1980	2436
78140	852	996	1212	1560	1920
78115	1080	1272	1536	1980	2436
78150	948	1116	1356	1752	2148
			Hale		
Zip Code	0 Bedroom	1 Bedroom	2 Bedroom	3 Bedroom	4 Bedroom
79021	672	792	908	1290	1555
79032	672	792	908	1290	1555
79072	672	792	908	1290	1555
79311	696	792	972	1392	1680
79041	672	792	908	1290	1555
79043	672	792	908	1290	1555
79250	696	792	972	1392	1680
79073	672	792	908	1290	1555
79064	672	792	908	1290	1555
			Hall		
Zip Code	0 Bedroom	1 Bedroom	2 Bedroom	3 Bedroom	4 Bedroom
79233	672	691	908	1204	1326
79239	672	691	908	1204	1326
79261	672	691	908	1204	1326
79245	672	691	908	1204	1326
79259	672	691	908	1204	1326
79226	684	768	984	1344	1524
79201	672	691	908	1204	1326
79255	672	691	908	1204	1326

Hamilton

Zip Code	0 Bedroom	1 Bedroom	2 Bedroom	3 Bedroom	4 Bedroom
76844	684	696	912	1236	1236
76649	691	820	934	1154	1266
76531	691	820	934	1154	1266
76446	691	820	934	1154	1266
76565	691	820	934	1154	1266
76538	816	816	1044	1488	1800
76457	691	820	934	1154	1266
76637	691	820	934	1154	1266
76525	708	708	912	1284	1524
76436	691	820	934	1154	1266
			Hansford		
Zip Code	0 Bedroom	1 Bedroom	2 Bedroom	3 Bedroom	4 Bedroom
79083	794	844	1074	1327	1568
79040	794	844	1074	1327	1568
79062	794	844	1074	1327	1568
79081	794	844	1074	1327	1568
			Hardeman		
Zip Code	0 Bedroom	1 Bedroom	2 Bedroom	3 Bedroom	4 Bedroom
79225	672	690	908	1226	1326
79247	672	690	908	1226	1326
79252	672	690	908	1226	1326
			Hardin		
Zip Code	0 Bedroom	1 Bedroom	2 Bedroom	3 Bedroom	4 Bedroom
77659	888	948	1164	1524	1584
77664	852	912	1116	1452	1512
77656	816	864	1068	1392	1452
77657	876	936	1152	1500	1560
77564	984	1068	1272	1704	2172
77585	840	900	1104	1452	1500
77376	852	912	1116	1452	1512
77519	852	912	1116	1452	1512
77374	852	912	1116	1452	1512
77663	804	852	1056	1380	1428
77625	804	852	1056	1380	1428
			Harris		
Zip Code	0 Bedroom	1 Bedroom	2 Bedroom	3 Bedroom	4 Bedroom
77014	1044	1116	1332	1764	2268
77020	984	1068	1272	1704	2172
77022	984	1068	1272	1704	2172
77025	1344	1440	1716	2280	2928
77007	1704	1824	2172	2880	3696
77006	1704	1824	2172	2880	3696
77032	1056	1128	1344	1788	2292

77037	1008	1080	1284	1704	2184
77079	1428	1536	1824	2424	3108
77094	1704	1824	2172	2880	3696
77289	1104	1188	1416	1884	2412
77056	1704	1824	2172	2880	3696
77057	1296	1392	1656	2196	2820
77338	1092	1164	1392	1848	2376
77375	1260	1356	1608	2136	2736
77494	1704	1824	2172	2880	3696
77504	1068	1152	1368	1812	2328
77401	1704	1824	2172	2880	3696
77379	1356	1452	1728	2292	2940
77447	1296	1392	1656	2196	2820
77520	984	1068	1272	1704	2172
77223	1104	1188	1416	1884	2412
77547	984	1068	1272	1704	2172
77291	1104	1188	1416	1884	2412
77266	1104	1188	1416	1884	2412
77218	1104	1188	1416	1884	2412
77206	1104	1188	1416	1884	2412
77019	1704	1824	2172	2880	3696
77008	1416	1524	1812	2400	3084
77012	984	1068	1272	1704	2172
77030	1596	1716	2040	2712	3480
77005	1704	1824	2172	2880	3696
77031	984	1068	1272	1704	2172
77089	1188	1272	1512	2004	2580
77093	984	1068	1272	1704	2172
77084	1332	1428	1704	2256	2904
77090	1152	1236	1476	1956	2520
77267	1104	1188	1416	1884	2412
77075	1008	1080	1284	1704	2184
77254	1104	1188	1416	1884	2412
77038	1032	1104	1320	1752	2244
77044	1356	1464	1740	2304	2964
77045	1020	1104	1308	1740	2232
77067	996	1068	1272	1704	2172
77068	1140	1224	1464	1944	2496
77053	1260	1356	1608	2136	2736
77070	1392	1500	1788	2376	3048
77066	1248	1344	1596	2124	2724
77071	984	1068	1272	1704	2172
			1	1	
77598	1260	1356	1608	2136	2736

l l l	1	l
77493 1488 1608 1908	2532	3252
77449 1368 1476 1752	2328	2988
77523 1116 1200 1428	1896	2436
77532 1020 1104 1308	1740	2232
77263 1104 1188 1416	1884	2412
77347 1104 1188 1416	1884	2412
77231 1104 1188 1416	1884	2412
77234 1104 1188 1416	1884	2412
77245 1104 1188 1416	1884	2412
77024 1656 1776 2112	2808	3600
77092 996 1068 1272	1704	2172
77087 984 1068 1272	1704	2172
77227 1104 1188 1416	1884	2412
77274 1104 1188 1416	1884	2412
77228 1104 1188 1416	1884	2412
77207 1104 1188 1416	1884	2412
77058 1224 1320 1572	2088	2676
77061 984 1068 1272	1704	2172
77063 1284 1380 1644	2184	2796
77046 1704 1824 2172	2880	3696
77065 1272 1356 1620	2148	2760
77050 984 1068 1272	1704	2172
77357 984 1068 1272	1704	2172
77336 1140 1224 1464	1944	2496
77346 1488 1608 1908	2532	3252
77377 1464 1572 1872	2484	3192
77383 1104 1188 1416	1884	2412
77010 1704 1824 2172	2880	3696
77271 1104 1188 1416	1884	2412
77253 1104 1188 1416	1884	2412
77292 1104 1188 1416	1884	2412
77325 1104 1188 1416	1884	2412
77240 1104 1188 1416	1884	2412
77219 1104 1188 1416	1884	2412
77208 1104 1188 1416	1884	2412
77315 1104 1188 1416	1884	2412
77201 1104 1188 1416	1884	2412
77009 996 1068 1272	1704	2172
77096 1092 1164 1392	1848	2376
77078 984 1068 1272	1704	2172
77088 984 1068 1272	1704	2172
77099 1068 1152 1368	1812	2328
	1012	
77204 1104 1188 1416	1884	2412

77000	4704	1004	0470	1 0000	2/0/
77098	1704	1824	2172	2880	3696
77236	1104	1188	1416	1884	2412
77055	1032	1104	1320	1752	2244
77043	1140	1224	1452	1932	2472
77062	1188	1272	1512	2004	2580
77073	1104	1188	1416	1884	2412
77581	1032	1344	1536	2004	2616
77450	1452	1560	1860	2472	3168
77389	1680	1800	2148	2856	3660
77410	1104	1188	1416	1884	2412
77388	1656	1776	2112	2808	3600
77411	1104	1188	1416	1884	2412
77530	984	1068	1272	1704	2172
77536	1320	1416	1692	2244	2880
77243	1104	1188	1416	1884	2412
77282	1104	1188	1416	1884	2412
77244	1104	1188	1416	1884	2412
77273	1104	1188	1416	1884	2412
77251	1104	1188	1416	1884	2412
77270	1104	1188	1416	1884	2412
77015	984	1068	1272	1704	2172
77017	984	1068	1272	1704	2172
77013	984	1068	1272	1704	2172
77083	1128	1212	1440	1908	2448
77095	1344	1440	1716	2280	2928
77077	1440	1536	1836	2436	3132
77086	1044	1116	1332	1764	2268
77248	1104	1188	1416	1884	2412
77290	1104	1188	1416	1884	2412
77265	1104	1188	1416	1884	2412
77002	1596	1716	2040	2712	3480
77059	1704	1824	2172	2880	3696
77039	984	1068	1272	1704	2172
77047	1308	1416	1680	2232	2868
77074	984	1068	1272	1704	2172
77391	1104	1188	1416	1884	2412
77259	1104	1188	1416	1884	2412
77507	1104	1188	1416	1884	2412
77572	1104	1188	1416	1884	2412
77284	1104	1188	1416	1884	2412
77501	1104	1188	1416	1884	2412
77301	1104	1188	1416	1884	2412
77268	1104	1188	1416	1884	2412
		+	•		
77272	1104	1188	1416	1884	2412

77224	1104	1188	1416	1884	2412
77262	1104	1188	1416	1884	2412
77021	984	1068	1272	1704	2172
77016	984	1068	1272	1704	2172
77034	1044	1116	1332	1764	2268
77279	1104	1188	1416	1884	2412
77221	1104	1188	1416	1884	2412
77003	1308	1404	1668	2208	2844
77051	984	1068	1272	1704	2172
77072	1044	1116	1332	1764	2268
77339	1368	1476	1752	2328	2988
77491	1104	1188	1416	1884	2412
77502	984	1068	1272	1704	2172
77503	984	1068	1272	1704	2172
77506	984	1068	1272	1704	2172
77433	1656	1788	2124	2820	3624
77546	1392	1488	1776	2352	3024
77571	1140	1224	1452	1932	2472
77562	1020	1104	1308	1740	2232
77205	1104	1188	1416	1884	2412
77220	1104	1188	1416	1884	2412
77215	1104	1188	1416	1884	2412
77249	1104	1188	1416	1884	2412
77288	1104	1188	1416	1884	2412
77225	1104	1188	1416	1884	2412
77365	1188	1284	1524	2028	2592
77011	984	1068	1272	1704	2172
77023	984	1068	1272	1704	2172
77033	1008	1092	1296	1716	2208
77035	984	1068	1272	1704	2172
77082	1284	1380	1644	2184	2796
77091	984	1068	1272	1704	2172
77081	1020	1104	1308	1740	2232
77280	1104	1188	1416	1884	2412
77293	1104	1188	1416	1884	2412
77252	1104	1188	1416	1884	2412
77048	984	1068	1272	1704	2172
77060	984	1068	1272	1704	2172
77373	1296	1404	1668	2232	2844
77484	984	1068	1272	1704	2172
77057		1100	1416	1884	2412
77257	1104	1188	1410	1004	2712
77477	1104 1380	1476	1764	2340	3000

77235	1104	1188	1416	1884	2412
77217	1104	1188	1416	1884	2412
77222	1104	1188	1416	1884	2412
77413	1104	1188	1416	1884	2412
77018	984	1068	1272	1704	2172
77026	984	1068	1272	1704	2172
77027	1704	1824	2172	2880	3696
77036	984	1068	1272	1704	2172
77004	984	1068	1272	1704	2172
77029	984	1068	1272	1704	2172
77028	984	1068	1272	1704	2172
77085	1188	1272	1512	2004	2580
77080	1032	1104	1320	1752	2244
77076	984	1068	1272	1704	2172
77255	1104	1188	1416	1884	2412
77261	1104	1188	1416	1884	2412
77238	1104	1188	1416	1884	2412
77064	1308	1416	1680	2232	2868
77041	1488	1608	1908	2532	3252
77042	1212	1296	1548	2052	2640
77049	1140	1224	1464	1944	2496
77052	1104	1188	1416	1884	2412
77054	1440	1536	1836	2436	3132
77040	1140	1224	1452	1932	2472
77069	1272	1368	1632	2172	2784
77345	1524	1644	1956	2592	3336
77587	984	1068	1272	1704	2172
77505	1212	1296	1548	2052	2640
77396	1272	1356	1620	2148	2760
77429	1452	1560	1860	2472	3168
77402	1104	1188	1416	1884	2412
77521	1008	1092	1296	1716	2208
77226	1104	1188	1416	1884	2412
77275	1104	1188	1416	1884	2412
77489	1440	1536	1836	2436	3132
77522	1104	1188	1416	1884	2412
77287	1104	1188	1416	1884	2412
77277	1104	1188	1416	1884	2412
77230	1104	1188	1416	1884	2412
77256	1104	1188	1416	1884	2412
77237	1104	1188	1416	1884	2412
77508	1104	1188	1416	1884	2412
77210	1104	1188	1416	1884	2412
77492		1188		1884	

77001	1104	1188	1416	1884	2412
77233	1104	1188	1416	1884	2412
77445	984	1068	1272	1704	2172
			Harrison		
Zip Code	0 Bedroom	1 Bedroom	2 Bedroom	3 Bedroom	4 Bedroom
75671	756	852	1080	1332	1464
75601	732	840	996	1356	1548
75640	1032	1176	1416	1896	2160
75694	756	852	1080	1332	1464
75639	756	852	1080	1332	1464
75657	744	840	1056	1308	1428
75683	708	804	948	1308	1500
75659	756	852	1080	1332	1464
75651	792	900	1116	1404	1560
75602	744	852	1008	1368	1548
75650	840	948	1200	1488	1632
75672	816	924	1164	1440	1584
75642	828	936	1176	1452	1596
75692	864	972	1224	1512	1656
75605	864	996	1176	1608	1836
75688	756	852	1080	1332	1464
75670	660	756	948	1176	1284
75661	636	732	912	1140	1236
		l	Harrison		
Zip Code	0 Bedroom	1 Bedroom	Harrison 2 Bedroom	3 Bedroom	4 Bedroom
Zip Code 79022		1 Bedroom 922		3 Bedroom 1571	4 Bedroom 1577
79022 79044	0 Bedroom		2 Bedroom	1	
79022	0 Bedroom 860	922	2 Bedroom 1163	1571	1577
79022 79044	0 Bedroom 860 860	922 922	2 Bedroom 1163 1163	1571 1571	1577 1577
79022 79044 79018	0 Bedroom 860 860 780	922 922 864	2 Bedroom 1163 1163 1116	1571 1571 1380	1577 1577 1728
79022 79044 79018	0 Bedroom 860 860 780	922 922 864	2 Bedroom 1163 1163 1116 1163	1571 1571 1380	1577 1577 1728
79022 79044 79018 79029	0 Bedroom 860 860 780 860	922 922 864 922	2 Bedroom 1163 1163 1116 1163 Haskell	1571 1571 1380 1571	1577 1577 1728 1577
79022 79044 79018 79029 Zip Code	0 Bedroom 860 860 780 860 0 Bedroom	922 922 864 922 1 Bedroom	2 Bedroom 1163 1163 1116 1163 Haskell 2 Bedroom	1571 1571 1380 1571 3 Bedroom	1577 1577 1728 1577 4 Bedroom
79022 79044 79018 79029 Zip Code 76388	0 Bedroom 860 860 780 860 0 Bedroom 672	922 922 864 922 1 Bedroom 797	2 Bedroom 1163 1163 1116 1163 Haskell 2 Bedroom 908	1571 1571 1380 1571 3 Bedroom 1290	1577 1577 1728 1577 4 Bedroom 1326
79022 79044 79018 79029 Zip Code 76388 79533	0 Bedroom 860 860 780 860 0 Bedroom 672 768	922 922 864 922 1 Bedroom 797 792	2 Bedroom 1163 1163 1116 1163 Haskell 2 Bedroom 908 1032	1571 1571 1380 1571 3 Bedroom 1290 1392	1577 1577 1728 1577 4 Bedroom 1326 1776
79022 79044 79018 79029 Zip Code 76388 79533	0 Bedroom 860 860 780 860 0 Bedroom 672 768	922 922 864 922 1 Bedroom 797 792 792	2 Bedroom 1163 1163 1116 1116 1163 Haskell 2 Bedroom 908 1032 1032	1571 1571 1380 1571 3 Bedroom 1290 1392 1392	1577 1577 1728 1577 4 Bedroom 1326 1776
79022 79044 79018 79029 Zip Code 76388 79533 79553 79521	0 Bedroom 860 860 780 860 0 Bedroom 672 768 768	922 922 864 922 1 Bedroom 797 792 792 792	2 Bedroom  1163  1163  1116  1163  Haskell  2 Bedroom  908  1032  1032  1032	1571 1571 1380 1571 3 Bedroom 1290 1392 1392 1392	1577 1577 1728 1577 4 Bedroom 1326 1776 1776
79022 79044 79018 79029 Zip Code 76388 79533 79553 795547	0 Bedroom 860 860 780 860 0 Bedroom 672 768 768 768 672	922 922 864 922 1 Bedroom 797 792 792 792 792 797	2 Bedroom  1163  1163  1116  1163  Haskell  2 Bedroom  908  1032  1032  1032  908	1571 1571 1380 1571 3 Bedroom 1290 1392 1392 1392 1290	1577 1577 1728 1577 4 Bedroom 1326 1776 1776 1776
79022 79044 79018 79029 Zip Code 76388 79533 79553 79521 79547 79539	0 Bedroom 860 860 780 860 0 Bedroom 672 768 768 768 672 672	922 922 864 922 1 Bedroom 797 792 792 792 797 797	2 Bedroom  1163  1163  1116  1163  Haskell  2 Bedroom  908  1032  1032  1032  908  908	1571 1571 1380 1571 3 Bedroom 1290 1392 1392 1392 1290 1290	1577 1577 1728 1577 4 Bedroom 1326 1776 1776 1776 1326 1326
79022 79044 79018 79029 Zip Code 76388 79533 79553 79521 79547 79539 79503	0 Bedroom 860 860 780 860 0 Bedroom 672 768 768 768 672 672 768	922 922 864 922 1 Bedroom 797 792 792 792 797 797 797	2 Bedroom 1163 1163 1116 1116 1163 Haskell 2 Bedroom 908 1032 1032 1032 908 908 1032	1571 1571 1380 1571 3 Bedroom 1290 1392 1392 1392 1290 1290 1392	1577 1577 1728 1577 4 Bedroom 1326 1776 1776 1776 1326 1326 1776
79022 79044 79018 79029 Zip Code 76388 79533 79553 79521 79547 79539 79503 79544	0 Bedroom 860 860 780 860 0 Bedroom 672 768 768 672 672 768 672	922 922 864 922 1 Bedroom 797 792 792 792 797 797 797 797	2 Bedroom 1163 1163 1116 1116 1163 Haskell 2 Bedroom 908 1032 1032 1032 908 908 1032 908	1571 1571 1380 1571 3 Bedroom 1290 1392 1392 1392 1290 1290 1392 1290	1577 1577 1728 1577 4 Bedroom 1326 1776 1776 1776 1326 1326 1776
79022 79044 79018 79029 Zip Code 76388 79533 79553 79521 79547 79539 79503 79544	0 Bedroom 860 860 780 860 0 Bedroom 672 768 768 672 672 768 672	922 922 864 922 1 Bedroom 797 792 792 792 797 797 797 797	2 Bedroom 1163 1163 1116 1116 1163 Haskell 2 Bedroom 908 1032 1032 1032 908 908 1032 908 908	1571 1571 1380 1571 3 Bedroom 1290 1392 1392 1392 1290 1290 1392 1290	1577 1577 1728 1577 4 Bedroom 1326 1776 1776 1776 1326 1326 1776
79022 79044 79018 79029 Zip Code 76388 79533 79553 79521 79547 79539 79503 79544 79548	0 Bedroom 860 860 780 860 0 Bedroom 672 768 768 672 672 768 672 672	922 922 864 922 1 Bedroom 797 792 792 792 797 797 797 797	2 Bedroom  1163  1163  1116  1116  1163  Haskell  2 Bedroom  908  1032  1032  1032  908  908  1032  908  908  Hays	1571 1571 1380 1571 3 Bedroom 1290 1392 1392 1392 1290 1290 1392 1290	1577 1577 1728 1577 4 Bedroom 1326 1776 1776 1776 1326 1326 1776 1326

78739	1968	2232	2616	3360	3960
78737	1968	2232	2616	3360	3960
78656	1152	1320	1560	2004	2388
78738	1632	1848	2172	2796	3288
78623	1116	1296	1548	1992	2412
78640	1476	1680	1968	2532	2976
78620	1224	1392	1632	2100	2472
78619	1380	1572	1848	2364	2784
78667	1188	1344	1584	2040	2400
78736	1560	1764	2076	2676	3144
78652	1452	1644	1932	2484	2916
78130	1080	1272	1548	1992	2460
78132	1128	1332	1608	2076	2556
78666	1032	1176	1380	1776	2100
78636	1188	1344	1584	2040	2400
78610	1332	1512	1776	2280	2688
78606	780	924	1140	1440	1800
			Hemphill		
Zip Code	0 Bedroom	1 Bedroom	2 Bedroom	3 Bedroom	4 Bedroom
79011	882	906	1192	1472	1740
79014	882	906	1192	1472	1740
			Henderson		
Zip Code	0 Bedroom	1 Bedroom	2 Bedroom	3 Bedroom	4 Bedroom
75763	754	758	998	1298	1441
75124	754	758	998	1298	1441
75751	754	758	998	1298	1441
75803	754	758	998	1298	1441
75853	754	758	998	1298	1441
75156	1152	1224	1452	1848	2436
75778	754	758	998	1298	1441
75756	754	758	998	1298	1441
75143	972	1032	1224	1560	2052
75148	754	758	998	1298	1441
75782	754	758	998	1298	1441
75752	754	758	998	1298	1441
75770	754	758	998	1298	1441
75163	754	758	998	1298	1441
75758	754	758	998	1298	1441
75447	004	001	447/	4500	10/0

Hidalgo

Zip Code	0 Bedroom	1 Bedroom	2 Bedroom	3 Bedroom	4 Bedroom
78589	720	732	936	1212	1344
78596	768	768	984	1284	1416
78599	768	768	984	1284	1416

78537	708	708	912	1176	1308
78541	792	792	1020	1332	1464
78502	768	768	984	1284	1416
78543	720	720	924	1200	1332
78569	744	768	972	1272	1428
78548	760	764	980	1274	1411
78574	732	744	948	1236	1368
78557	708	708	912	1176	1308
78503	840	852	1092	1416	1572
78504	888	900	1152	1500	1656
78540	768	768	984	1284	1416
78562	708	708	912	1176	1308
78572	804	816	1044	1356	1500
78573	732	744	948	1236	1368
78570	708	708	912	1176	1308
78516	708	708	912	1176	1308
78538	708	708	912	1176	1308
78565	708	708	912	1176	1308
78559	672	708	912	1176	1368
78542	708	708	912	1176	1308
78501	768	780	996	1296	1428
78505	768	768	984	1284	1416
78576	708	708	912	1176	1308
78560	708	708	912	1176	1308
78539	804	804	1032	1344	1488
78579	756	756	972	1272	1404
78549	708	708	912	1176	1308
78577	804	816	1044	1356	1500
78595	708	708	912	1176	1308
78563	768	768	984	1284	1416
78558	708	708	912	1176	1308

Hill

Zip Code	0 Bedroom	1 Bedroom	2 Bedroom	3 Bedroom	4 Bedroom
76692	646	762	972	1284	1318
76670	1116	1200	1416	1800	2376
76660	646	762	972	1284	1318
76055	1188	1272	1500	1908	2508
76645	646	762	972	1284	1318
76621	816	864	1104	1464	1572
76050	960	1092	1296	1716	2148
76648	646	762	972	1284	1318
76631	646	762	972	1284	1318
76093	984	1116	1332	1764	2196
76666	646	762	972	1284	1318

76673	744	780	1020	1356	1512
76691	768	816	1044	1392	1512
76636	646	762	972	1284	1318
76622	816	864	1104	1464	1572
76650	646	762	972	1284	1318
76627	646	762	972	1284	1318
76676	646	762	972	1284	1318
76628	646	762	972	1284	1318
			Hockley		
Zip Code	0 Bedroom	1 Bedroom	2 Bedroom	3 Bedroom	4 Bedroom
79363	732	840	1032	1464	1752
79313	804	924	1140	1620	1944
79339	672	797	908	1290	1555
79367	672	797	908	1290	1555
79358	732	852	1044	1476	1776
79380	672	797	908	1290	1555
79336	672	797	908	1290	1555
79407	720	828	1020	1440	1740
79353	672	797	908	1290	1555
79372	672	797	908	1290	1555
		1	Hood		
Zip Code	0 Bedroom	1 Bedroom	2 Bedroom	3 Bedroom	4 Bedroom
76433	1000	1057	1255	1552	1832
76049	1080	1212	1452	1932	2400
76033	996	1128	1344	1788	2220
76035	1248	1416	1692	2244	2796
76476	1000	1057	1255	1552	1832
76462	960	1068	1272	1692	2100
76044	1044	1176	1404	1860	2316
76048	1000	1057	1255	1552	1832
76087	1296	1464	1752	2328	2892
76467	1000	1057	1255	1552	1832
			Hopkins		
Zip Code	0 Bedroom	1 Bedroom	2 Bedroom	3 Bedroom	4 Bedroom
75497	667	782	1004	1427	1530
75431	667	782	1004	1427	1530
75483	667	782	1004	1427	1530
75478	667	782	1004	1427	1530
75472	667	782	1004	1427	1530
75457	667	782	1004	1427	1530
75481	667	782	1004	1427	1530
75471	667	782	1004	1427	1530
75420	667	782	1004	1427	1530
75.450	1057	4400	4000	4/00	0000

75482	667	782	1004	1427	1530
75433	1020	1080	1284	1632	2148
75437	667	782	1004	1427	1530
75494	780	888	1044	1440	1656
			Houston		
Zip Code	0 Bedroom	1 Bedroom	2 Bedroom	3 Bedroom	4 Bedroom
75851	676	694	913	1129	1238
75839	676	694	913	1129	1238
75835	676	694	913	1129	1238
75862	676	694	913	1129	1238
75844	676	694	913	1129	1238
75849	676	694	913	1129	1238
75847	676	694	913	1129	1238
75858	676	694	913	1129	1238
			Howard		
Zip Code	0 Bedroom	1 Bedroom	2 Bedroom	3 Bedroom	4 Bedroom
79511	810	1021	1207	1493	1904
79720	810	1021	1207	1493	1904
79748	732	744	912	1296	1572
79733	810	1021	1207	1493	1904
			Hudspeth		
Zip Code	0 Bedroom	1 Bedroom	2 Bedroom	3 Bedroom	4 Bedroom
79938	840	1056	1260	1764	2160
79851	600	756	912	1128	1560
79839	600	756	912	1128	1560
79837	600	756	912	1128	1560
			Hunt		
Zip Code	0 Bedroom	1 Bedroom	2 Bedroom	3 Bedroom	4 Bedroom
75448	1020	1080	1284	1632	2148
75189	1608	1728	2040	2604	3420
75496	876	948	1116	1428	1872
75453	1056	1128	1332	1692	2232
75401	948	1008	1200	1524	2004
75169	912	972	1152	1464	1932
75422	972	1044	1236	1572	2064
75160	1104	1176	1392	1776	2328
75469	1020	1080	1284	1632	2148
75442	1200	1272	1512	1932	2532
75404	1020	1080	1284	1632	2148
75135	1152	1236	1464	1872	2448
75423	1068	1140	1356	1728	2268
75458	1020	1080	1284	1632	2148
75402	1056	1140	1344	1716	2256
75449	924	996	1176	1500	1968

75474	1044	1116	1320	1680	2208
75428	1020	1080	1284	1632	2148
75403	1020	1080	1284	1632	2148
75452	888	948	1128	1440	1884
		1	Hutchinson		
Zip Code	0 Bedroom	1 Bedroom	2 Bedroom	3 Bedroom	4 Bedroom
79083	764	785	1033	1314	1520
79078	764	785	1033	1314	1520
79062	764	785	1033	1314	1520
79007	764	785	1033	1314	1520
79036	684	780	996	1344	1560
79081	764	785	1033	1314	1520
79008	764	785	1033	1314	1520
79080	708	804	1032	1404	1620
			Irion		
Zip Code	0 Bedroom	1 Bedroom	2 Bedroom	3 Bedroom	4 Bedroom
76901	828	996	1248	1656	2052
76904	864	1032	1296	1716	2124
76941	792	960	1200	1584	1968
76930	888	1056	1332	1764	2184
			Jack		
Zip Code	0 Bedroom	1 Bedroom	2 Bedroom	3 Bedroom	4 Bedroom
76230	864	948	1176	1608	1824
76458	1020	1044	1188	1596	1668
76487	1152	1272	1512	2004	2424
76365	732	804	996	1356	1548
76427	672	720	908	1290	1555
76486	756	828	984	1296	1608
76426	1008	1032	1176	1524	1620
76459	672	720	908	1290	1555
76431	1008	1032	1176	1560	1644
76389	660	732	912	1260	1512
76449	672	720	908	1290	1555
			Jackson		
Zip Code	0 Bedroom	1 Bedroom	2 Bedroom	3 Bedroom	4 Bedroom
77957	762	904	1030	1463	1504
77971	762	904	1030	1463	1504
77455	762	904	1030	1463	1504
77465	762	904	1030	1463	1504
77961	762	904	1030	1463	1504
77970	762	904	1030	1463	1504
77969	762	904	1030	1463	1504
77962	762	904	1030	1463	1504

Jasper

Zip Code	0 Bedroom	1 Bedroom	2 Bedroom	3 Bedroom	4 Bedroom
77612	786	792	1042	1408	1412
75966	786	792	1042	1408	1412
77632	876	936	1152	1500	1560
75933	786	792	1042	1408	1412
75780	786	792	1042	1408	1412
77615	786	792	1042	1408	1412
75951	786	792	1042	1408	1412
75751	786	792	1042	1408	1412
75730	786	792	1042	1408	1412
77662	780	840	1042	1344	1404
11002	700	040	Jeff Davis	1344	1404
Zip Code	0 Bedroom	1 Bedroom	2 Bedroom	3 Bedroom	4 Bedroom
79734	730	782	986	1301	1440
79734	730	782	986	1301	1440
79004	730	702	1	1301	1440
7in Codo	O Dodroom	1 Dodroom	Jefferson	2 Dadraam	4 Dadraam
Zip Code 77708	0 Bedroom	1 Bedroom	2 Bedroom	3 Bedroom	4 Bedroom
	936	1008	1236	1608	1680
77703	780	828	1020	1332	1380
77707	1008	1080	1332	1740	1812
77705	780	840	1032	1344	1404
77629	720	768	960	1248	1308
77701	780	840	1032	1344	1404
77627	924	984	1212	1584	1644
77702	924	984	1212	1584	1644
77706	972	1044	1284	1680	1740
77713	1164	1236	1524	1992	2064
77725	912	972	1200	1560	1632
77642	876	936	1152	1500	1560
77665	984	1068	1272	1704	2172
77704	912	972	1200	1560	1632
77613	900	960	1188	1548	1608
77726	912	972	1200	1560	1632
77640	900	960	1188	1548	1608
77622	1032	1104	1356	1764	1836
77720	912	972	1200	1560	1632
77655	912	972	1200	1560	1632
			Jim Hogg		
Zip Code	0 Bedroom	1 Bedroom	2 Bedroom	3 Bedroom	4 Bedroom
78361	672	720	908	1290	1326
78360	672	720	908	1290	1326
78582	768	768	984	1284	1416
			Jim Wells		
Zip Code	0 Bedroom	1 Bedroom	2 Bedroom	3 Bedroom	4 Bedroom

010	l 022	l 1004	1252	1527
	1			1537
				1537
				1848
		+	+	1848
			+	1537
			+	1537
			+	1537
810	832		1352	1537
	1		1	4 Bedrooi
			-	2652
				2220
960	1092		1716	2148
1020	1152	1368	1812	2268
1020	1152	1380	1836	2280
1428	1620	1932	2568	3192
1056	1200	1428	1896	2364
1128	1284	1524	2028	2520
1068	1212	1440	1908	2376
984	1116	1332	1764	2196
936	1056	1260	1668	2088
924	1044	1248	1656	2064
1068	1212	1440	1908	2376
1044	1176	1404	1860	2316
1248	1416	1692	2244	2796
	•	Jones		
0 Bedroom	1 Bedroom	2 Bedroom	3 Bedroom	4 Bedrooi
768	792	1032	1392	1776
768	792	1032	1392	1776
768	792	1032	1392	1776
780	828	1068	1452	1800
768	792	1032	1392	1776
768	792	1032	1392	1776
768	804	1044	1404	1788
768	792	1032	1392	1776
768	792	1032	1392	1776
768	792	1032	1392	1776
768	792	1032	1392	1776
	1	Karnes	1	1
		Rainos		
0 Bedroom	1 Bedroom	2 Bedroom	3 Bedroom	4 Bedrooi
0 Bedroom 671	1 Bedroom		3 Bedroom 1301	4 Bedroor 1400
	1020 1428 1056 1128 1068 984 936 924 1068 1044 1248  0 Bedroom 768 768 768 768 768 768 768 768 768 768	810       832         852       936         810       832         810       832         810       832         810       832         810       832         810       832         810       832         810       832         810       832         810       832         810       832         810       832         810       832         810       832         810       832         810       832         810       832         84       1128         960       1092         1152       1020         1152       1200         1128       1284         1068       1212         984       1116         936       1056         924       1044         1068       1212         1044       1176         1248       1416         0 Bedroom       1 Bedroom         768       792         768       792         768       792	810         832         1094           852         936         1176           810         832         1094           810         832         1094           810         832         1094           810         832         1094           810         832         1094           810         832         1094           810         832         1094           810         832         1094           810         832         1094           810         832         1094           810         832         1094           810         832         1094           810         832         1094           Johnson         2 Bedroom           1188         1344         1608           128         1344         1608           1020         1152         1368           1020         1152         1380           1428         1620         1932           1056         1200         1428           1128         1284         1524           1068         1212         1440           1044         1248 </td <td>810         832         1094         1352           852         936         1176         1548           852         936         1176         1548           810         832         1094         1352           810         832         1094         1352           810         832         1094         1352           810         832         1094         1352           810         832         1094         1352           810         832         1094         1352           810         832         1094         1352           810         832         1094         1352           810         832         1094         1352           Johnson         1         186         1352           Johnson         2         Bedroom         3 Bedroom           1188         1344         1608         2136           1128         1344         1608         2136           1996         1152         1368         1812           1020         1152         1380         1836           1428         1620         1932         2568           1056</td>	810         832         1094         1352           852         936         1176         1548           852         936         1176         1548           810         832         1094         1352           810         832         1094         1352           810         832         1094         1352           810         832         1094         1352           810         832         1094         1352           810         832         1094         1352           810         832         1094         1352           810         832         1094         1352           810         832         1094         1352           Johnson         1         186         1352           Johnson         2         Bedroom         3 Bedroom           1188         1344         1608         2136           1128         1344         1608         2136           1996         1152         1368         1812           1020         1152         1380         1836           1428         1620         1932         2568           1056

78062	671	760	959	1301	1400
78119	792	912	1116	1440	1596
78118	768	960	1092	1344	1800
78151	671	760	959	1301	1400
78117	671	760	959	1301	1400
78116	671	760	959	1301	1400
70110	071	700	Kaufman	1001	1100
Zip Code	0 Bedroom	1 Bedroom	2 Bedroom	3 Bedroom	4 Bedroom
75143	972	1032	1224	1560	2052
75147	924	996	1176	1500	1968
75169	912	972	1152	1464	1932
75157	972	1032	1224	1560	2052
75474	1044	1116	1320	1680	2208
75182	1680	1836	2196	2832	3756
75160	1104	1176	1392	1776	2328
75032	1548	1656	1956	2496	3276
75126	1680	1788	2124	2712	3552
75118	1152	1224	1452	1848	2436
75161	1140	1212	1440	1836	2412
75159	1140	1212	1440	1836	2412
75156	1152	1224	1452	1848	2436
75142	1056	1128	1332	1692	2232
75158	1296	1392	1644	2100	2748
75114	1356	1452	1716	2184	2868
			Kendall		
Zip Code	0 Bedroom	1 Bedroom	2 Bedroom	3 Bedroom	4 Bedroom
78013	960	1152	1404	1740	2232
78606	780	924	1140	1440	1800
78015	1476	1764	2160	2736	3420
78004	1128	1356	1668	2088	2628
78070	1212	1440	1740	2244	2760
78027	996	1188	1464	1848	2304
78074	1080	1308	1632	2016	2556
78006	1092	1308	1632	2016	2556
78624	960	1152	1404	1740	2232
			Kendey		
Zip Code	0 Bedroom	1 Bedroom	2 Bedroom	3 Bedroom	4 Bedroom
78338	730	782	986	1301	1440
78385	730	782	986	1301	1440
			Kent		
Zip Code	0 Bedroom	1 Bedroom	2 Bedroom	3 Bedroom	4 Bedroom
79528	730	782	986	1301	1440
79549	730	782	986	1301	1440
79518	730	782	986	1301	1440

Kerr

Zip Code	0 Bedroom	1 Bedroom	2 Bedroom	3 Bedroom	4 Bedroom
78025	804	919	1087	1504	1606
78055	708	828	1008	1296	1596
78024	804	919	1087	1504	1606
78029	804	919	1087	1504	1606
78631	804	919	1087	1504	1606
78013	960	1152	1404	1740	2232
78063	912	1080	1308	1680	2076
78058	804	919	1087	1504	1606
78624	960	1152	1404	1740	2232
78010	864	1020	1236	1596	1956
76849	804	919	1087	1504	1606
78028	804	919	1087	1504	1606
78003	888	1044	1272	1632	2016
			Kimble		
Zip Code	0 Bedroom	1 Bedroom	2 Bedroom	3 Bedroom	4 Bedroom
76849	703	811	950	1175	1387
78631	703	811	950	1175	1387
76874	703	811	950	1175	1387
76856	703	811	950	1175	1387
76859	703	811	950	1175	1387
76854	703	811	950	1175	1387
76883	703	811	950	1175	1387
			King		
Zip Code	0 Bedroom	1 Bedroom	2 Bedroom	3 Bedroom	4 Bedroom
79248	730	782	986	1301	1440
79236	730	782	986	1301	1440
			Kinney		
Zip Code	0 Bedroom	1 Bedroom	2 Bedroom	3 Bedroom	4 Bedroom
78832	773	828	1045	1292	1526
78877	773	828	1045	1292	1526
			Kleberg		
Zip Code	0 Bedroom	1 Bedroom	2 Bedroom	3 Bedroom	4 Bedroom
78379	787	892	1172	1499	1712
78363	787	892	1172	1499	1712
			Knox		
Zip Code	0 Bedroom	1 Bedroom	2 Bedroom	3 Bedroom	4 Bedroom
76380	672	720	908	1123	1326
76371	672	720	908	1123	1326
76363	672	720	908	1123	1326
79529	672	720	908	1123	1326
			La Salle		
Zip Code	0 Bedroom	1 Bedroom	2 Bedroom	3 Bedroom	4 Bedroom

78014	672	797	908	1290	1326
78019	900	912	1128	1464	1620
78001	672	797	908	1290	1326
78021	672	797	908	1290	1326

Lamar

Zip Code	0 Bedroom	1 Bedroom	2 Bedroom	3 Bedroom	4 Bedroom
75473	666	745	961	1297	1645
75477	666	745	961	1297	1645
75486	666	745	961	1297	1645
75416	666	745	961	1297	1645
75470	666	745	961	1297	1645
75421	666	745	961	1297	1645
75425	666	745	961	1297	1645
75417	666	745	961	1297	1645
75460	666	745	961	1297	1645
75461	666	745	961	1297	1645
75446	666	745	961	1297	1645
75435	666	745	961	1297	1645
75434	666	745	961	1297	1645
75436	666	745	961	1297	1645
75462	666	745	961	1297	1645
75411	666	745	961	1297	1645
75468	666	745	961	1297	1645

Lamb

Zip Code	0 Bedroom	1 Bedroom	2 Bedroom	3 Bedroom	4 Bedroom
79326	672	690	908	1163	1232
79064	672	690	908	1163	1232
79369	672	690	908	1163	1232
79339	672	690	908	1163	1232
79082	672	690	908	1163	1232
79371	672	690	908	1163	1232
79313	804	924	1140	1620	1944
79347	672	690	908	1163	1232
79027	672	690	908	1163	1232
79312	672	690	908	1163	1232
79031	672	690	908	1163	1232
79043	672	690	908	1163	1232

Lampasas

Zip Code	0 Bedroom	1 Bedroom	2 Bedroom	3 Bedroom	4 Bedroom
76539	732	732	948	1308	1524
76853	744	744	984	1344	1344
76528	708	720	912	1296	1560
76522	744	744	948	1344	1608
76550	684	696	912	1236	1248

76525	708	708	912	1284	1524
76824	720	732	960	1308	1308
			Lavaca		
Zip Code	0 Bedroom	1 Bedroom	2 Bedroom	3 Bedroom	4 Bedroom
77995	792	912	1116	1440	1596
77975	739	770	1000	1296	1459
78956	739	770	1000	1296	1459
77986	739	770	1000	1296	1459
77987	739	770	1000	1296	1459
77984	739	770	1000	1296	1459
77964	739	770	1000	1296	1459
78941	1152	1320	1560	2004	2388
		•	Lee		
Zip Code	0 Bedroom	1 Bedroom	2 Bedroom	3 Bedroom	4 Bedroom
78621	1152	1320	1560	2004	2388
78945	1152	1320	1560	2004	2388
78946	875	994	1182	1462	1726
76567	744	840	984	1416	1704
78947	875	994	1182	1462	1726
78942	1152	1320	1560	2004	2388
78650	1152	1320	1560	2004	2388
76578	1152	1320	1560	2004	2388
78948	875	994	1182	1462	1726
77853	875	994	1182	1462	1726
78659	1152	1320	1560	2004	2388
			Leon		
Zip Code	0 Bedroom	1 Bedroom	2 Bedroom	3 Bedroom	4 Bedroom
77864	691	709	934	1204	1266
77850	691	709	934	1204	1266
77855	691	709	934	1204	1266
77871	691	709	934	1204	1266
77865	744	840	984	1416	1704
75846	691	709	934	1204	1266
75852	691	709	934	1204	1266
75831	691	709	934	1204	1266
75833	691	709	934	1204	1266
75850	691	709	934	1204	1266
75855	691	709	934	1204	1266
			Liberty		
Zip Code	0 Bedroom	1 Bedroom	2 Bedroom	3 Bedroom	4 Bedroom
77327	984	1068	1272	1704	2172
77564	984	1068	1272	1704	2172
77372	1008	1092	1296	1716	2208
77575	984	1068	1272	1704	2172

77538	984	1068	1272	1704	2172
77582	1133	1217	1450	1924	2470
77597	984	1068	1272	1704	2172
77368	984	1068	1272	1704	2172
77369	984	1068	1272	1704	2172
77535	984	1068	1272	1704	2172
77561	984	1068	1272	1704	2172
77357	984	1068	1272	1704	2172
77328	984	1068	1272	1704	2172
77371	984	1068	1272	1704	2172
77533	984	1068	1272	1704	2172

### Limestone

Zip Code	0 Bedroom	1 Bedroom	2 Bedroom	3 Bedroom	4 Bedroom
76624	756	804	1032	1368	1512
76667	654	748	984	1217	1366
76682	852	924	1164	1572	1752
76642	672	768	912	1296	1560
76687	756	840	984	1416	1704
76686	654	748	984	1217	1366
76653	864	984	1176	1668	2016
76693	654	748	984	1217	1366
75846	654	748	984	1217	1366
76635	654	748	984	1217	1366
76673	744	780	1020	1356	1512
76678	654	748	984	1217	1366
75838	654	748	984	1217	1366
76648	654	748	984	1217	1366
76664	756	804	1032	1368	1512

# Lipscomb

Zip Code	0 Bedroom	1 Bedroom	2 Bedroom	3 Bedroom	4 Bedroom
79046	712	763	962	1204	1405
79005	712	763	962	1204	1405
79014	712	763	962	1204	1405
79056	712	763	962	1204	1405
79070	712	763	962	1204	1405
79024	712	763	962	1204	1405
79034	712	763	962	1204	1405

# Live Oak

Zip Code	0 Bedroom	1 Bedroom	2 Bedroom	3 Bedroom	4 Bedroom
78060	694	713	937	1331	1368
78071	694	713	937	1331	1368
78119	792	912	1116	1440	1596
78008	768	960	1092	1344	1800
78075	694	713	937	1331	1368

78350	694	713	937	1331	1368
78389	960	1068	1308	1728	2016
78383	852	936	1176	1548	1848
78022	694	713	937	1331	1368
78102	694	713	937	1331	1368
78368	852	936	1176	1548	1848
78372	694	713	937	1331	1368

Llano

Zip Code	0 Bedroom	1 Bedroom	2 Bedroom	3 Bedroom	4 Bedroom
78607	862	884	1164	1439	1739
78672	862	884	1164	1439	1739
78611	862	884	1164	1439	1739
76885	862	884	1164	1439	1739
76869	862	884	1164	1439	1739
78639	862	884	1164	1439	1739
78643	862	884	1164	1439	1739
78609	862	884	1164	1439	1739
76831	862	884	1164	1439	1739
78624	960	1152	1404	1740	2232
78657	862	884	1164	1439	1739

Loving

Zip Code	0 Bedroom	1 Bedroom	2 Bedroom	3 Bedroom	4 Bedroom
79754	730	782	986	1301	1440

#### Lubbock 2 Bedroo

Zip Code	0 Bedroom	1 Bedroom	2 Bedroom	3 Bedroom	4 Bedroom
79404	696	792	972	1392	1680
79311	696	792	972	1392	1680
79366	900	1044	1284	1824	2184
79358	732	852	1044	1476	1776
79406	876	1008	1248	1764	2112
79452	804	924	1140	1620	1944
79381	696	792	972	1392	1680
79329	732	852	1044	1476	1776
79493	804	924	1140	1620	1944
79350	696	792	972	1392	1680
79415	732	852	1044	1476	1776
79423	840	972	1200	1704	2040
79413	912	1056	1296	1836	2208
79430	804	924	1140	1620	1944
79490	804	924	1140	1620	1944
79424	828	960	1176	1668	2004
79412	744	864	1056	1500	1800
79414	780	912	1116	1584	1896
79410	984	1140	1404	1992	2388

79411	792	912	1128	1596	1920
79408	804	924	1140	1620	1944
79363	732	840	1032	1464	1752
79491	804	928	1141	1618	1942
79364	696	792	972	1392	1680
79499	804	924	1140	1620	1944
79402	804	924	1140	1620	1944
79416	924	1068	1308	1848	2220
79407	720	828	1020	1440	1740
79409	804	924	1140	1620	1944
79382	852	984	1212	1716	2064
79403	732	840	1032	1464	1752
79343	696	792	972	1392	1680
79453	804	924	1140	1620	1944
79313	804	924	1140	1620	1944
79401	852	984	1212	1716	2064
79464	804	924	1140	1620	1944
			Lynn		
Zip Code	0 Bedroom	1 Bedroom	2 Bedroom	3 Bedroom	4 Bedroom
79373	636	744	912	1296	1536
79331	732	732	912	1296	1560
79364	696	792	972	1392	1680
79356	696	792	972	1392	1680
79423	840	972	1200	1704	2040
79345	672	792	972	1380	1644
79383	648	744	912	1296	1548
79381	696	792	972	1392	1680
79351	636	744	912	1296	1536
			Madison		
Zip Code	0 Bedroom	1 Bedroom	2 Bedroom	3 Bedroom	4 Bedroom
75852	778	878	1051	1300	1535
77861	778	878	1051	1300	1535
77831	778	878	1051	1300	1535
77871	778	878	1051	1300	1535
77872	778	878	1051	1300	1535
77864	778	878	1051	1300	1535
			Marion		
Zip Code	0 Bedroom	1 Bedroom	2 Bedroom	3 Bedroom	4 Bedroom
75651	792	900	1116	1404	1560
75555	672	727	908	1213	1326
75683	708	804	948	1308	1500
75630	672	727	908	1213	1326
75668	672	727	908	1213	1326
75640	1032	1176	1416	1896	2160

			Martin		
Zip Code	0 Bedroom	1 Bedroom	2 Bedroom	3 Bedroom	4 Bedroom
79331	732	732	912	1296	1560
79749	732	732	912	1296	1560
79782	1212	1224	1512	1872	2544
79705	1428	1428	1764	2184	3024
79783	744	744	924	1308	1572
		•	Mason	•	
Zip Code	0 Bedroom	1 Bedroom	2 Bedroom	3 Bedroom	4 Bedroom
78624	960	1152	1404	1740	2232
76831	722	773	976	1360	1424
76869	722	773	976	1360	1424
76856	722	773	976	1360	1424
76842	722	773	976	1360	1424
76820	722	773	976	1360	1424
76825	722	773	976	1360	1424
		•	Matagorda	•	
Zip Code	0 Bedroom	1 Bedroom	2 Bedroom	3 Bedroom	4 Bedroom
77404	804	810	1066	1475	1824
77440	804	810	1066	1475	1824
77458	804	810	1066	1475	1824
77428	804	810	1066	1475	1824
77480	816	1080	1236	1656	2136
77420	1452	1560	1860	2472	3168
77468	804	810	1066	1475	1824
77457	804	810	1066	1475	1824
77414	804	810	1066	1475	1824
77415	804	810	1066	1475	1824
77482	804	810	1066	1475	1824
77465	804	810	1066	1475	1824
77419	804	810	1066	1475	1824
77483	804	810	1066	1475	1824
77456	804	810	1066	1475	1824
	1	•	Maverick	1	
Zip Code	0 Bedroom	1 Bedroom	2 Bedroom	3 Bedroom	4 Bedroom
78852	719	724	935	1186	1267
78853	719	724	935	1186	1267
		<u> </u>	i and the second	•	

# McCulloch

Zip Code	0 Bedroom	1 Bedroom	2 Bedroom	3 Bedroom	4 Bedroom
76825	790	811	1068	1320	1559
76871	790	811	1068	1320	1559
76836	790	811	1068	1320	1559

76858	790	811	1068	1320	1559
76872	790	811	1068	1320	1559
76887	790	811	1068	1320	1559
76852	790	811	1068	1320	1559

McClennan

			McClennan		
Zip Code	0 Bedroom	1 Bedroom	2 Bedroom	3 Bedroom	4 Bedroom
76624	756	804	1032	1368	1512
76716	816	864	1104	1464	1572
76684	808	859	1098	1458	1560
76524	888	960	1212	1620	1776
76664	756	804	1032	1368	1512
76702	816	864	1104	1464	1572
76689	804	852	1080	1452	1572
76703	816	864	1104	1464	1572
76622	816	864	1104	1464	1572
76621	816	864	1104	1464	1572
76799	808	859	1098	1458	1560
76630	864	924	1176	1560	1668
76657	912	960	1236	1644	1752
76655	948	1020	1296	1728	1860
76710	840	888	1140	1512	1620
76798	816	864	1104	1464	1572
76633	900	960	1224	1620	1740
76691	768	816	1044	1392	1512
76640	780	840	1068	1416	1512
76707	780	840	1068	1416	1512
76706	816	864	1104	1464	1572
76643	1056	1128	1440	1908	2040
76561	744	780	1020	1356	1560
76708	828	888	1128	1500	1608
76705	744	780	1020	1356	1512
76701	912	972	1248	1656	1776
76638	924	984	1260	1668	1788
76797	808	859	1098	1458	1560
76712	912	972	1236	1644	1752
76711	936	996	1272	1692	1812
76704	744	780	1020	1356	1512
76682	852	924	1164	1572	1752
76714	816	864	1104	1464	1572
76654	768	828	1056	1404	1512
76557	744	780	1020	1356	1524
76673	744	780	1020	1356	1512
76678	808	859	1098	1458	1560
78072	730	782	986	1301	1440

78026	864	1080	1236	1524	2040
78007	730	782	986	1301	1440
78071	730	782	986	1301	1440
			Medina		
Zip Code	0 Bedroom	1 Bedroom	2 Bedroom	3 Bedroom	4 Bedroom
78886	768	828	1092	1404	1572
78066	1044	1188	1488	1920	2256
78039	636	696	912	1164	1308
78861	744	816	1068	1368	1536
78057	768	828	1092	1404	1572
78003	888	1044	1272	1632	2016
78254	1248	1464	1776	2292	2820
78023	1464	1728	2088	2700	3312
78056	972	1128	1392	1800	2160
78850	768	828	1092	1404	1572
78253	1344	1572	1920	2472	3036
78016	660	720	936	1224	1440
78059	684	744	972	1248	1440
78884	864	1020	1236	1596	1956
78009	888	972	1272	1632	1836
78052	672	816	960	1200	1536
78063	912	1080	1308	1680	2076
			Medina	1555	
Zip Code	0 Bedroom	1 Bedroom		3 Bedroom	4 Bedroom
Zip Code 76859	0 Bedroom 672		Medina		
•		1 Bedroom	Medina 2 Bedroom	3 Bedroom	4 Bedroom
76859	672	1 Bedroom 720	Medina 2 Bedroom 908	3 Bedroom 1290	4 Bedroom 1326
76859 76848	672 672	1 Bedroom 720 720	Medina 2 Bedroom 908 908	3 Bedroom 1290 1290	4 Bedroom 1326 1326
76859 76848 76841	672 672 672	1 Bedroom 720 720 720	Medina 2 Bedroom 908 908 908	3 Bedroom 1290 1290 1290	4 Bedroom 1326 1326 1326
76859 76848 76841	672 672 672	1 Bedroom 720 720 720	Medina 2 Bedroom 908 908 908 908 908	3 Bedroom 1290 1290 1290	4 Bedroom 1326 1326 1326
76859 76848 76841 76854	672 672 672 672	1 Bedroom 720 720 720 720 720	Medina 2 Bedroom 908 908 908 908 908 Midland	3 Bedroom 1290 1290 1290 1290	4 Bedroom 1326 1326 1326 1326
76859 76848 76841 76854 Zip Code	672 672 672 672 0 Bedroom	1 Bedroom 720 720 720 720 720 1 Bedroom	Medina 2 Bedroom 908 908 908 908 908 Midland 2 Bedroom	3 Bedroom 1290 1290 1290 1290 3 Bedroom	4 Bedroom 1326 1326 1326 1326 4 Bedroom
76859 76848 76841 76854 Zip Code 79702	672 672 672 672 0 Bedroom 1392	1 Bedroom 720 720 720 720 720 1 Bedroom 1392	Medina 2 Bedroom 908 908 908 908 908 Midland 2 Bedroom 1716	3 Bedroom 1290 1290 1290 1290 3 Bedroom 2124	4 Bedroom 1326 1326 1326 1326 4 Bedroom 2940
76859 76848 76841 76854 Zip Code 79702 79708	672 672 672 672 0 Bedroom 1392 1392	1 Bedroom 720 720 720 720 720 720 1 Bedroom 1392 1392	Medina 2 Bedroom 908 908 908 908 908 Midland 2 Bedroom 1716 1716	3 Bedroom 1290 1290 1290 1290 3 Bedroom 2124 2124	4 Bedroom 1326 1326 1326 1326 4 Bedroom 2940 2940
76859 76848 76841 76854 Zip Code 79702 79708 79712	672 672 672 672 0 Bedroom 1392 1392	1 Bedroom 720 720 720 720 720 1 Bedroom 1392 1392 1392	Medina 2 Bedroom 908 908 908 908 908 Midland 2 Bedroom 1716 1716	3 Bedroom 1290 1290 1290 1290 3 Bedroom 2124 2124 2124	4 Bedroom 1326 1326 1326 1326 4 Bedroom 2940 2940
76859 76848 76841 76854 Zip Code 79702 79708 79712 79704	672 672 672 672 0 Bedroom 1392 1392 1392 1392	1 Bedroom 720 720 720 720 720 1 Bedroom 1392 1392 1392 1392	Medina 2 Bedroom 908 908 908 908 908 Midland 2 Bedroom 1716 1716 1716	3 Bedroom 1290 1290 1290 1290 3 Bedroom 2124 2124 2124 2124	4 Bedroom 1326 1326 1326 1326 1326 4 Bedroom 2940 2940 2940 2940
76859 76848 76841 76854 Zip Code 79702 79708 79712 79704 79758	672 672 672 672 0 Bedroom 1392 1392 1392 1392 1212	1 Bedroom 720 720 720 720 720 1 Bedroom 1392 1392 1392 1392 1224	Medina 2 Bedroom 908 908 908 908 908 Midland 2 Bedroom 1716 1716 1716 1716 1716	3 Bedroom 1290 1290 1290 1290 3 Bedroom 2124 2124 2124 2124 1872	4 Bedroom 1326 1326 1326 1326 1326 4 Bedroom 2940 2940 2940 2940 2940
76859 76848 76841 76854 Zip Code 79702 79708 79712 79704 79758 79703	672 672 672 672 0 Bedroom 1392 1392 1392 1392 1212	1 Bedroom 720 720 720 720 720 1 Bedroom 1392 1392 1392 1392 1224 1536	Medina 2 Bedroom 908 908 908 908 908 Midland 2 Bedroom 1716 1716 1716 1716 1716 1512 1884	3 Bedroom 1290 1290 1290 1290 3 Bedroom 2124 2124 2124 2124 2124 2328	4 Bedroom 1326 1326 1326 1326 1326 4 Bedroom 2940 2940 2940 2940 2544 3228
76859 76848 76841 76854  Zip Code 79702 79708 79712 79704 79758 79703 79705	672 672 672 672 0 Bedroom 1392 1392 1392 1392 1212 1524 1428	1 Bedroom 720 720 720 720 720 1 Bedroom 1392 1392 1392 1392 1224 1536 1428	Medina 2 Bedroom 908 908 908 908 908 Midland 2 Bedroom 1716 1716 1716 1716 1716 1716 1716 171	3 Bedroom 1290 1290 1290 1290 3 Bedroom 2124 2124 2124 2124 2124 2124 2124 212	4 Bedroom 1326 1326 1326 1326 1326 4 Bedroom 2940 2940 2940 2940 2544 3228 3024
76859 76848 76841 76854  Zip Code 79702 79708 79712 79704 79758 79703 79705 79706	672 672 672 672 0 Bedroom 1392 1392 1392 1392 1212 1524 1428 1356	1 Bedroom 720 720 720 720 720 1 Bedroom 1392 1392 1392 1392 1392 1224 1536 1428 1368	Medina 2 Bedroom 908 908 908 908 908 Midland 2 Bedroom 1716 1716 1716 1716 1716 1716 1716 171	3 Bedroom 1290 1290 1290 1290 3 Bedroom 2124 2124 2124 2124 2124 2328 2184 2076	4 Bedroom 1326 1326 1326 1326 1326 4 Bedroom 2940 2940 2940 2940 2544 3228 3024 2880
76859 76848 76841 76854  Zip Code 79702 79708 79712 79704 79758 79703 79705 79706 79766	672 672 672 672 0 Bedroom 1392 1392 1392 1392 1212 1524 1428 1356 1212	1 Bedroom 720 720 720 720 720 1 Bedroom 1392 1392 1392 1392 1392 1224 1536 1428 1368 1224	Medina 2 Bedroom 908 908 908 908 908 Midland 2 Bedroom 1716 1716 1716 1716 1716 1716 1716 171	3 Bedroom 1290 1290 1290 1290 3 Bedroom 2124 2124 2124 2124 2124 2124 2124 2187 2328 2184 2076 1872	4 Bedroom 1326 1326 1326 1326 1326 4 Bedroom 2940 2940 2940 2940 2544 3228 3024 2880 2544
76859 76848 76841 76854  Zip Code 79702 79708 79712 79704 79758 79703 79705 79706 79766 79765	672 672 672 672 0 Bedroom 1392 1392 1392 1392 1212 1524 1428 1356 1212	1 Bedroom 720 720 720 720 720 1 Bedroom 1392 1392 1392 1392 1392 1224 1536 1428 1368 1224 1584	Medina 2 Bedroom 908 908 908 908 908 Midland 2 Bedroom 1716 1716 1716 1716 1716 1716 1716 171	3 Bedroom 1290 1290 1290 1290 3 Bedroom 2124 2124 2124 2124 2124 2124 1872 2328 2184 2076 1872 2532	4 Bedroom 1326 1326 1326 1326 1326 1326 4 Bedroom 2940 2940 2940 2940 2544 3228 3024 2880 2544 3108
76859 76848 76848 76841 76854  Zip Code 79702 79708 79712 79704 79758 79703 79705 79706 79766 79765 79701	672 672 672 672 0 Bedroom 1392 1392 1392 1392 1212 1524 1428 1356 1212 1524 1212	1 Bedroom 720 720 720 720 720 720 1 Bedroom 1392 1392 1392 1392 1392 1224 1536 1428 1368 1224 1584 1224	Medina 2 Bedroom 908 908 908 908 908 Midland 2 Bedroom 1716 1716 1716 1716 1716 1716 1512 1884 1764 1680 1512 2052 1512	3 Bedroom 1290 1290 1290 1290 3 Bedroom 2124 2124 2124 2124 2124 2124 1872 2328 2184 2076 1872 2532 1872	4 Bedroom 1326 1326 1326 1326 1326 4 Bedroom 2940 2940 2940 2940 2940 2544 3228 3024 2880 2544 3108 2544

79710	1392	1392	1716	2124	2940
		1	Milam		
Zip Code	0 Bedroom	1 Bedroom	2 Bedroom	3 Bedroom	4 Bedroom
76518	672	738	908	1288	1555
76523	672	738	908	1288	1555
76570	768	876	1044	1488	1788
76577	1152	1320	1560	2004	2388
76534	708	720	912	1296	1560
76569	732	732	936	1332	1608
76511	1152	1320	1560	2004	2388
76556	756	840	984	1416	1704
76578	1152	1320	1560	2004	2388
76519	744	780	972	1380	1668
77836	768	852	984	1416	1704
76520	672	738	908	1288	1555
77857	672	738	908	1288	1555
76567	744	840	984	1416	1704
76530	1152	1320	1560	2004	2388
			Mills		
Zip Code	0 Bedroom	1 Bedroom	2 Bedroom	3 Bedroom	4 Bedroom
76531	672	720	908	1123	1326
76880	672	720	908	1123	1326
76801	672	720	908	1123	1326
76864	672	720	908	1123	1326
76870	672	720	908	1123	1326
76890	672	720	908	1123	1326
76844	684	696	912	1236	1236
76442	672	720	908	1123	1326
		•	Mitchell		
Zip Code	0 Bedroom	1 Bedroom	2 Bedroom	3 Bedroom	4 Bedroom
79512	672	797	908	1277	1514
79545	672	797	908	1277	1514
79565	672	797	908	1277	1514
79532	672	797	908	1277	1514
			Montague		
Zip Code	0 Bedroom	1 Bedroom	2 Bedroom	3 Bedroom	4 Bedroom
76252	811	833	1096	1476	1600
76255	811	833	1096	1476	1600
76230	864	948	1176	1608	1824
76270	1008	1032	1176	1524	1644
76228	816	900	1116	1524	1728
76239	811	833	1096	1476	1600
76265	811	833	1096	1476	1600
76251	811	833	1096	1476	1600

76261	792	876	1080	1476	1680
76225	1008	1032	1176	1524	1620
		•	Montgomery	•	
Zip Code	0 Bedroom	1 Bedroom	2 Bedroom	3 Bedroom	4 Bedroom
77316	1164	1248	1488	1980	2532
77304	1140	1224	1464	1944	2496
77306	1008	1092	1296	1716	2208
77356	1356	1464	1740	2304	2964
77355	1176	1260	1500	1992	2556
77378	1008	1092	1296	1716	2208
77358	1008	1080	1284	1704	2184
77362	1704	1824	2172	2880	3696
77386	1572	1680	2004	2664	3420
77333	1133	1217	1450	1924	2470
77339	1368	1476	1752	2328	2988
77873	984	1068	1272	1704	2172
77385	1356	1452	1728	2292	2940
77447	1296	1392	1656	2196	2820
77387	1260	1356	1608	2136	2736
77302	1080	1164	1380	1836	2352
77381	1584	1704	2028	2688	3456
77305	1260	1356	1608	2136	2736
77353	1260	1356	1608	2136	2736
77318	1236	1332	1584	2100	2700
77328	984	1068	1272	1704	2172
77327	984	1068	1272	1704	2172
77354	1272	1368	1632	2172	2784
77384	1404	1512	1800	2388	3072
77382	1704	1824	2172	2880	3696
77303	1128	1212	1440	1908	2448
77393	1260	1356	1608	2136	2736
77301	984	1068	1272	1704	2172
77357	984	1068	1272	1704	2172
77365	1188	1284	1524	2028	2592
77372	1008	1092	1296	1716	2208
77380	1512	1620	1932	2568	3288
		•	Moore	•	
Zip Code	0 Bedroom	1 Bedroom	2 Bedroom	3 Bedroom	4 Bedroom
79036	684	780	996	1344	1560
79018	780	864	1116	1380	1728
79029	791	812	1069	1321	1561
79058	696	804	1020	1380	1596
79086	791	812	1069	1321	1561

79013	791	812	1069	1321	1561
79083	791	812	1069	1321	1561
75656	604	690	908	1290	1510
75668	604	690	908	1290	1510
75638	604	690	908	1290	1510
75558	604	690	908	1290	1510
75636	604	690	908	1290	1510
75571	604	690	908	1290	1510
75568	604	690	908	1290	1510

Motley

Zip Code	0 Bedroom	1 Bedroom	2 Bedroom	3 Bedroom	4 Bedroom
79256	672	720	908	1194	1326
79201	672	720	908	1194	1326
79241	672	720	908	1194	1326
79235	696	792	972	1392	1680
79234	672	720	908	1194	1326
79244	672	720	908	1194	1326
79255	672	720	908	1194	1326

Nacogdoches

Zip Code	0 Bedroom	1 Bedroom	2 Bedroom	3 Bedroom	4 Bedroom
75937	722	828	1002	1314	1541
75943	722	828	1002	1314	1541
75946	840	852	1116	1416	1704
75788	722	828	1002	1314	1541
75963	722	828	1002	1314	1541
75964	722	828	1002	1314	1541
75965	722	828	1002	1314	1541
75978	722	828	1002	1314	1541
75961	722	828	1002	1314	1541
75760	684	696	912	1152	1392
75944	722	828	1002	1314	1541
75958	722	828	1002	1314	1541

Navarro

Zip Code	0 Bedroom	1 Bedroom	2 Bedroom	3 Bedroom	4 Bedroom
75155	694	776	1021	1448	1687
76670	1116	1200	1416	1800	2376
75859	694	776	1021	1448	1687
76639	694	776	1021	1448	1687
75119	1044	1116	1320	1680	2208
75105	694	776	1021	1448	1687
75153	694	776	1021	1448	1687
76693	694	776	1021	1448	1687
76679	694	776	1021	1448	1687
76626	1188	1272	1500	1908	2508

694	776	1021	1448	1687
694	776	1021	1448	1687
694	776	1021	1448	1687
694	776	1021	1448	1687
1188	1272	1500	1908	2508
694	776	1021	1448	1687
694	776	1021	1448	1687
694	776	1021	1448	1687
	694 694 694 1188 694	694       776         694       776         694       776         1188       1272         694       776         694       776	694       776       1021         694       776       1021         694       776       1021         1188       1272       1500         694       776       1021         694       776       1021         694       776       1021	694       776       1021       1448         694       776       1021       1448         694       776       1021       1448         1188       1272       1500       1908         694       776       1021       1448         694       776       1021       1448         694       776       1021       1448

#### Newton

Zip Code	0 Bedroom	1 Bedroom	2 Bedroom	3 Bedroom	4 Bedroom
75933	672	720	908	1278	1326
77612	672	720	908	1278	1326
75932	672	720	908	1278	1326
75956	672	720	908	1278	1326
75977	672	720	908	1278	1326
75966	672	720	908	1278	1326
77614	672	720	908	1278	1326
77632	876	936	1152	1500	1560
75928	672	720	908	1278	1326
75951	672	720	908	1278	1326

### Nolan

Zip Code	0 Bedroom	1 Bedroom	2 Bedroom	3 Bedroom	4 Bedroom
79506	695	714	940	1334	1379
79536	768	804	1044	1404	1788
79545	695	714	940	1334	1379
79556	695	714	940	1334	1379
79537	695	714	940	1334	1379
79532	695	714	940	1334	1379
79535	695	714	940	1334	1379
79561	768	792	1032	1392	1776

#### Nueces

Zip Code	0 Bedroom	1 Bedroom	2 Bedroom	3 Bedroom	4 Bedroom
78330	996	1104	1356	1788	2088
78380	852	936	1176	1548	1848
78409	852	936	1176	1548	1848
78408	852	936	1176	1548	1848
78480	984	1092	1344	1776	2064
78402	876	960	1176	1572	1848
78427	984	1092	1344	1776	2064
78401	852	936	1176	1548	1848
78383	852	936	1176	1548	1848
78336	924	1020	1260	1656	1944
78347	986	1091	1342	1769	2064
78413	1152	1284	1572	2076	2424

78410	1068	1176	1452	1920	2232
78460	984	1092	1344	1776	2064
78465	984	1092	1344	1776	2064
78426	984	1092	1344	1776	2064
78414	1176	1296	1596	2100	2460
78463	984	1092	1344	1776	2064
78339	852	936	1176	1548	1848
78363	986	1091	1342	1769	2064
78415	948	1056	1296	1704	1992
78411	984	1092	1344	1776	2064
78404	900	996	1224	1608	1884
78407	900	996	1224	1608	1884
78417	852	936	1176	1548	1848
78343	852	936	1176	1548	1848
78416	876	972	1200	1584	1848
78418	1068	1176	1452	1920	2232
78405	852	936	1176	1548	1848
78466	984	1092	1344	1776	2064
78403	984	1092	1344	1776	2064
78351	900	996	1224	1608	1884
78373	1068	1176	1452	1920	2232
78412	1116	1224	1512	1992	2328
78468	984	1092	1344	1776	2064
78406	1176	1296	1596	2100	2460
78469	984	1092	1344	1776	2064
78467	984	1092	1344	1776	2064
78419	1476	1644	2016	2652	3108
			Ochiltree		
Zip Code	0 Bedroom	1 Bedroom	2 Bedroom	3 Bedroom	4 Bedroom
79033	743	796	1004	1242	1466
79005	743	796	1004	1242	1466
79070	743	796	1004	1242	1466
79093	743	796	1004	1242	1466
79081	743	796	1004	1242	1466
			Oldham		
Zip Code	0 Bedroom	1 Bedroom	2 Bedroom	3 Bedroom	4 Bedroom
79001	816	936	1188	1464	1860
79092	840	960	1224	1512	1920
79010	864	996	1260	1716	1980
79098	816	936	1200	1548	1872
			Orange		
Zip Code	0 Bedroom	1 Bedroom	2 Bedroom	3 Bedroom	4 Bedroom
77632	876	936	1152	1500	1560
77670	864	924	1140	1488	1548

77626	896	958	1178	1537	1598
77611	900	960	1188	1548	1608
77630	876	936	1152	1500	1560
77639	896	958	1178	1537	1598
77662	780	840	1032	1344	1404

Palo Pinto

Zip Code	0 Bedroom	1 Bedroom	2 Bedroom	3 Bedroom	4 Bedroom
76475	696	766	1007	1339	1439
76450	696	766	1007	1339	1439
76453	696	766	1007	1339	1439
76449	696	766	1007	1339	1439
76463	696	766	1007	1339	1439
76067	840	960	1140	1512	1884
76472	696	766	1007	1339	1439
76486	756	828	984	1296	1608
76462	960	1068	1272	1692	2100
76484	696	766	1007	1339	1439
76066	672	756	912	1212	1500
76429	696	766	1007	1339	1439

Panola

Zip Code	0 Bedroom	1 Bedroom	2 Bedroom	3 Bedroom	4 Bedroom
75669	696	708	936	1176	1416
75637	742	762	1002	1238	1358
75639	756	852	1080	1332	1464
75692	864	972	1224	1512	1656
75631	742	762	1002	1238	1358
75975	684	696	912	1152	1392
75691	816	816	1080	1368	1644
75633	768	780	1020	1296	1560
75643	742	762	1002	1238	1358
75672	816	924	1164	1440	1584
75685	742	762	1002	1238	1358
75974	742	762	1002	1238	1358
75954	742	762	1002	1238	1358
75652	756	756	996	1260	1524

Parker

Zip Code	0 Bedroom	1 Bedroom	2 Bedroom	3 Bedroom	4 Bedroom
76086	1140	1284	1536	2040	2544
76066	672	756	912	1212	1500
76067	840	960	1140	1512	1884
76082	1056	1176	1404	1860	2280
76020	948	1068	1284	1704	2112
76439	1080	1224	1464	1944	2424
76085	900	1020	1212	1608	2004

76008	1668	1896	2256	3000	3732
76126	1224	1392	1656	2196	2736
76098	1080	1224	1464	1944	2424
76049	1080	1212	1452	1932	2400
76035	1248	1416	1692	2244	2796
76088	1092	1236	1476	1956	2436
76108	1104	1248	1488	1980	2460
76462	960	1068	1272	1692	2100
76485	1080	1224	1464	1944	2424
76486	756	828	984	1296	1608
76490	864	984	1176	1560	1944
76087	1296	1464	1752	2328	2892
76487	1152	1272	1512	2004	2424
76023	1092	1104	1272	1704	1788
			Parmer	1	
Zip Code	0 Bedroom	1 Bedroom	2 Bedroom	3 Bedroom	4 Bedroom
79035	677	803	914	1212	1336
79053	677	803	914	1212	1336
79347	677	803	914	1212	1336
			Pecos		
Zip Code	0 Bedroom	1 Bedroom	2 Bedroom	3 Bedroom	4 Bedroom
79781	748	966	1111	1578	1680
79740	748	966	1111	1578	1680
79743	748	966	1111	1578	1680
79730	748	966	1111	1578	1680
79735	748	966	1111	1578	1680
79744	748	966	1111	1578	1680
			Polk		
Zip Code	0 Bedroom	1 Bedroom	2 Bedroom	3 Bedroom	4 Bedroom
77360	667	830	946	1343	1378
75936	667	830	946	1343	1378
77327	984	1068	1272	1704	2172
75960	667	830	946	1343	1378
77350	667	830	946	1343	1378
75934	667	830	946	1343	1378
77335	667	830	946	1343	1378
77399	667	830	946	1343	1378
75939	667	830	946	1343	1378
77351	667	830	946	1343	1378
					1070
77326	667	830	946	1343	1378
77326 77332	667 667	830 830	946 946	1343 1343	1378 1378
			946		

79118	888	1020	1296	1752	2028
79107	684	792	1008	1368	1572
79102	684	768	984	1344	1524
79120	696	804	1020	1380	1596
79101	684	768	984	1344	1524
79068	684	780	996	1344	1560
79108	768	876	1116	1512	1752
79121	780	900	1140	1548	1788
79098	816	936	1200	1548	1872
79106	720	816	1044	1416	1632
79012	888	1020	1296	1764	2040
79104	720	816	1044	1416	1632
79109	804	924	1176	1596	1836
79058	696	804	1020	1380	1596
79111	900	1032	1308	1776	2052
79124	900	1032	1308	1776	2052
79159	696	804	1020	1380	1596
79103	792	912	1164	1572	1824
79117	696	804	1020	1380	1596
79116	696	804	1020	1380	1596
		l	Presidio		
Zip Code	0 Bedroom	1 Bedroom	2 Bedroom	3 Bedroom	4 Bedroom
79846	672	720	908	1290	1326
		•	Rains		
Zip Code	0 Bedroom	1 Bedroom	2 Bedroom	3 Bedroom	4 Bedroom
75440	686	780	928	1249	1355
75453	1056	1128	1332	1692	2232
75472	686	780	928	1249	1355
75410	686	780	928	1249	1355
75497	686	780	928	1249	1355
			Randall		
Zip Code	0 Bedroom	1 Bedroom	2 Bedroom	3 Bedroom	4 Bedroom
79114	792	912	1164	1572	1824
79124	900	1032	1308	1776	2052
79019	756	864	1104	1500	1728
79015	720	828	1056	1428	1656
79098	816	936	1200	1548	1872
79091	720	828	1056	1428	1656
79119	876	1008	1284	1740	2004
79121	780	900	1140	1548	1788
79103	792	912	1164	1572	1824
79094	708	816	1032	1404	1620
79042	684	768	984	1344	1524
79016	720	828	1056	1428	1656

79109	804	924	1176	1596	1836
79110	864	984	1260	1704	1968
79118	888	1020	1296	1752	2028
79106	720	816	1044	1416	1632
77100	.20	0.0	Reagan	1110	1002
Zip Code	0 Bedroom	1 Bedroom	2 Bedroom	3 Bedroom	4 Bedroom
79739	904	968	1222	1510	1783
76932	904	968	1222	1510	1783
		1	Real	•	
Zip Code	0 Bedroom	1 Bedroom	2 Bedroom	3 Bedroom	4 Bedroom
78873	769	824	1040	1465	1519
78833	769	824	1040	1465	1519
78880	769	824	1040	1465	1519
78879	769	824	1040	1465	1519
78828	769	824	1040	1465	1519
78801	769	824	1040	1465	1519
		•	Red River		
Zip Code	0 Bedroom	1 Bedroom	2 Bedroom	3 Bedroom	4 Bedroom
75417	672	690	908	1123	1326
75436	672	690	908	1123	1326
75435	672	690	908	1123	1326
75426	672	690	908	1123	1326
75412	672	690	908	1123	1326
75416	672	690	908	1123	1326
75559	720	720	912	1128	1452
75550	672	690	908	1123	1326
75554	720	720	912	1128	1452
		•	Reeves		
Zip Code	0 Bedroom	1 Bedroom	2 Bedroom	3 Bedroom	4 Bedroom
79772	743	881	1003	1426	1465
79770	743	881	1003	1426	1465
79780	743	881	1003	1426	1465
79785	743	881	1003	1426	1465
79718	743	881	1003	1426	1465
			Refugio		
Zip Code	0 Bedroom	1 Bedroom	2 Bedroom	3 Bedroom	4 Bedroom
78393	690	817	932	1152	1476
77950	690	817	932	1152	1476
77990	690	817	932	1152	1476
			Roberts		
Zip Code	0 Bedroom	1 Bedroom	2 Bedroom	3 Bedroom	4 Bedroom
79059	730	782	986	1301	1440
79065	730	782	986	1301	1440
79081	730	782	986	1301	1440

Tip Code	79070	730	782	986	1301	1440
Times				Robertson	•	
77856         900         996         1152         1632         1872           77870         911         1009         1170         1662         1898           76629         744         840         984         1416         1704           76687         756         840         984         1416         1704           77808         1020         1128         1308         1860         2124           77882         911         1009         1170         1662         1898           77865         744         840         984         1416         1704           76653         864         984         1176         1668         2016           77859         744         840         984         1416         1704           77807         912         1020         1176         1668         1908           77867         792         888         1032         1452         1704           75082         1548         1656         1956         2496         3276           75032         1548         1656         1956         2496         3276           75032         1560         1668         1	Zip Code	0 Bedroom	1 Bedroom		3 Bedroom	4 Bedroom
76629         744         840         984         1416         1704           76687         756         840         984         1416         1704           77808         1020         1128         1308         1860         2124           77882         911         1009         1170         1662         1898           77865         744         840         984         1416         1704           76653         864         984         1176         1668         2016           77859         744         840         984         1416         1704           77837         744         840         984         1416         1704           77807         912         1020         1176         1668         1908           77867         792         888         1032         1452         1704           Rockwall           Zip Code         0 Bedroom         1 Bedroom         2 Bedroom         3 Bedroom         4 Bedroom           75082         1548         1656         1956         2496         3276           75126         1680         1788         2124         2712         3552	•	900	996	1152	1632	1872
76687         756         840         984         1416         1704           77808         1020         1128         1308         1860         2124           77882         911         1009         1170         1662         1898           77865         744         840         984         1416         1704           76653         864         984         1176         1668         2016           77859         744         840         984         1416         1704           77837         744         840         984         1416         1704           77837         744         840         984         1416         1704           77807         912         1020         1176         1668         1908           77867         792         888         1032         1452         1704           Rockwall           Zip Code         0 Bedroom         1 Bedroom         2 Bedroom         3 Bedroom         4 Bedroom           75082         1548         1656         1956         2496         3276           75032         1548         1656         1956         2496         3276	77870	911	1009	1170	1662	1898
77808         1020         1128         1308         1860         2124           77882         911         1009         1170         1662         1898           77865         744         840         984         1416         1704           76653         864         984         1176         1668         2016           77859         744         840         984         1416         1704           77837         744         840         984         1416         1704           77807         912         1020         1176         1668         1908           77867         792         888         1032         1452         1704           Rockwall           Zip Code         0 Bedroom         1 Bedroom         2 Bedroom         3 Bedroom         4 Bedroom           75088         1776         1896         2244         2856         3756           75032         1548         1656         1956         2496         3276           75087         1560         1668         1980         2520         3312           75087         1560         1668         1980         2520         3312 </td <td>76629</td> <td>744</td> <td>840</td> <td>984</td> <td>1416</td> <td>1704</td>	76629	744	840	984	1416	1704
77882         911         1009         1170         1662         1898           77865         744         840         984         1416         1704           76653         864         984         1176         1668         2016           77859         744         840         984         1416         1704           77857         744         840         984         1416         1704           77807         912         1020         1176         1668         1908           77867         792         888         1032         1452         1704           Rockwall           Zip Code         0 Bedroom         1 Bedroom         2 Bedroom         3 Bedroom         4 Bedroom           75082         1548         1656         1956         2496         3276           75126         1680         1738         2124         2712         3552           75087         1560         1668         1980         2520         3312           75098         1856         1776         2100         2676         3516           75100         1104         1176         1392         1776         2328 <td>76687</td> <td>756</td> <td>840</td> <td>984</td> <td>1416</td> <td>1704</td>	76687	756	840	984	1416	1704
77865         744         840         984         1416         1704           76653         864         984         1176         1668         2016           77859         744         840         984         1416         1704           77837         744         840         984         1416         1704           77807         912         1020         1176         1668         1908           77867         792         888         1032         1452         1704           Rockwall           Zip Code         0 Bedroom         1 Bedroom         2 Bedroom         3 Bedroom         4 Bedroom           75088         1776         1896         2244         2856         3756           75032         1548         1656         1956         2496         3276           75126         1680         1788         2124         2712         3552           75087         1560         1668         1980         2520         3312           75087         1560         1668         1980         2520         3316           75160         1104         1176         1392         1776         2328<	77808	1020	1128	1308	1860	2124
76653         864         984         1176         1668         2016           77859         744         840         984         1416         1704           77837         744         840         984         1416         1704           77807         912         1020         1176         1668         1908           77867         792         888         1032         1452         1704           Rockwall           Zip Code         0 Bedroom         1 Bedroom         2 Bedroom         3 Bedroom         4 Bedroom           75088         1776         1896         2244         2856         3756           75032         1548         1656         1956         2496         3276           75126         1680         1788         2124         2712         3552           75087         1560         1668         1980         2520         3312           75089         1656         1776         2100         2676         3516           75160         1104         1176         1392         1776         2328           75089         1896         2028         2400         3060         40	77882	911	1009	1170	1662	1898
77859         744         840         984         1416         1704           77837         744         840         984         1416         1704           77807         912         1020         1176         1668         1908           77867         792         888         1032         1452         1704           Rockwall           Zip Code         0 Bedroom         1 Bedroom         2 Bedroom         3 Bedroom         4 Bedroom           75088         1776         1896         2244         2856         3756           75082         1548         1656         1956         2496         3276           75126         1680         1788         2124         2712         3552           75087         1560         1668         1980         2520         3312           75098         1656         1776         2100         2676         3516           75160         1104         1176         1392         1776         2328           75189         1608         1728         2040         3060         4020           75132         1596         1716         2028         2580	77865	744	840	984	1416	1704
77837         744         840         984         1416         1704           77807         912         1020         1176         1668         1908           77867         792         888         1032         1452         1704           Rockwall           Rockwall           Zip Code         0 Bedroom         1 Bedroom         2 Bedroom         3 Bedroom         4 Bedroom           75088         1776         1896         2244         2856         3756           75032         1548         1656         1956         2496         3276           75126         1680         1788         2124         2712         3552           75087         1560         1668         1980         2520         3312           75098         1656         1776         2100         2676         3516           75180         1104         1176         1392         1776         2328           75089         1896         2028         2400         3060         4020           75132         1596         1716         2028         2580         3384           75189         1608         1728 </td <td>76653</td> <td>864</td> <td>984</td> <td>1176</td> <td>1668</td> <td>2016</td>	76653	864	984	1176	1668	2016
77807         912         1020         1176         1668         1908           77867         792         888         1032         1452         1704           Rockwall           2 Bedroom         3 Bedroom         4 Bedroom           75088         1776         1896         2244         2856         3756           75126         1680         1788         2124         2712         3552           75087         1560         1668         1980         2520         3312           75087         1560         1104         1176         1392         1776         2328           75160         1104         1176         1392         1776         2328           75089         1896         2028         2400         3060         4020           75132         15	77859	744	840	984	1416	1704
T7867   792   888   1032   1452   1704	77837	744	840	984	1416	1704
Zip Code         0 Bedroom         1 Bedroom         2 Bedroom         3 Bedroom         4 Bedroom           75088         1776         1896         2244         2856         3756           75032         1548         1656         1956         2496         3276           75126         1680         1788         2124         2712         3552           75087         1560         1668         1980         2520         3312           75098         1656         1776         2100         2676         3516           75160         1104         1176         1392         1776         2328           75089         1896         2028         2400         3060         4020           75132         1596         1716         2028         2580         3384           75189         1608         1728         2040         2604         3420           Runnels           Zip Code         0 Bedroom         1 Bedroom         2 Bedroom         3 Bedroom         4 Bedroom           76875         707         726         955         1181         1295           79861         780         816         1056	77807	912	1020	1176	1668	1908
Zip Code         0 Bedroom         1 Bedroom         2 Bedroom         3 Bedroom         4 Bedroom           75088         1776         1896         2244         2856         3756           75032         1548         1656         1956         2496         3276           75126         1680         1788         2124         2712         3552           75087         1560         1668         1980         2520         3312           75098         1656         1776         2100         2676         3516           75160         1104         1176         1392         1776         2328           75089         1896         2028         2400         3060         4020           75132         1596         1716         2028         2580         3384           75189         1608         1728         2040         2604         3420           Runnels           Zip Code         0 Bedroom         1 Bedroom         2 Bedroom         3 Bedroom         4 Bedroom           76875         707         726         955         1181         1295           79861         780         816         1056	77867	792	888	1032	1452	1704
Zip Code         0 Bedroom         1 Bedroom         2 Bedroom         3 Bedroom         4 Bedroom           75088         1776         1896         2244         2856         3756           75032         1548         1656         1956         2496         3276           75126         1680         1788         2124         2712         3552           75087         1560         1668         1980         2520         3312           75098         1656         1776         2100         2676         3516           75160         1104         1176         1392         1776         2328           75089         1896         2028         2400         3060         4020           75132         1596         1716         2028         2580         3384           75189         1608         1728         2040         2604         3420           Runnels           Zip Code         0 Bedroom         1 Bedroom         2 Bedroom         3 Bedroom         4 Bedroom           76875         707         726         955         1181         1295           79861         780         816         1056			•	Rockwall	•	1
75088         1776         1896         2244         2856         3756           75032         1548         1656         1956         2496         3276           75126         1680         1788         2124         2712         3552           75087         1560         1668         1980         2520         3312           75098         1656         1776         2100         2676         3516           75160         1104         1176         1392         1776         2328           75089         1896         2028         2400         3060         4020           75132         1596         1716         2028         2580         3384           75189         1608         1728         2040         2604         3420           Runnels           Zip Code         0 Bedroom         1 Bedroom         2 Bedroom         3 Bedroom         4 Bedroom           76875         707         726         955         1181         1295           76861         708         828         1068         1404         1704           76882         707         726         955         1181	Zip Code	0 Bedroom	1 Bedroom		3 Bedroom	4 Bedroom
75032         1548         1656         1956         2496         3276           75126         1680         1788         2124         2712         3552           75087         1560         1668         1980         2520         3312           75098         1656         1776         2100         2676         3516           75160         1104         1176         1392         1776         2328           75089         1896         2028         2400         3060         4020           75132         1596         1716         2028         2580         3384           75189         1608         1728         2040         2604         3420           Runnels           Zip Code         0 Bedroom         1 Bedroom         2 Bedroom         3 Bedroom         4 Bedroom           76875         707         726         955         1181         1295           76861         708         828         1068         1404         1704           76882         707         726         955         1181         1295           79566         780         816         1056         1440         18		1			1	3756
75126         1680         1788         2124         2712         3552           75087         1560         1668         1980         2520         3312           75098         1656         1776         2100         2676         3516           75160         1104         1176         1392         1776         2328           75089         1896         2028         2400         3060         4020           75132         1596         1716         2028         2580         3384           75189         1608         1728         2040         2604         3420           Runnels           Zip Code         0 Bedroom         1 Bedroom         2 Bedroom         3 Bedroom         4 Bedroom           76875         707         726         955         1181         1295           76861         708         828         1068         1404         1704           76882         707         726         955         1181         1295           79566         780         816         1056         1440         1800           76821         707         726         955         1181         1295<						
75087         1560         1668         1980         2520         3312           75098         1656         1776         2100         2676         3516           75160         1104         1176         1392         1776         2328           75089         1896         2028         2400         3060         4020           75132         1596         1716         2028         2580         3384           75189         1608         1728         2040         2604         3420           Runnels           Zip Code         0 Bedroom         1 Bedroom         2 Bedroom         3 Bedroom         4 Bedroom           76875         707         726         955         1181         1295           76861         708         828         1068         1404         1704           76882         707         726         955         1181         1295           79566         780         816         1056         1440         1800           76821         707         726         955         1181         1295           79519         780         816         1056         1440         1800 <td>75126</td> <td>1680</td> <td>1788</td> <td>2124</td> <td>2712</td> <td></td>	75126	1680	1788	2124	2712	
75160         1104         1176         1392         1776         2328           75089         1896         2028         2400         3060         4020           75132         1596         1716         2028         2580         3384           75189         1608         1728         2040         2604         3420           Runnels           Zip Code         0 Bedroom         1 Bedroom         2 Bedroom         3 Bedroom         4 Bedroom           76875         707         726         955         1181         1295           76861         708         828         1068         1404         1704           76882         707         726         955         1181         1295           79566         780         816         1056         1440         1800           76821         707         726         955         1181         1295           79533         707         726         955         1181         1295           79519         780         816         1056         1440         1800           76865         707         726         955         1181         1295	75087	1560	1668	1980	2520	3312
75089         1896         2028         2400         3060         4020           75132         1596         1716         2028         2580         3384           75189         1608         1728         2040         2604         3420           Runnels           Zip Code         0 Bedroom         1 Bedroom         2 Bedroom         3 Bedroom         4 Bedroom           76875         707         726         955         1181         1295           76861         708         828         1068         1404         1704           76882         707         726         955         1181         1295           79566         780         816         1056         1440         1800           76821         707         726         955         1181         1295           76933         707         726         955         1181         1295           79519         780         816         1056         1440         1800           76865         707         726         955         1181         1295           79530         780         816         1056         1440         1800     <	75098	1656	1776	2100	2676	3516
75132         1596         1716         2028         2580         3384           75189         1608         1728         2040         2604         3420           Runnels           Zip Code         0 Bedroom         1 Bedroom         2 Bedroom         3 Bedroom         4 Bedroom           76875         707         726         955         1181         1295           76861         708         828         1068         1404         1704           76882         707         726         955         1181         1295           79566         780         816         1056         1440         1800           76821         707         726         955         1181         1295           76933         707         726         955         1181         1295           79519         780         816         1056         1440         1800           76865         707         726         955         1181         1295           79530         780         816         1056         1440         1800           Rusk           Zip Code         0 Bedroom         1 Bedroom	75160	1104	1176	1392	1776	2328
75189         1608         1728         2040         2604         3420           Runnels           Zip Code         0 Bedroom         1 Bedroom         2 Bedroom         3 Bedroom         4 Bedroom           76875         707         726         955         1181         1295           76861         708         828         1068         1404         1704           76882         707         726         955         1181         1295           79566         780         816         1056         1440         1800           76821         707         726         955         1181         1295           76933         707         726         955         1181         1295           79519         780         816         1056         1440         1800           76865         707         726         955         1181         1295           79530         780         816         1056         1440         1800           Rusk           Zip Code         0 Bedroom         1 Bedroom         2 Bedroom         3 Bedroom         4 Bedroom           75975         684         696         912<	75089	1896	2028	2400	3060	4020
Zip Code         0 Bedroom         1 Bedroom         2 Bedroom         3 Bedroom         4 Bedroom           76875         707         726         955         1181         1295           76861         708         828         1068         1404         1704           76882         707         726         955         1181         1295           79566         780         816         1056         1440         1800           76821         707         726         955         1181         1295           76933         707         726         955         1181         1295           79519         780         816         1056         1440         1800           76865         707         726         955         1181         1295           79530         780         816         1056         1440         1800           Rusk           Zip Code         0 Bedroom         1 Bedroom         2 Bedroom         3 Bedroom         4 Bedroom           75975         684         696         912         1152         1392           75669         696         708         936         1176         1416 <td>75132</td> <td>1596</td> <td>1716</td> <td>2028</td> <td>2580</td> <td>3384</td>	75132	1596	1716	2028	2580	3384
Zip Code         0 Bedroom         1 Bedroom         2 Bedroom         3 Bedroom         4 Bedroom           76875         707         726         955         1181         1295           76861         708         828         1068         1404         1704           76882         707         726         955         1181         1295           79566         780         816         1056         1440         1800           76821         707         726         955         1181         1295           76933         707         726         955         1181         1295           79519         780         816         1056         1440         1800           76865         707         726         955         1181         1295           79530         780         816         1056         1440         1800           Rusk           Zip Code         0 Bedroom         1 Bedroom         2 Bedroom         3 Bedroom         4 Bedroom           75975         684         696         912         1152         1392           75669         696         708         936         1176         1416	75189	1608	1728	2040	2604	3420
Zip Code         0 Bedroom         1 Bedroom         2 Bedroom         3 Bedroom         4 Bedroom           76875         707         726         955         1181         1295           76861         708         828         1068         1404         1704           76882         707         726         955         1181         1295           79566         780         816         1056         1440         1800           76821         707         726         955         1181         1295           76933         707         726         955         1181         1295           79519         780         816         1056         1440         1800           76865         707         726         955         1181         1295           79530         780         816         1056         1440         1800           Rusk           Zip Code         0 Bedroom         1 Bedroom         2 Bedroom         3 Bedroom         4 Bedroom           75975         684         696         912         1152         1392           75669         696         708         936         1176         1416				Runnels		
76875         707         726         955         1181         1295           76861         708         828         1068         1404         1704           76882         707         726         955         1181         1295           79566         780         816         1056         1440         1800           76821         707         726         955         1181         1295           76933         707         726         955         1181         1295           79519         780         816         1056         1440         1800           76865         707         726         955         1181         1295           79530         780         816         1056         1440         1800           Rusk           Zip Code         0 Bedroom         1 Bedroom         2 Bedroom         3 Bedroom         4 Bedroom           75975         684         696         912         1152         1392           75669         696         708         936         1176         1416           75654         696         708         924         1176         1404 <t< td=""><td>Zip Code</td><td>0 Bedroom</td><td>1 Bedroom</td><td></td><td>3 Bedroom</td><td>4 Bedroom</td></t<>	Zip Code	0 Bedroom	1 Bedroom		3 Bedroom	4 Bedroom
76882         707         726         955         1181         1295           79566         780         816         1056         1440         1800           76821         707         726         955         1181         1295           76933         707         726         955         1181         1295           79519         780         816         1056         1440         1800           76865         707         726         955         1181         1295           79530         780         816         1056         1440         1800           Rusk           Zip Code         0 Bedroom         1 Bedroom         2 Bedroom         3 Bedroom         4 Bedroom           75975         684         696         912         1152         1392           75669         696         708         936         1176         1416           75654         696         708         924         1176         1404           75603         780         864         1056         1404         1632	•	707	726	955	1181	1295
79566         780         816         1056         1440         1800           76821         707         726         955         1181         1295           76933         707         726         955         1181         1295           79519         780         816         1056         1440         1800           76865         707         726         955         1181         1295           79530         780         816         1056         1440         1800           Rusk           Zip Code         0 Bedroom         1 Bedroom         2 Bedroom         3 Bedroom         4 Bedroom           75975         684         696         912         1152         1392           75669         696         708         936         1176         1416           75654         696         708         924         1176         1404           75603         780         864         1056         1404         1632	76861	708	828	1068	1404	1704
76821         707         726         955         1181         1295           76933         707         726         955         1181         1295           79519         780         816         1056         1440         1800           76865         707         726         955         1181         1295           79530         780         816         1056         1440         1800           Rusk           Zip Code         0 Bedroom         1 Bedroom         2 Bedroom         3 Bedroom         4 Bedroom           75975         684         696         912         1152         1392           75669         696         708         936         1176         1416           75654         696         708         924         1176         1404           75603         780         864         1056         1404         1632	76882	707	726	955	1181	1295
76933         707         726         955         1181         1295           79519         780         816         1056         1440         1800           76865         707         726         955         1181         1295           79530         780         816         1056         1440         1800           Rusk           Zip Code         0 Bedroom         1 Bedroom         2 Bedroom         3 Bedroom         4 Bedroom           75975         684         696         912         1152         1392           75669         696         708         936         1176         1416           75654         696         708         924         1176         1404           75603         780         864         1056         1404         1632	79566	780	816	1056	1440	1800
79519         780         816         1056         1440         1800           76865         707         726         955         1181         1295           79530         780         816         1056         1440         1800           Rusk           Zip Code         0 Bedroom         1 Bedroom         2 Bedroom         3 Bedroom         4 Bedroom           75975         684         696         912         1152         1392           75669         696         708         936         1176         1416           75654         696         708         924         1176         1404           75603         780         864         1056         1404         1632	76821	707	726	955	1181	1295
76865         707         726         955         1181         1295           79530         780         816         1056         1440         1800           Rusk           Zip Code         0 Bedroom         1 Bedroom         2 Bedroom         3 Bedroom         4 Bedroom           75975         684         696         912         1152         1392           75669         696         708         936         1176         1416           75654         696         708         924         1176         1404           75603         780         864         1056         1404         1632	76933	707	726	955	1181	1295
79530         780         816         1056         1440         1800           Rusk           Zip Code         0 Bedroom         1 Bedroom         2 Bedroom         3 Bedroom         4 Bedroom           75975         684         696         912         1152         1392           75669         696         708         936         1176         1416           75654         696         708         924         1176         1404           75603         780         864         1056         1404         1632	79519	780	816	1056	1440	1800
Zip Code         0 Bedroom         1 Bedroom         2 Bedroom         3 Bedroom         4 Bedroom           75975         684         696         912         1152         1392           75669         696         708         936         1176         1416           75654         696         708         924         1176         1404           75603         780         864         1056         1404         1632	76865	707	726	955	1181	1295
Zip Code         0 Bedroom         1 Bedroom         2 Bedroom         3 Bedroom         4 Bedroom           75975         684         696         912         1152         1392           75669         696         708         936         1176         1416           75654         696         708         924         1176         1404           75603         780         864         1056         1404         1632	79530	780	816	1056	1440	1800
Zip Code         0 Bedroom         1 Bedroom         2 Bedroom         3 Bedroom         4 Bedroom           75975         684         696         912         1152         1392           75669         696         708         936         1176         1416           75654         696         708         924         1176         1404           75603         780         864         1056         1404         1632				Rusk	•	
75975         684         696         912         1152         1392           75669         696         708         936         1176         1416           75654         696         708         924         1176         1404           75603         780         864         1056         1404         1632	Zip Code	0 Bedroom	1 Bedroom		3 Bedroom	4 Bedroom
75654         696         708         924         1176         1404           75603         780         864         1056         1404         1632	· ·	684	696	912	1152	1392
75654         696         708         924         1176         1404           75603         780         864         1056         1404         1632				936	+	1416
	75654	696	708	924	1176	1404
75667         708         708         936         1188         1428	75603	780	864	1056	1404	1632
	75667	708	708	936	1188	1428

75633	768	780	1020	1296	1560
75680	766	770	1014	1284	1547
75689	766	770	1014	1284	1547
75684	972	972	1176	1476	1920
75681	708	708	936	1188	1428
75666	768	780	1020	1296	1560
75658	766	770	1014	1284	1547
75946	840	852	1116	1416	1704
75652	756	756	996	1260	1524
75691	816	816	1080	1368	1644
75687	768	780	1020	1296	1560
75760	684	696	912	1152	1392
75682	828	840	1080	1368	1668
75662	972	972	1176	1476	1920
75784	792	792	1044	1320	1596

### Sabine

Zip Code	0 Bedroom	1 Bedroom	2 Bedroom	3 Bedroom	4 Bedroom
75948	672	797	908	1290	1326
75972	672	797	908	1290	1326
75930	672	797	908	1290	1326
75931	672	797	908	1290	1326
75968	672	797	908	1290	1326
75959	672	797	908	1290	1326

# San Augustine

Zip Code	0 Bedroom	1 Bedroom	2 Bedroom	3 Bedroom	4 Bedroom
75972	737	757	996	1231	1454
75929	737	757	996	1231	1454
75961	737	757	996	1231	1454
75935	737	757	996	1231	1454
75930	737	757	996	1231	1454

### San Jacinto

Zip Code	0 Bedroom	1 Bedroom	2 Bedroom	3 Bedroom	4 Bedroom
77320	672	797	908	1228	1232
77327	984	1068	1272	1704	2172
77364	672	797	908	1228	1232
77358	1008	1080	1284	1704	2184
77331	672	797	908	1228	1232
77328	984	1068	1272	1704	2172
77371	984	1068	1272	1704	2172
77359	672	797	908	1228	1232
77378	1008	1092	1296	1716	2208
78370	852	936	1176	1548	1848
78389	960	1068	1308	1728	2016
78352	852	936	1176	1548	1848

78387	852	936	1176	1548	1848
78390	852	936	1176	1548	1848
78368	852	936	1176	1548	1848
78362	1080	1200	1476	1944	2268
78374	1176	1308	1608	2124	2472
78335	984	1092	1344	1776	2064
78336	924	1020	1260	1656	1944
78359	876	972	1200	1584	1848

# San Saba

Zip Code	0 Bedroom	1 Bedroom	2 Bedroom	3 Bedroom	4 Bedroom
76869	731	750	988	1220	1442
76832	731	750	988	1220	1442
76872	731	750	988	1220	1442
76877	731	750	988	1220	1442
76871	731	750	988	1220	1442

### Schleicher

Zip Code	0 Bedroom	1 Bedroom	2 Bedroom	3 Bedroom	4 Bedroom
76935	792	948	1188	1572	1956
76936	730	782	986	1301	1440

# Scurry

Zip Code	0 Bedroom	1 Bedroom	2 Bedroom	3 Bedroom	4 Bedroom
79549	776	913	1049	1296	1732
79545	776	913	1049	1296	1732
79512	776	913	1049	1296	1732
79532	776	913	1049	1296	1732
79517	776	913	1049	1296	1732
79526	776	913	1049	1296	1732
79527	776	913	1049	1296	1732
79546	776	913	1049	1296	1732
79516	776	913	1049	1296	1732

# Shackelford

Zip Code	0 Bedroom	1 Bedroom	2 Bedroom	3 Bedroom	4 Bedroom
79533	768	792	1032	1392	1776
76430	730	782	986	1301	1440
79504	768	792	1032	1392	1776
76464	768	792	1032	1392	1776
79601	768	792	1032	1392	1776

### Shelby

Zip Code	0 Bedroom	1 Bedroom	2 Bedroom	3 Bedroom	4 Bedroom
75935	672	716	908	1282	1465
75974	672	716	908	1282	1465
75975	684	696	912	1152	1392
75954	672	716	908	1282	1465
75973	672	716	908	1282	1465

75643	672	716	908	1282	1465
		•	Sherman		
Zip Code	0 Bedroom	1 Bedroom	2 Bedroom	3 Bedroom	4 Bedroom
79084	672	797	908	1290	1380
79040	672	797	908	1290	1380
73960	672	797	908	1290	1380
79022	672	797	908	1290	1380
79086	672	797	908	1290	1380
		1	Smith		
Zip Code	0 Bedroom	1 Bedroom	2 Bedroom	3 Bedroom	4 Bedroom
75790	1020	1032	1248	1572	2004
75750	972	972	1176	1476	1920
75792	1056	1056	1284	1620	2064
75706	972	972	1176	1476	1920
75762	1272	1272	1536	1932	2496
75709	1140	1152	1392	1752	2256
75684	972	972	1176	1476	1920
75662	972	972	1176	1476	1920
75710	1020	1032	1248	1572	2004
75705	1080	1080	1308	1644	2100
75704	972	972	1176	1476	1920
75771	1092	1104	1332	1680	2148
75701	1104	1116	1344	1692	2160
75789	984	996	1200	1512	1932
75703	1104	1116	1344	1692	2160
75707	1224	1224	1488	1872	2400
75713	1020	1032	1248	1572	2004
75647	972	1068	1248	1716	1992
75702	972	972	1176	1476	1920
75773	972	972	1176	1476	1920
75140	1020	1032	1248	1572	2004
75799	1022	1028	1244	1570	2003
75711	1020	1032	1248	1572	2004
75757	972	972	1176	1476	1920
75712	1020	1032	1248	1572	2004
75791	1128	1140	1380	1740	2220
75708	972	972	1176	1476	1920
75798	1022	1028	1244	1570	2003
			Somervell		
Zip Code	0 Bedroom	1 Bedroom	2 Bedroom	3 Bedroom	4 Bedroom
76077	739	833	1000	1420	1630
76048	739	833	1000	1420	1630
76043	739	833	1000	1420	1630
76033	996	1128	1344	1788	2220

76070	1068	1212	1440	1908	2376
76433	739	833	1000	1420	1630
76690	739	833	1000	1420	1630
			Starr		
Zip Code	0 Bedroom	1 Bedroom	2 Bedroom	3 Bedroom	4 Bedroom
78584	672	698	908	1176	1326
78588	672	698	908	1176	1326
78582	768	768	984	1284	1416
78585	672	698	908	1176	1326
78563	768	768	984	1284	1416
78591	672	698	908	1176	1326
78536	672	698	908	1176	1326
78545	672	698	908	1176	1326
78547	672	698	908	1176	1326
78361	672	698	908	1176	1326
78548	672	698	908	1176	1326
78595	708	708	912	1176	1308
			Stephens		
Zip Code	0 Bedroom	1 Bedroom	2 Bedroom	3 Bedroom	4 Bedroom
76424	672	714	908	1290	1326
76450	672	714	908	1290	1326
76491	672	714	908	1290	1326
76430	672	714	908	1290	1326
76429	672	714	908	1290	1326
76437	768	792	1032	1392	1776
76470	672	714	908	1290	1326
76464	768	792	1032	1392	1776
76481	672	714	908	1290	1326
			Sterling		
Zip Code	0 Bedroom	1 Bedroom	2 Bedroom	3 Bedroom	4 Bedroom
76951	792	948	1188	1572	1956
		•	Stonewall		
Zip Code	0 Bedroom	1 Bedroom	2 Bedroom	3 Bedroom	4 Bedroom
79546	730	782	986	1301	1440
79502	730	782	986	1301	1440
79540	730	782	986	1301	1440
		1	Sutton		
Zip Code	0 Bedroom	1 Bedroom	2 Bedroom	3 Bedroom	4 Bedroom
76950	672	768	908	1198	1326
76874	672	768	908	1198	1326
	<u> </u>	1	Swisher		
Zip Code	0 Bedroom	1 Bedroom	2 Bedroom	3 Bedroom	4 Bedroom
79052	672	698	908	1228	1232
1 7002	072	1 070	,00	1220	1202

79088	672	698	908	1228	1232
79042	684	768	984	1344	1524
79094	708	816	1032	1404	1620

Tarrant

			Tarrant		
Zip Code	0 Bedroom	1 Bedroom	2 Bedroom	3 Bedroom	4 Bedroom
76052	1620	1812	2160	2856	3564
76108	1104	1248	1488	1980	2460
76015	1224	1392	1656	2196	2736
76002	1692	1908	2280	3024	3768
76118	1008	1152	1368	1812	2256
76096	1128	1272	1524	2028	2520
76185	1128	1272	1524	2028	2520
76190	1127	1277	1523	2022	2518
76192	1127	1277	1523	2022	2518
76102	1500	1704	2028	2688	3348
76094	1128	1272	1524	2028	2520
76039	1416	1608	1920	2544	3168
76040	1092	1236	1476	1956	2436
76177	1464	1644	1956	2580	3240
76117	960	1092	1296	1716	2148
76180	1248	1416	1692	2244	2796
76244	1692	1908	2280	3024	3768
76262	1380	1512	1788	2316	2988
76101	1128	1272	1524	2028	2520
76007	1128	1272	1524	2028	2520
76162	1128	1272	1524	2028	2520
76113	1128	1272	1524	2028	2520
76147	1128	1272	1524	2028	2520
76191	1127	1277	1523	2022	2518
76199	1127	1277	1523	2022	2518
75051	1044	1128	1332	1704	2232
76092	1572	1776	2112	2796	3492
76104	972	1104	1320	1752	2184
76132	1212	1380	1644	2184	2712
76133	1176	1344	1596	2124	2640
76140	1248	1404	1680	2232	2772
76115	924	1044	1248	1656	2064
76119	912	1032	1236	1644	2040
76179	1584	1788	2136	2832	3528
76131	1560	1776	2112	2808	3492
76163	1128	1272	1524	2028	2520
76130	1128	1272	1524	2028	2520
76008	1668	1896	2256	3000	3732
76122	1127	1277	1523	2022	2518

75050	105/	1400	17/4	1 2200 1	20.40
75052	1356	1488	1764	2280	2940
75028	1932	2064	2448	3120	4104
76063	1428	1620	1932	2568	3192
76054	1464	1656	1980	2628	3276
76106	972	1104	1320	1752	2184
76103	876	984	1176	1560	1944
75261	1128	1284	1524	2028	2520
76011	1080	1224	1464	1944	2424
76012	1056	1200	1428	1896	2364
76013	1044	1188	1416	1884	2340
76021	1272	1440	1716	2280	2832
76020	948	1068	1284	1704	2112
76126	1224	1392	1656	2196	2736
76135	1008	1152	1368	1812	2256
76136	1128	1272	1524	2028	2520
76019	1128	1272	1524	2028	2520
76197	1127	1277	1523	2022	2518
76195	1127	1277	1523	2022	2518
75050	1224	1320	1572	2016	2616
76053	1116	1272	1512	2004	2496
76105	912	1032	1236	1644	2040
76111	1008	1152	1368	1812	2256
76016	1512	1716	2040	2712	3372
76017	1188	1344	1608	2136	2652
76006	1212	1380	1644	2184	2712
76018	1560	1764	2100	2784	3468
76123	1692	1908	2280	3024	3768
76124	1128	1272	1524	2028	2520
76120	1032	1164	1392	1848	2304
76161	1128	1272	1524	2028	2520
76196	1127	1277	1523	2022	2518
76051	1488	1692	2016	2676	3336
76095	1128	1272	1524	2028	2520
76071	996	1032	1188	1524	1656
76010	1032	1164	1392	1848	2304
76022	1176	1344	1596	2124	2640
76036	1284	1452	1728	2292	2856
76137	1428	1620	1932	2568	3192
76137	1128	1272	1524	2028	2520
76134	1488	1680	2004	2664	3312
76146	936	1056	1260	1668	2088
76182	1284	1452	1728	2292	2856
76182	1440		1728	2580	3216
		1632		1	
76003	1128	1272	1524	2028	2520

75053	1188	1296	1536	1992	2568
76121	1128	1272	1524	2028	2520
75054	1692	1908	2280	3024	3768
76060	1032	1164	1392	1848	2304
76109	1260	1428	1704	2268	2820
76110	972	1092	1308	1740	2160
76014	1212	1380	1644	2184	2712
76028	1188	1344	1608	2136	2652
76005	1128	1272	1524	2028	2520
76116	1056	1200	1428	1896	2364
76112	1008	1152	1368	1812	2256
76155	1236	1404	1668	2220	2760
75022	1932	2064	2448	3120	4092
76193	1127	1277	1523	2022	2518
76034	1692	1908	2280	3024	3768
76004	1128	1272	1524	2028	2520
76127	1692	1908	2280	3024	3768
76114	1008	1140	1356	1800	2244
76099	1128	1272	1524	2028	2520
76129	1260	1428	1704	2268	2820

Taylor

Zip Code	0 Bedroom	1 Bedroom	2 Bedroom	3 Bedroom	4 Bedroom
79699	768	792	1032	1392	1776
79508	768	792	1032	1392	1776
79566	780	816	1056	1440	1800
79605	804	852	1104	1500	1872
79606	840	876	1128	1536	1932
79530	780	816	1056	1440	1800
79603	768	792	1032	1392	1776
79562	780	828	1068	1452	1800
79519	780	816	1056	1440	1800
79607	1092	1140	1488	1992	2544
79608	780	816	1056	1440	1800
79602	768	792	1032	1392	1776
79541	780	816	1056	1440	1800
79561	768	792	1032	1392	1776
79697	764	809	1044	1423	1771
79604	780	816	1056	1440	1800
79536	768	804	1044	1404	1788
79567	780	816	1056	1440	1800
79601	768	792	1032	1392	1776
79563	768	792	1032	1392	1776
79698	764	809	1044	1423	1771

Terrell

Zip Code	0 Bedroom	1 Bedroom	2 Bedroom	3 Bedroom	4 Bedroom		
79735	730	782	986	1301	1440		
		Terry					
Zip Code	0 Bedroom	1 Bedroom	2 Bedroom	3 Bedroom	4 Bedroom		
79376	688	706	929	1255	1260		
79373	636	744	912	1296	1536		
79378	688	706	929	1255	1260		
79355	688	706	929	1255	1260		
79359	688	706	929	1255	1260		
79345	672	792	972	1380	1644		
79316	688	706	929	1255	1260		
		,	Throckmorton				
Zip Code	0 Bedroom	1 Bedroom	2 Bedroom	3 Bedroom	4 Bedroom		
76374	660	732	912	1236	1464		
76372	672	720	908	1284	1326		
76491	672	720	908	1284	1326		
76483	672	720	908	1284	1326		
76430	672	720	908	1284	1326		
		•	Titus				
Zip Code	0 Bedroom	1 Bedroom	2 Bedroom	3 Bedroom	4 Bedroon		
75686	780	888	1044	1440	1656		
75493	690	730	908	1210	1349		
75455	690	730	908	1210	1349		
75487	690	730	908	1210	1349		
75558	690	730	908	1210	1349		
		1	Tom Green				
Zip Code	0 Bedroom	1 Bedroom	2 Bedroom	3 Bedroom	4 Bedroon		
76955	864	1044	1308	1728	2136		
76908	816	984	1236	1644	2040		
76886	792	948	1188	1572	1956		
76905	912	1104	1380	1824	2268		
76934	732	864	1104	1464	1776		
76901	828	996	1248	1656	2052		
76904	864	1032	1296	1716	2124		
76902	792	948	1188	1572	1956		
76937	792	948	1188	1572	1956		
76939	864	1032	1296	1716	2124		
76906	792	948	1188	1572	1956		
76861	708	828	1068	1404	1704		
76903	708	840	1068	1404	1740		
76909	792	948	1188	1572	1956		
76945	792	948	1188	1572	1956		
76958	780	936	1176	1560	1932		
76940	792	948	1188	1572	1956		

Travis

Zip Code	0 Bedroom	1 Bedroom	2 Bedroom	3 Bedroom	4 Bedroom
78641	1560	1764	2076	2676	3144
78757	1272	1440	1692	2172	2556
78758	1284	1452	1704	2172	2580
78738	1632	1848	2172	2796	3288
78751	1620	1836	21/2	2784	3264
78741	1188	1344	1572	2028	2388
78750	1368	1548	1812	2328	2736
78742	1164	1320	1560	2004	2388
78669	1176	1332	1584	2004	2436
78729	1416	1608	1884	2424	2844
78766	1332	1500	1764	2268	2664
78716		1500			
	1332		1764	2268	2664
78713	1332	1500	1764	2268	2664
76574	1152	1320	1560	2004	2388
78640	1476	1680	1968	2532	2976
78616	1152	1320	1560	2004	2388
78774	1310	1483	1741	2240	2633
78617	1428	1620	1896	2436	2868
78613	1428	1620	1896	2436	2868
78752	1152	1320	1560	2004	2388
78753	1188	1344	1572	2028	2388
78756	1356	1536	1800	2316	2724
78737	1968	2232	2616	3360	3960
78704	1548	1752	2064	2652	3120
78715	1332	1500	1764	2268	2664
78728	1260	1416	1668	2148	2520
78664	1248	1416	1656	2136	2508
78612	1356	1536	1800	2316	2724
78620	1224	1392	1632	2100	2472
78768	1332	1500	1764	2268	2664
78645	1296	1464	1716	2208	2592
78621	1152	1320	1560	2004	2388
78615	1152	1320	1560	2004	2388
78755	1332	1500	1764	2268	2664
78739	1968	2232	2616	3360	3960
78725	1560	1764	2076	2676	3144
78711	1332	1500	1764	2268	2664
78767	1332	1500	1764	2268	2664
78634	1440	1632	1920	2472	2904
78778	1310	1483	1741	2240	2633
78749	1488	1692	1980	2544	3000
78745	1380	1560	1836	2364	2772

78747	1512	1716	2016	2592	3048
78701	1968	2232	2616	3360	3960
78723	1152	1320	1560	2004	2388
78732	1704	1932	2268	2916	3432
78733	1872	2112	2484	3192	3756
78724	1272	1440	1692	2172	2556
78691	1332	1500	1764	2268	2664
78654	1152	1320	1560	2004	2388
78718	1332	1500	1764	2268	2664
78772	1310	1483	1741	2240	2633
73301	1310	1483	1741	2240	2633
78652	1452	1644	1932	2484	2916
78610	1332	1512	1776	2280	2688
78763	1332	1500	1764	2268	2664
78731	1356	1536	1800	2316	2724
78735	1560	1764	2076	2676	3144
78719	1152	1320	1560	2004	2388
78760	1332	1500	1764	2268	2664
78720	1332	1500	1764	2268	2664
78642	1152	1320	1560	2004	2388
78754	1308	1476	1740	2244	2628
78765	1332	1500	1764	2268	2664
78702	1296	1464	1716	2208	2592
78714	1332	1500	1764	2268	2664
78708	1332	1500	1764	2268	2664
78761	1332	1500	1764	2268	2664
78762	1332	1500	1764	2268	2664
78710	1310	1483	1741	2240	2633
78799	1332	1500	1764	2268	2664
78748	1392	1572	1848	2376	2796
78705	1704	1932	2268	2916	3432
78726	1272	1440	1692	2172	2556
78727	1512	1704	2004	2580	3036
78712	1716	1944	2280	2940	3456
78734	1908	2160	2532	3252	3828
78736	1560	1764	2076	2676	3144
78663	1260	1428	1680	2148	2532
78779	1310	1483	1741	2240	2633
78660	1440	1632	1920	2472	2904
78653	1464	1656	1944	2496	2940
78746	1704	1932	2268	2916	3432
78759	1452	1644	1932	2484	2916
78744	1188	1344	1572	2028	2388
78764	1332	1500	1764	2268	2664

78703	1368	1548	1824	2352	2760
78721	1188	1344	1572	2028	2388
78709	1332	1500	1764	2268	2664
78730	1416	1608	1884	2424	2844
78722	1452	1644	1932	2484	2916
			Trinity		
Zip Code	0 Bedroom	1 Bedroom	2 Bedroom	3 Bedroom	4 Bedroom
75847	770	792	1042	1288	1595
75851	770	792	1042	1288	1595
75862	770	792	1042	1288	1595
75834	770	792	1042	1288	1595
75856	770	792	1042	1288	1595
75845	770	792	1042	1288	1595
75926	770	792	1042	1288	1595
75865	770	792	1042	1288	1595
75904	770	792	1042	1288	1595
	7.70	7,7=	Tyler		,
Zip Code	0 Bedroom	1 Bedroom	2 Bedroom	3 Bedroom	4 Bedroom
77664	852	912	1116	1452	1512
75942	672	797	908	1205	1312
75938	672	797	908	1205	1326
75936	672	797	908	1205	1326
77660	672	797	908	1205	1326
77616	672	797	908	1205	1326
75990	672	797	908	1205	1326
75979	672	797	908	1205	1326
77624	672	797	908	1205	1326
77024	072	171		1203	1320
Zip Code	0 Bedroom	1 Bedroom	Upshur 2 Bedroom	3 Bedroom	4 Bedroom
75683	708	804	948	1308	4 Bedi 00111 1500
75604	852	972	1140	1572	1812
75494	780	888	1044	1440	1656
75755	720	828	972	1344	1548
75765	816	936	1104	1524	1752
75640	1032	1176	1416	1896	2160
75645	936	1068	1260	1740	2004
75693	984	1128	1332	1836	2112
75686	780	888	1044	1440	1656
75451	816	936	11044	1524	1752
75644	744	852	1008	1392	1596
75647	972	1068	1248	1716	1992
75605	864	996	1176	1608	1836
75005	004	770	<u> </u>	1008	1030
71 0 :	0.5	4.5.	Upton	0.5.	4.5. '
Zip Code	0 Bedroom	1 Bedroom	2 Bedroom	3 Bedroom	4 Bedroom

79755	672	797	908	1198	1326
79752	672	797	908	1198	1326
79778	672	797	908	1198	1326

#### Uvalde

Zip Code	0 Bedroom	1 Bedroom	2 Bedroom	3 Bedroom	4 Bedroom
78870	680	797	908	1234	1555
78801	680	797	908	1234	1555
78802	680	797	908	1234	1555
78838	680	797	908	1234	1555
78881	680	797	908	1234	1555
78833	680	797	908	1234	1555
78884	864	1020	1236	1596	1956

#### Val Verde

Zip Code	0 Bedroom	1 Bedroom	2 Bedroom	3 Bedroom	4 Bedroom
78843	739	744	979	1361	1429
78871	739	744	979	1361	1429
76950	739	744	979	1361	1429
78840	739	744	979	1361	1429
78837	739	744	979	1361	1429
78841	739	744	979	1361	1429
78842	739	744	979	1361	1429
78847	739	744	979	1361	1429

#### Van Zandt

Zip Code	0 Bedroom	1 Bedroom	2 Bedroom	3 Bedroom	4 Bedroom
		1	1	1	ı
75778	745	768	1008	1432	1453
75756	745	768	1008	1432	1453
75147	924	996	1176	1500	1968
75103	745	768	1008	1432	1453
75790	1020	1032	1248	1572	2004
75758	745	768	1008	1432	1453
75474	1044	1116	1320	1680	2208
75169	912	972	1152	1464	1932
75752	745	768	1008	1432	1453
75140	1020	1032	1248	1572	2004
75124	745	768	1008	1432	1453
75127	745	768	1008	1432	1453
75117	745	768	1008	1432	1453
75754	745	768	1008	1432	1453

#### Victoria

Zip Code	0 Bedroom	1 Bedroom	2 Bedroom	3 Bedroom	4 Bedroom
77904	1044	1140	1416	1812	2076
77901	960	1044	1296	1656	1896
77902	948	1032	1284	1644	1884
77973	948	1032	1284	1644	1884

77905	864	948	1176	1500	1716
77979	792	912	1116	1440	1596
77977	792	912	1116	1440	1596
77903	948	1032	1284	1644	1884
77995	792	912	1116	1440	1596
77968	792	912	1116	1440	1596
77951	792	912	1116	1440	1596
77976	996	1080	1344	1716	1968
77988	816	912	1116	1440	1608
77974	948	1032	1284	1644	1884
·				•	

#### Walker

77320         822         1019         1237         1529         2118           77358         1008         1080         1284         1704         2184           77831         822         1019         1237         1529         2118           77342         822         1019         1237         1529         2118           77318         1236         1332         1584         2100         2700           77340         822         1019         1237         1529         2118           77341         822         1019         1237         1529         2118           75862         822         1019         1237         1529         2118           75852         822         1019         1237         1529         2118           77873         984         1068         1272         1704         2172           77367         822         1019         1237         1529         2118           77378         1008         1092         1296         1716         2208           77334         822         1019         1237         1529         2118           77375         1176         1260	Zip Code	0 Bedroom	1 Bedroom	2 Bedroom	3 Bedroom	4 Bedroom
77831         822         1019         1237         1529         2118           77342         822         1019         1237         1529         2118           77318         1236         1332         1584         2100         2700           77340         822         1019         1237         1529         2118           77341         822         1019         1237         1529         2118           75862         822         1019         1237         1529         2118           75852         822         1019         1237         1529         2118           77873         984         1068         1272         1704         2172           77367         822         1019         1237         1529         2118           77378         1008         1092         1296         1716         2208           77334         822         1019         1237         1529         2118           77355         1176         1260         1500         1992         2556           77494         1704         1824         2172         2880         3696           77446         1152         1236	77320	822	1019	1237	1529	2118
77342         822         1019         1237         1529         2118           77318         1236         1332         1584         2100         2700           77340         822         1019         1237         1529         2118           77341         822         1019         1237         1529         2118           75862         822         1019         1237         1529         2118           75852         822         1019         1237         1529         2118           77873         984         1068         1272         1704         2172           77367         822         1019         1237         1529         2118           77378         1008         1092         1296         1716         2208           77334         822         1019         1237         1529         2118           77355         1176         1260         1500         1992         2556           77494         1704         1824         2172         2880         3696           77446         1152         1236         1476         1956         2520           77484         984         1068	77358	1008	1080	1284	1704	2184
77318         1236         1332         1584         2100         2700           77340         822         1019         1237         1529         2118           77341         822         1019         1237         1529         2118           75862         822         1019         1237         1529         2118           75852         822         1019         1237         1529         2118           77873         984         1068         1272         1704         2172           77367         822         1019         1237         1529         2118           77378         1008         1092         1296         1716         2208           77334         822         1019         1237         1529         2118           77355         1176         1260         1500         1992         2556           77494         1704         1824         2172         2880         3696           77446         1152         1236         1476         1956         2520           77423         984         1068         1272         1704         2172           77868         984         1068	77831	822	1019	1237	1529	2118
77340         822         1019         1237         1529         2118           77341         822         1019         1237         1529         2118           75862         822         1019         1237         1529         2118           75852         822         1019         1237         1529         2118           77873         984         1068         1272         1704         2172           77367         822         1019         1237         1529         2118           77378         1008         1092         1296         1716         2208           77334         822         1019         1237         1529         2118           77378         1008         1092         1296         1716         2208           77334         822         1019         1237         1529         2118           77355         1176         1260         1500         1992         2556           77494         1704         1824         2172         2880         3696           77423         984         1068         1272         1704         2172           77868         984         1068	77342	822	1019	1237	1529	2118
77341         822         1019         1237         1529         2118           75862         822         1019         1237         1529         2118           75852         822         1019         1237         1529         2118           77873         984         1068         1272         1704         2172           77367         822         1019         1237         1529         2118           77378         1008         1092         1296         1716         2208           77334         822         1019         1237         1529         2118           77355         1176         1260         1500         1992         2556           77494         1704         1824         2172         2880         3696           77446         1152         1236         1476         1956         2520           77423         984         1068         1272         1704         2172           77868         984         1068         1272         1704         2172           77363         1128         1212         1440         1908         2448           77447         1296         1392	77318	1236	1332	1584	2100	2700
75862         822         1019         1237         1529         2118           75852         822         1019         1237         1529         2118           77873         984         1068         1272         1704         2172           77367         822         1019         1237         1529         2118           77378         1008         1092         1296         1716         2208           77334         822         1019         1237         1529         2118           77355         1176         1260         1500         1992         2556           77494         1704         1824         2172         2880         3696           77446         1152         1236         1476         1956         2520           77423         984         1068         1272         1704         2172           77868         984         1068         1272         1704         2172           77363         1128         1212         1440         1908         2448           77447         1296         1392         1656         2196         2820           77466         1020         1104	77340	822	1019	1237	1529	2118
75852         822         1019         1237         1529         2118           77873         984         1068         1272         1704         2172           77367         822         1019         1237         1529         2118           77378         1008         1092         1296         1716         2208           77334         822         1019         1237         1529         2118           77355         1176         1260         1500         1992         2556           77494         1704         1824         2172         2880         3696           77446         1152         1236         1476         1956         2520           77423         984         1068         1272         1704         2172           77484         984         1068         1272         1704         2172           77868         984         1068         1272         1704         2172           77363         1128         1212         1440         1908         2448           77447         1296         1392         1656         2196         2820           77466         1020         1104	77341	822	1019	1237	1529	2118
77873         984         1068         1272         1704         2172           77367         822         1019         1237         1529         2118           77378         1008         1092         1296         1716         2208           77334         822         1019         1237         1529         2118           77355         1176         1260         1500         1992         2556           77494         1704         1824         2172         2880         3696           77446         1152         1236         1476         1956         2520           77423         984         1068         1272         1704         2172           77484         984         1068         1272         1704         2172           77868         984         1068         1272         1704         2172           77363         1128         1212         1440         1908         2448           77447         1296         1392         1656         2196         2820           77466         1020         1104         1308         1740         2232	75862	822	1019	1237	1529	2118
77367         822         1019         1237         1529         2118           77378         1008         1092         1296         1716         2208           77334         822         1019         1237         1529         2118           77355         1176         1260         1500         1992         2556           77494         1704         1824         2172         2880         3696           77446         1152         1236         1476         1956         2520           77423         984         1068         1272         1704         2172           77484         984         1068         1272         1704         2172           77868         984         1068         1272         1704         2172           77363         1128         1212         1440         1908         2448           77447         1296         1392         1656         2196         2820           77466         1020         1104         1308         1740         2232	75852	822	1019	1237	1529	2118
77378         1008         1092         1296         1716         2208           77334         822         1019         1237         1529         2118           77355         1176         1260         1500         1992         2556           77494         1704         1824         2172         2880         3696           77446         1152         1236         1476         1956         2520           77423         984         1068         1272         1704         2172           77484         984         1068         1272         1704         2172           77868         984         1068         1272         1704         2172           77363         1128         1212         1440         1908         2448           77447         1296         1392         1656         2196         2820           77466         1020         1104         1308         1740         2232	77873	984	1068	1272	1704	2172
77334         822         1019         1237         1529         2118           77355         1176         1260         1500         1992         2556           77494         1704         1824         2172         2880         3696           77446         1152         1236         1476         1956         2520           77423         984         1068         1272         1704         2172           77484         984         1068         1272         1704         2172           77868         984         1068         1272         1704         2172           77363         1128         1212         1440         1908         2448           77447         1296         1392         1656         2196         2820           77466         1020         1104         1308         1740         2232	77367	822	1019	1237	1529	2118
77355         1176         1260         1500         1992         2556           77494         1704         1824         2172         2880         3696           77446         1152         1236         1476         1956         2520           77423         984         1068         1272         1704         2172           77484         984         1068         1272         1704         2172           77868         984         1068         1272         1704         2172           77363         1128         1212         1440         1908         2448           77447         1296         1392         1656         2196         2820           77466         1020         1104         1308         1740         2232	77378	1008	1092	1296	1716	2208
77494         1704         1824         2172         2880         3696           77446         1152         1236         1476         1956         2520           77423         984         1068         1272         1704         2172           77484         984         1068         1272         1704         2172           77868         984         1068         1272         1704         2172           77363         1128         1212         1440         1908         2448           77447         1296         1392         1656         2196         2820           77466         1020         1104         1308         1740         2232	77334	822	1019	1237	1529	2118
77446       1152       1236       1476       1956       2520         77423       984       1068       1272       1704       2172         77484       984       1068       1272       1704       2172         77868       984       1068       1272       1704       2172         77363       1128       1212       1440       1908       2448         77447       1296       1392       1656       2196       2820         77466       1020       1104       1308       1740       2232	77355	1176	1260	1500	1992	2556
77423     984     1068     1272     1704     2172       77484     984     1068     1272     1704     2172       77868     984     1068     1272     1704     2172       77363     1128     1212     1440     1908     2448       77447     1296     1392     1656     2196     2820       77466     1020     1104     1308     1740     2232	77494	1704	1824	2172	2880	3696
77484       984       1068       1272       1704       2172         77868       984       1068       1272       1704       2172         77363       1128       1212       1440       1908       2448         77447       1296       1392       1656       2196       2820         77466       1020       1104       1308       1740       2232	77446	1152	1236	1476	1956	2520
77868     984     1068     1272     1704     2172       77363     1128     1212     1440     1908     2448       77447     1296     1392     1656     2196     2820       77466     1020     1104     1308     1740     2232	77423	984	1068	1272	1704	2172
77363       1128       1212       1440       1908       2448         77447       1296       1392       1656       2196       2820         77466       1020       1104       1308       1740       2232	77484	984	1068	1272	1704	2172
77447     1296     1392     1656     2196     2820       77466     1020     1104     1308     1740     2232	77868	984	1068	1272	1704	2172
77466 1020 1104 1308 1740 2232	77363	1128	1212	1440	1908	2448
	77447	1296	1392	1656	2196	2820
77493 1488 1608 1908 2532 3252	77466	1020	1104	1308	1740	2232
	77493	1488	1608	1908	2532	3252

#### Waller

Zip Code	0 Bedroom	1 Bedroom	2 Bedroom	3 Bedroom	4 Bedroom
77445	984	1068	1272	1704	2172

#### Ward

Zip Code	0 Bedroom	1 Bedroom	2 Bedroom	3 Bedroom	4 Bedroom
79777	846	869	1144	1417	1669
79756	846	869	1144	1417	1669
79719	846	869	1144	1417	1669
79788	846	869	1144	1417	1669

79742	846	869	1144	1417	1669
			Washington		
Zip Code	0 Bedroom	1 Bedroom	2 Bedroom	3 Bedroom	4 Bedroom
77833	732	936	1104	1524	1884
78932	899	961	1096	1472	1772
77868	984	1068	1272	1704	2172
77835	732	912	1080	1500	1824
77834	899	961	1096	1472	1772
78946	899	961	1096	1472	1772
77880	899	961	1096	1472	1772
77426	780	936	1104	1512	1884
			Webb		
Zip Code	0 Bedroom	1 Bedroom	2 Bedroom	3 Bedroom	4 Bedroom
78046	864	876	1080	1404	1548
78045	1272	1284	1584	2052	2268
78042	900	912	1128	1464	1620
78040	804	804	996	1296	1464
78043	888	888	1104	1428	1584
78344	900	912	1128	1464	1620
78044	900	912	1128	1464	1620
78369	900	912	1128	1464	1620
78041	924	924	1152	1500	1656
78371	900	912	1128	1464	1620
			Wharton		
Zip Code	0 Bedroom	1 Bedroom	2 Bedroom	3 Bedroom	4 Bedroom
77453	718	811	970	1369	1660
77434	718	811	970	1369	1660
77454	718	811	970	1369	1660
77437	718	811	970	1369	1660
77467	718	811	970	1369	1660
77448	718	811	970	1369	1660
77488	718	811	970	1369	1660
77435	984	1068	1272	1704	2172
77455	718	811	970	1369	1660
77443	718	811	970	1369	1660
77420	1452	1560	1860	2472	3168
77432	718	811	970	1369	1660
77485	984	1068	1272	1704	2172
77436	718	811	970	1369	1660
	1	1	Wheeler	1	
Zip Code	0 Bedroom	1 Bedroom	2 Bedroom	3 Bedroom	4 Bedroom
79003	672	740	908	1151	1326
1 /000					
79057	672	740	908	1151	1326

79014	672	740	908	1151	1326
79011	672	740	908	1151	1326
79061	672	740	908	1151	1326
79079	672	740	908	1151	1326

#### Wichita

Zip Code	0 Bedroom	1 Bedroom	2 Bedroom	3 Bedroom	4 Bedroom
76305	660	732	912	1236	1464
76306	792	876	1092	1488	1692
76301	672	744	924	1260	1464
76302	792	864	1080	1476	1680
76310	780	864	1068	1452	1656
76311	1152	1272	1584	2160	2460
76369	768	852	1056	1440	1644
76309	720	792	984	1344	1524
76367	888	984	1224	1668	1896
76354	828	912	1128	1536	1752
76360	696	768	948	1296	1476
76307	768	852	1056	1440	1644
76308	780	864	1068	1452	1656

#### Wilbarger

Zip Code	0 Bedroom	1 Bedroom	2 Bedroom	3 Bedroom	4 Bedroom
76364	672	690	908	1123	1326
76360	696	768	948	1296	1476
79225	672	690	908	1123	1326
76373	672	690	908	1123	1326
76384	672	690	908	1123	1326
79247	672	690	908	1123	1326

#### Willacy

Zip Code	0 Bedroom	1 Bedroom	2 Bedroom	3 Bedroom	4 Bedroom
78569	744	768	972	1272	1428
78598	672	690	908	1228	1232
78561	672	690	908	1228	1232
78594	672	690	908	1228	1232
78590	672	690	908	1228	1232
78580	672	690	908	1228	1232

## Williamson

Zip Code	0 Bedroom	1 Bedroom	2 Bedroom	3 Bedroom	4 Bedroom
78628	1224	1380	1620	2088	2448
78613	1428	1620	1896	2436	2868
78665	1512	1704	2004	2580	3036
76511	1152	1320	1560	2004	2388
78615	1152	1320	1560	2004	2388
78627	1344	1524	1788	2304	2700
78651	1310	1483	1741	2240	2633

76571	1152	1320	1560	2004	2388
78633	1824	2064	2424	3120	3660
78750	1368	1548	1812	2328	2736
76577	1152	1320	1560	2004	2388
76578	1152	1320	1560	2004	2388
78626	1200	1356	1596	2052	2412
78630	1344	1524	1788	2304	2700
78642	1152	1320	1560	2004	2388
78681	1440	1632	1920	2472	2904
78664	1248	1416	1656	2136	2508
78729	1416	1608	1884	2424	2844
78728	1260	1416	1668	2148	2520
76573	1152	1320	1560	2004	2388
78605	1344	1524	1788	2304	2700
78674	1344	1524	1788	2304	2700
76574	1152	1320	1560	2004	2388
78680	1344	1524	1788	2304	2700
78727	1512	1704	2004	2580	3036
76537	1188	1344	1584	2040	2400
78717	1416	1608	1884	2424	2844
78683	1344	1524	1788	2304	2700
78646	1344	1524	1788	2304	2700
78682	1310	1483	1741	2240	2633
76527	1152	1320	1560	2004	2388
78634	1440	1632	1920	2472	2904
78621	1152	1320	1560	2004	2388
78759	1452	1644	1932	2484	2916
78660	1440	1632	1920	2472	2904
76530	1152	1320	1560	2004	2388
78641	1560	1764	2076	2676	3144
78673	1310	1483	1741	2240	2633

#### Wilson

Zip Code	0 Bedroom	1 Bedroom	2 Bedroom	3 Bedroom	4 Bedroom
78121	1032	1212	1476	1896	2340
78113	960	1140	1368	1752	2184
78064	864	1080	1236	1524	2040
78152	996	1176	1428	1836	2268
78112	876	1032	1248	1608	1980
78143	876	1032	1248	1608	1980
78161	960	1140	1380	1776	2196
78160	876	1044	1260	1620	2004
78147	768	900	1092	1404	1728
78114	876	1044	1260	1620	2004
78101	948	1128	1368	1752	2160

78223	852	996	1212	1560	1920
78140	852	996	1212	1560	1920
79745	679	727	918	1304	1340
79789	679	727	918	1304	1340

Wise

Zip Code	0 Bedroom	1 Bedroom	2 Bedroom	3 Bedroom	4 Bedroom
•	76020 948 1068			1704	2112
76052	1620	1812	1284 2160	2856	3564
76082	1056	1176	1404	1860	2280
76071	996	1032	1188	1524	1656
76023	1092	1104	1272	1704	1788
76487	1152	1272	1512	2004	2424
76458	1020	1044	1188	1596	1668
76073	1020	1044	1188	1596	1668
76246	1020	1044	1188	1596	1668
76247	1536	1644	1944	2472	3252
76078	1260	1284	1464	1956	2112
76426	1008	1032	1176	1524	1620
76234	1092	1104	1260	1692	1788
76259	1368	1464	1740	2220	2904
76267	1020	1044	1188	1596	1668
76431	1008	1032	1176	1560	1644
76225	1008	1032	1176	1524	1620
76270	1008	1032	1176	1524	1644
76249	1380	1476	1752	2232	2928
76020	948	1068	1284	1704	2112
76052	1620	1812	2160	2856	3564
76082	1056	1176	1404	1860	2280
76071	996	1032	1188	1524	1656
76023	1092	1104	1272	1704	1788
76487	1152	1272	1512	2004	2424
76458	1020	1044	1188	1596	1668
76073	1020	1044	1188	1596	1668
76246	1020	1044	1188	1596	1668
76247	1536	1644	1944	2472	3252
76078	1260	1284	1464	1956	2112
76426	1008	1032	1176	1524	1620
76234	1092	1104	1260	1692	1788
76259	1368	1464	1740	2220	2904
76267	1020	1044	1188	1596	1668
76431	1008	1032	1176	1560	1644
76225	1008	1032	1176	1524	1620
76270	1008	1032	1176	1524	1644
76249	1380	1476	1752	2232	2928

Wood

71.0.1							
Zip Code	0 Bedroom	1 Bedroom	2 Bedroom	3 Bedroom	4 Bedroom		
75494	780	888	1044	1440	1656		
75431	782	788 1037 128		1282	1514		
75773	972	972	1176	1476	1920		
75471	782	788	1037	1282	1514		
75497	782	788	1037	1282	1514		
75451	816	936	1104	1524	1752		
75755	720	828	972	1344	1548		
75440	782	788 1037		1282	1514		
75444	782	788	1037	1282	1514		
75410	782	788	1037	1282	1514		
75765	816	936	1104	1524	1752		
75783	782	788	1037	1282	1514		
75480	782	788	1037	1282	1514		
			Yoakum				
7in Code	0 Redroom	1 Redroom	2 Redroom	3 Redroom	4 Redroom		

Zip Code	0 Bedroom	1 Bedroom	2 Bedroom	3 Bedroom	4 Bedroom
79355	756	896	1021	1262	1492
79323	756	896	1021	1262	1492
79376	756	896	1021	1262	1492

#### Young

Zip Code	0 Bedroom	1 Bedroom	2 Bedroom	3 Bedroom	4 Bedroom
76389	660	732	912	1260	1512
76424	676	761	913	1204	1333
76372	676	761	913	1204	1333
76481	676	761	913	1204	1333
76450	676	761	913	1204	1333
76427	676	761	913	1204	1333
76374	660	732	912	1236	1464
76460	676	761	913	1204	1333
76491	676	761	913	1204	1333

#### Zapata

Zip Code	0 Bedroom	1 Bedroom	2 Bedroom	3 Bedroom	4 Bedroom
78067	672	755	908	1202	1326
78076	672	755	908	1202	1326
78360	672	755	908	1202	1326
78361	672	755	908	1202	1326
78584	672	755	908	1202	1326
78564	672	755	908	1202	1326

#### Zavala

Zip Code	0 Bedroom	1 Bedroom	2 Bedroom	3 Bedroom	4 Bedroom
78872	672	797	908	1146	1326
78829	672	797	908	1146	1326
78061	672	797	908	1146	1326

		78839	672	797	908	1146	1326
--	--	-------	-----	-----	-----	------	------

<sup>\*</sup>The FMRs for unit sizes larger than four bedrooms are calculated by adding 15% of for each extra bedro om to the four-bedroom FMR.

## **c**

#### **BOARD ACTION REQUEST**

#### ASSET MANAGEMENT DIVISION

#### **NOVEMBER 10, 2022**

Presentation, discussion, and possible action regarding a Material Amendment to the Housing Tax Credit Application for Avanti Legacy at Emerald Point (HTC #19330)

#### **RECOMMENDED ACTION**

WHEREAS, Avanti Legacy at Emerald Point (the Development) received an award of 9% Housing Tax Credits (HTCs) in 2019 and a supplemental award of additional 9% Housing HTCs in 2022 for the new construction of 90 units for the elderly population in McAllen, Hidalgo County;

**WHEREAS,** Avanti Legacy at Jackson, LP (the Development Owner or Owner) requests approval for an increase to the site acreage from 4.40 acres to 5.05 acres, which results in a 12.87% decrease in residential density, from 20.45 units per acre to 17.82 units per acre, from the density represented at Application;

WHEREAS, Board approval is required for a modification of five percent or more in the residential density of the Development, as directed in Tex. Gov't Code §2306.6712(d)(6) and 10 TAC §10.405(a)(4)(F), and the Owner has complied with the amendment requirements therein;

WHEREAS, additional changes to the Development include a reconfiguration of the entry driveway, addition of gated access, reconfiguration of the building floor plans and elevations, and a slight change in the unit square footages, which taken together increase the Net Rentable Area 0.73%, and these changes are considered Notification Items under 10 TAC §10.405(a)(2)(B), (C), and (D); and

**WHEREAS**, the requested changes do not negatively affect the Development, impact the viability of the transaction, impact the scoring of the Application, or affect the amount of the tax credits awarded;

#### NOW, therefore, it is hereby

**RESOLVED**, that the requested amendment for Avanti Legacy at Emerald Point is approved as presented at this meeting, and the Executive Director and his designees are each hereby authorized, directed, and empowered to take all necessary action to effectuate the foregoing.

#### **BACKGROUND**

Avanti Legacy at Emerald Point (the Development) received an award of 9% Housing Tax Credits (HTCs) in 2019 for the new construction of 90 units for the elderly population in McAllen, Hidalgo County, and the Development also received a supplemental award of additional 9% HTCs in 2022. Construction of the Development is reported by the Owner to be underway. In a letter dated October 6, 2022, Enrique Flores, representative for the Owner, requested approval to amend the site plan, materially amend the residential density, amend the clubhouse floorplan, building floor plans, unit floor plans and building elevations.

The site area represented at Application was 4.40 acres, which made for a Development density of 20.45 units per acre. However, the City of Brownsville and Brownsville Public Utility Board would not permit the underground detention system with pump station the development program originally proposed. Because the construction of the underground detention system was cost prohibitive, the Owner purchased an additional 0.737 acres of land from the neighboring property owner to the north to serve as an aboveground detention pond. Also, a 10-foot right-of-way dedication was required along the public roadway along the west boundary. Adding the purchased 0.737-acre parcel and deducting the right-of-way dedication has resulted in a final reported site area of 5.05 acres. The increased site area results in a decrease in residential density, from 20.45 units per acre to 17.82 units per acre, a 12.87% decrease in density from what was represented at Application. This change represents a material amendment item under Tex. Gov't Code §2306.6712(d)(6) and 10 TAC §10.405(a)(4)(F), and requires Board approval.

According to the Owner, the city's and utility board's determination regarding the detention system increased the estimated cost of the detention system to approximately \$500,000. The Owner paid \$154,418.89 for the additional land and was able to realize an approximate savings of \$345,000.

In addition to the above material Application amendment item, the following Notification Items are reported: a reconfiguration of the entry driveway, addition of gated access, reconfiguration of the building floor plans and elevations, and introduction of a new 734 square foot unit plan and slight increases to the sizes of the previously proposed units plans, which taken together increase the Net Rentable Area 0.73%, from 78,802 square feet at the time of original Application to 79,374 square feet, each of which is considered a Notification Item under 10 TAC §10.405(a)(2)(B), (C), and (D). The information submitted with the request for 2022 supplemental credits had reported 80,271 square feet of Net Rentable Area, but that figure has been revised.

Cost increases since the original 2019 Application have already been reviewed and approved by the Department as part of the 2022 supplemental credits award. The Owner represents that there are no additional material changes to the Development.

The following table shows a comparison between the original and revised density. It is followed by graphical depictions of the site at Application and as amended.

# Material Alterations as defined in Tex. Gov't Code §2306.6712(d)(6) and 10 TAC §10.405(a)(4)(F) Application Amendment Application Density Amended Density Units Per Acre Units Per Acre

 Site Acres
 # of Units
 (Density)

 4.40
 90
 20.45

**Survey at Application** 

### **Provided Survey of Amended Site**

(Density)

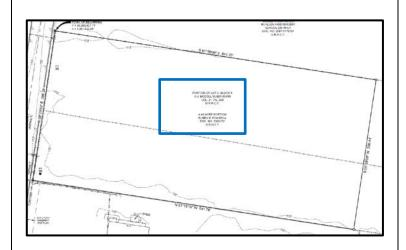
17.82

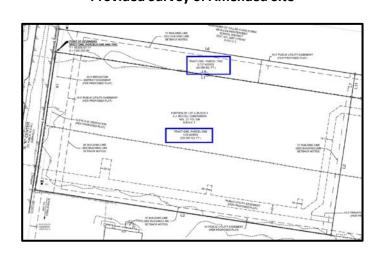
# of Units

90

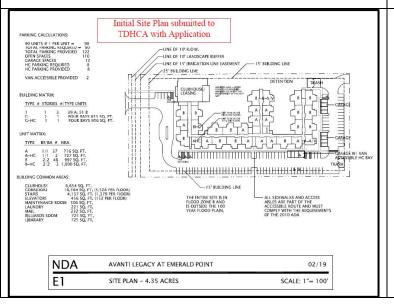
**Site Acres** 

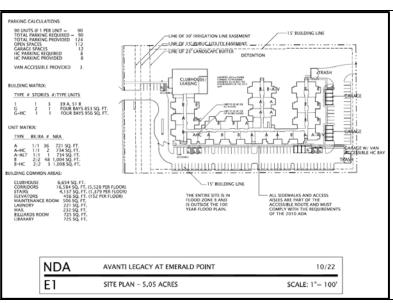
5.05





(Owner reports it is fault in the survey that it appears to indicate 5.05 acres + 0.737 acres, and that in actuality the 0.737 acres is included in the 5.05 acres)





These changes do not alter the Development in a negative manner, and were not reasonably foreseeable by the Owner at the time of Application, or preventable by the Owner. The financial impact on the Development was evaluated as part of the supplemental credit award, and it was determined that the Development remains feasible. Additionally, the Development will continue to meet accessibility requirements.

Staff has determined that these changes do not affect the scoring of the Application or the recommended HTC amount.

Staff recommends approval of the amendment request as presented herein.

## AVANTI LEGACY AT JACKSON, LP

October 06, 2022

Texas Department of Housing and Community Affairs Multifamily Division 221 East 11<sup>th</sup> Street Austin, Texas 78701 Attention: Jonathan Chilson

RE: Avanti Legacy at Emerald Point Apartments – Material Application Amendment for TDHCA #19330 / #22980

Dear Mr. Chilson,

In accordance with the Post Award and Asset Management Requirements, please accept this letter as our formal request to (1) amend the site plan; (2) materially amend the residential density; (3) amend the clubhouse floorplan, building floor plans, unit floor plans and building elevations for Avanti Legacy at Emerald Point (TDHCA #19330/22980).

During our due diligence for the application cycle, a preliminary site feasibility study was performed. This analysis was used to create the initial site plan which was included in the tax credit application. Once it became apparent the development would receive an award of credits, additional due diligence was performed including hiring an architect and the appropriate engineers to complete full construction drawings, along with hiring a third-party general contractor. We submitted the drawings for permits at which time the city and the utility board determined they would not allow us to proceed with an underground detention system that required a pump station. The city's and utility board's determination increased the estimated cost of the detention system to +/- \$500,000. Because the construction of the underground detention system was cost prohibitive, we purchased an additional 0.737 acres of land from the neighboring property owner to the north to serve as an aboveground detention pond. We paid \$154,418.89 for the additional land and were able to realize an approximate savings of \$345,000.

The final 90-unit 5.05-acres development site which accounts for the additional .737 acres of land less the 10' ROW dedication along N K Center St. results in a decrease in the residential density from 20.69 units per acre at application to 17.82 units per acre, a decrease of 13.87%. While we consider this additional land an overall improvement to the development and our residents, we are submitting a material application amendment given the residential density was modified beyond the 5% threshold. The revised site plan including the additional .737 acres is attached as Exhibit A along with the updated survey, warranty deed, and title commitment (Exhibit D).

The need for additional land was not reasonably foreseeable at the time of application based on the information provided to us by our engineer. Ultimately, the increase in land did not negatively impact the design of the site or number units or buildings but did financially impact the development. However, given the unforeseen impact of COVID-19 on the industry which included construction delays, labor shortage, and material shortages the development quickly became in need of financial support. We applied and were awarded supplemental credits in 2022 (#22980). Please note that our application for supplemental credits did include the additional land as part of the increase in cost but was excluded from basis. The financial exhibits and amended underwriting report are attached as Exhibit C. Please note I have also included the survey and warranty deed for the additional acreage as Exhibit C.

Additionally, after hiring an architect and the appropriate engineers to complete full construction drawings, it was determined that we include gated access onto the property. Consequently, to meet the City of McAllen entry gate design requirements, the driveway was reconfigured creating two additional open parking spaces. The revised site plan is attached as Exhibit A.

Included in the Application were building and unit floor plans from previous projects. Once it became apparent the development would receive an award of credits, a more efficient layout was designed to better serve the residents of Avanti Legacy at Emerald Point. The initial and revised building and unit floor plans are attached as Exhibit B. As a result, it was necessary to:

- Increase the size of A units by five (5) square feet, A-HC units by seven (7) square feet, B units by seven (7) square feet, and B-HC units by eight (8) square feet: and
- Create a new unit type A-ALT (734 square feet).
- Reconfigure the building floor plans and elevations

The changes listed above do not impact the overall design of the site or the number of units or buildings and has no adverse implications on future tenants. Furthermore, it does not change the competitive status of the Application for Avanti Legacy at Emerald Point (TDHCA #19330 / 22980) for the 2019 award of tax credits and 2022 award of supplemental tax credits. The changes were not reasonably foreseeable at the time of application and were necessary to maintain the progress and financial feasibility of the development. Please note given the shortened timeline required under the readiness to proceed deadline it was necessary to make these immediate changes as they presented themselves. Should you have any questions or require additional information, please do not hesitate to contact us.

Sincerely,

**Enrique Flores** 

Authorized Representative of Avanti Legacy at Jackson, LP

8500 Shoal Creek Blvd.

Emque Hors

Building 4, Suite 208

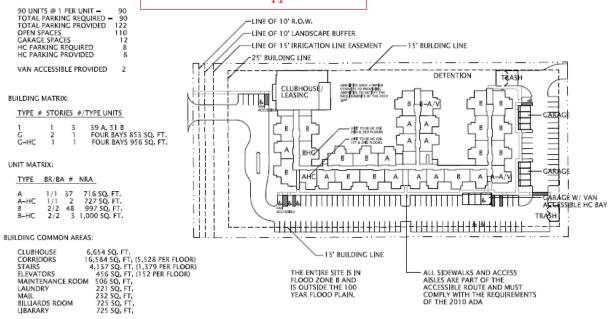
Austin, Texas 78757

(512) 982-1342 Phone

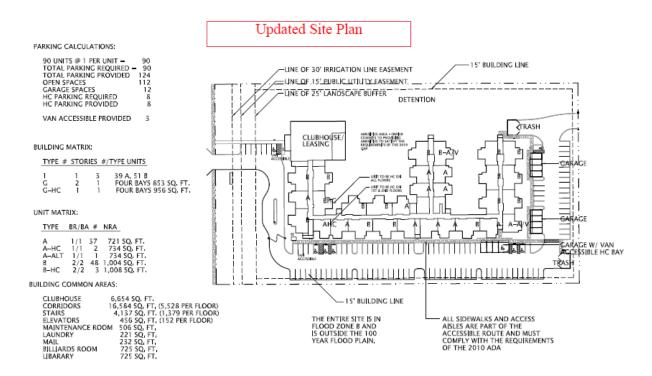
henry@madhousedevelopment.net

## Initial Site Plan submitted to TDHCA with Application

PARKING CALCULATIONS:



NDA	AVANTI LEGACY AT EMERALD POINT	02/19
E1	SITE PLAN – 4.35 ACRES	SCALE: 1"= 100'



NDA	AVANTI LEGACY AT EMERALD POINT	06/20
E1	SITE PLAN – 5.05 ACRES	SCALE: 1"= 100'



#### Real Estate Analysis Division January 28, 2022

	Addendum to Underwriting Report
TDHCA Application #:	22980 Program(s): 9% HTC
	Avanti Legacy at Emerald Point
Address/Location: 3	300 N K Center
City: McAllen	County: Hidalgo Zip: 78501
	APPLICATION HISTORY
Report Date	PURPOSE
01/28/22	Supplemental Credit Memo
07/19/19	Original Underwriting Report

#### **ALLOCATION**

	Previous Allocation				RECOMMENDATION				
TDHCA Program	DHCA Program Amount Rate Amort Term		Amount	Rate	Amort	Term	Lien		
LIHTC (9% Credit)	\$1,500,000				\$1,574,990				

#### **CONDITIONS STATUS**

- Receipt and acceptance by Cost Certification:
  - Architect certification that the following items were built or included in the project: stainless steel appliance, granite counter tops, exterior fiberglass door, tile backsplash, upgraded HVAC equipment and manufacture, 42" upper cabinets, soft close cabinets, bathroom and kitchen sink fixtures, LED lights, fans, lighting package, and hardware selection."

#### **SET-ASIDES**

TI	DHCA SET-ASIDES for HTC LUR	RA.
Income Limit	Rent Limit	Number of Units
30% of AMI	30% of AMI	9
50% of AMI	50% of AMI	19
60% of AMI	60% of AMI	56

#### **ANALYSIS**

The Development received a 9% HTC allocation in 2019. The Applicant has applied for a 5.0% increase in annual tax credit allocation consistent with 2022 QAP Subchapter F, Supplement Housing Tax Credits.

#### Operating Pro Forma

Rents have been updated to the 2021 Program Rents.

#### **Development Cost**

Building Cost decreased \$183,875.

Total Development Cost increased \$919,121.

#### **Sources of Funds**

LPA is signed at a credit price of \$0.92 for the original award of \$1.5M in annual tax credits.

RBC provided a letter dated 1/21/22 stating the total credit amount of \$15,749,900 will be bought at a credit price of \$0.88, generating \$13,858,526 in equity.

With the requested increase in tax credits at a price of \$0.88 per credit, total equity proceeds have increased \$209,891 from original underwriting.

Underwriter assumes an increase of \$202,000 in permanent debt to meet the 1.35x DCR threshold.

Underwriter recommends a total annual tax credit allocation of \$1,574,990 as requested by Applicant.

Underwriter:	Eric Weiner	-
Manager of Real Estate Analysis:	Gregg Kazak	_
Director of Real Estate Analysis:	Jeanna Adams	_

## **UNIT MIX/RENT SCHEDULE**

LOCATION DATA								
CITY:	McAllen							
COUNTY:	Hidalgo							
Area Median Income	\$40,300							
PROGRAM REGION:	11							

		L	INIT DIS	ributi	ON		
# Beds	# Units	% Total	Assisted	MDL	Income	# Units	% Total
Eff	ı	0.0%	0	0	20%	ı	0.0%
1	39	43.3%	0	0	30%	9	10.0%
2	51	56.7%	0	0	40%	ı	0.0%
3	-	0.0%	0	0	50%	19	21.1%
4	-	0.0%	0	0	60%	56	62.2%
5	-	0.0%	0	0	70%	-	0.0%
					80%	1	0.0%
				MR	6	6.7%	
TOTAL	90	100.0%	-	-	TOTAL	90	100.0%

Pro Forma ASSUMPTIO	ONS
Revenue Growth	2.00%
Expense Growth	3.00%
Basis Adjust	130%
Applicable Fraction	93.33%
APP % Acquisition	3.42%
APP % Construction	9.00%
Average Unit Size	892 sf

							UN	IT MIX /	MONTH	Y RENT	SCHED	ULE							
Н	гс		UN	IT MIX		APPLICABLE PROGRAM RENT			APPLICANT'S PRO FORMA RENTS				PRO	TDHC/ D FORMA			MARKET RENTS		
Туре	Gross Rent	# Units	# Beds	# Baths	NRA	Gross Rent	Utility Allow	Max Net Program Rent	Delta to Max	Rent psf	Net Rent per Unit	Total Monthly Rent	Total Monthly Rent	Rent per Unit	Rent psf	Delta to Max	Under	written	Mrkt Analyst
TC 30%	\$343	5	1	1	731	\$343	\$60	\$283	\$0	\$0.39	\$283	\$1,415	\$1,415	\$283	\$0.39	\$0	\$686	\$0.94	\$857
TC 50%	\$571	6	1	1	731	\$571	\$60	\$511	\$0	\$0.70	\$511	\$3,066	\$3,066	\$511	\$0.70	\$0	\$686	\$0.94	\$857
TC 60%	\$686	22	1	1	731	\$686	\$60	\$626	\$0	\$0.86	\$626	\$13,772	\$13,772	\$626	\$0.86	\$0	\$686	\$0.94	\$857
TC 30%	\$343	1	1	1	741	\$343	\$60	\$283	\$0	\$0.38	\$283	\$283	\$283	\$283	\$0.38	\$0	\$686	\$0.93	\$857
TC 50%	\$571	1	1	1	744	\$571	\$60	\$511	\$0	\$0.69	\$511	\$511	\$511	\$511	\$0.69	\$0	\$686	\$0.92	\$857
MR		3	1	1	731	\$0	\$60		NA	\$0.94	\$686	\$2,058	\$2,058	\$686	\$0.94	NA	\$686	\$0.94	\$857
TC 30%	\$411	2	2	2	1,014	\$411	\$77	\$334	\$0	\$0.33	\$334	\$668	\$668	\$334	\$0.33	\$0	\$823	\$0.81	\$857
TC 50%	\$686	11	2	2	1,014	\$686	\$77	\$609	\$0	\$0.60	\$609	\$6,699	\$6,699	\$609	\$0.60	\$0	\$823	\$0.81	\$1,070
TC 60%	\$823	32	2	2	1,014	\$823	\$77	\$746	\$0	\$0.74	\$746	\$23,872	\$23,872	\$746	\$0.74	\$0	\$823	\$0.81	\$1,070
TC 30%	\$411	1	2	2	1,018	\$411	\$77	\$334	\$0	\$0.33	\$334	\$334	\$334	\$334	\$0.33	\$0	\$823	\$0.81	\$1,070
TC 50%	\$686	1	2	2	1,018	\$686	\$77	\$609	\$0	\$0.60	\$609	\$609	\$609	\$609	\$0.60	\$0	\$823	\$0.81	\$1,070
TC 60%	\$823	1	2	2	1,018	\$823	\$77	\$746	\$0	\$0.73	\$746	\$746	\$746	\$746	\$0.73	\$0	\$823	\$0.81	\$1,070
MR		3	2	2	1,014	\$0	\$77		NA	\$0.81	\$823	\$2,469	\$2,469	\$823	\$0.81	NA	\$823	\$0.81	\$1,070
TOTALS/A	VERAGES:	90			80,271				\$0	\$0.71	\$635	\$57,128	\$57,128	\$635	\$0.71	\$0	\$764	\$0.86	\$973

ANNUAL POTENTIAL GROSS RENT:	\$685,536	\$685,536	
------------------------------	-----------	-----------	--

## **STABILIZED PRO FORMA**

						· ·	STABILIZ	ED FIRST	YEAR PR	RO FORM	A					
		COMPA	RABLES			API	PLICANT		Origin	al UW		TDHC	A		VAR	RIANCE
	Databa	ase	Area Comps		% EGI	Per SF	Per Unit	Amount	Applicant	TDHCA	Amount	Per Unit	Per SF	% EGI	%	\$
POTENTIAL GROSS RENT				•		\$0.71	\$635	\$685,536	\$630,492	\$630,492	\$685,536	\$635	\$0.71		0.0%	\$0
App Fees, Deposit Forfeitures, Misc.							\$20.00	\$21,600	21,600							
Total Secondary Income							\$20.00			21,600	\$21,600	\$20.00			0.0%	\$0
POTENTIAL GROSS INCOME								\$707,136	\$652,092	\$652,092	\$707,136				0.0%	\$0
Vacancy & Collection Loss							7.5% PGI	(53,035)	(48,907)	(48,907)	(53,035)	7.5% PGI			0.0%	-
EFFECTIVE GROSS INCOME								\$654,101	\$603,185	\$603,185	\$654,101				0.0%	\$0
General & Administrative	\$32,204	\$358/Unit	\$31,703	\$352	3.78%	\$0.31	\$274	\$24,700	\$24,700	\$31,703	\$31,703	\$352	\$0.39	4.85%	-22.1%	(7,003)
Management	\$32,483	5.1% EGI	\$50,167	\$557	5.00%	\$0.41	\$363	\$32,705	\$30,159	\$30,159	\$32,705	\$363	\$0.41	5.00%	0.0%	(0)
Payroll & Payroll Tax	\$95,624	\$1,062/Unit	\$96,070	\$1,067	15.43%	\$1.26	\$1,121	\$100,900	\$100,900	\$100,900	\$100,900	\$1,121	\$1.26	15.43%	0.0%	-
Repairs & Maintenance	\$53,492	\$594/Unit	\$42,607	\$473	7.51%	\$0.61	\$546	\$49,100	\$49,100	\$54,000	\$54,000	\$600	\$0.67	8.26%	-9.1%	(4,900)
Electric/Gas	\$19,215	\$214/Unit	\$20,095	\$223	2.46%	\$0.20	\$179	\$16,100	\$16,100	\$20,095	\$20,095	\$223	\$0.25	3.07%	-19.9%	(3,995)
Water, Sewer, & Trash	\$49,857	\$554/Unit	\$24,241	\$269	6.80%	\$0.55	\$494	\$44,500	\$44,500	\$24,241	\$24,241	\$269	\$0.30	3.71%	83.6%	20,259
Property Insurance	\$31,641	\$0.39 /sf	\$20,772	\$231	3.78%	\$0.31	\$275	\$24,750	\$24,750	\$24,750	\$24,750	\$275	\$0.31	3.78%	0.0%	-
Property Tax (@ 100%) 2.7607	\$50,858	\$565/Unit	\$42,915	\$477	7.57%	\$0.62	\$550	\$49,500	\$49,500	\$42,915	\$42,915	\$477	\$0.53	6.56%	15.3%	6,585
Reserve for Replacements					3.44%	\$0.28	\$250	\$22,500	\$22,500	\$22,500	\$22,500	\$250	\$0.28	3.44%	0.0%	-
Supportive Services					1.92%	\$0.16	\$140	\$12,560	\$12,560	\$12,560	\$12,560	\$140	\$0.16	1.92%	0.0%	-
TDHCA Compliance fees (\$40/HTC unit)					0.51%	\$0.04	\$37	\$3,360	\$3,360	\$3,360	\$3,360	\$37	\$0.04	0.51%	0.0%	-
TOTAL EXPENSES					58.20%	\$4.74	\$4,230	\$ 380,675	\$378,129	\$367,184	\$369,730	\$4,108	\$4.61	56.52%	3.0%	\$ 10,945
NET OPERATING INCOME ("NOI")					41.80%	\$3.41	\$3,038	\$273,425	\$225,056	\$236,001	\$284,371	\$3,160	\$3.54	43.48%	-3.8%	\$ (10,945)
CONTROLLABLE EXPENSES							\$2,614/Unit					\$2,566/Unit				

## CAPITALIZATION / TOTAL DEVELOPMENT BUDGET / ITEMIZED BASIS

			DEBT / GRANT SOURCES																
	Γ		APPLICANT'S PROPOSED DEBT/GRANT STRUCTURE  AS UNDERWRITTEN DEBT/GRANT STRUCTURE													r structure			
		Cumulat	ive DCR						Origin	al UW						Cum	ulative		
DEBT (Must Pay)	Fee	UW	Арр	Pmt	Rate	Amort	Term	Principal	Applicant	TDHCA	Principal	Term	Amort	Rate	Pmt	DCR	LTC		
Citibank		1.49	1.43	190,858	4.64%	35	15	\$3,300,000	\$3,094,046	\$3,094,046	\$3,300,000	15	35	4.64%	\$190,858	1.43	18.2%		
Adjustment to Debt Per §10.302(c)(2)											\$202,000	15	35	4.64%	\$11,683	1.35	1.1%		
CASH FLOW DEBT / GRANTS																			
City of McAllen		1.49	1.43		0.00%	0	0	\$500	\$500	\$500	\$500	0	0	0.00%		1.35	0.0%		
				\$190,858	TOTAL	DEBT / GRA	ANT SOURCES	\$3,300,500	\$3,094,546	\$3,094,546	1,546 \$3,502,500 TOTAL DEBT SERVICE \$202,541 1.3500 19.1					19.3%			

NET CASH FLOW	\$93,513	\$82,567	APPLICANT NET OPERATING INC	ME \$2	\$273,425 \$70,8	NET CASH FLOW
---------------	----------	----------	-----------------------------	--------	------------------	---------------

						EQUITY	SOURCES	S						
	APPLICANT	APPLICANT'S PROPOSED EQUITY STRUCTURE							AS UNDERWRITTEN EQUITY STRUCTU					
			Annual	Credit		Origina	ıl UW		Credit			Annual Credits		
EQUITY / DEFERRED FEES	DESCRIPTION	% Cost	Credit	Price	Amount	Applicant	TDHCA	Amount	Price	Annual Credit	% Cost	per Unit	Allocation Method	
RBC Capital Markets	LIHTC Equity	76.4%	\$1,574,990	\$0.88	\$13,858,526	\$13,648,635	\$13,648,635	\$13,858,526	\$0.88	\$1,574,990	76.4%	\$17,500	Applicant Request	
Avanti Legacy at Jackson	Deferred Developer Fees	5.4%	(48% l	Deferred)	\$973,371	\$470,100	\$469,505	\$770,780	(38%	Deferred)	4.3%	Total Develo	per Fee: \$2,019,406	
Additional (Excess) Funds Req'd		0.0%					\$0	\$0			0.0%			
TOTAL EQUITY SOURCES		81.8%			\$14,831,897	\$14,118,735	\$14,118,140	\$14,629,306			80.7%			
TOTAL CAPITALIZATION	OTAL CAPITALIZATION						\$17.212.686	\$18,131,806			15-Yr	Cash Flow after D	eferred Fee: \$465,297	

TOTAL CAPITALIZATION	\$18,132,397	\$17,213,281	\$17,212,686	\$18,131,806	15-Yr Cash Flow after Deferred Fee:	\$465,297

					DEVELOPMENT COST / ITEMIZED BASIS								
	APPLICAN <sup>-</sup>	APPLICANT COST / BASIS ITEMS						TDHCA COST / BASIS ITEMS				COST VARIANCE	
Eligible	Basis				Origina	I UW	UW				Eligible Basis		
Acquisition	New Const. Rehab	Total Costs		<b>.</b>	Applicant	TDHCA	Total Costs			New Const. Rehab	Acquisition	%	\$
			\$11,043 / Unit	\$993,846	\$837,989	\$837,989	\$993,846	\$11,043 / Unit				0.0%	\$0
			\$ / Unit	\$0	\$50,000	\$50,000	\$0	\$ / Unit		\$0		0.0%	\$0
	\$1,060,683		\$12,438 / Unit	\$1,119,380	\$849,524	\$849,524	\$1,119,380	\$12,438 / Unit		\$1,060,683		0.0%	\$0
	\$637,653		\$7,173 / Unit	\$645,583	\$450,436	\$450,436	\$645,583	\$7,173 / Unit		\$637,653		0.0%	\$0
	\$6,453,095	\$94.90 /sf	\$84,639/Unit	\$7,617,523	\$7,801,398	\$8,351,152	\$7,617,523	\$84,639/Unit	\$94.90 /sf	\$6,453,095		0.0%	\$0
	\$407,572	5.00%	5.00%	\$469,124	\$503,325	\$679,078	\$469,124	5.00%	5.00%	\$407,572		0.0%	\$0
	\$1,198,260	14.00%	14.00%	\$1,379,226	\$1,351,656	\$1,351,656	\$1,379,225	14.00%	14.00%	\$1,198,260		0.0%	\$1
0	\$1,870,548		\$21,852 / Unit	\$1,966,666	\$1,741,312	\$1,741,312	\$1,966,666	\$21,852 / Unit		\$1,870,548	\$0	0.0%	\$0
0	\$1,002,350		\$18,170 / Unit	\$1,635,286	\$1,295,555	\$1,295,555	\$1,635,286	\$18,170 / Unit		\$1,000,985	\$0	0.0%	\$0
\$0	\$1,795,000	14.21%	14.509%	\$2,020,000	\$2,020,000	\$2,019,406	\$2,019,406	14.51%	14.21%	\$1,795,000	\$0	0.0%	\$594
			6 Months	\$285,767	\$282,756	\$277,284	\$278,557	6 Months				2.6%	\$7,210
\$0	\$14,425,161		\$201,471 / Unit	\$18,132,401	\$17,213,280	\$17,932,722	\$18,124,596	\$201,384 / Uni	t	\$14,423,796	\$0	0.0%	\$7,805
\$0				\$0	\$0								
	\$0			\$0	\$0								
	\$0			(\$1)	(\$0)								
	(\$1,365)												
\$0	\$0			(\$594)	(\$594)								
				\$0	\$0								
\$0	\$14,423,796		\$201,465/unit	\$18,131,806	\$17,212,686		\$18,124,596	\$201,384/unit		\$14,423,796	\$0	0.0%	\$7,210
OSTS (Applicat	nt's liens are wit	thin 5% of TD	ICA Estimato):		\$18 13 <i>4</i>								
	0 0 \$0 \$0 \$0	New Const. Rehab	New Const. Rehab   St.   New Const. Rehab   St.   New Const. Rehab   St.   St.   St.   New Const. Rehab   St.   St.   St.   New Const. Rehab   St.   St.   New Const. Rehab   St.   St.   St.   New Const. Rehab   St.   St.	New Const. Rehab   Total Costs	New Const. Rehab   Total Costs	New Const. Rehab   Total Costs   Applicant	Company	New Const. Rehab   Total Costs   Applicant   TDHCA	New Const. Rehab   Rehab   Total Costs   Applicant   TDHCA   Total Costs	New Const. Rehab   Total Costs   S11,043 / Unit   \$993,846   \$837,989   \$993,846   \$11,043 / Unit   \$993,846   \$837,989   \$993,846   \$11,043 / Unit   \$11,043 / Unit   \$0   \$50,000   \$50,000   \$0   \$0   \$0   \$0   \$0   \$0   \$0	Bilgible Basis   New Const.   Rehab   New Const.   New Const.   Rehab   New Const.   New Const.   Rehab   New Const.   Rehab   New Const.   New Const.   Rehab   New Const.   New Const	Continue	Company   Comp

## CAPITALIZATION / DEVELOPMENT COST BUDGET / ITEMIZED BASIS ITEMS

		CREDIT CALCULATION ON QUALIFIED BASIS							
	Ар	plicant	TD	OHCA					
	Acquisition	Construction Rehabilitation	Acquisition	Construction Rehabilitation					
ADJUSTED BASIS	\$0	\$14,423,796	\$0	\$14,423,796					
Deduction of Federal Grants	\$0	\$0	\$0	\$0					
TOTAL ELIGIBLE BASIS	\$0	\$14,423,796	\$0	\$14,423,796					
High Cost Area Adjustment		130%		130%					
TOTAL ADJUSTED BASIS	\$0	\$18,750,935	\$0	\$18,750,935					
Applicable Fraction	93.33%	93.33%	93.33%	93.33%					
TOTAL QUALIFIED BASIS	\$0	\$17,500,872	\$0	\$17,500,872					
Applicable Percentage	3.42%	9.00%	3.42%	9.00%					
ANNUAL CREDIT ON BASIS	\$0	\$1,575,079	\$0	\$1,575,079					
CREDITS ON QUALIFIED BASIS	\$1./	575,079		575,079					

	ANNUAL CR	EDIT CALCULATION	FINAL ANNUAL LIHTC ALLOCATION				
	BASED ON APPLICANT BASIS		Credit Price \$0.8799	Variance t	to Request		
Method	Annual Credits	Proceeds	Credit Allocation	Credits	Proceeds		
Eligible Basis	\$1,575,079	\$13,859,305					
Needed to Fill Gap	\$1,574,990	\$13,858,526					
Applicant Request	\$1,574,990	\$13,858,526	\$1,574,990	\$0	\$0		

## **Long-Term Pro Forma**

	Growth											
	Rate	Year 1	Year 2	Year 3	Year 4	Year 5	Year 10	Year 15	Year 20	Year 25	Year 30	Year 35
EFFECTIVE GROSS INCOME	2.00%	\$654,101	\$667,183	\$680,526	\$694,137	\$708,020	\$781,711	\$863,072	\$952,901	\$1,052,080	\$1,161,581	\$1,282,480
TOTAL EXPENSES	3.00%	\$380,675	\$391,769	\$403,188	\$414,943	\$427,045	\$493,108	\$569,490	\$657,813	\$759,956	\$878,094	\$1,014,746
NET OPERATING INCOME ("N	OI")	\$273,425	\$275,414	\$277,338	\$279,194	\$280,975	\$288,603	\$293,582	\$295,088	\$292,124	\$283,487	\$267,734
EXPENSE/INCOME RATIO		58.2%	58.7%	59.2%	59.8%	60.3%	63.1%	66.0%	69.0%	72.2%	75.6%	79.1%
MUST -PAY DEBT SERVICE												
Citibank		\$190,858	\$190,858	\$190,858	\$190,858	\$190,858	\$190,858	\$190,858	\$190,858	\$190,858	\$190,858	\$190,858
Adjustment to Debt Per §10.302(	c)(2)	\$11,683	\$11,683	\$11,683	\$11,683	\$11,683	\$11,683	\$11,683	\$11,683	\$11,683	\$11,683	\$11,683
TOTAL DEBT SERVICE		\$202,541	\$202,541	\$202,541	\$202,541	\$202,541	\$202,541	\$202,541	\$202,541	\$202,541	\$202,541	\$202,541
DEBT COVERAGE RATIO		1.35	1.36	1.37	1.38	1.39	1.42	1.45	1.46	1.44	1.40	1.32
ANNUAL CASH FLOW		\$70,885	\$72,874	\$74,798	\$76,653	\$78,435	\$86,063	\$91,042	\$92,548	\$89,583	\$80,947	\$65,193
Deferred Developer Fee Balance		\$699,896	\$627,022	\$552,224	\$475,571	\$397,136	\$0	\$0	\$0	\$0	\$0	\$0
CUMULATIVE NET CASH FLO	N	\$0	\$0	\$0	\$0	\$0	\$18,834	\$465,297	\$926,598	\$1,382,456	\$1,807,002	\$2,167,645

#### **BOARD ACTION REQUEST**

#### ASSET MANAGEMENT DIVISION

#### **NOVEMBER 10, 2022**

Presentation, discussion, and possible action regarding a Material Amendment to the Housing Tax Credit Application for Avanti at Emerald Point (HTC #19331)

#### **RECOMMENDED ACTION**

WHEREAS, Avanti at Emerald Point (the Development) received an award of 9% Housing Tax Credits (HTCs) in 2019 and a supplemental award of additional 9% Housing HTCs in 2022 for the new construction of 72 units for the general population in McAllen, Hidalgo County;

**WHEREAS,** Avanti at Jackson, LP (the Development Owner or Owner) requests approval for an increase to the site acreage from 4.55 acres to 5.32 acres, which results in a 14.46% decrease in residential density, from 15.82 units per acre to 13.54 units per acre, from the density represented at Application;

WHEREAS, Board approval is required for a modification of five percent or more in the density of the Development, as directed in Tex. Gov't Code §2306.6712(d)(6) and 10 TAC §10.405(a)(4)(F), and the Owner has complied with the amendment requirements therein;

WHEREAS, additional changes to the Development include a modification of the clubhouse design with a size increase of 199 square feet, modifications to the building floor plans and elevations, relocation of the ingress/egress point, reworking of the water detention and drainage plan, and slight changes to the unit square footages, which taken together increase the Net Rentable Area 1.14%, and these changes are considered Notification Items under 10 TAC §10.405(a)(2)(B), (C), and (D); and

**WHEREAS,** the requested changes do not negatively affect the Development, impact the viability of the transaction, impact the scoring of the Application, or affect the amount of the tax credits awarded;

#### NOW, therefore, it is hereby

**RESOLVED**, that the requested amendment for Avanti at Emerald Point is approved as presented at this meeting, and the Executive Director and his designees are each hereby authorized, directed, and empowered to take all necessary action to effectuate the foregoing.

#### **BACKGROUND**

Avanti at Emerald Point (the Development) received an award of 9% Housing Tax Credits (HTCs) in 2019 for the new construction of 72 units for the general population in McAllen, Hidalgo County, and the Development also received a supplemental award of additional 9% HTCs in 2022. Construction of the Development is reported by the Owner to be underway. In a letter dated October 5, 2022, Enrique Flores, representative for the Owner, requested approval to amend the site plan, materially amend the residential density, amend the clubhouse floorplan, building floor plans, unit floor plans, and building elevations.

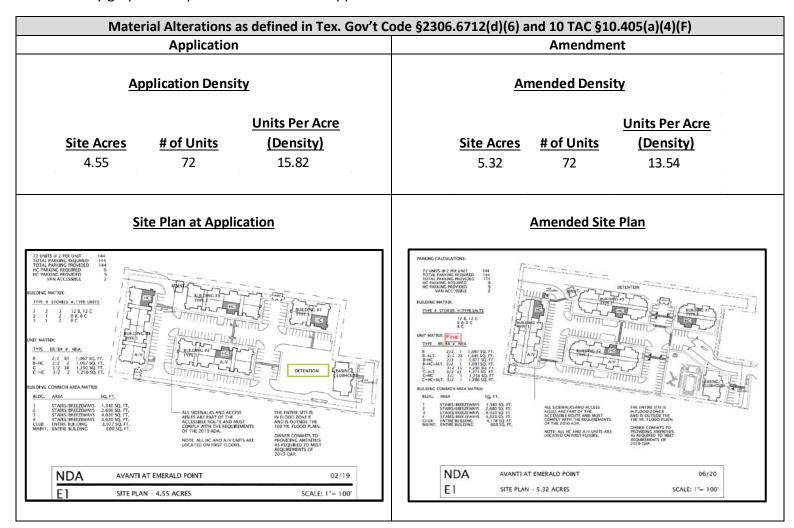
The site area represented at Application was 4.55 acres, which made for a Development density of 15.82 units per acre. However, the City of Brownsville and Brownsville Public Utility Board would not permit the underground detention system with pump station the development program originally proposed. Because the construction of the underground detention system was cost prohibitive, the Owner purchased an additional 0.809 acres of land from the neighboring property owner to the north to serve as an aboveground detention pond. Also, a 10-foot right-of-way dedication was required along Jackson Road. Adding the purchased 0.809-acre parcel and deducting the right-of-way dedication has resulted in a final reported site area of 5.32 acres. The increased site area results in a decrease in residential density, from 15.82 units per acre to 13.54 units per acre, a 14.46% decrease in density from what was represented at Application. This change represents a material amendment item under Tex. Gov't Code §2306.6712(d)(6) and 10 TAC §10.405(a)(4)(F), and requires Board approval.

According to the Owner, the city's and utility board's determination regarding the detention system increased the estimated cost of the detention system to approximately \$500,000. The Owner paid \$169,504.59 for the additional land and was able to realize an approximate savings of \$330,000.

In addition to the above material Application amendment item, the following Notification Items are reported: modification of the clubhouse design with a size increase of 199 square feet, modifications to the building floor plans and elevations, reconfiguration of the site plan to accommodate a new 10-foot dedication required along Jackson Road, relocation of the ingress/egress point to further north along Jackson Road, re-working of the water detention and drainage plan, and slight changes to the sizes of the unit plans, which taken together increase the Net Rentable Area 1.14%, from 84,144 square feet at the time of original Application to 85,161 square feet, each of which is considered a Notification Item under 10 TAC §10.405(a)(2)(B)- (D). The information submitted with the request for 2022 supplemental credits had reported 84,236 square feet of Net Rentable Area, but that figure has been revised.

Cost increases since the original 2019 Application have already been reviewed and approved by the Department as part of the 2022 supplemental credits award. The Owner represents that there are no additional material changes to the Development.

The following table shows a comparison between the original and revised density. It is followed by graphical depictions of the site at Application and as amended.



These changes do not alter the Development in a negative manner, and were not reasonably foreseeable by the Owner or preventable by the Owner at the time of Application. The financial impact on the Development was evaluated as part of the supplemental credit award, and it was determined that the Development remains feasible. Additionally, the Development will continue to meet accessibility requirements.

Staff has determined that these changes do not affect the scoring of the Application or the recommended HTC amount.

Staff recommends approval of the amendment request as presented herein.

## AVANTI AT JACKSON, LP

October 5, 2022

Texas Department of Housing and Community Affairs Multifamily Division 221 East 11<sup>th</sup> Street Austin, Texas 78701 Attention: Jonathan Chilson

RE: Avanti at Emerald Point Apartments – Material Application Amendment for TDHCA #19331 / #22981

Dear Mr. Chilson,

In accordance with the Post Award and Asset Management Requirements, please accept this letter as our formal request to (1) amend the site plan; (2) materially amend the residential density; (3) amend the clubhouse floorplan, building floor plans, unit floor plans and building elevations for Avanti at Emerald Point (TDHCA #19331/22981).

During our due diligence for the application cycle, a preliminary site feasibility study was performed. This analysis was used to create the initial site plan which was included in the tax credit application. Once it became apparent the development would receive an award of credits, additional due diligence was performed including meetings with the City of McAllen to discuss the site plan, plat, and building permits. After meeting with the city, the city determined we would need to dedicate 10' of right-of-way (ROW) along Jackson Rd. by plat to account for future roadway expansion and determined it was necessary to move the point of ingress/egress to a different location than originally proposed. Using the updated information, the site plan was reconfigured to account for the 10' ROW and allow for the point of ingress/egress further north on Jackson Road. Consequently, it was necessary to reconfigure the placement of parking, including accessible parking spaces. As a result, it was also necessary to move the HC Unit in Building #1 to be closer to accessible parking. The initial and revised site plan are attached as Exhibit A.

Additionally, the initial site plan included an underground detention system. Once it became apparent the development would receive an award of credits, additional due diligence was performed including hiring an architect and the appropriate engineers to complete full construction drawings, along with hiring a third-party general contractor. We submitted the drawings for

permits at which time the city and the utility board determined they would not allow us to proceed with an underground detention system that required a pump station. The city's and utility board's determination increased the estimated cost of the detention system to +/- \$500,000. Because the construction of the underground detention system was cost prohibitive, we purchased an additional 0.809 acres of land from the neighboring property owner to the north to serve as an aboveground detention pond. We paid \$169,504.59 for the additional land and were able to realize an approximate savings of \$330,000.

The final 72-unit 5.32-acres development site which accounts for the additional .809 acres of land less the 10' ROW dedication along Jackson Rd. results in a decrease in the residential density from 15.82 units per acre at application to 13.53 units per acre, a decrease of 14.5%. While we consider this additional land an overall improvement to the development and our residents, we are submitting a material application amendment given the residential density was modified beyond the 5% threshold. The revised site plan including the additional .809 acres is attached as Exhibit A along with the updated survey, warranty deed, and title commitment (Exhibit D).

The need for additional land was not reasonably foreseeable at the time of application based on the information provided to us by our surveyor and engineer. Ultimately, the increase in land did not negatively impact the design of the site or number units or buildings but did financially impact the development. However, given the unforeseen impact of COVID-19 on the industry which included construction delays, labor shortage, and material shortages the development quickly became in need of financial support. We applied and were awarded supplemental credits in 2022 (#22981). Please note that our application for supplemental credits did include the additional land as part of the increase in cost but was excluded from basis. The financial exhibits and amended underwriting report are attached as Exhibit C.

Included in the Application was the clubhouse floorplan, building floor plans, unit floor plans, and building elevations from previous projects (Exhibit B). Once it became apparent the development would receive an award of credits, a more efficient and family friendly layout was designed to better serve the residents of Avanti at Emerald Point. The initial and revised plans and elevations are attached as Exhibit B. As a result, it was necessary to:

- Increase the size of the Clubhouse common area by 201 square feet;
- Increase the size of B-HC units by 10 square feet and C-HC units by 8 square feet;
- Create four new unit types B-ALT. (1,085 square feet), B-HC-ALT. (1,093 square feet), C-ALT. (1,273 square feet), and C-HC-ALT. (1,280 square feet); and
- Reconfigure the building floor plans and elevations.

The changes listed above do not impact the overall design of the site or the number of units or buildings and has no adverse implications on future tenants. Furthermore, it does not change the competitive status of the Application for Avanti at Emerald Point (TDHCA #19331 / 22981) for the 2019 award of tax credits and 2022 award of supplemental tax credits. The changes were not reasonably foreseeable at the time of application and were necessary to maintain the progress and financial feasibility of the development. Please note given the shortened timeline required under the readiness to proceed deadline it was necessary to make these immediate changes as they presented themselves. Should you have any questions or require additional information, please do not hesitate to contact us.

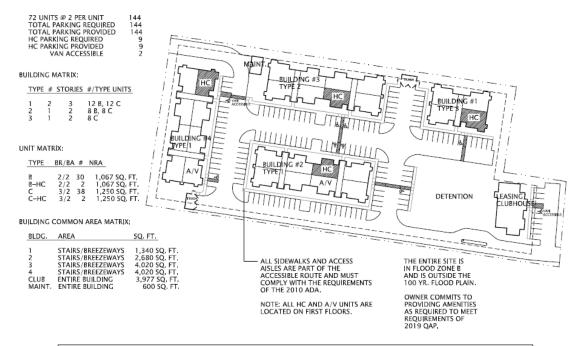
Sincerely,

Errique Hors

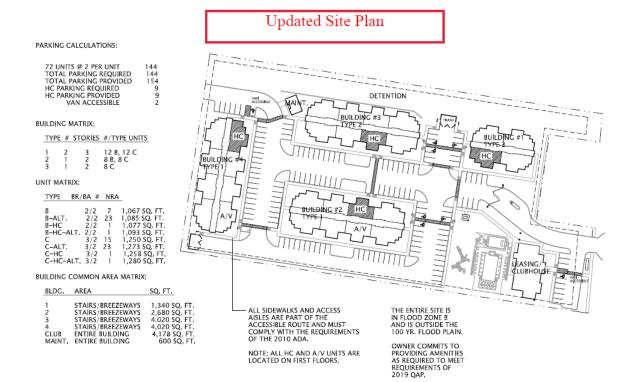
Enrique Flores
Authorized Representative of Avanti at Jackson,
LP 8500 Shoal Creek Blvd.
Building 4, Suite 208
Austin, Texas 78757
(512) 982-1342 Phone
(512) 900-2860 Fax
henry@madhousedevelopment.net

## Initial site plan submitted to TDHCA with original Application





NDA	AVANTI AT EMERALD POINT	02/19
<u>E1</u>	SITE PLAN – 4.55 ACRES	SCALE: 1"= 100'



NDA	AVANTI AT EMERALD POINT	06/20
E1	SITE PLAN – 5.32 ACRES	SCALE: 1"= 100'



# Real Estate Analysis Division February 9, 2022

	Adde	endum to Underwritin	g Report		
TDHCA Application #:	22981 19331	Program(s):	9% HT	С	
	Į.	Avanti at Emerald P	oint		
Address/Location:	+/- 4.5	55 acres near the NEC o	of E. Fern Ave. & N. Ja	ackson Rd.	
City: N	/IcAllen	County:	Hidalgo	Zip:	78501
		APPLICA	TION HISTORY		
Report Date		PI	URPOSE		
02/09/22	Supplemental	Credit Memo			
07/10/19	Original Underw	vriting Report			

# **ALLOCATION**

	Pr€	evious Al	location		RECOMMENDATION							
TDHCA Program	Amount	Rate	Amort	Term	Amount	Rate	Amort	Term	Lien			
LIHTC (9% Credit)	\$1,500,000		•		\$1,574,990							

# **CONDITIONS STATUS**

- Receipt and acceptance by Cost Certification:
  - a: Certification that testing for asbestos and lead-based paint was performed on the existing residential home and associated sheds prior to demolition, and if necessary, a certification that any appropriate abatement procedures were implemented.
  - b: Architect certification that the following items were built or included in the project: stainless steel appliance, granite counter tops, exterior fiberglass door, tile backsplash, upgraded HVAC equipment and manufacture, 42" upper cabinets, soft close cabinets, bathroom and kitchen sink fixtures, LED lights, fans, lighting package, and hardware selection."

Should any terms of the proposed capital structure change or if there are material changes to the overall development plan or costs, the analysis must be re-evaluated and adjustment to the credit allocation and/or terms of other TDHCA funds may be warranted.

## **SET-ASIDES**

TI	DHCA SET-ASIDES for HTC LUR	RA
Income Limit	Rent Limit	Number of Units
30% of AMI	30% of AMI	7
50% of AMI	50% of AMI	14
60% of AMI	60% of AMI	44

## **ANALYSIS**

The Development received a 9% HTC allocation in 2019. The Applicant has applied for a 5.00% increase in annual tax credit allocation consistent with 2022 QAP Subchapter F, Supplement Housing Tax Credits.

## Operating Pro Forma

Rents have been updated to the 2021 Program Rents.

#### **Development Cost**

Building Cost decreased by \$804,216.

Total Development Cost increased by \$427,595.

## Sources of Funds

LPA is signed at a credit price of \$0.92 for the original award of \$1.5M in annual tax credits.

RBC provided a letter dated 1/25/22 stating the total credit amount of \$15,749,900 will be bought at a credit price of \$0.87, generating \$13,701,043 in equity.

With the requested increase in tax credits at a price of \$0.87 per credit, total equity proceeds have increased by \$52,408 (5.00%) from original underwriting.

Applicant submitted a pro forma showing a 1.403 DCR. Underwriter assumes an increase of \$130,000 in permanent debt to meet the 1.35x DCR threshold.

## Conclusion

Underwriter recommends a total annual tax credit allocation of \$1,574,990 as requested by Applicant.

Underwriter:	Eric Weiner
Manager of Real Estate Analysis:	Gregg Kazak
Director of Real Estate Analysis:	Jeanna Adams

# UNIT MIX/RENT SCHEDULE

Avanti at Emerald Point, McAllen, 9% HTC/MDL #19331

LOCATION DATA											
CITY:	McAllen										
COUNTY:	Hidalgo										
Area Median Income	\$40,300										
PROGRAM REGION:	11										

		U	NIT DIS	TRIBUT	ION		
# Beds	# Units	% Total	Assisted	MDL	Income	# Units	% Total
Eff	-	0.0%	0	0	20%	1	0.0%
1	-	0.0%	0	0	30%	7	9.7%
2	32	44.4%	0	0	40%	-	0.0%
3	40	55.6%	0	0	50%	14	19.4%
4	-	0.0%	0	0	60%	44	61.1%
5	-	0.0%	0	0	70%	-	0.0%
					80%		0.0%
					MR	7	9.7%
TOTAL	72	100.0%	-	-	TOTAL	72	100.0%

Pro Forma ASSUMPTI	ONS
Revenue Growth	2.00%
Expense Growth	3.00%
Basis Adjust	130%
Applicable Fraction	90.26%
APP % Acquisition	3.42%
APP % Construction	9.00%
Average Unit Size	1,170 sf

								UNI	Г МІХ / І	MONTHL	Y RENT	SCHEE	DULE								
H.	тс		A Direct Program		UN	IIT MIX		APPLICABLE PROGRAM RENT			APPLICANT'S PRO FORMA RENTS				PRO	TDHC/ FORMA			MARKET RENTS		
Туре	Gross Rent	Туре	Gross Rent	# Units	# Beds	# Baths	NRA	Gross Rent	Utility Allow	Max Net Program Rent	Delta to Max	Rent psf	Net Rent per Unit	Total Monthly Rent	Total Monthly Rent	Rent per Unit	Rent psf	Delta to Max	Underwritten		
TC 30%	\$411			3	2	2	1,068	\$411	\$77	\$334	\$0	\$0.31	\$334	\$1,002	\$1,002	\$334	\$0.31	\$0	\$823	\$0.77	
TC 50%	\$686			5	2	2	1,068	\$686	\$77	\$609	\$0	\$0.57	\$609	\$3,045	\$3,045	\$609	\$0.57	\$0	\$823	\$0.77	
TC 60%	\$823			19	2	2	1,068	\$823	\$77	\$746	\$0	\$0.70	\$746	\$14,174	\$14,174	\$746	\$0.70	\$0	\$823	\$0.77	
MR				3	2	2	1,068	\$0	\$77		NA	\$0.77	\$823	\$2,469	\$2,469	\$823	\$0.77	NA	\$823	\$0.77	
TC 30%	\$411			1	2	2	1,075	\$411	\$77	\$334	\$0	\$0.31	\$334	\$334	\$334	\$334	\$0.31	\$0	\$823	\$0.77	
TC 50%	\$686			1	2	2	1,075	\$686	\$77	\$609	\$0	\$0.57	\$609	\$609	\$609	\$609	\$0.57	\$0	\$823	\$0.77	
TC 30%	\$475			2	3	2	1,251	\$475	\$95	\$380	\$0	\$0.30	\$380	\$760	\$760	\$380	\$0.30	\$0	\$475	\$0.38	
TC 50%	\$791			7	3	2	1,251	\$791	\$95	\$696	\$0	\$0.56	\$696	\$4,872	\$4,872	\$696	\$0.56	\$0	\$950	\$0.76	
TC 60%	\$950			25	3	2	1,251	\$950	\$95	\$855	\$0	\$0.68	\$855	\$21,375	\$21,375	\$855	\$0.68	\$0	\$950	\$0.76	
MR				4	3	2	1,251	\$0	\$95		NA	\$0.76	\$950	\$3,800	\$3,800	\$950	\$0.76	NA	\$950	\$0.76	
TC 30%	\$475			1	3	2	1,254	\$475	\$95	\$380	\$0	\$0.30	\$380	\$380	\$380	\$380	\$0.30	\$0	\$950	\$0.76	
TC 50%	\$791			1	3	2	1,254	\$791	\$95	\$696	\$0	\$0.56	\$696	\$696	\$696	\$696	\$0.56	\$0	\$950	\$0.76	
TOTALS/A	VERAGES:			72			84,236				\$0	\$0.64	\$743	\$53,516	\$53,516	\$743	\$0.64	\$0	\$880	\$0.75	

ANNUAL POTENTIAL GROSS RENT:	\$642,192	\$642,192	
------------------------------	-----------	-----------	--

# **STABILIZED PRO FORMA**

# Avanti at Emerald Point, McAllen, 9% HTC/MDL #19331

							STABILIZ	ED FIRST	YEAR PR	RO FORM	4					
		COMPA	RABLES			API	PLICANT		Prior	· UW		TDHC	A		VARI	ANCE
	Datab	ase	Area Comps		% EGI	Per SF	Per Unit	Amount	Applicant	TDHCA	Amount	Per Unit	Per SF	% EGI	%	\$
POTENTIAL GROSS RENT				•		\$0.64	\$743	\$642,192	\$591,048	\$591,048	\$642,192	\$743	\$0.64		0.0%	\$0
App Fees, Deposit Forfeitures, Misc.							\$20.00	\$17,280	17,280							
Total Secondary Income							\$20.00			17,280	\$17,280	\$20.00			0.0%	\$0
POTENTIAL GROSS INCOME								\$659,472	\$608,328	\$608,328	\$659,472				0.0%	\$0
Vacancy & Collection Loss							7.5% PGI	(49,460)	(45,625)	(45,625)	(49,460)	7.5% PGI			0.0%	-
EFFECTIVE GROSS INCOME								\$610,012	\$562,703	\$562,703	\$610,012				0.0%	\$0
		1														
General & Administrative	\$31,835	\$442/Unit	\$18,621	\$259	3.64%	\$0.26	\$308	\$22,200	\$22,200	\$22,200	\$22,200	\$308	\$0.26	3.64%	0.0%	-
Management	\$52,116	7.7% EGI	\$27,388	\$380	5.00%	\$0.36	\$424	\$30,501	\$28,127	\$28,135	\$30,501	\$424	\$0.36	5.00%	0.0%	0
Payroll & Payroll Tax	\$86,907	\$1,207/Unit	\$71,913	\$999	14.13%	\$1.02	\$1,197	\$86,200	\$86,200	\$86,907	\$86,907	\$1,207	\$1.03	14.25%	-0.8%	(707)
Repairs & Maintenance	\$45,048	\$626/Unit	\$51,519	\$716	6.02%	\$0.44	\$510	\$36,700	\$36,700	\$43,200	\$43,200	\$600	\$0.51	7.08%	-15.0%	(6,500)
Electric/Gas	\$15,686	\$218/Unit	\$13,727	\$191	2.31%	\$0.17	\$196	\$14,100	\$14,100	\$13,727	\$13,727	\$191	\$0.16	2.25%	2.7%	373
Water, Sewer, & Trash	\$34,693	\$482/Unit	\$44,945	\$624	5.93%	\$0.43	\$502	\$36,150	\$36,150	\$44,945	\$44,945	\$624	\$0.53	7.37%	-19.6%	(8,795)
Property Insurance	\$27,004	\$0.32 /sf	\$22,536	\$313	3.25%	\$0.24	\$275	\$19,800	\$19,800	\$19,800	\$19,800	\$275	\$0.24	3.25%	0.0%	-
Property Tax (@ 100%) 2.7607	\$45,164	\$627/Unit	\$33,167	\$461	6.49%	\$0.47	\$550	\$39,600	\$39,600	\$33,167	\$33,167	\$461	\$0.39	5.44%	19.4%	6,433
Reserve for Replacements					2.95%	\$0.21	\$250	\$18,000	\$18,000	\$18,000	\$18,000	\$250	\$0.21	2.95%	0.0%	-
Supportive Services					1.65%	\$0.12	\$140	\$10,048	\$10,048	\$10,048	\$10,048	\$140	\$0.12	1.65%	0.0%	-
TDHCA Compliance fees (\$40/HTC unit)					0.43%	\$0.03	\$36	\$2,600	\$2,600	\$2,600	\$2,600	\$36	\$0.03	0.43%	0.0%	-
TOTAL EXPENSES					51.79%	\$3.75	\$4,387	\$ 315,899	\$313,525	\$322,729	\$325,094	\$4,515	\$3.86	53.29%	-2.8% \$	(9,195)
NET OPERATING INCOME ("NOI")					48.21%	\$3.49	\$4,085	\$294,112	\$249,178	\$239,975	\$284,918	\$3,957	\$3.38	46.71%	3.2% \$	9,195
CONTROLLABLE EXPENSES							\$2,713/Unit					\$2,930/Unit				

# CAPITALIZATION / TOTAL DEVELOPMENT BUDGET / ITEMIZED BASIS

Avanti at Emerald Point, McAllen, 9% HTC/MDL #19331

			DEBT / GRANT SOURCES														
			APF	PLICANT'S PR	OPOSED DE	BT/GRANT S	TRUCTURE				AS UNDERWRITTEN DEBT/GRANT STRUCTURE						
		Cumulat	ive DCR	Prior Underwriting Cum											mulative		
DEBT (Must Pay)	Fee	UW	Арр	Pmt	Rate	Amort	Term	Principal	Applicant	TDHCA	Principal	Term	Amort	Rate	Pmt	DCR	LTC
Citi Community Capital		1.36	1.40	209,654	4.64%	35	15	\$3,625,000	\$3,423,565	\$3,423,565	\$3,625,000	15	35	4.64%	\$209,654	1.40	19.9%
Adjustment to Debt Per §10.302(c)(2)											\$130,000	15	35	4.64%	\$7,519	1.35	0.7%
CASH FLOW DEBT / GRANTS																	
City of McAllen		1.36	1.40		0.00%	0	0	\$500	\$500	\$500	\$500	0	0	0.00%		1.35	0.0%
						AL DEBT / GRA	ANT SOURCES	\$3,625,500	\$3,424,065	\$3,424,065	\$3,755,500		TOTAL D	EBT SERVICE	\$217,173	1.35	20.6%

NET CASH FLOW

\$75,264 \$84,458

						EQUITY	SOURCES						EQUITY SOURCES													
	APPLICANT	'S PROPOSED	EQUITY STRU	JCTURE				AS UNDERWRITTEN EQUITY STRUCTURE																		
				Credit		Prior Und	erwriting		Credit			Annual Credits		,												
EQUITY / DEFERRED FEES	DESCRIPTION	% Cost	Annual Credit	Price	Amount	Applicant TDHCA		Amount	Price	Annual Credit	% Cost	per Unit	Allocation Method													
RBC Capital Markets	LIHTC Equity	75.2%	\$1,574,990	0.87	\$13,701,043	\$13,648,635	\$13,648,635	\$13,701,043	\$0.87	\$1,574,990	75.2%	\$21,875	Applican	nt Request												
Avanti at Jackson Development, LLC	Deferred Developer Fees	4.9%	4.9% (43% Deferred)		\$893,673	\$719,921	\$719,920	\$763,672	(2 (37% Deferred)		4.2% Total Developer Fee:		\$2,078,000													
Additional (Excess) Funds Req'd	·	0.0%	)				\$0	\$0			0.0%															
TOTAL EQUITY SOURCES		80.1%			\$14,594,716	\$14,368,556	\$14,368,555	\$14,464,715			79.4%															
TOTAL CAPITALIZATION			\$18,220,216	\$17,792,621	\$17 792 620	\$18,220,215			15-Yr	Cash Flow after De	eferred Fee	\$692,354														

\$76,939 NET CASH FLOW

\$294,112

APPLICANT NET OPERATING INCOME

						DEVELOPM	<b>IENT COST</b>	/ ITEMIZEI	D BASIS					
		APPLICAN	NT COST / BA	SIS ITEMS					TDHCA	COST / BASI	SITEMS		COST VA	RIANCE
	Eligible	Basis				Prior Underwriting					Eligible Basis			,
	Acquisition	New Const. Rehab		Total Costs		Applicant	TDHCA		Total Costs		New Const. Rehab	Acquisition	%	\$
Land Acquisition				\$16,779 / Unit	\$1,208,095	\$1,037,012	\$1,037,012	\$1,208,095	\$16,779 / Unit				0.0%	\$0
Closing costs & acq. legal fees						\$31,110	\$31,110							\$0
Off-Sites				\$694 / Unit	\$50,000	\$50,000	\$50,000	\$50,000	\$694 / Unit				0.0%	\$0
Site Work		\$1,313,402		\$19,362 / Unit	\$1,394,034	\$820,289	\$820,289	\$1,394,034	\$19,362 / Unit		\$1,313,402		0.0%	\$0
Site Amenities		\$903,321		\$12,650 / Unit	\$910,787	\$424,116	\$424,116	\$910,787	\$12,650 / Unit		\$903,321		0.0%	(\$0)
Building Cost		\$6,890,552	\$87.10 /sf	\$101,908/Unit	\$7,337,347	\$8,141,563	\$7,663,003	\$7,337,861	\$101,915/Unit	\$87.11 /sf	\$6,890,552		0.0%	(\$514)
Contingency		\$230,182	2.53%	2.50%	\$242,304	\$518,978	\$627,019	\$242,304	2.50%	2.53%	\$230,182		0.0%	\$0
Contractor Fees		\$1,321,243	14.15%	14.00%	\$1,390,825	\$1,393,693	\$1,341,820	\$1,390,825	14.00%	14.00%	\$1,307,244		0.0%	\$0
Soft Costs	0	\$1,584,792		\$23,402 / Unit	\$1,684,947	\$1,689,760	\$1,689,760	\$1,684,947	\$23,402 / Unit		\$1,584,792	\$0	0.0%	\$0
Financing	0	\$1,013,128		\$23,071 / Unit	\$1,661,099	\$1,346,663	\$1,346,663	\$1,661,099	\$23,071 / Unit		\$1,013,128	\$0	0.0%	\$0
Developer Fee	\$0	\$1,867,000	14.08%	15.00%	\$2,078,000	\$2,079,000	\$2,023,705	\$2,076,023	15.00%	14.10%	\$1,867,000	\$0	0.1%	\$1,977
Reserves				6 Months	\$262,777	\$260,437	\$260,437	\$262,777	6 Months				0.0%	\$0
TOTAL HOUSING DEVELOPMENT COST (UNADJUSTED BASIS)	\$0	\$15,123,620		\$253,059 / Unit	\$18,220,215	\$17,792,621	\$17,314,933	\$18,218,752	\$253,038 / Unit		\$15,109,621	\$0	0.0%	\$1,463
Acquisition Cost	\$0				\$0	\$0								
Contingency		\$0			\$0	\$0								
Contractor's Fee		(\$13,999)			\$0	(\$1)								
Financing Cost		\$0												
Developer Fee	\$0	\$0			\$0	\$0								
Reserves					\$0	\$0								
ADJUSTED BASIS / COST	\$0	\$15,109,621		\$253,059/unit	\$18,220,215	\$17,792,620		\$18,218,752	\$253,038/unit		\$15,109,621	\$0	0.0%	\$1,463
TOTAL HOUSING DEVELOPMEN	IT COSTS (Annli	cant's Uses are	within 5% of TD	HCA Estimate)		\$18,220	).215							

# CAPITALIZATION / DEVELOPMENT COST BUDGET / ITEMIZED BASIS ITEMS

Avanti at Emerald Point, McAllen, 9% HTC/MDL #19331

		CREDIT CALCUL	ATION ON QUALIFIED	BASIS		
	A	pplicant	TDI	HCA		
	Acquisition	Construction Rehabilitation	Acquisition	Construction Rehabilitation		
ADJUSTED BASIS	\$0	\$15,109,621	\$0	\$15,109,621		
Deduction of Federal Grants	\$0	\$0	\$0	\$0		
TOTAL ELIGIBLE BASIS	\$0	\$15,109,621	\$0	\$15,109,621		
High Cost Area Adjustment		130%		130%		
TOTAL ADJUSTED BASIS	\$0	\$19,642,507	\$0	\$19,642,507		
Applicable Fraction	90.26%	90.26%	90.26%	90.26%		
TOTAL QUALIFIED BASIS	\$0	\$17,728,531	\$0	\$17,728,531		
Applicable Percentage	3.42%	9.00%	3.42%	9.00%		
ANNUAL CREDIT ON BASIS	\$0	\$1,595,568	\$0	\$1,595,568		
CREDITS ON QUALIFIED BASIS	\$1	1,595,568	\$1,595,568			

	ANNUAL CR	EDIT CALCULATION	FINAL ANNUAL LIHTC ALLOCATION				
	BASED ON	APPLICANT BASIS	Credit Price	\$0.8699	Variance to Request		
Method	Annual Credits	Proceeds	Credit Allocation		Credits	Proceeds	
Eligible Basis	\$1,595,568	\$13,880,052					
Needed to Fill Gap	\$1,662,777	\$14,464,715					
Applicant Request	\$1,574,990	\$13,701,043	\$1,574,990		<b>\$0</b>	\$0	

# **Long-Term Pro Forma**

# Avanti at Emerald Point, McAllen, 9% HTC/MDL #19331

	Growth											
	Rate	Year 1	Year 2	Year 3	Year 4	Year 5	Year 10	Year 15	Year 20	Year 25	Year 30	Year 35
EFFECTIVE GROSS INCOME	2.00%	\$610,012	\$622,212	\$634,656	\$647,349	\$660,296	\$729,020	\$804,897	\$888,672	\$981,165	\$1,083,286	\$1,196,035
TOTAL EXPENSES	3.00%	\$315,899	\$325,071	\$334,512	\$344,230	\$354,234	\$408,832	\$471,936	\$544,882	\$629,215	\$726,725	\$839,484
NET OPERATING INCOME ("NO	OI")	\$294,112	\$297,141	\$300,144	\$303,119	\$306,063	\$320,189	\$332,961	\$343,790	\$351,950	\$356,561	\$356,551
EXPENSE/INCOME RATIO		51.8%	52.2%	52.7%	53.2%	53.6%	56.1%	58.6%	61.3%	64.1%	67.1%	70.2%
MUST -PAY DEBT SERVICE												
TOTAL DEBT SERVICE		\$217,173	\$217,173	\$217,173	\$217,173	\$217,173	\$217,173	\$217,173	\$217,173	\$217,173	\$217,173	\$217,173
DEBT COVERAGE RATIO		1.35	1.37	1.38	1.40	1.41	1.47	1.53	1.58	1.62	1.64	1.64
ANNUAL CASH FLOW		\$76,939	\$79,968	\$82,971	\$85,946	\$88,890	\$103,016	\$115,788	\$126,617	\$134,777	\$139,388	\$139,378
Deferred Developer Fee Balance		\$686,733	\$606,765	\$523,794	\$437,848	\$348,959	\$0	\$0	\$0	\$0	\$0	\$0
<b>CUMULATIVE NET CASH FLOW</b>	V	\$0	\$0	\$0	\$0	\$0	\$138,306	\$692,354	\$1,304,693	\$1,963,490	\$2,652,828	\$3,351,828

## **BOARD ACTION REQUEST**

#### ASSET MANAGEMENT DIVISION

# **NOVEMBER 10, 2022**

Presentation, discussion, and possible action regarding a Material Amendment to the Housing Tax Credit Application for Fiji Lofts (HTC #21608)

## **RECOMMENDED ACTION**

**WHEREAS,** Fiji Lofts (the Development) received an award of 4% Housing Tax Credits (HTCs) and private activity bonds for the new construction of 174 multifamily units in Dallas, Dallas County;

**WHEREAS,** SDC Corinth III, LP (the Development Owner or Owner) requests approval for a material amendment to the Application for an increase to the number of units from 174 to 204;

WHEREAS, Board approval is required for a modification of the number of units or bedroom mix of units, a significant modification of the architectural design of the Development, and for a modification of the residential density of at least 5%, as directed in Tex. Gov't Code §2306.6712(d)(2), (5), and (6) and 10 TAC §10.405(a)(4)(B), (D), and (E), and the Owner has complied with the amendment requirements therein;

**WHEREAS,** Board approval of this amendment does not constitute a waiver of any of the rules or statutes applicable to the 2021 HTC Application, including but not limited to the accessibility requirements stated in Chapter 1, Subchapter B; and

**WHEREAS**, the requested changes do not negatively affect the Development, impact the viability of the transaction, impact the scoring of the Application, or change the amount of the tax credits awarded prior to cost certification;

# NOW, therefore, it is hereby

**RESOLVED**, that the requested amendment for Fiji Lofts is approved as presented at this meeting, and the Executive Director and his designees are each hereby authorized, directed, and empowered to take all necessary action to effectuate the foregoing; and

**FURTHER RESOLVED,** that following staff's review of the cost certification, if the amount of tax credits determined to be necessary as required by §42(m)(2)(D) exceeds 120% of the amount of tax credits reflected in the Determination Notice, an increase not to exceed 120% of the HTC amount estimated in the underwriting

analysis for this amendment is hereby approved under 10 TAC §10.401(d), and will require no further Board action but will require the Owner to pay the fee under 10 TAC §11.901(8).

# **BACKGROUND**

Fiji Lofts received a 4% HTC award and private activity bonds in 2021 to construct 174 affordable units in Dallas, Dallas County. In a letter dated September 26, 2022, Joseph Agumadu, representative for the Owner, requested approval for an increase to the total number of units from 174 to 204. As originally proposed, the Development would have two buildings with four floors each, and this proposed amendment is to add a fifth floor to one of the buildings, adding nine one-bedroom units and 21 two-bedroom units, which will increase the number of one-bedroom units from 82 to 91 and increase the number of two-bedroom units from 89 to 110. The Development will continue to have three efficiency units. All of the units will be designated as serving 60% Area Median Income households.

The increase in the number of units results in a 17.24% increase in the residential density, which will increase from 76.99 units per acre to 90.27 units per acre. This change in the number of units will result in an increase in net rentable area from 136,869 square feet at Application to 161,333 square feet, which is an increase of 17.87% or 24,464 square feet.

The common area is also being increased from 30,537 square feet in the original Application to 30,987 as indicated in the amendment request. The increase of the common area of 1.47% does not require Board approval.

The Owner explained that the Development had an initial design for 204 units in the Application submitted to the Department in June 2021. However, during the permitting process with the City of Dallas, there was a conflict between the planned development zoning regulation text and exhibit attached to that regulation that could not be resolved in time for the Development to move forward. As a result, the Development was scaled back to 174 units to address this conflict in a timely manner within the expiration deadline for the Development's private activity tax-exempt bond reservation. Since financial closing in December 2021, the City of Dallas has approved a revision of the relevant exhibit to allow the Development to include these additional 30 units. The Owner indicates that they have received all required approvals and permits from the City of Dallas.

The Owner provided updated financial information that has been analyzed by the Real Estate Analysis (REA) Division. REA's analysis of the updated financial information indicates that the Development is still feasible. The currently estimated development costs support an annual HTC amount of \$2,370,797, which is 13.9% greater than the amount in the Determination Notice, \$2,080,856, and could be approved administratively at cost certification. The final costs will be confirmed at cost certification, and any credit increase fee will be paid at that time.

Staff has determined that the proposed changes noted above would not have impacted the selection of the Application for an award.

Staff recommends approval of the amendment request as presented herein. Staff further recommends approval to administratively approve at cost certification an HTC increase of up to 20% from the HTC amount estimated in the underwriting analysis for this amendment, subject to the payment of the applicable fee under 10 TAC §11.901(8) and staff review and approval of the final cost certification.



# Real Estate Analysis Division October 25, 2022

	Add	lendum to Underwritin	g Report						
DHCA Application #:	21608	Program(s):	TDHCA Bond	ls/4% HTC					
		Fiji Lofts							
Address/Location: 301 S Corinth St. Rd.									
City:	Dallas	County:	Dallas	Zip:	75203				
		APPLICA	ATION HISTORY						
Report Date		PURPOSE							
10/25/22	Amendment	Request							
11/03/21	Original Under	writing Report							

# **ALLOCATION**

	Pre	Previous Allocation				RECOMMENDATION						
TDHCA Program	Amount	Rate	Amort	ort Term Amount Rate Amort		Amort	Term	Lien				
Private Activity Bonds	\$23,849,000				\$23,849,000							
LIHTC (4% Credit)	\$2,080,856				\$2,370,797							

# **CONDITIONS STATUS**

- Receipt and acceptance by Cost Certification:
  - a: Architect certification that a noise assessment was completed, and that all recommendations were implemented and the Development is compliant with HUD noise guidelines.
  - b: Certification that subsurface environmental investigation was performed as specified in the ESA, and if necessary, that any recommended mitigation measures were fully implemented.

Should any terms of the proposed capital structure change or if there are material changes to the overall development plan or costs, the analysis must be re-evaluated and adjustment to the credit allocation and/or terms of other TDHCA funds may be warranted.

# **SET-ASIDES**

TDHCA SET-ASIDES for HTC LURA							
Income Limit Rent Limit Number of Units							
60% of AMI	60% of AMI	204					

#### **ANALYSIS**

Fiji Lofts received an award of 4% Housing Tax Credits (HTC) for the new construction of 174 multifamily LIHTC units in November 2021. The project's initial design included 204 units, but due to zoning issues that were slow to resolve, the project was scaled back to 174 units to address the conflict in a timely manner within the expiration deadline for the Project's private activity tax-exempt bond reservation. The City of Dallas has since approved and permitted a revision to allow the Project include the additional 30 units as originally designed. Applicant has submitted an amendment request to add 30 additional units to the development increasing the number of units from 174 to 204.

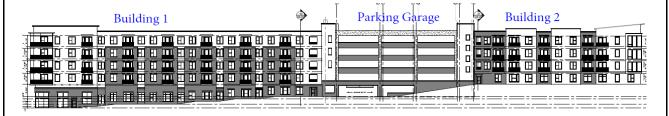
The Project is currently comprised of two buildings with four floors each. The amendment will add a 5th floor to Building 1 where the 30 additional units will be. The additional 30 units will be comprised of nine (9) 1BR and twenty-one (21) 2BR units. The additional units will be rent restricted at 60% AMI. With this amendment, the revised unit mix for the project will be three (3) studio units (1.5%), ninety-one (91) 1BR units (44.6%), and one-hundred & ten (110) 2BR units (53.9%). The Net Rentable Square Footage has increased 17.9% from 136,869 to 161,333.

The common space increased 1.5% from 30,537 to 30,987. The required number of parking spaces increased to 275, but the development will now have 310 free parking garage spaces (1.5/unit). In addition, there are 58 on-street parking spaces for a grand total of 368 (1.8/unit).

#### **Original Building Elevation:**



#### **Revised Building Elevation:**



The elevation update from the original plan shows an additional floor on Building 1 going from four to five stories.

# Operating Pro Forma

Rents have been updated to the 2022 program rents. All units are still restricted at 60% of AMI.

With the proposed changes, the project still remains feasible with a projected 1.15 DCR and projected 15 year cash flow of \$5M after repayment of the deferred developer fee in year 6.

#### **Development Cost**

By utilizing the third party contractor's schedule of values, TDHCA's underwritten development cost was consistent with Applicant.

Total Development Costs increased by \$6,590,391.

Building costs increased by \$6,516,639. Per unit, the cost increased from \$95,796 (\$121.78/sf) to \$113,653 (\$143.71/sf).

Developer Fee was decreased by \$484,084.

# Sources of Funds

The Equity contribution increased from \$18.1M to \$19.7M and the credit price decreased from .87¢ to .83¢.

Permanent Debt increased by 31% from \$24M to \$30M, facilitated by an additional \$6M taxable supplemental loan from Community Bank.

Deferred Developer Fee decreased by 57% from the previously underwritten amount of \$3.9M to \$1.7M.

Underwriter now recommends an annual tax credit allocation of \$2,370,797 as requested by the Applicant.

Underwriter:	Robert Castillo
Manager of Real Estate Analysis:	Gregg Kazak
Director of Real Estate Analysis:	Jeanna Adams

# UNIT MIX/RENT SCHEDULE

LOCATION DATA							
CITY:	Dallas						
COUNTY:	Dallas						
Area Median Income	\$97,400						
PROGRAM REGION:	3						
PROGRAM RENT YEAR:	2022						

	UNIT DISTRIBUTION										
# Beds	# Units	% Total	Assisted	MDL							
Eff	3	1.5%	0	0							
1	91	44.6%	0	0							
2	110	53.9%	0	0							
3	-	0.0%	0	0							
4	•	0.0%	0	0							
5	•	0.0%	0	0							
TOTAL	204	100.0%	-	-							

Pro Forma ASSUMPTIONS	
Revenue Growth	2.00%
Expense Growth	3.00%
Basis Adjust	130%
Applicable Fraction	100.00%
APP % Acquisition	4.00%
APP % Construction	4.00%
Average Unit Size	791 sf

60%	Income	20%	30%	40%	50%	60%	70%	80%	MR	TOTAL
Average	# Units	-	-	-	-	204	-	-	-	204
Income	% Total	0.0%	0.0%	0.0%	0.0%	100.0%	0.0%	0.0%	0.0%	100.0%

									NTHLY F	RENT SC	HEDULE								
нто	С		UNIT	міх		APPLIC	ABLE PRO	OGRAM	ı		CANT'S MA RENT	s	TDHCA	PRO FOR	MA RE	NTS	MA	RKET RE	NTS
Туре	Gross Rent	# Units	# Beds	# Baths	NRA	Gross Rent	Utility Allow	Max Net Program Rent	Delta to Max	Rent psf	Net Rent per Unit	Total Monthly Rent	Total Monthly Rent	Rent per Unit	Rent psf	Delta to Max	Under	written	Mrkt Analyst
TC 60%	\$1,023	3	0	1	513	\$1,023	\$44	\$979	\$0	\$1.91	\$979	\$2,937	\$2,937	\$979	\$2	\$0	\$1,072	\$2.09	\$1,072
TC 60%	\$1,096	3	1	1	648	\$1,096	\$51	\$1,045	\$0	\$1.61	\$1,045	\$3,135	\$3,135	\$1,045	\$2	\$0	\$1,145	\$1.77	\$1,145
TC 60%	\$1,096	1	1	1	658	\$1,096	\$51	\$1,045	\$0	\$1.59	\$1,045	\$1,045	\$1,045	\$1,045	\$1.59	\$0	\$1,151	\$1.75	\$1,151
TC 60%	\$1,096	20	1	1	660	\$1,096	\$51	\$1,045	\$0	\$1.58	\$1,045	\$20,900	\$20,900	\$1,045	\$1.58	\$0	\$1,156	\$1.75	\$1,156
TC 60%	\$1,096	8	1	1	660	\$1,096	\$51	\$1,045	\$0	\$1.58	\$1,045	\$8,360	\$8,360	\$1,045	\$1.58	\$0	\$1,156	\$1.75	\$1,156
TC 60%	\$1,096	9	1	1	665	\$1,096	\$51	\$1,045	\$0	\$1.57	\$1,045	\$9,405	\$9,405	\$1,045	\$1.57	\$0	\$1,165	\$1.75	\$1,165
TC 60%	\$1,096	8	1	1	668	\$1,096	\$51	\$1,045	\$0	\$1.56	\$1,045	\$8,360	\$8,360	\$1,045	\$1.56	\$0	\$1,168	\$1.75	\$1,168
TC 60%	\$1,096	17	1	1	672	\$1,096	\$51	\$1,045	\$0	\$1.56	\$1,045	\$17,765	\$17,765	\$1,045	\$1.56	\$0	\$1,174	\$1.75	\$1,174
TC 60%	\$1,096	1	1	1	672	\$1,096	\$51	\$1,045	\$0	\$1.56	\$1,045	\$1,045	\$1,045	\$1,045	\$1.56	\$0	\$1,174	\$1.75	\$1,174
TC 60%	\$1,096	8	1	1	687	\$1,096	\$51	\$1,045	\$0	\$1.52	\$1,045	\$8,360	\$8,360	\$1,045	\$1.52	\$0	\$1,195	\$1.74	\$1,195
TC 60%	\$1,096	8	1	1	693	\$1,096	\$51	\$1,045	\$0	\$1.51	\$1,045	\$8,360	\$8,360	\$1,045	\$1.51	\$0	\$1,214	\$1.75	\$1,214
TC 60%	\$1,096	4	1	1	770	\$1,096	\$51	\$1,045	\$0	\$1.36	\$1,045	\$4,180	\$4,180	\$1,045	\$1.36	\$0	\$1,294	\$1.68	\$1,294
TC 60%	\$1,096	4	1	1	861	\$1,096	\$51	\$1,045	\$0	\$1.21	\$1,045	\$4,180	\$4,180	\$1,045	\$1.21	\$0	\$1,375	\$1.60	\$1,375
TC 60%	\$1,315	8	2	2	855	\$1,315	\$66	\$1,249	\$0	\$1.46	\$1,249	\$9,992	\$9,992	\$1,249	\$1.46	\$0	\$1,488	\$1.74	\$1,488
TC 60%	\$1,315	4	2	2	857	\$1,315	\$66	\$1,249	\$0	\$1.46	\$1,249	\$4,996	\$4,996	\$1,249	\$1.46	\$0	\$1,491	\$1.74	\$1,491
TC 60%	\$1,315	3	2	2	857	\$1,315	\$66	\$1,249	\$0	\$1.46	\$1,249	\$3,747	\$3,747	\$1,249	\$1.46	\$0	\$1,491	\$1.74	\$1,491
TC 60%	\$1,315	4	2	2	861	\$1,315	\$66	\$1,249	\$0	\$1.45	\$1,249	\$4,996	\$4,996	\$1,249	\$1.45	\$0	\$1,497	\$1.74	\$1,497
TC 60%	\$1,315	8	2	2	873	\$1,315	\$66	\$1,249	\$0	\$1.43	\$1,249	\$9,992	\$9,992	\$1,249	\$1.43	\$0	\$1,526	\$1.75	\$1,526
TC 60%	\$1,315	33	2	2	875	\$1,315	\$66	\$1,249	\$0	\$1.43	\$1,249	\$41,217	\$41,217	\$1,249	\$1.43	\$0	\$1,526	\$1.74	\$1,526
TC 60%	\$1,315	22	2	2	875	\$1,315	\$66	\$1,249	\$0	\$1.43	\$1,249	\$27,478	\$27,478	\$1,249	\$1.43	\$0	\$1,541	\$1.76	\$1,541
TC 60%	\$1,315	3	2	2	875	\$1,315	\$66	\$1,249	\$0	\$1.43	\$1,249	\$3,747	\$3,747	\$1,249	\$1.43	\$0	\$1,541	\$1.76	\$1,541
TC 60%	\$1,315	13	2	2	882	\$1,315	\$66	\$1,249	\$0	\$1.42	\$1,249	\$16,237	\$16,237	\$1,249	\$1.42	\$0	\$1,541	\$1.75	\$1,541
TC 60%	\$1,315	2	2	2	1,008	\$1,315	\$66	\$1,249	\$0	\$1.24	\$1,249	\$2,498	\$2,498	\$1,249	\$1.24	\$0	\$1,546	\$1.53	\$1,546
TC 60%	\$1,315	4	2	2	1,008	\$1,315	\$66	\$1,249	\$0	\$1.24	\$1,249	\$4,996	\$4,996	\$1,249	\$1.24	\$0	\$1,546	\$1.53	\$1,546
TC 60%	\$1,315	6	2	2	1,032	\$1,315	\$66	\$1,249	\$0	\$1.21	\$1,249	\$7,494	\$7,494	\$1,249	\$1.21	\$0	\$1,582	\$1.53	\$1,582
TOTALS/AVE	RAGES:	204			161,333				\$0	\$1.46	\$1,154	\$235,422	\$235,422	\$1,154	\$1.46	\$0	\$1,369	\$1.73	\$1,369

ANNUAL POTENTIAL GROSS RENT:	\$2,825,064	\$2,825,064	

# STABILIZED PRO FORMA

		STABILIZED FIRST YEAR PRO FORMA														
		COMPA	RABLES			AP	PLICANT		PRIOR I	REPORT		TDHC	Α		VAR	RIANCE
	Datab	ase	Dallas Comps		% EGI	Per SF	Per Unit	Amount	Applicant	TDHCA	Amount	Per Unit	Per SF	% EGI	%	\$
POTENTIAL GROSS RENT						\$1.46	\$1,154	\$2,825,064	\$2,179,020	\$2,179,020	\$2,825,064	\$1,154	\$1.46		0.0%	\$0
Appl Fee, Pet, Laundry, Forfeited Dep							\$27.00	\$66,096	41,760				•	_		
Total Secondary Income							\$27.00			41,760	\$66,096	\$27.00			0.0%	\$0
POTENTIAL GROSS INCOME								\$2,891,160	\$2,220,780	\$2,220,780	\$2,891,160		_		0.0%	\$0
Vacancy & Collection Loss							7.5% PGI	(216,837)	(166,559)	(166,559)	(216,837)	7.5% PGI			0.0%	
EFFECTIVE GROSS INCOME								\$2,674,323	\$2,054,222	\$2,054,222	\$2,674,323		_		0.0%	\$0
General & Administrative	\$92,909	\$455/Unit	\$105,647	\$518	3.07%	\$0.51	\$402	\$82,000	\$56,900	\$75,718	\$92,909	\$455	\$0.58	3.47%	-11.7%	(10,909
Management	\$87,429	3.6% EGI	\$71,159	\$349	4.00%	\$0.66	\$525	\$107,000	\$82,500	\$82,169	\$106,973	\$524	\$0.66	4.00%	0.0%	27
Payroll & Payroll Tax	\$259,191	\$1,271/Unit	\$315,559	\$1,547	9.12%	\$1.51	\$1,196	\$244,000	\$213,000	\$213,000	\$259,191	\$1,271	\$1.61	9.69%	-5.9%	(15,191
Repairs & Maintenance	\$143,926	\$706/Unit	\$100,905	\$495	4.74%	\$0.79	\$621	\$126,730	\$63,300	\$113,100	\$132,600	\$650	\$0.82	4.96%	-4.4%	(5,870
Electric/Gas	\$38,573	\$189/Unit	\$30,113	\$148	1.06%	\$0.18	\$139	\$28,400	\$25,000	\$29,683	\$30,113	\$148	\$0.19	1.13%	-5.7%	(1,713
Water, Sewer, & Trash	\$151,251	\$741/Unit	\$138,773	\$680	4.88%	\$0.81	\$640	\$130,600	\$125,000	\$120,349	\$138,773	\$680	\$0.86	5.19%	-5.9%	(8,173
Property Insurance	\$90,675	\$0.56 /sf	\$47,509	\$233	3.05%	\$0.51	\$400	\$81,600	\$69,676	\$63,320	\$74,237	\$364	\$0.46	2.78%	9.9%	7,363
Property Tax (@ 0%) 2.7129	\$200,858	\$985/Unit	\$223,433	\$1,095	0.00%	\$0.00	\$0	\$0	\$0	\$0	\$0	\$0	\$0.00	0.00%	0.0%	_
Reserve for Replacements					1.91%	\$0.32	\$250	\$51,000	\$43,500	\$43,500	\$51,000	\$250	\$0.32	1.91%	0.0%	-
TDHCA Compliance fees (\$40/HTC unit)					0.31%	\$0.05	\$40	\$8,160	\$6,960	\$6,960	\$8,160	\$40	\$0.05	0.31%	0.0%	_
TDHCA Bond Compliance Fee					0.16%	\$0.03	\$21	\$4,350	\$4,350	\$4,350	\$5,100	\$25	\$0.03	0.19%	-14.7%	(750
Bond Trustee Fees					0.15%	\$0.02	\$20	\$4,000	\$4,000	\$4,000	\$4,000	\$20	\$0.02	0.15%	0.0%	-
Fire Safety					0.00%	\$0.00	\$0	\$0	\$3,500	\$3,500	\$0	\$0	\$0.00	0.00%	0.0%	
TOTAL EXPENSES					32.45%	\$5.38	\$4,254	\$867,840	\$697,686	\$759,648	\$903,056	\$4,427	\$5.60	33.77%	-3.9%	\$ (35,216
NET OPERATING INCOME ("NOI")					67.55%	\$11.20	\$8,855	\$1,806,483	\$1,356,536	\$1,294,573	\$1,771,267	\$8,683	\$10.98	66.23%	2.0%	\$ 35,216

CONTROLLABLE EXPENSES	\$2,999/Unit		\$3,204/Unit	
-----------------------	--------------	--	--------------	--

# CAPITALIZATION / TOTAL DEVELOPMENT BUDGET / ITEMIZED BASIS

									DEBT / GRA	NT SOURC	ES						
			APPLI	CANT'S PROF	S PROPOSED DEBT/GRANT STRUCTURE  AS UNDERWRITTEN DEBT/GRANT STRUCTURE												
		Cumulat	ive DCR		Prior Underwriting Prior Underwriting								Cui	mulative			
DEBT (Must Pay)	Fee	UW	Арр	Pmt	Rate	Amort	Term	Principal	Applicant	TDHCA	Principal	Term	Amort	Rate	Pmt	DCR	LTC
Community Bank of Texas	0.10%	1.53	1.56	1,158,849	3.65%	40	18	\$23,849,000	\$23,849,000	\$23,849,000	\$23,849,000	18	40	3.65%	\$1,158,408	1.56	46.6%
Adjustment to Debt Per §11.302(c)(2)	0.10%									(\$1,300,000)	\$0	18	40	3.65%		1.56	0.0%
Community Bank of Texas		1.13	1.15	\$411,491	6.37%	40	18	\$5,951,000			\$5,951,000	18	40	6.37%	\$411,491	1.15	11.6%
CASH FLOW DEBT / GRANTS																	
				\$1,570,340	TOTAL	DEBT / GRA	ANT SOURCES	\$29,800,000	\$23,849,000	\$22,549,000	\$29,800,000		TOTAL D	EBT SERVICE	\$1,569,898	1.15	58.2%
NET CASH FLOW		\$200,927	\$236,143								APPLICANT	NET OPERA	TING INCOME	\$1,806,483	\$236,585	NET CASI	1 FLOW

						EQUITY	SOURCES							
	APPLICANT'S F	APPLICANT'S PROPOSED EQUITY STRUCTURE							AS	UNDERWRIT	TEN EQUITY	STRUCTURE		
			Annual	Credit		Prior Und	erwriting		Credit			Annual Credits		
EQUITY / DEFERRED FEES	DESCRIPTION	% Cost	Credit	Price	Amount	Applicant	TDHCA	Amount	Price	Annual Credit	% Cost	per Unit	Allocation	Method
Affodable Housing Partners, Inc	LIHTC Equity	38.4%	\$2,370,797	\$0.83	\$19,673,684	\$18,591,143	\$18,099,831	\$19,673,684	\$0.83	\$2,370,797	38.4%	\$11,622	Applicant	Request
Sphinx Development Corporation	Deferred Developer Fees	3.3%	(35%	Deferred)	\$1,712,414	\$2,488,286	\$3,946,875	\$1,712,414	(35% □	Deferred)	3.3%	Total Develop	er Fee:	\$4,882,000
Additional (Excess) Funds Req'd		0.0%					\$0	\$0			0.0%			
TOTAL EQUITY SOURCES		41.8%			\$21,386,098	\$21,079,429	\$22,046,707	\$21,386,098			41.8%			
TOTAL CAPITALIZATION					\$51,186,098	\$44 928 429	\$44 505 707	\$51,186,098			15 Vr	Cash Flow after De	forred Egg:	\$5 019 382

						DEVELOP	MENT COS	ST / ITEMIZED BASIS						
		APPLICAN'	T COST / BA	ASIS ITEMS					TDHCA	COST / BASIS	SITEMS		COST V	ARIANCE
	Eligible	e Basis				Prior Und	erwriting				Eligible	Basis		
	Acquisition	New Const. Rehab		Total Costs	<b>.</b>	Applicant	TDHCA		Total Costs		New Const. Rehab	Acquisition	%	\$
Land Acquisition		•		\$8,529 / Unit	\$1,740,000	\$1,740,000	\$1,740,000	\$1,740,000	\$8,529 / Unit				0.0%	\$0
Building Acquisition	\$0			\$ / Unit	\$0	\$0	\$0	\$0	\$ / Unit			\$0	0.0%	\$0
Off-Sites		\$0		\$ / Unit	\$0	\$120,000	\$120,000	\$0	\$ / Unit				0.0%	\$0
Site Work		\$1,931,650		\$9,469 / Unit	\$1,931,650	\$2,268,000	\$2,268,000	\$1,831,650	\$8,979 / Unit		\$1,831,650		5.5%	\$100,000
Site Amenities		\$440,800		\$2,161 / Unit	\$440,800	\$375,000	\$375,000	\$410,800	\$2,014 / Unit		\$410,800		7.3%	\$30,000
Commercial Space	\$0 \$1,765 / U				\$360,000	\$250,000	\$250,000	\$360,000	\$1,765 / Unit				0.0%	\$0
Structured Parking	\$3,916,010 \$19,196 /					\$4,000,000	\$4,000,000	\$3,916,010	\$19,196 / Unit		\$3,916,010		0.0%	\$0
Building Cost	\$23,185,139 \$143.71 /sf \$113,653/0					\$16,668,500	\$17,674,867	\$23,315,139	\$114,290/Unit	\$144.52 /sf	\$23,315,139		-0.6%	(\$130,000)
Contingency		\$1,664,398	5.65%	5.58%	\$1,664,398	\$1,664,000	\$1,664,000	\$1,664,398	5.58%	5.65%	\$1,664,398		0.0%	\$0
Contractor Fees		\$3,454,357	11.09%	10.97%	\$3,454,357	\$3,580,000	\$3,580,000	\$3,454,357	10.97%	11.09%	\$3,454,357		0.0%	\$0
Soft Costs	\$0	\$3,216,703		\$16,601 / Unit	\$3,386,703	\$3,126,600	\$3,126,600	\$3,386,703	\$16,601 / Unit		\$3,216,703	\$0	0.0%	\$0
Financing	\$0	\$2,901,202		\$26,276 / Unit	\$5,360,228	\$4,767,010	\$4,767,010	\$5,360,228	\$26,276 / Unit		\$2,901,202	\$0	0.0%	\$0
Developer Fee	\$0	\$4,882,000	11.99%	11.89%	\$4,882,000	\$5,660,000	\$5,366,084	\$4,882,000	11.89%	11.99%	\$4,882,000	\$0	0.0%	\$0
Reserves				4 Months	\$864,813	\$709,319	\$709,319	\$864,813	4 Months				0.0%	\$0
TOTAL HOUSING DEVELOPMENT COST (UNADJUSTED BASIS)	\$0	\$45,592,259		\$250,912 / Unit	\$51,186,098	\$44,928,429	\$45,640,880	\$51,186,098	\$250,912 / Unit		\$45,592,259	\$0	0.0%	(\$0)
Acquisition Cost	\$0				\$0	\$0								
Contingency		\$0			\$0	(\$6,295)								
Contractor's Fee		\$0			\$0	(\$32,511)								
Financing Cost		\$0												
Developer Fee	\$0	\$0			\$0	(\$293,916)								
Reserves					\$0	\$0						-		
ADJUSTED BASIS / COST	ADJUSTED BASIS / COST \$0 \$45,592,259 \$250,912/unit				\$51,186,098	\$44,595,707	\$45,640,880	\$51,186,098	\$250,912/unit		\$45,592,259	\$0	0.0%	(\$0)
TOTAL HOUSING DEVELOPMENT	COSTS (Applica	nt's Uses are wi	thin 5% of TDI	HCA Estimate):		\$51,18	6,098							

# CAPITALIZATION / TOTAL DEVELOPMENT BUDGET / ITEMIZED BASIS

		CREDIT CALCULAT	ION ON QUALIFIED	BASIS			
	Арј	plicant	TC	HCA			
	Acquisition	Construction Rehabilitation	Acquisition	Construction			
ADJUSTED BASIS	\$0	\$45,592,259	\$0	\$45,592,259			
Deduction of Federal Grants	\$0	\$0	\$0	\$0			
TOTAL ELIGIBLE BASIS	\$0	\$45,592,259	\$0	\$45,592,259			
High Cost Area Adjustment		130%		130%			
TOTAL ADJUSTED BASIS	\$0	\$59,269,937	\$0	\$59,269,937			
Applicable Fraction	100.00%	100.00%	100%	100%			
TOTAL QUALIFIED BASIS	\$0	\$59,269,937	\$0	\$59,269,937			
Applicable Percentage	4.00%	4.00%	4.00%	4.00%			
ANNUAL CREDIT ON BASIS	0	\$2,370,797	\$0	\$2,370,797			
CREDITS ON QUALIFIED BASIS	\$2,3	370,797	\$2,370,797				

	ANNUAL CREDI	T CALCULATION BASED	FINAL	ANNUAL L	IHTC ALLOC	ATION
	ON API	PLICANT BASIS	Credit Price	\$0.8298	Variance t	o Request
Method	Annual Credits	Proceeds	Credit Allo	ocation	Credits	Proceeds
Eligible Basis	\$2,370,797	\$19,673,688				
Needed to Fill Gap	\$2,577,153	\$21,386,098				
Applicant Request	\$2,370,797	\$19,673,684	\$2,370,7	797	\$0	\$0

	50% Test	for Bond Fi	nancing for 4% Tax Credits		
Tax-Exempt Bond Amount	\$23,84	19,000	Percent Financed by	Applicant	TDHCA
	Applicant	TDHCA	Tax-Exempt Bonds	55.5%	55.5%
Land Cost	\$1,740,000	\$1,740,000	<u> </u>		
Depreciable Bldg Cost	\$41,240,259	\$41,240,259	amount aggregate basis car		\$4,717,741
Aggregate Basis for 50% Test	\$42,980,259	\$42,980,259	increase before 50% test fail	11.0%	11.0%

# **Long-Term Pro Forma**

				Fiji LO	its, Dalias, I	DHCA BUIL	15/4% HIC#	2 1000					
	Growth												
	Rate	Year 1	Year 2	Year 3	Year 4	Year 5	Year 10	Year 15	Year 20	Year 25	Year 30	Year 35	Year 40
EFFECTIVE GROSS INCOME	2.00%	\$2,674,323	\$2,727,809	\$2,782,366	\$2,838,013	\$2,894,773	\$3,196,064	\$3,528,712	\$3,895,984	\$4,301,481	\$4,749,182	\$5,243,481	\$5,789,227
TOTAL EXPENSES	3.00%	\$867,840	\$892,805	\$918,498	\$944,940	\$972,152	\$1,120,599	\$1,292,023	\$1,490,016	\$1,718,734	\$1,982,985	\$2,288,335	\$2,641,228
NET OPERATING INCOME ("NO	OI")	\$1,806,483	\$1,835,004	\$1,863,868	\$1,893,073	\$1,922,621	\$2,075,465	\$2,236,689	\$2,405,967	\$2,582,747	\$2,766,198	\$2,955,146	\$3,147,998
EXPENSE/INCOME RATIO		32.5%	32.7%	33.0%	33.3%	33.6%	35.1%	36.6%	38.2%	40.0%	41.8%	43.6%	45.6%
MUST -PAY DEBT SERVICE													
TOTAL DEBT SERVICE		\$1,569,898	\$1,569,630	\$1,569,351	\$1,569,062	\$1,568,763	\$1,567,090	\$1,565,082	\$1,562,674	\$1,559,783	\$1,556,316	\$1,552,154	\$1,547,162
DEBT COVERAGE RATIO		1.15	1.17	1.19	1.21	1.23	1.32	1.43	1.54	1.66	1.78	1.90	2.03
ANNUAL CASH FLOW		\$236,585	\$265,375	\$294,516	\$324,011	\$353,858	\$508,375	\$671,607	\$843,294	\$1,022,963	\$1,209,882	\$1,402,991	\$1,600,837
Deferred Developer Fee Balance	)	\$1,475,829	\$1,210,454	\$915,938	\$591,927	\$238,069	\$0	\$0	\$0	\$0	\$0	\$0	\$0
<b>CUMULATIVE NET CASH FLO</b>	N	\$0	\$0	\$0	\$0	\$0	\$1,991,258	\$5,019,382	\$8,889,172	\$13,641,582	\$19,314,441	\$25,940,962	\$33,547,908

# SDC Corinth III, LP

3030 LBJ Freeway, Suite 1350, Dallas, TX 75234 214-342-1400

September 26, 2022

Ms. Lucy Weber Asset Manager (Region 3) Texas Department of Housing and Community Affairs 221 E. 11th Street Austin, TX 78701

Re: MF #21608 – Fiji Lofts

**Application Amendment Request – Addition of 30 Units** 

Dear Ms. Weber,

We are requesting an amendment to application MF# 21608 for Fiji Lofts (the "Project"). This amendment will add 30 units to the Project and increase total number of units from 174 units to 204 units. The Project currently comprises of two buildings with 4 floors each. This amendment will add a 5<sup>th</sup> floor to Building 1. The intended 30 units will comprise of 9 1bdr and 21 2bdr units. All additional 30 units will be affordable units with rent restricted at 60% AMI. With this amendment, the revised unit mix for the Project will be 3 Studio, 91 Ibdr and 110 2bdr units.

The Project had an initial design for 204 units as shown in the application submitted to the Department in June 2021. During the permitting process with the City of Dallas, there was a minor technicality regarding a conflict between the planned development zoning regulation text and exhibit attached to that regulation that could not be resolved timeously. The Project was scaled back to 174 units to address this conflict in a timely manner within the expiration deadline for the Project's private activity tax-exempt bond reservation. Since financial closing back in December 2021, the City of Dallas has approved a revision of the relevant exhibit to allow the Project include these additional 30 units. We have received all required approvals and permits from the City of Dallas.

CommunityBank of Texas N. A. and Affordable Housing Partners, Inc. (*the existing lender and equity provider*) will provide financing for the added units through a taxable construction loan and increased tax credit equity proceeds. Details will be provided with updated finance exhibits and supporting documents.

This amendment helps optimize the design of the Project and, improves its long-term viability and sustainability. In addition, this provides much needed additional affordable housing units particularly in the Dallas/Fort Worth area in which housing is increasingly unaffordable. This

increase in affordable units is in line with the Department's objective to increase availability of high quality, adequate and affordable housing for residents of low and moderate income.

We look forward to your favorable consideration of our request and thank you for your time on this. Should you need any further information, please contact the undersigned at joseph@sdcus.com or 214-342-1400.

Sincerely,

Manager

Cc: Rosalio Banuelos

Texas Department of Housing and Community Affairs

rosalio.banuelos@tdhca.state.tx.us

Teresa Morales

Texas Department of Housing and Community Affairs

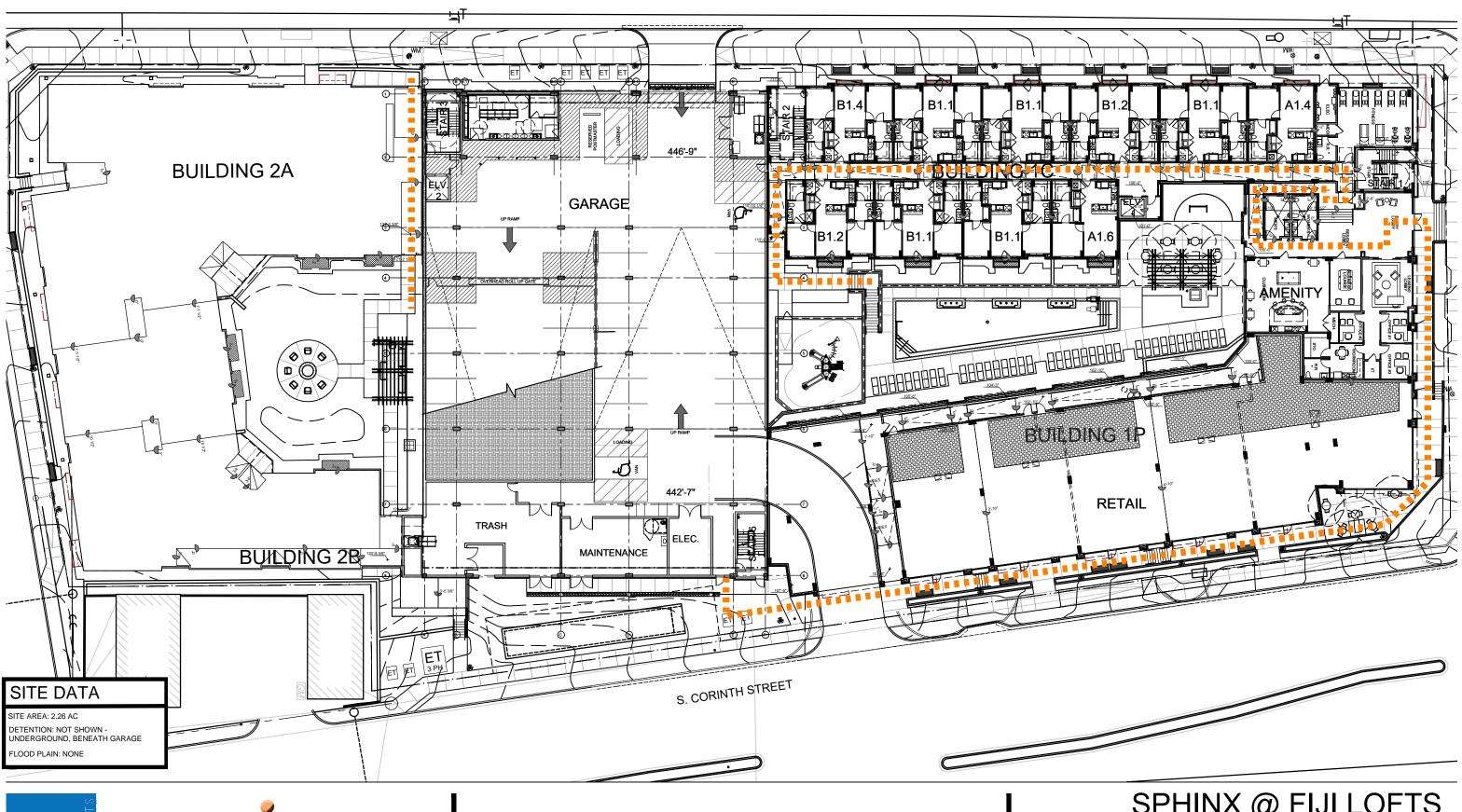
teresa.morales@tdhca.state.tx.us

John Shackelford Shackelford, Bowen, McKinley & Norton, LLP jshack@shackelford.law









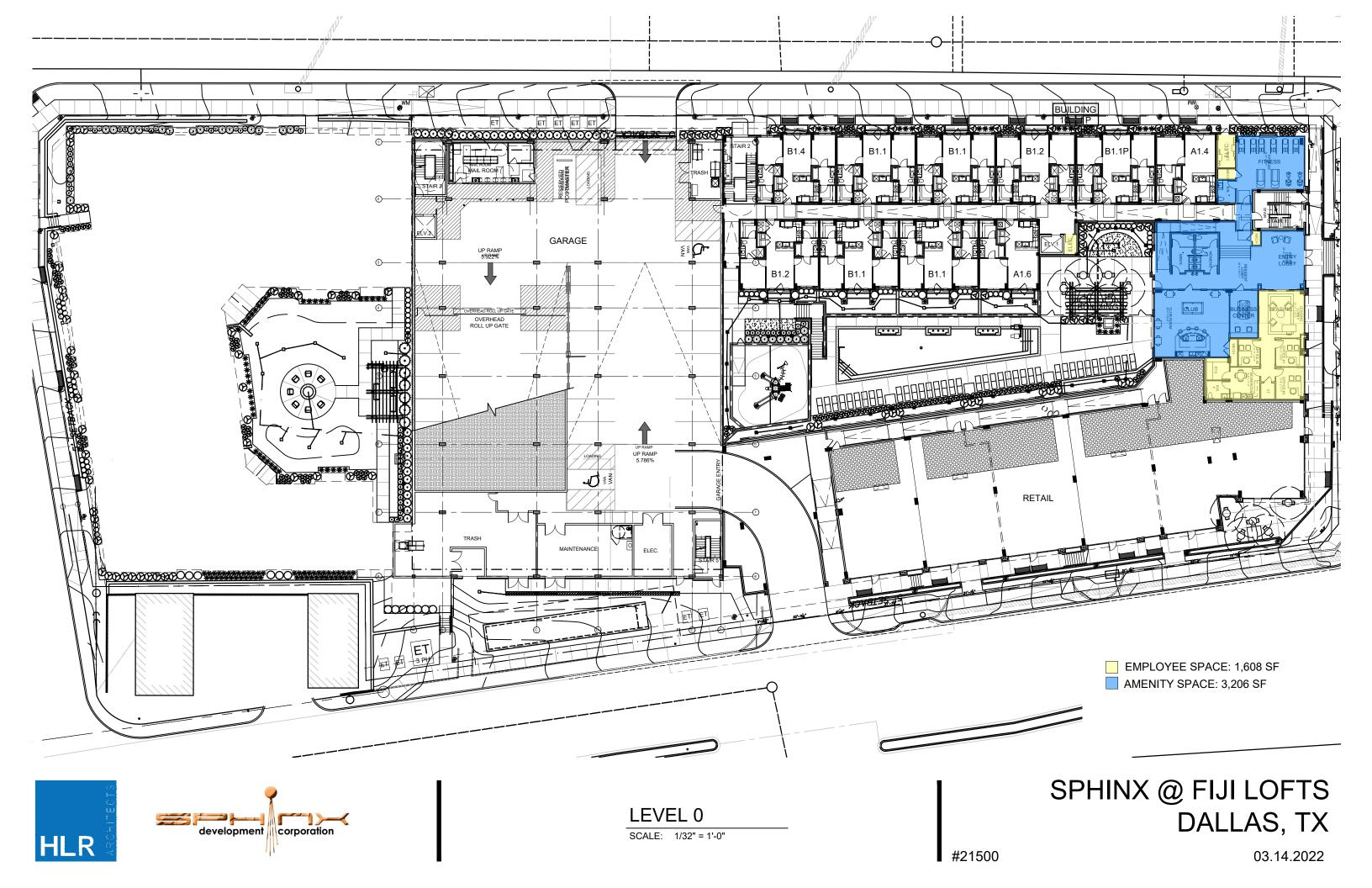


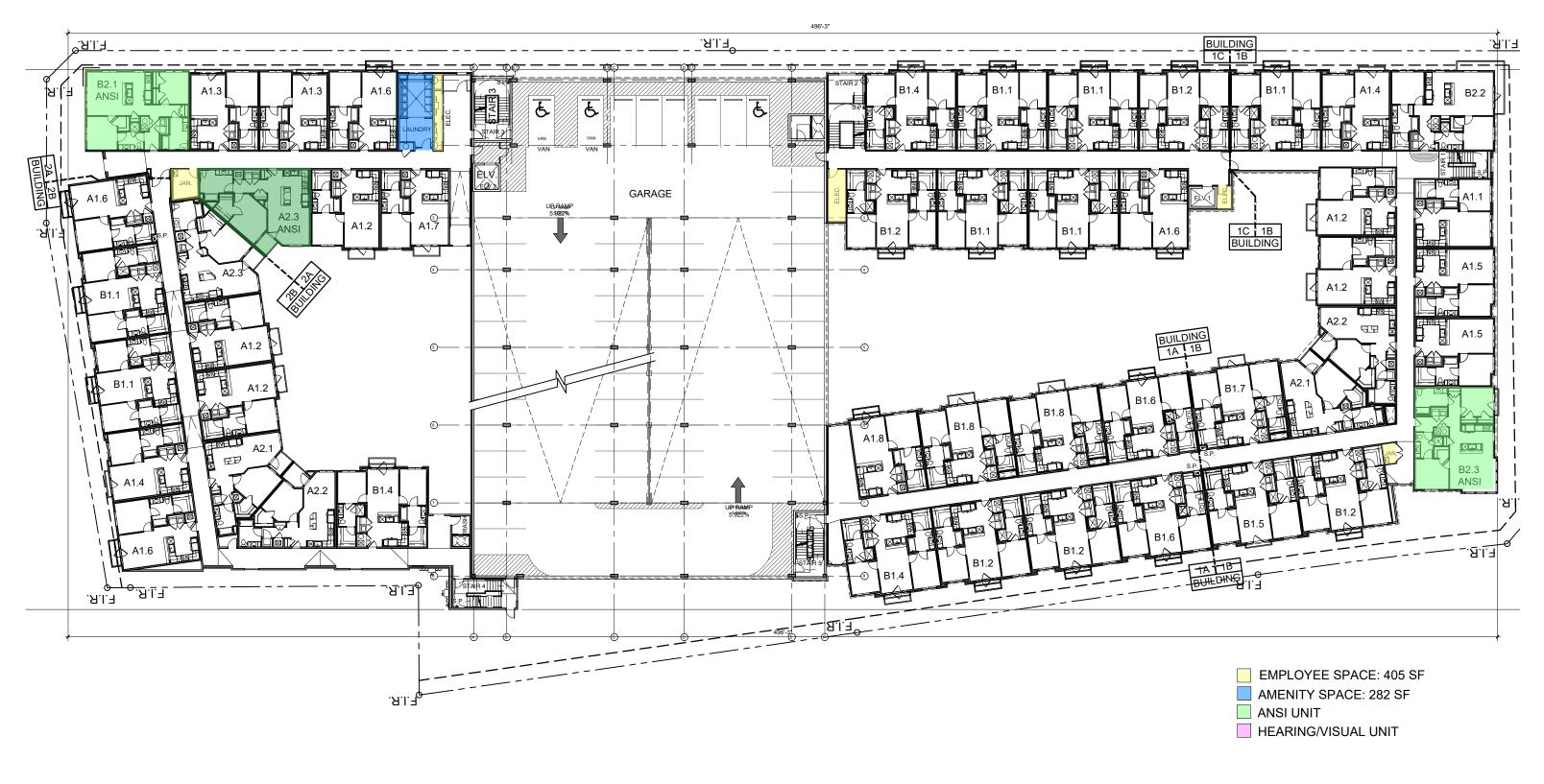


**SITE PLAN**SCALE: 1/32" = 1'-0"



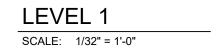
SPHINX @ FIJI LOFTS DALLAS, TX



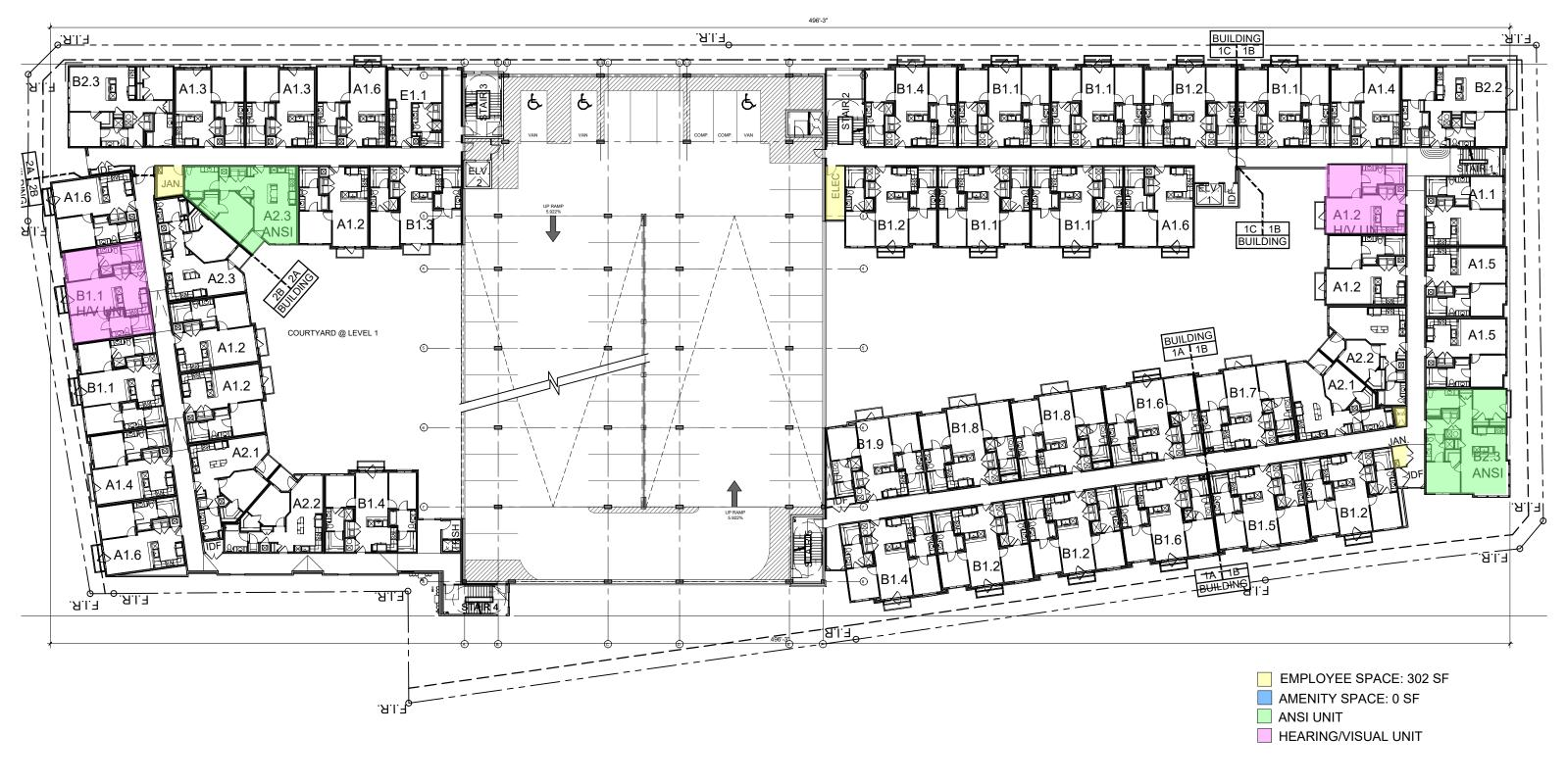








SPHINX @ FIJI LOFTS DALLAS, TX





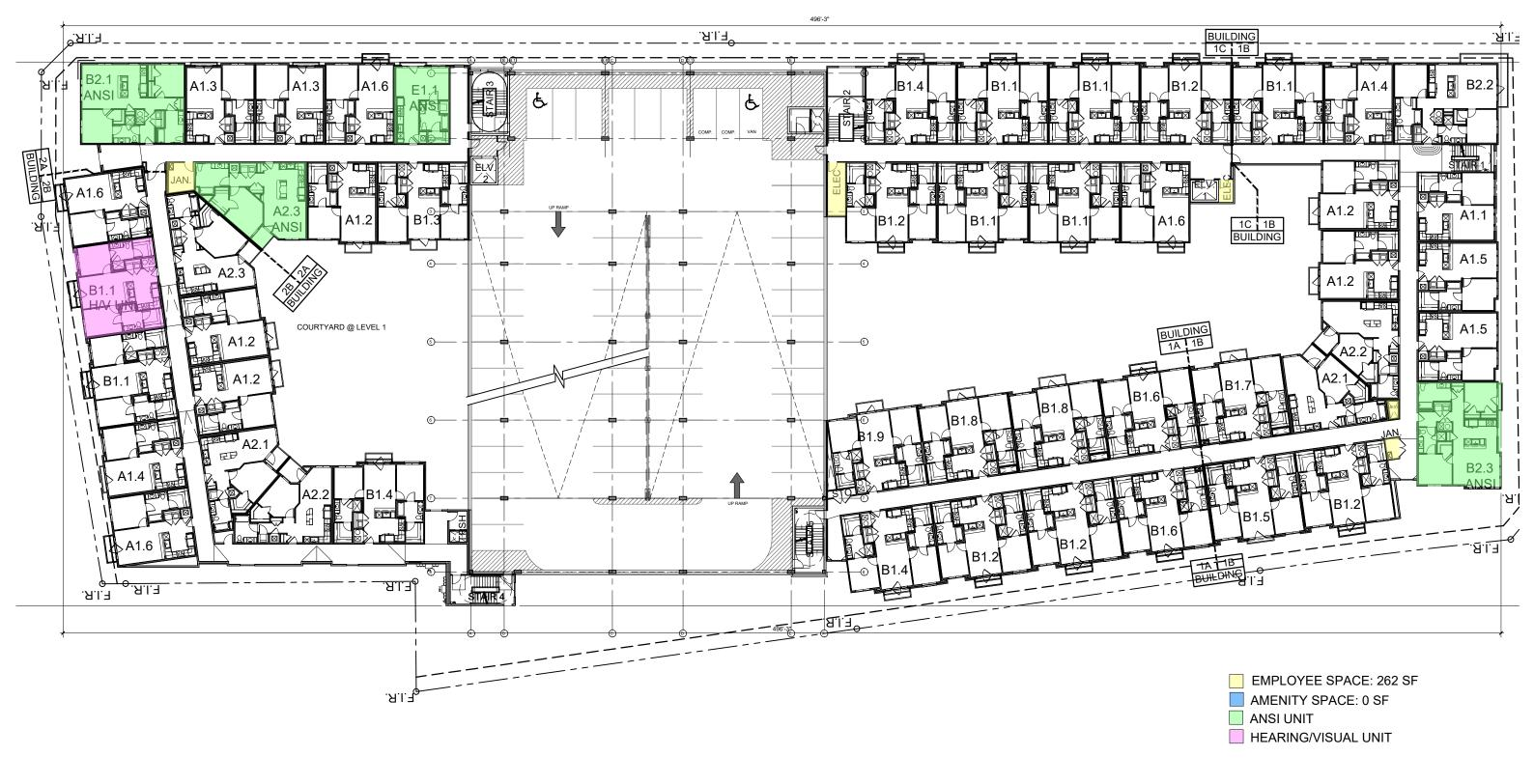


LEVEL 2

SCALE: 1/32" = 1'-0"

SPHINX @ FIJI LOFTS DALLAS, TX

#21500 03.14.2022







LEVEL 3

SCALE: 1/32" = 1'-0"

SPHINX @ FIJI LOFTS DALLAS, TX





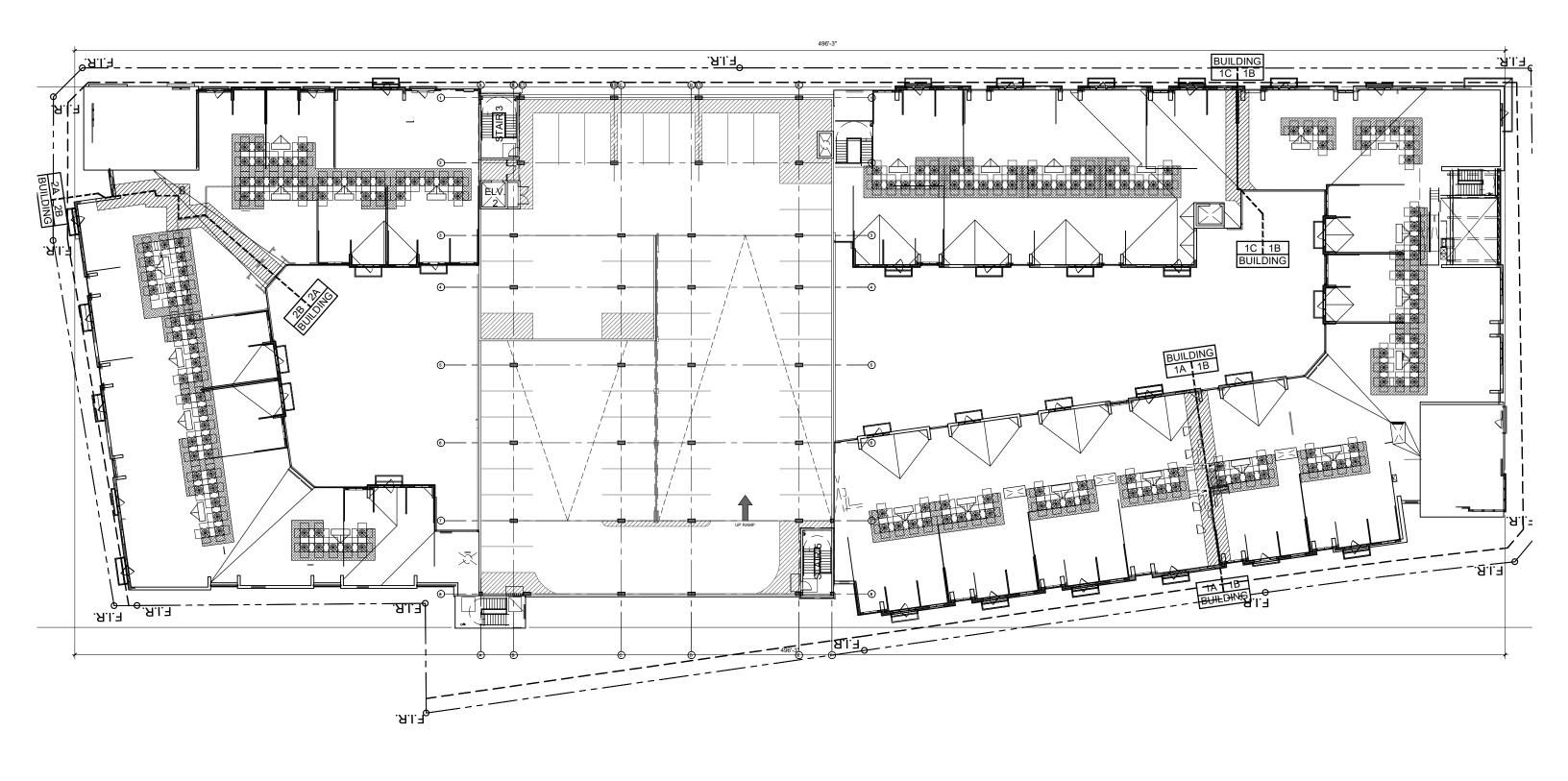


LEVEL 4

SCALE: 1/32" = 1'-0"

SPHINX @ FIJI LOFTS DALLAS, TX

#21500 03.14.2022







ROOF - LEVEL 5

SCALE: 1/32" = 1'-0"

SPHINX @ FIJI LOFTS DALLAS, TX

# 1d

## **BOARD ACTION REQUEST**

#### ASSET MANAGEMENT DIVISION

# **NOVEMBER 10, 2022**

Presentation, discussion, and possible action regarding a Material Amendment to the Housing Tax Credit Land Use Restriction Agreement for Northgate Village (HTC #19603)

# **RECOMMENDED ACTION**

**WHEREAS,** Northgate Village (the Development) received a 4% Housing Tax Credit (HTC) and Bond award in 2019 for the acquisition and rehabilitation of 168 units in Dallas, Dallas County;

WHEREAS, due to an error made when IRS Forms 8609 were filed, Northgate Preservation, LP (the Development Owner or Owner) requests approval to change the Qualified Low Income Housing Development Election from Average Income to the set-aside requirement that specifies that at least 40% or more of the residential units must be both rent restricted and occupied by individuals whose income is 60% or less of the median gross income (i.e., 40% at 60% minimum set-aside election);

**WHEREAS,** the revised election does not affect how the Development was underwritten because all of the units at the Development are covered by a Section 8 Housing Assistance Payment (HAP) contract;

WHEREAS, a change to the income and rent restrictions identified in the Land Use Restriction Agreement (LURA) is a material amendment and requires Board approval under 10 TAC §10.405(b)(2)(B), and the Development Owner has complied with the procedural amendment requirement in 10 TAC §10.405(b) to place this request before the Board, including holding a public hearing; and

**WHEREAS,** the requested change does not negatively affect the Development, impact the viability of the transaction, or impact the tax credit award;

# NOW, therefore, it is hereby

**RESOLVED,** that the requested material LURA amendment for Northgate Village is approved as presented at this meeting, and the Executive Director and his designees are each authorized, directed, and empowered to take all necessary action to effectuate the foregoing.

# **BACKGROUND**

Northgate Village (HTC #19603) was approved for a 4% HTC and Bond award in 2019 for the acquisition and rehabilitation of 168 units of multifamily housing in Dallas, Dallas County. Rehabilitation of the Development has been completed, and IRS Forms 8609 have been issued by the Department, allowing the owner to claim the tax credits. The Owner originally elected Average Income as the Qualified Low Income Housing Development Election, and the Land Use Restriction Agreement (LURA) requires that 100% of the units in the Development be leased to individuals or families whose imputed incomes do not exceed an average of 60% of the area median gross income, which would allow the property to serve households with incomes ranging from 20% to 80% of the Area Median Income (AMI). At Application, the Owner identified the set-asides for the 168 units as 56 units at 50% AMI, 84 units at 60% AMI, 27 units at 80% AMI, and one employee-occupied unit.

In a letter dated August 9, 2022, Wes Larmore, the representative for the Owner, requested approval for a material amendment to HTC Land Use Restriction Agreement (LURA). The Owner requests to revise the Qualified Low Income Housing Development Election from Average Income to the set-aside requirement that specifies at least 40% or more of the residential units must be both rent restricted and occupied by individuals whose income is 60% or less of the median gross income (i.e., 40% at 60% minimum set-aside election).

The Owner states that the reason for their request is due to an oversight when filing the IRS Forms 8609 with the IRS. The Owner did not check the income averaging election on the 8609s submitted to the IRS. The Owner states the election is now considered irrevocable and cannot be changed. Therefore, the Owner is requesting to amend the LURA to remove the Average Income restriction and identify the rent and occupancy election requirement as 168 units at 60% of AMI. All existing residents were qualified at or below 60% of AMI, and therefore, there will be no impact on the residents. Additionally, the change will not financially affect the Development because all units will continue to receive assistance under the Housing Assistance Payment (HAP) contract.

A telephonic public hearing was held on September 23, 2022. Wes Larmore and Shayla Warrant were in attendance representing the Owner. There were no other attendees, and no public comment was received.

Staff recommends approval of the material LURA amendment request.

# **NORTHGATE VILLAGE**

12303 N Plano Road Dallas, TX 75243

# August 9, 2022

Lucy Webber Texas Department of Housing and Community Affairs 221 E. 11<sup>th</sup> Street Austin, TX 78707

RE: Northgate Village #19603 LURA Amendment

Dear Ms. Webber,

Please see below the details of the requested Material LURA Amendment for the above reference project.

# Change requested

Due to an oversight, the applicant did not check income averaging when filing the 8609s with the IRS. This is considered an irrevocable election and cannot be changed at this point. The applicant is therefore requesting that a change to the LURA be made to reflect 100% of the units at 60% of AMI. All of the existing resident were qualified at or below 60% of AMI so there will be no impact on the residents.

# Reason the change is necessary and for a good cause

Per IRS regulations, we are not able to utilize income averaging at this property and stay in compliance with Section 42 rules. The result is deeper income targeting across all units (i.e. all units will be restricted to 60% of AMI or below instead of approximately 20% at 80% of AMI).

# Financial Impact

All of the units at this property are covered by a Section 8 HAP contract and therefore these is no financial impact associated with this change.

Was the change reasonably foreseeable or preventable at the time of Application

The requested change is the result of a mistake as discussed above.

Wes Larmore

SVP of Related Affordable – GP of the Borrower

# 1e

## **BOARD ACTION REQUEST**

#### ASSET MANAGEMENT DIVISION

# **NOVEMBER 10, 2022**

Presentation, discussion, and possible action regarding a Material Amendment to the HOME Land Use Restriction Agreement for Crystal Falls Crossing (HOME #531001)

## **RECOMMENDED ACTION**

WHEREAS, Crystal Falls Crossing (the Development) received a HOME award in 1995 (HOME #534284) to construct 80 units and an additional HOME award in 2001 (HOME #531001) for the construction of 72 multifamily units (Phase II) in Leander, Williamson County, and the Development was approved for a 4% Housing Tax Credit and private activity bond award for rehabilitation of the 152 units in 2020 (HTC #20624);

**WHEREAS,** the Land Use Restriction Agreements (LURAs) require 100% of the units in the Development to be made available to Low-Income tenants;

**WHEREAS,** THF Crystal Falls Preservation, LP (the Development Owner or Owner) is requesting approval to use one of the residential units at Phase II to use as an employee-occupied unit; and

WHEREAS, Board approval is required for a reduction to the number of low-income units as directed in 10 TAC §10.405(b)(2)(B), and the Owner has complied with the amendment requirements therein;

# NOW, therefore, it is hereby

**RESOLVED**, that the material LURA amendment for Crystal Falls Crossing is approved as presented to this meeting, and the Executive Director and his designees are hereby, authorized, empowered, and directed to take all necessary action to effectuate the foregoing.

# **BACKGROUND**

Crystal Falls Crossing, formerly known as Cedar Ridge, received a HOME award in 1995 (HOME #534284) to construct 80 units and an additional HOME award in 2001 (HOME #531001) for the construction of 72 multifamily units (Phase II) in Leander, Williamson County. In 2020, the Development was approved for a 4% Housing Tax Credit and private activity bond award for the rehabilitation of the 152 units in both phases (HTC #20624). Rehabilitation of the Development has been completed, and the cost certification documentation is currently under review by the Department. In a request dated July 22, 2022, Wes Larmore, representative for the Development Owner, requested approval to amend the HOME LURA for Phase II related to the number of low-income units. The Owner feels it necessary to have an employee-occupied unit for site-specific emergencies and lessening the response time for these situations. Therefore, the Owner is requesting approval to reduce the number of rental units at Phase II from 72 to 71. However, it should be pointed out that, while this change impacts the HOME LURA for Phase II, employee-occupied units are allowed under the HTC LURA.

The Development Owner has complied with the amendment and notification requirements under 10 TAC §10.405(b). The Development Owner held a telephonic public hearing at the Development on the matter on September 22, 2022. There were no residents in attendance at the public hearing, and no comments were received regarding the amendment.

The requested change does not materially alter the Development in a negative manner, does not impact the recommended funding, and was not reasonably foreseeable or preventable by the Development Owner at the time of Application. The Owner explained that, prior to their acquisition, the property had been run without a management unit, so it was reasonable to assume that it could continue to be run without one. However, after managing the property for several months, it became apparent that an employee-occupied unit was needed. This change has a de minimis impact on the financial viability of the Development.

Staff recommends approval of the material LURA amendment as presented herein. However, this amendment is not good cause for termination or non-renewal of any household lease.



Texas Department of Housing and Community Affairs, Street Address: 221 East 11<sup>th</sup> Street, Austin, TX 78701 Mailing Address: PO Box 13941, Austin, TX 78701, Main Number: 512-475-3800, Toll Free: 800-525-0657, Email: <a href="mailto:info@tdhca.state.tx.us">info@tdhca.state.tx.us</a>, Web: <a href="https://www.tdhca.state.tx.us">www.tdhca.state.tx.us</a>

# **Asset Management Division**

# **Amendment Request Form**

Completed forms and supp	orting materials can be emai	led to asset.manag	gement@tdhca.state.tx.us	S
TYPE OF AMENDMENT	REQUESTED			
Date Submitted: 7/22/2022	2	Amendment Requ	uested: Material LURA	Amendment,
Has the change been imple	mented? No	Award Stage: Co	ost Certification (Prior t	o 8609s)
NOTE: Material Applicat	ion or LURA Amendment req	uests must be rece	eived <b>45 days before the</b>	Board Meeting.
	er if you are unsure what typo ttes pertaining to Material An			
DEVELOPMENT INFORM	MATION			
Dev. Name: Crystal Falls	(fka Cedar Ridge)	Fi	ile No. / CMTS No.:	20624 /2671
CONTACT INFORMATIO	N			
Request Submitted By:	Wes Larmore	Phone #/Email: (2	310) 869-5804 /	
SECTION 1: COVER LET	TER			
A cover letter <b>MUST</b> be su	abmitted with your request. R	Review your cover	letter to ensure it includ	es:
The change(s) requested	d The reason the c	hange is necessary	y The good caus	se for the change
An explanation of whet	ther the change was reasonable	ly foreseeable or p	oreventable at the time of	Application
SECTION 2: REQUIRED	DOCUMENTATION			
The following is attached:				
Revised Application Ex	xhibits/Documents Reflecting	and Verifying All	l Requested Changes	
	Financing Exhibits or a Signe easonable to assume that the		• '	
amendment (Applicable	500 for first amendments, \$3,000 e only to Material Amendments or Developments only funded to	nts and Non-Mater	rial Amendments if chang	ges have already been
SECTION 3A: MATERIAL	L APPLICATION AMENDM	ENT ITEMS		
Check all items that have b	peen modified from the origin	al application (see	Post Award Rules, §10.	.405(a)(4)):
☐ Site plan	Scope of tenant services		Req. to implement a re	vised set aside election
☐ Number of units*	☐ Reduction of 3%+ in unit	sq ft	Residential density (5%)	%+ change)
☐ Bedroom mix	☐ Reduction of 3%+ comme	on area	Architectural design	

☑ Other						
If "Number of units" is selected above and the total LI units or LI units at any rent or income level will be reduced, also:						
☐ Written confirmation from the lender <i>and</i> syndicator that the development is infeasible without the adjustment in units						
Evidence supporting the need for the adjustment in units						
If "Request to implement a revised set aside" is selected above, also:						
Revised financial exhibits to the Application						
Written acknowledgement from all lenders and the syndicator that they are aware of the changes being requested and confirm any changes in terms as a result of the new election						
<b>NOTE:</b> *An approval of the amendment may carry a penalty in accordance with §10.405(a)(7)(B).						
SECTION 3B: MATERIAL LURA AMENDMENT ITEMS						
Check all items that require a material LURA amendment (see Subchapter E, §10.405(b)(2)):						
□ Reductions to the number of LI units  □ Changes to Target Population □ Affecting Rights of Tenant/3 <sup>rd</sup> Parties						
☐ Changes to income or rent restrictions ☐ Removal of Non-profit ☐ Other						
☐ Change in ROFR period/provisions						
The following additional items are attached for consideration or will be forthcoming:						
☐ Draft Notice of Public Hearing* ☐ Evidence of public hearing*						
<b>NOTE:</b> *Draft Notices of Public Hearing must be provided with the Amendment materials 45 days prior to the Board meeting. *The Public Hearing must be held at least 15 business days prior to the Board meeting and evidence in the form of attendance sheets and a summary of comments made must be submitted to TDHCA within 3 days of the hearing.						
SECTION 4A: NON-MATERIAL APPLICATION AMENDMENT SUMMARY						
Check or explain items that require a non-material Application amendment (Contact your Asset Manager if you are unsure of whether your request is non-material):						
Amendment is requesting a change in Developer(s) or Guarantor(s) and pre and post change org charts, agreements to the change, and Previous Participation forms are attached.						
☐ Changes in natural person(s) used to meet the experience requirement.						
Representations made in the Application that exceed the scope of a notification item: Describe items needed						
Exchange Developments only: Requests to change elections on line 8(b) of Form 8609 to group buildings into one or more multiple building projects (can be made only once during the Compliance Period).						
SECTION 4B: NON-MATERIAL LURA AMENDMENT SUMMARY						
Check or explain items that require a non-material LURA amendment (Contact your Asset Manager if you are unsure of whether your request is non-material):						
HUB participation removal (request includes documentation showing that a) the HUB is requesting removal of its own volition or is being removed as a result of default, b) the participation has been substantive or meaningful, and c) where the HUB will be replaced as a GP or SLP that is not a HUB and will sell its ownership interest, an ownership transfer request has also been submitted). HUB removal requests will only be considered after the issuance of 8609s.						
☐ A change resulting from a Department work out arrangement as recommended by TDHCA.						

A correction of error (Amendments to Applicable Fractions, BIN lists, Accessible Units, etc.)
☐ Changes in amenities or supportive services that are referenced in the LURA (Requests to change amenities should address whether an amenity will be replaced by an item of equal benefit or point value).
Other Representations made in the LURA not identified above: Describe items needed
SECTION 4C: NOTIFICATION ITEM SUMMARY
Check or explain items that require a notification to the Department:
☐ Change to the Development Site acreage required by the City or other local governmental authority, or changes resulting from survey discrepancies (less than 5% change in density)
☐ Minor modifications to the site plan that will not significantly impact costs (relocation or rearrangement of buildings, changes in ingress/egress, etc.)
$\square$ Increases in net rentable square footage or common areas or decreases in NRA or common areas that are less than 3% change
☐ Changes in amenities not requiring a change to the LURA or negatively impacting scoring, including changes to outdated amenities
☐ Changes in Developers or Guarantors with no new Principals
Other: Describe items needed

# Change requested

Reduce to the number of HOME units on Phase II by one to allow for one a management unit.

# Reason the change is necessary and for a good cause

We feel it is necessary to have an employee living on the site to deal with site specific emergencies such as fire or a broken pipe in an apartment. By having the employee live on site, conditions such as these can be addressed immediately rather than waiting for the employee to drive to the community. And recently, in February 2021 when the Winter Ice Storm froze Texas the site was without electricity for 5 days, management staff had to find a way to reach residents to get the initial assessment of the resident's welfare and the community's condition. Having an employee equipped with an emergency handbook on site, with emergency numbers and procedures, would have been invaluable for both aiding the residents and the emergency services required and for making a quicker assessment on the damage to the buildings and contacting the appropriate contractors to start repairing the damage.

# **Financial Impact**

This change has a de minimis impact on the financial viability of the project.

# Was the change reasonably foreseeable or preventable at the time of Application

Prior to our acquisition, the property has been run without a management unit. It was reasonable to assume that it could continue to be run without one. However, after managing the property for 6-7 months it became apparent that one was needed for the reasons described above.

# 1f

# **BOARD ACTION REQUEST**

## **MULTIFAMILY BOND DIVISION**

# **NOVEMBER 10, 2022**

Presentation, discussion, and possible action on Inducement Resolution No. 23-005 for Multifamily Housing Revenue Bonds Regarding Authorization for Filing an Application for Private Activity Bond Authority for Palladium Oak Grove (#22617)

# **RECOMMENDED ACTION**

**WHEREAS,** Board approval of the inducement resolution is the first step in the application process for a multifamily bond issuance by the Department; and

WHEREAS, approval of the inducement will allow staff to submit an application to the Bond Review Board (BRB) for the issuance of a Certificate of Reservation associated with the Development;

NOW, therefore, it is hereby

**RESOLVED**, that based on the foregoing, Inducement Resolution No. 23-005 to proceed with the application submission to the BRB for possible receipt of State Volume Cap issuance authority under the Private Activity Bond Program for the pre-application listed herein, is hereby approved in the form presented to this meeting.

# **BACKGROUND**

<u>General Information</u>: The BRB administers the annual private activity bond authority for the State of Texas. The Department is an issuer of Private Activity Bonds and is required to induce an application for bonds prior to the submission to the BRB. Approval of the inducement resolution does not constitute approval of the development but merely allows the Applicant the opportunity to move into the full application phase of the process. Once the application receives a Certificate of Reservation, the Applicant has 180 days to close on the private activity bonds.

During the 180-day process, the Department will review the complete application for compliance with the Department's Rules, including, but not limited to, site eligibility and threshold as well as previous participation as it relates to developments previously funded through the Department. During the review of the full application, staff will also underwrite the transaction and determine financial feasibility in accordance with the Real Estate Analysis Rules. The Department will schedule and conduct a public hearing, and the complete application, including a transcript from the hearing, will then be presented to the Board for a decision on the issuance of bonds as well as a determination on the amount of housing tax credits anticipated to be allocated to the development.

This inducement resolution would reserve approximately \$30M in private activity bond volume cap and will be added to the Department's waiting list for 2023. Although the exact amount has not been released, staff anticipates the Department's set-aside for the 2023 program year to be approximately \$170 Million, which has already been met with applications submitted as part of the 2023 Lottery.

# 22617 - Palladium Oak Grove

The new construction of 240 units is proposed for this multifamily development located at 840 and 1000 Oak Grove in Fort Worth, Tarrant County. This transaction is proposed to be Priority 2, and will serve the general population. The Development proposes 10% of the units (24) to be rent- and income-restricted at 30% of Area Median Family Income (AMFI), 70% of the units (168) to be rent- and income-restricted at 60% of AMFI, 11% of the units (26) to be rent- and income-restricted at 70% of AMFI, and the remaining 22 units to be rent- and income-restricted at 80% of AMFI. The Department received letters of support for the proposed development from the following officials and organizations: Mayor of the City of Fort Worth, Mattie Parker; Fort Worth City Councilmember for District 9, Elizabeth Beck; Tarrant County Commissioner for Precinct 1, Roy Charles Brooks; Tarrant County Judge, Glen Whitley; Superintendent of the Fort Worth Independent School District, Kent P. Scribner; President of the Fort Worth ISD Board of Trustees, Tobi Jackson; and the President of Southeast Fort Worth, Inc., Stacy E. Marshall. The Department received no letters of opposition for the development.

The application was previously induced by the Board on September 2, 2021, with a requested bond amount of \$25,600,000. Given the volatility of interest rates and increases in construction costs since the original inducement, along with a change in financing structure than what was previously contemplated, the applicant has requested the resolution amount be increased to allow flexibility should it be necessary in the event the transaction does not close by the 180-day deadline under the current reservation. With the competitive environment of the Private Activity Bond Program, a higher not-to-exceed amount will avoid timing delays with getting a new inducement resolution adopted and ensure tax-exempt bond authority is available should it be necessary. While the inducement amount provides a parameter, the actual application for volume cap, when filed, can be for a lesser amount.

Bond Inducement Amount: \$30,000,000

## **RESOLUTION NO. 23-005**

RESOLUTION DECLARING INTENT TO ISSUE MULTIFAMILY REVENUE BONDS OR NOTES WITH RESPECT TO RESIDENTIAL RENTAL DEVELOPMENT; AUTHORIZING THE FILING OF ONE OR MORE APPLICATIONS FOR ALLOCATION OF PRIVATE ACTIVITY BONDS WITH THE TEXAS BOND REVIEW BOARD; AND AUTHORIZING OTHER ACTION RELATED THERETO

WHEREAS, the Texas Department of Housing and Community Affairs (the "Department") has been duly created and organized pursuant to and in accordance with the provisions of Chapter 2306, Texas Government Code, as amended, (the "Act") for the purpose, among others, of providing a means of financing the costs of residential ownership, development and rehabilitation that will provide decent, safe, and affordable living environments for persons and families of low, very low and extremely low income and families of moderate income (all as defined in the Act); and

WHEREAS, the Act authorizes the Department: (a) to make mortgage loans to housing sponsors to provide financing for multifamily residential rental housing in the State of Texas (the "State") intended to be occupied by persons and families of low, very low and extremely low income and families of moderate income, as determined by the Department; (b) to issue its revenue bonds or notes for the purpose, among others, of obtaining funds to make such loans and provide financing, to establish necessary reserve funds and to pay administrative and other costs incurred in connection with the issuance of such bonds or notes; and (c) to pledge all or any part of the revenues, receipts or resources of the Department, including the revenues and receipts to be received by the Department from such multifamily residential rental development loans, and to mortgage, pledge or grant security interests in such loans or other property of the Department in order to secure the payment of the principal or redemption price of and interest on such bonds or notes; and

WHEREAS, it is proposed that the Department issue its revenue bonds or notes in one or more series for the purpose of providing financing for the multifamily residential rental development (the "Development") more fully described in <a href="Exhibit A">Exhibit A</a> attached hereto. The ownership of the Development as more fully described in <a href="Exhibit A">Exhibit A</a> will consist of the applicable ownership entity and its principal or a related person (the "Owner") within the meaning of the Internal Revenue Code of 1986, as amended (the "Code"); and

WHEREAS, the Owner has made not more than 60 days prior to the date hereof, payments with respect to the acquisition, construction, reconstruction or renovation of the Development and expect to make additional payments in the future and desire that they be reimbursed for such payments and other costs associated with the Development from the proceeds of tax-exempt and taxable, as applicable, obligations to be issued by the Department subsequent to the date hereof; and

WHEREAS, the Owner has indicated their willingness to enter into contractual arrangements with the Department providing assurance satisfactory to the Department that the requirements of the Act and the Department will be satisfied and that the Development will satisfy State law, Section 142(d) and other applicable Sections of the Code and Treasury Regulations; and

WHEREAS, the Department desires to reimburse the Owner for some or all of the costs associated with the Development listed on Exhibit A attached hereto, but solely from and to the extent, if any, of the proceeds of tax-exempt and taxable, as applicable, obligations to be issued in one or more series to be issued subsequent to the date hereof; and

WHEREAS, at the request of the Owner, the Department reasonably expects to incur debt in the form of tax-exempt and taxable, as applicable, obligations for purposes of paying the costs of the Development described on <a href="Exhibit A">Exhibit A</a> attached hereto; and

WHEREAS, in connection with the proposed issuance of the Bonds (defined below), the Department, as issuer of the Bonds, is required to submit for the Development one or more Applications for Allocation of Private Activity Bonds or Applications for Carryforward for Private Activity Bonds (the "Application") with the Texas Bond Review Board (the "Bond Review Board") with respect to the tax-exempt Bonds to qualify for the Bond Review Board's Allocation Program in connection with the Bond Review Board's authority to administer the allocation of the authority of the State to issue private activity bonds; and

WHEREAS, the Governing Board of the Department (the "Board") has determined to declare its intent to issue its multifamily revenue bonds or notes for the purpose of providing funds to the Owner to finance the Development on the terms and conditions hereinafter set forth; NOW, THEREFORE,

BE IT RESOLVED BY THE GOVERNING BOARD OF THE TEXAS DEPARTMENT OF HOUSING AND COMMUNITY AFFAIRS THAT:

# ARTICLE 1

# OFFICIAL INTENT; APPROVAL OF CERTAIN ACTIONS

Section 1.1. <u>Authorization of Issue</u>. The Department declares its intent to issue its Multifamily Housing Revenue Bonds or Notes (the "Bonds") in one or more series and in amounts estimated to be sufficient to (a) fund a loan or loans to the Owner to provide financing for the respective Development in an aggregate principal amount not to exceed those amounts, corresponding to the Development, set forth in <u>Exhibit A</u>; (b) fund a reserve fund with respect to the Bonds if needed; and (c) pay certain costs incurred in connection with the issuance of the Bonds. Such Bonds will be issued as qualified residential rental development bonds. Final approval of the Department to issue the Bonds shall be subject to: (i) the review by the Department's credit underwriters for financial feasibility; (ii) review by the Department's staff and legal counsel of compliance with federal income tax regulations and State law requirements

regarding tenancy in the respective Development; (iii) approval by the Bond Review Board, if required; (iv) approval by the Attorney General of the State of Texas (the "Attorney General"); (v) satisfaction of the Board that the respective Development meets the Department's public policy criteria; and (vi) the ability of the Department to issue such Bonds in compliance with all federal and State laws applicable to the issuance of such Bonds.

Section 1.2. <u>Terms of Bonds</u>. The proposed Bonds shall be issuable only as fully registered bonds or notes in authorized denominations to be determined by the Department; shall bear interest at a rate or rates to be determined by the Department; shall mature at a time to be determined by the Department but in no event later than 40 years after the date of issuance; and shall be subject to prior redemption upon such terms and conditions as may be determined by the Department.

Section 1.3. Reimbursement. The Department reasonably expects to reimburse the Owner for all or a portion of the costs that have been or will be paid subsequent to the date that is 60 days prior to the date hereof in connection with the acquisition of real property and construction, reconstruction or renovation, as applicable, of its Development and listed on Exhibit A attached hereto ("Costs of the Development") from the proceeds of the Bonds, in an amount which is reasonably estimated to be sufficient: (a) to fund a loan to provide financing for the acquisition and construction or rehabilitation and equipping of its Development, including reimbursing the applicable Owner for all costs that have been or will be paid subsequent to the date that is 60 days prior to the date hereof in connection with the acquisition and construction or rehabilitation of the Development; (b) to fund certain reserves that may be required for the benefit of the holders of the Bonds; and (c) to pay certain costs incurred in connection with the issuance of the Bonds.

Section 1.4. <u>Principal Amount</u>. Based on representations of the Owner, the Department reasonably expects that the maximum aggregate principal amount of debt issued to reimburse the Owner for the Costs of the Development will not exceed the amount set forth in <u>Exhibit A</u> which corresponds to the applicable Development.

Section 1.5. <u>Limited Obligations</u>. The Owner may commence with the acquisition and construction or rehabilitation of the Development, which Development will be in furtherance of the public purposes of the Department as aforesaid. On or prior to the issuance of the Bonds, each Owner will enter into a loan agreement, on terms agreed to by the parties, on an installment payment basis with the Department under which the Department will make a loan to the applicable Owner for the purpose of reimbursing the Owner for the Costs of the Development and the Owner will make installment payments sufficient to pay the principal of and any premium and interest on the applicable Bonds. The proposed Bonds shall be special, limited obligations of the Department payable solely by the Department from or in connection with its loan or loans to the Owner to provide financing for its Development, and from such other revenues, receipts and resources of the Department as may be expressly pledged by the Department to secure the payment of the Bonds.

Section 1.6. <u>The Development</u>. Substantially all of the proceeds of the Bonds shall be used to finance the Development, which are to be occupied entirely by Eligible Tenants, as determined by the Department, and which are to be occupied partially by persons and families of low income such that the requirements of Section 142(d) of the Code are met for the period required by the Code.

Section 1.7. <u>Payment of Bonds</u>. The payment of the principal of and any premium and interest on the Bonds shall be made solely from moneys realized from the loan of the proceeds of the Bonds to reimburse the Owner for costs of its Development.

Costs of Development. The Costs of the Development may include any Section 1.8. cost of acquiring, constructing, rehabilitating, or reconstructing, as applicable, improving, equipping, installing and expanding the Development. Without limiting the generality of the foregoing, the Costs of the Development shall specifically include the cost of the acquisition of all land, rights-of-way, property rights, easements and interests, the cost of all machinery and equipment, financing charges, inventory, raw materials and other supplies, research and development costs, interest prior to and during construction and for one year after completion of construction whether or not capitalized, necessary reserve funds, the cost of estimates and of engineering and legal services, plans, specifications, surveys, estimates of cost and of revenue, other expenses necessary or incident to determining the feasibility and practicability of acquiring, constructing, reconstructing, improving and expanding the Development, administrative expenses and such other expenses as may be necessary or incident to the acquisition, construction, reconstruction, improvement and expansion of the Development, the placing of the Development in operation and that satisfy the Code and the Act. The Owner shall be responsible for and pay any costs of its Development incurred by it prior to issuance of the Bonds and will pay all costs of its Development which are not or cannot be paid or reimbursed from the proceeds of the Bonds.

Section 1.9. <u>No Commitment to Issue Bonds</u>. Neither the Owner nor any other party is entitled to rely on this Resolution as a commitment to issue the Bonds and to loan funds, and the Department reserves the right not to issue the Bonds either with or without cause and with or without notice, and in such event the Department shall not be subject to any liability or damages of any nature. Neither the Owner nor any one claiming by, through or under the Owner shall have any claim against the Department whatsoever as a result of any decision by the Department not to issue the Bonds.

Section 1.10. <u>Conditions Precedent</u>. The issuance of the Bonds following final approval by the Board shall be further subject to, among other things: (a) the execution by the Owner and the Department of contractual arrangements, on terms agreed to by the parties, providing assurance satisfactory to the Department that all requirements of the Act will be satisfied and that the Development will satisfy the requirements of Section 142(d) of the Code (except for portions to be financed with taxable bonds or notes); (b) the receipt of an opinion from Bracewell LLP or other nationally recognized bond counsel acceptable to the Department ("Bond Counsel"), substantially to the effect that the interest on the tax-exempt Bonds is excludable

from gross income for federal income tax purposes under existing law; and (c) receipt of the approval of the Bond Review Board, if required, and the Attorney General.

Section 1.11. <u>Authorization to Proceed</u>. The Board hereby authorizes staff, Bond Counsel and other consultants to proceed with preparation of the Developments' necessary review and legal documentation for the filing of one or more Applications and the issuance of the Bonds, subject to satisfaction of the conditions specified in this Resolution. The Board further authorizes staff, Bond Counsel and other consultants to re-submit an Application that was withdrawn by an Owner.

Section 1.12. <u>Related Persons</u>. The Department acknowledges that financing of all or any part of the Development may be undertaken by any company or partnership that is a "related person" to the respective Owner within the meaning of the Code and applicable regulations promulgated pursuant thereto, including any entity controlled by or affiliated with the Owner.

Section 1.13. <u>Declaration of Official Intent</u>. This Resolution constitutes the Department's official intent for expenditures on Costs of the Development which will be reimbursed out of the issuance of the Bonds within the meaning of Sections 1.142-4(b) and 1.150-2, Title 26, Code of Federal Regulations, as amended, and applicable rulings of the Internal Revenue Service thereunder, to the end that the Bonds issued to reimburse Costs of the Development may qualify for the exemption provisions of Section 142 of the Code, and that the interest on the Bonds (except for any taxable Bonds) will therefore be excludable from the gross incomes of the holders thereof under the provisions of Section 103(a)(1) of the Code.

Section 1.14. <u>Execution and Delivery of Documents</u>. The Authorized Representatives named in this Resolution are each hereby authorized to execute and deliver all Applications, certificates, documents, instruments, letters, notices, written requests and other papers, whether or not mentioned herein, as may be necessary or convenient to carry out or assist in carrying out the purposes of this Resolution.

Section 1.15. <u>Authorized Representatives</u>. The following persons are hereby named as authorized representatives of the Department for purposes of executing, attesting, affixing the Department's seal to, and delivering the documents and instruments and taking the other actions referred to in this Article 1: the Chair or Vice Chair of the Board, the Executive Director of the Department, the Director of Bond Financial Administration of the Department, the Director of Bond Finance of the Department, the Director of Multifamily Bonds, and the Secretary or any Assistant Secretary to the Board. Such persons are referred to herein collectively as the "Authorized Representatives." Any one of the Authorized Representatives is authorized to act individually as set forth in this Resolution

### ARTICLE 2

# **CERTAIN FINDINGS AND DETERMINATIONS**

# Section 2.1. <u>Certain Findings Regarding Development and Owner</u>. The Board finds that:

- (a) the Development is necessary to provide decent, safe and sanitary housing at rentals that individuals or families of low and very low income and families of moderate income can afford;
- (b) the Owner will supply, in their Development, well-planned and well-designed housing for individuals or families of low and very low income and families of moderate income;
  - (c) the Owner are financially responsible;
- (d) the financing of the Development is a public purpose and will provide a public benefit; and
- (e) the Development will be undertaken within the authority granted by the Act to the Department and the Owner.
- Section 2.2. <u>No Indebtedness of Certain Entities</u>. The Board hereby finds, determines, recites and declares that the Bonds shall not constitute an indebtedness, liability, general, special or moral obligation or pledge or loan of the faith or credit or taxing power of the State, the Department or any other political subdivision or municipal or political corporation or governmental unit, nor shall the Bonds ever be deemed to be an obligation or agreement of any officer, director, agent or employee of the Department in his or her individual capacity, and none of such persons shall be subject to any personal liability by reason of the issuance of the Bonds. The Bonds will be a special limited obligation of the Department payable solely from amounts pledged for that purpose under the financing documents.
- Section 2.3. <u>Certain Findings with Respect to the Bonds</u>. The Board hereby finds, determines, recites and declares that the issuance of the Bonds to provide financing for the Development will promote the public purposes set forth in the Act, including, without limitation, assisting persons and families of low and very low income and families of moderate income to obtain decent, safe and sanitary housing at rentals they can afford.

# ARTICLE 3

# **GENERAL PROVISIONS**

- Section 3.1. <u>Books and Records</u>. The Board hereby directs this Resolution to be made a part of the Department's books and records that are available for inspection by the general public.
- Section 3.2. <u>Notice of Meeting</u>. This Resolution was considered and adopted at a meeting of the Board that was noticed, convened, and conducted in full compliance with the Texas Open Meetings Act, Chapter 551 of the Texas Government Code, and with §2306.032 of the Texas Government Code, regarding meetings of the Board.
- Section 3.3. <u>Effective Date</u>. This Resolution shall be in full force and effect from and upon its adoption.

PASSED AND APPROVED this 10th day of November, 2022.

# **EXHIBIT "A"**

# Description of the Owner and the Development

Project Name	Owner	Principals	Amount Not to Exceed
	Ltd., a Texas limited	General Partner: PFW Oak Grove GP, LLC, a Texas limited liability company;	\$30,000,000

Costs – Acquisition/construction/development of a 240 unit affordable, multifamily housing development to be known as Palladium Oak Grove, located at 840 and 1000 Oak Grove Road, Fort Worth, Tarrant County, Texas 76115



September 17, 2021

Ms. Teresa Morales
Director of Multifamily Bonds and Administrator of 4% Housing Tax Credits
Texas Department of Housing and Community Affairs (TDHCA)
P.O. Box 13941
Austin, Texas 78711-3941

RE: Support for the Palladium Oak Grove Development

Director Morales,

Please accept this letter expressing my support for the Palladium Oak Grove development to be located at 840 and 1000 Oak Grove Road, Fort Worth, Texas 76115, to enable the Development to receive 3 points under Section §12.6(9) of the Multifamily Housing Revenue Bond Rules 2021. Official action by the Fort Worth City Council on the Development's zoning application will be determined by a vote of the majority of the City Council after a public hearing, and this letter does not constitute any assurance of a specific outcome by City Council.

Sincerely,

Mattie Parker, Mayor City of Fort Worth

Mattie Parker

Cc: Avis Chaisson, Director of Real Estate Development, Palladium USA – Achaisson@Palladiumusa.com



September 3, 2021

Ms. Teresa Morales
Director of Multifamily Bonds and Administrator of 4% Housing Tax Credits
Texas Department of Housing and Community Affairs (TDHCA)
P.O. Box 13941
Austin, Texas 78711-3941

RE: Support for the Palladium Oak Grove Development

Director Morales,

Please accept this letter expressing my support for the Palladium Oak Grove development ("Development") to be located at 840 and 1000 Oak Grove Road, Fort Worth, Texas 76115, to enable the Development to receive 3 points under Section §12.6(9) of the Multifamily Housing Revenue Bond Rules 2021. Official action by the Fort Worth City Council on the Development's zoning application will be determined by a vote of the majority of the City Council after a public hearing, and this letter does not constitute any assurance of a specific outcome by City Council.

Sincerely,

Council Member Elizabeth Beck

City of Fort Worth, District 9

Elizabeth M. Beck

 $Cc:\ Avis\ Chaisson,\ Director\ of\ Real\ Estate\ Development,\ Palladium\ USA-$ 

Achaisson@Palladiumusa.com



# **ROY CHARLES BROOKS**

County Commissioner Precinct No. 1

Tuesday, September 21, 2021

Ms. Teresa Morales
Director of Multifamily Bonds and Administrator of 4% Housing Tax Credits
Texas Department of Housing and Community Affairs (TDHCA)
P.O. Box 13941
Austin, Texas 78711-3941

RE: Support for the Palladium Oak Grove Development

Director Morales,

Please accept this letter expressing my support for the Palladium Oak Grove development to be located at 840 and 1000 Oak Grove Road, Fort Worth, Texas 76115, to enable the Development to receive 3 points under Section §12.6(9) of the Multifamily Housing Revenue Bond Rules 2021.

Sincerely,

Roy Charles Brooks, County Commissioner

Tarrant County, Precinct 1

Cc: Avis Chaisson, Director of Real Estate Development, Palladium USA – Achaisson@Palladiumusa.com



September 22, 2021

Ms. Teresa Morales
Director of Multifamily Bonds and Administrator of 4% Housing Tax Credits
Texas Department of Housing and Community Affairs (TDHCA)
P.O. Box 13941
Austin, Texas 78711-3941

RE: Support for the Palladium Oak Grove Development, 840 and 1000 Oak Grove Rd., Fort Worth, TX 76115

Director Morales,

Please accept this letter expressing my support for the Palladium Oak Grove Development to receive three (3) points under Section §12.6(9) of the Multifamily Housing Revenue Bond Rules 2021.

Sincerely,

B. Glen Whitley, County Judge

**Tarrant County** 

Cc: Avis Chaisson, Director of Real Estate Development, Palladium USA

# Kent Paredes Scribner, Ph.D. Superintendent of Schools Fort Worth Independent School District 100 N. University Dr., Ste. SW 207, Fort Worth, Texas 76107 OFFICE 817.814.1900 FAX 817.814.1905



September 22, 2021

www.fwisd.org

Ms. Teresa Morales
Director of Multifamily Bonds and Administrator of 4% Housing Tax Credits
Texas Department of Housing and Community Affairs (TDHCA)
P.O. Box 13941
Austin, Texas 78711-3941

RE: Support for the Palladium Oak Grove Development

Director Morales,

Please accept this letter expressing my support for the Palladium Oak Grove development ("Development") to be located at 840 and 1000 Oak Grove Road, Fort Worth, Texas 76115, to enable the Development to receive 3 points under Section §12.6(9) of the Multifamily Housing Revenue Bond Rules 2021.

Should you need to contact me, I can be reached at (817) 814-1900.

Sincerely,

Kent P. Scribner, Ph.D.

# **Tobi Jackson, M.S. President FWISD Board of Trustees**100 N. University Dr., Ste. 150 Fort Worth, Texas 76107 817.296.7721 cell



Thursday, September 16, 2021

Ms. Teresa Morales
Director of Multifamily Bonds and Administrator of 4% Housing Tax Credits
Texas Department of Housing and Community Affairs (TDHCA)
P.O. Box 13941
Austin, Texas 78711-3941

RE: Support for the Palladium Oak Grove Development

Director Morales,

Please accept this letter expressing my support for the Palladium Oak Grove development to be located at 840 and 1000 Oak Grove Road, Fort Worth, Texas 76115, to enable the Development to receive 3 points under Section §12.6(9) of the Multifamily Housing Revenue Bond Rules 2021.

Please let me know if you wish to discuss this letter of reference or should you have further questions. I'm always available at 817-296-7721, just text or email me at <a href="mailto:tobi.jackson@fortworthsparc.org">tobi.jackson@fortworthsparc.org</a>.

Respectfully

Tobi Jackson, M.S.



an Investment in the Citizens of Fort Worth"

### 2021 Board of Directors

Sharon Douglas, Chairperson Potere Construction LLC

Randle Howard, Vice Chairperson R. D. Howard Construction

Dee J. Kelly, Jr., Treasurer Kelly Hart & Hallman

John Dewar, Immediate Past Chairperson Freese and Nichols, Inc.

Roger Foggle Entrepreneur Youth & Community Advocate

Devoyd "Dee" Jennings Fort Worth Metropolitan Black Chamber of Commerce

Michael Karol Christie's International Real Estate

Lorraine C. Miller NORTHERN CRAIN REALTY LLC

Melissa M. Mitchell Bennett Benner Partners

Architects + Planners Martin Noto, Jr.

Inwood National Bank David Saenz

Fort Worth ISD Jim Sager

LILTERRE

Transwestern Frederick G. Slabach

Texas Wesleyan University Chris Strayer Fort Worth Chamber of Commerce

Detra Whitmore Trinity Metro

Martha Obermiller, Ex-Officio City of Fort Worth, Texas

Stacy E. Marshall, President Southeast Fort Worth, Inc. 1150 S. Freeway, Suite 148 Fort Worth, Texas 76104 v: 817.871.6542 | f: 817.332.6465 e: stacy@southeastfw.com www.SoutheastFW.com

A 501(c)(3) Development Corporation

**OUR VISION IS THAT** SOUTHEAST FORT WORTH WILL BE A GREAT PLACE TO LIVE, LEARN, WORK, PLAY, INVEST. DO BUSINESS AND SHOP.

Residents of the area know that many of these lifestyle characteristics exist today. There are beautiful and affordable neighborhoods with quality educational opportunities and open space amenities. City and community leaders see strategic opportunities for business, workforce and retail development. This Blueprint is designed to draw focused attention to specific planning initiatives to increase "Quality of Life" options for area residents and as an attraction to regional visitors.

Tuesday, August 3, 2021

Tom Huth, President and CEO Palladium USA International, Inc. 13455 Noel Road, Suite 400 Dallas, Texas 75240

RE: Support for the Palladium Oak Grove Development and Texas Department of Housing and Community Affairs (TDHCA) Application Number 21622

Mr. Huth,

I am writing this letter to demonstrate support to Palladium USA International, Inc. (Palladium USA) for Palladium Oak Grove, a luxury living development to be located at 840 and 1000 Oak Grove Road, Fort Worth, Texas 76115 (Development) and TDHCA Application number 21622. I very much appreciated meeting with you and your team on July 16, 2021, to discuss not only the Development but the premium product Palladium USA provides.

As discussed, the proposed Development will bring much needed luxury housing for seniors, families, and working professionals in southeast Fort Worth. Particularly, it will provide housing for new planned workforce developments within close proximity of the Development site. Additionally, the Development will serve as a redevelopment of an existing property that will be a win for the City.

The team shared photos of actual apartment homes that Palladium USA constructed and currently owns. Additionally, I toured the Palladium RedBird apartment, I am incredibly impressed by what Palladium USA brings to the table in terms of construction, amenities, and finish-out. Moreover, it is reassuring to know that Palladium USA are long-term owners and manages their assets. One of the pillars of our organization is providing affordable housing and Palladium USA delivers on providing apartment homes for residents that are of high quality and of the luxury they tout. I look forward to seeing Palladium Oak Grove being a part of and an asset to the community!

Regards,

SOUTHEAST FORT WORTH, INC.

Stacy E. Marshall

President

Southeast Fort Worth, Inc.

# 1g

# TO BE POSTED NOT LATER THAN THE THIRD DAY BEFORE THE DATE OF THE MEETING

# 1h

# TO BE POSTED NOT LATER THAN THE THIRD DAY BEFORE THE DATE OF THE MEETING

# 1i

# TO BE POSTED NOT LATER THAN THE THIRD DAY BEFORE THE DATE OF THE MEETING

# 1j

# TO BE POSTED NOT LATER THAN THE THIRD DAY BEFORE THE DATE OF THE MEETING

# 1k

# **BOARD ACTION REQUEST**

# HOME AND HOMELESSNESS PROGRAMS DIVISION

# **NOVEMBER 10, 2022**

Presentation, discussion, and possible action on State Fiscal Year 2021 Homeless Housing and Services Program Reallocations and Authorization to Reallocate Future Deobligated Funds.

# **RECOMMENDED ACTION**

**WHEREAS,** the Homeless Housing and Services Program (HHSP) was created by the 81<sup>st</sup> Texas Legislature to be administered by the Texas Department of Housing and Community Affairs (the Department) to fund homelessness prevention and homeless services in Texas municipalities with populations over 285,500;

WHEREAS, the Texas Legislature has, through the enactment of House Bill (HB) 1 (86<sup>th</sup> Legislature), provided General Revenue funds of \$4,949,504 each year of the biennium for HHSP general set-aside, which was reduced by \$294,088 in state fiscal year 2021 due to the anticipated economic impact of COVID-19 and approximately \$49,504 for Department administration;

WHEREAS, HB 1 included Rider 16, designating \$1,500,000 of HHSP funds each year of the biennium to provide services to unaccompanied homeless youth and homeless young adults 24 years of age and younger to be distributed through a youth set-aside within HHSP;

**WHEREAS**, the Department has received permission from the Comptroller to use 2021 HHSP funds until August 31, 2023;

**WHEREAS**, the Department has identified \$247,218 in 2021 HHSP General funds and \$297,232 in HHSP Youth set-aside funds that are available to be reallocated;

**WHEREAS**, due to the expenditure deadlines for 2021 HHSP funds, staff proposes to reallocate the 2021 HHSP funds through an award to the HHSP Subrecipients with an expenditure rate of greater than 50% on their current or most recently closed HHSP Contracts; and

WHEREAS, in the case of future deobligations of funds that may arise, staff recommends that the funds can be most expeditiously and efficiently reallocated if the reallocation of previously awarded HHSP funds is able to occur quickly and staff therefore recommends that the Board grant authority to the Executive Director to approve future awards involving the reallocation of additional deobligated HHSP funds to highly expended

entities, so long as those reallocated awards do not exceed \$150,000 per award of reallocated HHSP funds; and

**WHEREAS**, based on their expenditure performance for their 2022 HHSP Contracts, staff is recommending reallocation awards to Haven for Hope of Bexar County, City of Fort Worth, the City of Austin, and the City of San Antonio as described in this item.

# NOW, therefore, it is hereby

**RESOLVED**, that the Executive Director and his designees, be and each of them hereby are authorized, empowered, and directed, for and on behalf of the Department, to take any and all such actions as they or any of them may deem necessary or advisable to effectuate the award of not less than \$247,218 in SFY 2021 HHSP Contracts for general funds, and \$297,232 in SFY 2021 HHSP youth set-aside funds in the amounts reflected herein; and

**FURTHER RESOLVED**, that the Executive Director be hereby authorized, empowered, and directed, for an on behalf of the Department, to take any and all such actions as they or any of them may deem necessary and advisable to effectuate the future award of reallocated funds that have been deobligated from previously awarded HHSP allocations for amounts not to exceed \$150,000 per award.

# **BACKGROUND**

HHSP funding is allocated to be spent in municipalities with a population greater than 285,500 for the provision of homeless assistance and homeless prevention activities. HB 1 passed by the 86th Texas Legislature authorized state general revenue funding totaling \$6,449,504 each year of the biennium for HHSP. Rider 16 requires that, of the total authorized funds, \$1,500,000 is set-aside yearly for provision of HHSP homeless assistance to youth under the age of 24. The Department retained \$49,504 yearly for its administration.

The Department administers HHSP in accordance with Tex. Gov't Code §2306.2585 and 10 TAC Chapters 1 and 2, and Chapter 7, Subchapters A and B. Allowable activities include case management for households experiencing or at-risk of homelessness; construction, conversion, or rehabilitation of structures targeted to serving Homeless persons or persons at-risk of homelessness; essential services for Homeless persons or persons at risk of homelessness; provision of direct services; operation of emergency shelters or administrative facilities; and other Homeless-related activity, as approved by the Department in writing. For the HHSP youth set aside funds, Rider 16 specifically lists eligible services as case management, emergency shelter, street outreach, and transitional living.

In July 2020, the Board authorized awards of \$4,605,912 in general set-aside contracts and \$1,500,000 in youth set-aside 2021 HHSP Contracts. The awards were contracted, extensions were granted when requested, and all of the contracts are closed.

The expenditure deadline for 2021 HHSP funds is August 31, 2023. Staff recommendations for these reallocated funds are based on the entities performance on their most recent HHSP Contract. These reallocations do not exceed 55% of the original 2021 HHSP Contract and are recommended to be awarded to the highest expended entities at the time the funds available for reallocation were identified by the Department.

For the 2022 HHSP general set-aside contracts, Haven for Hope has the highest expenditure rate. For the 2022 Youth set-aside contracts, City of Fort Worth, City of Austin, and the City of San Antonio have the highest expenditure rates. Thus, they are each recommended to receive the funds available for reallocation. Staff recommends: an award of 2021 general Set-Aside HHSP to Haven for Hope of Bexar County of \$247,218, and awards of 2021 HHSP Youth Set-Aside award to the City of Fort Worth of \$74,412, an award to the City of Austin of \$83,720, and an award to the City of San Antonio of \$139,100.

Subrecipient	2021 HHSP Set-Aside	Award Amount
Haven for Hope of Bexar County	General	\$247,218
City of Fort Worth	Youth	\$74,412
City of Austin	Youth	\$83,720
City of San Antonio	Youth	\$139,100

The Previous Participation Rule at 10 TAC §1.302 includes a review of HHSP entities prior to Board recommendation. This review was completed for all proposed Subrecipients.

The funds will have an expenditure deadline of May 31, 2023.

In order to expend all funds timely and reallocate unspent HHSP funds as quickly as possible, Staff recommends that the Executive Director be granted the authority to approve awards of reallocated funds to HHSP previously funded entities who have expended greater than 50% of their existing or most recently closed HHSP Contract, so long as the award amount does not exceed \$150,000 per award, without prior Board approval. HHSP is distinct from other programs in that, for each HHSP Contract, the year from which funds were awarded must be clearly identified within the Contract and the expenditure deadline is enforced through a lapse of funds. This results in the inability to amend an existing Contract with the same Subrecipient if the funds come from a different year and a new award must be approved.

This recommended authorization would help to ensure that HHSP funds are not lapsed because a Contract closes with a remaining balance of unexpended funds. All recommended awards would be subject to the Previous Participation Rule at 10 TAC §1.302, and would be approved or approved with conditions by EARAC prior to receipt of a Contract.

# 

# **BOARD ACTION REQUEST**

## **LEGAL DIVISION**

# **NOVEMBER 10, 2022**

Presentation, discussion, and possible action regarding the adoption of an Agreed Final Order concerning SA Union Pines II (HTC 02092 / CMTS 3243) and Rene O. Campos

# **RECOMMENDED ACTION**

WHEREAS, SA Union Pines II Apartments (HTC 02092 / CMTS 3243), The Village (HTC 0007T / CMTS 25), and Sterlingshire Apartments (HTC 03440 / CMTS 3427) (collectively, the "Properties"), were referred for an administrative penalty after April 1, 2021, for uncorrected findings of noncompliance relating to the applicable land use restriction agreements and associated statutory and rule requirements;

WHEREAS, the Properties are owned by SA Union Pines II, L.P., 2014 Baytown Village Lane, Ltd., and 2015 Houston Sterlingshire, LP, respectively (collectively the "Owners"), each of which is controlled by Rene O. Campos, the sole member of each general partner and the property management company, Eureka Multifamily Group, L.P.;

**WHEREAS,** all referred noncompliance for the Properties was resolved before an Enforcement Committee informal conference was set on September 27, 2022;

WHEREAS, nonetheless, in instances of repeated violation within a portfolio and in accordance with 10 TAC §2.401(e)(2)(a), Persons who Control five or more Actively Monitored Developments are to be referred for debarment if 50% of those developments are referred for an administrative penalty after April 1, 2021;

WHEREAS, Rene O. Campos controls five Actively Monitored Developments, three of which were referred for an administrative penalty after April 1, 2021, and are owned and managed by Mr. Campos's companies;

WHEREAS, at the Enforcement Committee informal conference on September 27, 2022, Rene O. Campos agreed, subject to Board approval, to enter into an Agreed Final Order; and

WHEREAS, Department staff has based its recommendations for an Agreed Final Order on the Department's rules for administrative penalties and debarment, and an assessment of each and all of the factors to be considered, applied specifically to the facts and circumstances present in this case.

NOW, therefore, it is hereby

**RESOLVED**, that an Agreed Final Order, conditionally dismissing the debarment referral for Rene O. Campos, but setting a one year probationary period that if any property in the Portfolio is referred for an administrative penalty during the probationary period, the Department shall set an informal conference with the Enforcement Committee for consideration of debarment in accordance with 10 TAC §2.401 for the ownership portfolio, and requiring payment of an administrative penalty of \$4,300 for SA Union Pines II, L.P., substantially in the form presented at this meeting, authorizing any non-substantive technical corrections, is hereby adopted as the order of this Board.

# **BACKGROUND**

In accordance with 10 TAC §2.401(e)(2)(a), Persons who Control five or more Actively Monitored Developments are to be referred for debarment if 50% of those developments are referred for an administrative penalty after April 1, 2021. Rene O. Campos controls five Actively Monitored Developments as listed below. Of those, SA Union Pines II Apartments, The Village, and Sterlingshire Apartments (collectively, the Referred Properties) were referred for an administrative penalty after April 1, 2021. Mr. Campos is the sole member of the general partner for each Owner, and controls the property management company, Eureka Multifamily Group, L.P (Eureka), which manages all three properties.

All referred noncompliance was corrected before an informal conference was set with the Enforcement Committee. However, analysis of the ownership portfolio was performed and identified the administrative penalty referral for SA Union Pines II Apartments as one that may have triggered debarment procedures under 10 TAC §2.401(e)(2)(a). Enforcement Committee Secretary requested an Owner Acknowledgment of Administrative Penalty Referral form, which Mr. Campos submitted on July 8, 2022, confirming the debarment analysis.

	Property	Owner	Role Start Date	Units	Location	Referred for penalty after 4/2021?
1	SA Union Pines II Apartments (HTC 02092 / CMTS 3243)	SA Union Pines II, L.P.	7/1/2009	152	San Antonio	Yes
2	The Village (HTC 0007T / CMTS 25)	2014 Baytown Village Lane, Ltd.	5/15/2014	210	Baytown	Yes
3	Sterlingshire Apartments (HTC 03440 / CMTS 3427)	2015 Houston Sterlingshire, LP	12/15/2015	200	Houston	Yes
4	SA Union Park (HTC 02093 / CMTS 3244)	SA Union Park II, L.P.	4/30/2009	100	San Antonio	No
5	Lucero (HTC 13252 / CMTS 4901)	2013 Travis Oak Creek, LP	1/7/2013	173	Austin	No

The following findings of noncompliance were referred for an administrative penalty. Final findings of noncompliance were resolved between January 3 and 24, 2022, after intervention

by the Enforcement Committee but before an informal conference was scheduled. Mr. Campos, could have avoided all three referrals if they had submitted 90-day good cause extension requests to the TDHCA Compliance Division before the original corrective action deadlines.

- The Village: 2021 file monitoring review was referred for an administrative penalty on December 8, 2021, after Eureka failed to submit any corrective documentation for an over-income household. Eureka had made a calculation mistake; employment income was below the income limit, but they had not incorporated child support income. Eureka submitted final corrections to the Enforcement Committee on January 5, 2022, fully correcting the noncompliance.
- 2. Sterlingshire Apartments: 2021 Uniform Physical Conditions Standards (UPCS) inspection was referred for an administrative penalty on December 8, 2021, after Eureka failed to submit any corrective documentation. Eureka submitted final corrections to the Enforcement Committee on January 3, 2022, fully correcting the noncompliance. This property is on an accelerated inspection schedule due to its inspection scores; a new UPCS inspection was performed on October 5, 2022, and has a corrective action deadline of January 9, 2023, to correct identified noncompliance.
- 3. SA Union Pines II Apartments: 2021 UPCS inspection was referred for an administrative penalty on December 29, 2021, after Eureka failed to submit any corrective documentation. Eureka submitted final corrections to the Enforcement Committee on January 24, 2022, fully correcting the noncompliance.

The Department has determined that debarment under 10 TAC §2.401(e)(2)(a) is discretionary. The purpose of this debarment rule is to stop Responsible Parties with a record of poor compliance practices from acquiring more TDHCA monitored properties or misusing TDHCA funds. For those with less severe penalty referrals, the intent was to pause growth while Responsible Parties implemented improvements to prevent recurrence. For those with a more egregious history, the intent was stop Responsible Parties from participating in Department programs long-term. For both scenarios, Department staff expected to see intentional and/or egregious noncompliance over a substantive period of time, and rising to the level that justifies debarment, with neglect or poor efforts made to correct despite receiving technical support and recommendations for improvement after each successive penalty referral. Although the Referred Properties all failed to submit timely corrections to the Compliance Division, the Enforcement Committee received all three referrals during the same month, leaving no time in between referrals to make improvements and determine whether changes were successful. All Referred Properties submitted complete corrections within a month of referral, and representatives for Eureka argue that the referrals were a discrete issue that has already been resolved. Their Vice President became ill and never returned to work, and the director of compliance was fired for incompetence. Eureka has implemented staffing changes, with levels of redundancy to prevent recurrence, and a chain of supervision to ensure timely and complete future corrective responses. They also hired an outside consultant to double-check for compliance.

Considering the curative efforts Eureka implemented, Debarment is extreme for the current circumstances. Nonetheless, there are multiple upcoming file monitoring review and inspection deadlines to determine if Eureka's efforts were successful. Therefore, the Enforcement Committee recommends an administrative penalty for the final penalty referral, SA Union Pines II Apartments, and a conditional debarment dismissal with a one-year probationary period that if any property in the Portfolio is referred for an administrative penalty during the probationary period, the Department shall set an informal conference with the Enforcement Committee for consideration of debarment in accordance with 10 TAC §2.401.

Consistent with direction from the Department's Enforcement Committee, an Agreed Final Order is recommended, assessing an administrative penalty of \$4,300 for SA Union Pines II Apartments, conditionally dismissing the debarment referral, and setting a one-year probationary period that if any property in the Portfolio is referred for an administrative penalty during the probationary period, the Department shall set an informal conference with the Enforcement Committee for consideration of debarment in accordance with 10 TAC §2.401. This order will be a reportable item of consideration under previous participation for any new award to the principals of the owner, except that the probationary period shall not be considered unless the Order is violated. Any other violation of the Order will result in the Enforcement Committee setting an informal conference to consider debarment in accordance with 10 TAC §2.401.

ENFORCEMENT ACTION AGAINST	§	BEFORE THE
SA UNION PINES II, L.P.	§ §	TEXAS DEPARTMENT OF
(HTC 02092 / CMTS 3243)	§	HOUSING AND COMMUNITY
AND RENE O. CAMPOS	§	AFFAIRS

## **AGREED FINAL ORDER**

#### General Remarks and official action taken:

On this 10<sup>th</sup> day of November, 2022, the Governing Board (Board) of the Texas Department of Housing and Community Affairs (TDHCA or Department) considered the matter of whether enforcement action should be taken against **SA UNION PINES II, L.P.,** a Texas limited liability company (Respondent) and **RENE O. CAMPOS**.

This Agreed Order is executed pursuant to the authority of the Administrative Procedure Act (APA), Tex. Gov't Code §2001.056, which authorizes the informal disposition of contested cases. In a desire to conclude this matter without further delay and expense, the Board and Respondent agree to resolve this matter by this Agreed Final Order. The Respondent agrees to this Order for the purpose of resolving this proceeding only and without admitting or denying the findings of fact and conclusions of law set out in this Order.

Upon recommendation of the Enforcement Committee, the Board makes the following findings of fact and conclusions of law and enters this Order:

#### **WAIVER**

Respondent acknowledges the existence of their right to request a hearing as provided by Tex. Gov't Code §2306.044, and to seek judicial review, in the District Court of Travis County, Texas, of any order as provided by Tex. Gov't Code §2306.047. Pursuant to this compromise and settlement, the Respondent waives those rights and acknowledges the jurisdiction of the Board over Respondent.

# FINDINGS OF FACT (FOF)

#### Jurisdiction:

1. During 2002, SA Union Pines II, L.P. was awarded an allocation of Low Income Housing Tax Credits by the Board, in an annual amount of \$640,106 to acquire, rehabilitate, and operate SA Union Pines Apartments (HTC file No. 02092 / CMTS No. 3243).

- 2. SA Union Pines II, L.P. signed a land use restriction agreement (SA Union Pines II LURA) regarding the Property. The LURA was effective December 31, 2004, and filed of record on August 4, 2005 under Document Number 20050176920 in the Official Public Records of Real Property of Bexar County, Texas. In accordance with Section 2 of the LURA, the LURA is a restrictive covenant/deed restriction encumbering the Property and binding on all successors and assigns for the full term of the LURA.
- 3. On July 1, 2009, 2008 South Antonio Pines GP, LLC acquired the general partnership interests, and 2021 S. Hackberry, LLC acquired the limited partnership interests in Respondent. Both entities are solely controlled by Rene O. Campos.
- 4. In accordance with Section 2 of the LURA, the LURA is a restrictive covenant/deed restriction encumbering the property and binding on all successors and assigns for the full term of the LURA.
- 5. Altogether, Rene O. Campos controls five Actively Monitored Developments (collectively, the Eureka Portfolio), with a sixth property that will become active once TDHCA starts compliance monitoring:

	Property	Owner	Actively Monitored Development?
1	SA Union Pines II Apartments (HTC 02092 / CMTS 3243)	SA Union Pines II, L.P.	Yes.
2	The Village (HTC 0007T / CMTS 25)	2014 Baytown Village Lane, Ltd.	Yes.
3	Sterlingshire Apartments (HTC 03440 / CMTS 3427)	2015 Houston Sterlingshire, LP	Yes.
4	SA Union Park (HTC 02093 / CMTS 3244)	SA Union Park II, L.P.	Yes.
5	Lucero (HTC 13252 / CMTS 4901)	2013 Travis Oak Creek, LP	Yes.
6	Houston 150 Bayou (HTC 21038 / CMTS 5782)	2021 Houston 150 MF Housing, LP	No. New construction, pending completion.

- 6. Eureka Multifamily Group, L.P. manages the Eureka Portfolio, and is solely controlled by Rene O. Campos.
- 7. Respondent is subject to the regulatory authority of TDHCA.

# *Compliance Violations*<sup>1</sup>:

- 8. A Uniform Physical Condition Standards (UPCS) inspection was conducted at SA Union Pines II Apartments on July 7, 2021. Inspection reports showed numerous serious property condition violations, a violation of 10 TAC §10.621 (Property Condition Standards). Notifications of noncompliance were sent and a December 20, 2021, corrective action deadline was set. No corrections were submitted and the violations at Exhibit 1 were referred for an administrative penalty on December 29, 2021. This was the third administrative penalty referral for the Eureka Portfolio after April 1, 2021, crossing the fifty percent debarment referral threshold under 10 TAC §2.401(e)(2)(a) (Debarment from Participation in Programs Administered by the Department). Final evidence of correction was submitted to the Department on January 24, 2022, fully correcting the noncompliance.
- 9. The above UPCS violations are considered fully resolved at the time of this order.

#### **CONCLUSIONS OF LAW**

- 1. The Department has jurisdiction over this matter pursuant to Tex. Gov't Code §\$2306.041-.0503, Tex. Gov't Code §2306.0504, and 10 TAC Chapter 2.
- 2. Respondent is a "housing sponsor" as that term is defined in Tex. Gov't Code §2306.004(14).
- 3. Rene O. Campos is a "Responsible Party" as that term is defined in 10 TAC §2.102(1).
- 4. Pursuant to IRC §42(m)(1)(B)(iii), housing credit agencies are required to monitor for noncompliance with all provisions of the IRC and to notify the Internal Revenue Service of such noncompliance.
- 5. Pursuant to Tex. Gov't Code Chapter 2306, Subchapter DD and Tex. Gov't Code §2306.185, TDHCA is authorized to make Housing Tax Credit Allocations for the State of Texas and is required to monitor to ensure compliance.
- 6. Pursuant to 10 TAC §10.621(a), the Department has adopted HUD's Uniform Physical Condition Standards as the standard for its physical inspections.
- 7. Respondent violated 10 TAC §10.621 in 2021, and I.R.C. §42, as amended, by failing to comply with HUD's Uniform Physical Condition Standards when major violations were discovered and not timely corrected.

\_

<sup>&</sup>lt;sup>1</sup> Within this Agreed Final Order, all references to violations of TDHCA Compliance Monitoring rules at 10 TAC Chapter 10 refers to the versions of the code in effect at the time of the compliance monitoring reviews and/or inspections that resulted in recording each violation. All past violations remain violations under the current code and all interim amendments.

- 8. Because Respondent is a housing sponsor with respect to the Property, and has violated TDHCA rules, the Board has personal and subject matter jurisdiction over Respondent pursuant to Tex. Gov't Code §2306.041 and §2306.267.
- Because Respondent is a housing sponsor, TDHCA may order Respondent to perform or refrain from performing certain acts in order to comply with the law, TDHCA rules, or the terms of a contract or agreement to which Respondent and TDHCA are parties, pursuant to Tex. Gov't Code §2306.267.
- 10. Because Respondent has violated rules promulgated pursuant to Tex. Gov't Code §2306.053 and has violated agreements with the Agency to which Respondent is a party, the Agency may impose an administrative penalty pursuant to Tex. Gov't Code §2306.041.
- 11. An administrative penalty of \$4,300 is an appropriate penalty in accordance with 10 TAC Chapter 2.
- 12. Pursuant to Tex. Gov't. Code §2306.0504(B), the Department may debar a person from participation in a Department program on the basis of the person's past failure to comply with any condition imposed by the Department in the administration of its programs.
- 13. Conditional dismissal of the debarment referral with a one-year probationary period that if any property in the Portfolio is referred for an administrative penalty during the probationary period, the Department shall set an informal conference with the Enforcement Committee for consideration of debarment in accordance with 10 TAC §2.401 is appropriate in accordance with 10 TAC Chapter 2.

Based upon the foregoing findings of fact and conclusions of law, and an assessment of the factors set forth in Tex. Gov't Code §2306.042 to be considered in assessing such penalties as applied specifically to the facts and circumstances present in this case, the Governing Board of the Texas Department of Housing and Community Affairs orders the following:

**IT IS HEREBY ORDERED** that Respondent is assessed an administrative penalty in the amount of \$4,300 for noncompliance at SA Union Pines Apartments.

**IT IS FURTHER ORDERED** that Respondent shall pay and is hereby directed to pay the \$4,300 administrative penalty by check payable to the "Texas Department of Housing and Community Affairs" on or before December 12, 2022, to the following address:

If via overnight mail (FedEx, UPS):	If via USPS:
TDHCA	TDHCA
Attn: Ysella Kaseman	Attn: Ysella Kaseman
221 E 11 <sup>th</sup> St	P.O. Box 13941
Austin, Texas 78701	Austin, Texas 78711

**IT IS FURTHER ORDERED** that the debarment referral under 10 TAC §2.401(e)(2)(A) is conditionally dismissed in accordance with 10 TAC §2.401(i)(5).

**IT IS FURTHER ORDERED** that as a condition of the debarment dismissal, properties in the Portfolio must not be referred for an administrative penalty for file monitoring or Uniform Physical Condition Standards (UPCS) noncompliance during a one-year probationary period, beginning on the date the TDHCA Board approves this Agreed Final Order.

IT IS FURTHER ORDERED that timely correction of future compliance violations shall be determined in accordance with 10 TAC §10.602 (Notice to Owners and Corrective Action Periods). Any corrective documentation that is not submitted on or before a compliance monitoring deadline will be considered untimely and will be referred for an administrative penalty, provided that Respondent did not request and receive an extension from the TDHCA Compliance Division in accordance with the above rule.

IT IS FURTHER ORDERED that if any property in the Portfolio is referred for an administrative penalty during the probationary period, the Department shall set an informal conference with the Enforcement Committee for consideration of debarment in accordance with 10 TAC §2.401.

**IT IS FURTHER ORDERED** that for purposes of Previous Participation Reviews conducted by the Department, the probationary period herein shall not be considered for new Department financing and assistance opportunities unless there is a new administrative penalty referral during that period.

**IT IS FURTHER ORDERED** that Respondent shall follow the requirements of 10 TAC §10.406, a copy of which is included at Exhibit 2, and obtain approval from the Department prior to consummating a sale of the property, if contemplated.

**IT IS FURTHER ORDERED** that the terms of this Agreed Final Order shall be published on the TDHCA website.

[Remainder of page intentionally blank]

Approved by the Governing Board of TDHCA on November 10, 2022.

	Ву:
	Name: Leo Vasquez
	Title: Chair of the Board of TDHCA
	Ву:
	Name: James "Beau" Eccles
	Title: Secretary of the Board of TDHCA
THE CTATE OF TEVAC	s.
THE STATE OF TEXAS	
COUNTY OF TRAVIS	§ §
appeared Leo Vasqu	ersigned notary public, on this 10th day of November 2022, personally lez, proved to me to be the person whose name is subscribed to the and acknowledged to me that he executed the same for the purposes and expressed.
(Seal)	
	Notary Public, State of Texas
THE STATE OF TEXAS	§
	§
COUNTY OF TRAVIS	§
appeared James "Bea	ersigned notary public, on this 10th day of November, 2022, personally au" Eccles, proved to me to be the person whose name is subscribed to the and acknowledged to me that he executed the same for the purposes and expressed.
(Seal)	
(Seai)	
	Notary Public, State of Texas

STATE OF TEXAS §	
COUNTY OF §	
this day personally appeared Rene O. Can one: personally known / driver's license / personally known instrument, and acknown	notary public in and for the State of, on npos, known to me or proven to me through <u>circle</u> <u>bassport</u> to be the person whose name is subscribed redged to me that he executed the same for the essed, who being by me duly sworn, deposed as
1. "My name is Rene O. Campos, I am of personally acquainted with the facts her	sound mind, capable of making this statement, and ein stated.
	outh Antonio Pines GP, LLC, the general partner for Use Restriction Agreement monitored by the TDHCA orized to execute this document.
	enters into this Agreed Final Order, and agrees with e of the foregoing Agreed Order by the Board of the nunity Affairs."
RESPO	ONDENT:
SA UN	IION PINES II, L.P., a Texas limited partnership
	<b>2008 SOUTH ANTONIO PINES GP, LLC</b> , a Texas limited liability company, its general partner
	Ву:
	Name: Rene O. Campos
	Title: Managing Member
Given under my hand and seal of office this	day of, 2022.
Signature of Notary Public	_
Printed Name of Notary Public	
NOTARY PUBLIC IN AND FOR THE STATE OF	
My Commission Expires:	

STATE OF TEXAS §	
\$ COUNTY OF\$	
this day personally appeared Rene O. Car one: personally known / driver's license / y to the foregoing instrument, and acknow	notary public in and for the State of, on mpos, known to me or proven to me through <u>circle</u> <u>bassport</u> to be the person whose name is subscribed vledged to me that he executed the same for the ressed, who being by me duly sworn, deposed as
1. "My name is Rene O. Campos, I am of personally acquainted with the facts her	sound mind, capable of making this statement, and ein stated.
2. I control the properties listed in Finding	of Fact 5 of this Agreed Final Order.
3. I understand and consent to the one-y outlined in this Agreed Final Order."	ear probationary period for the Eureka Portfolio, as
	Ву:
	Name: Rene O. Campos
Given under my hand and seal of office this	s day of, 2022.
Signature of Notary Public	
Printed Name of Notary Public	
NOTARY PUBLIC IN AND FOR THE STATE OF	<u> </u>
My Commission Expires:	

Exhibit 1
UPCS Violations at SA Union Pines II

Building	Unit	Inspectable Item	Deficiency	Level	Note
Bldg 1	105	Walls	Peeling/Needs Paint	L1	Bdr wall
Bldg 11	Building Exterior	Health & Safety	Electrical Hazards - Exposed Wires/Open Panels	L3	Fixture hanging outside unit (RDI)
Bldg 11	1102	Doors	Damaged Frames/Threshold/Lintels/Trim	L3	Front door
Bldg 13	1303	Doors	Damaged Hardware/Locks	L3	Strike pl front door
Bldg 13	1303	Doors	Damaged Surface (Holes/Paint/Rusting)	L3	Front door
Bldg 13	1303	Kitchen	Cabinets - Missing/Damaged	L2	Drawer facing
Bldg 14	1404	Ceiling	Peeling/Needs Paint	L2	Bdr 3 and bath 2
Bldg 16	1601	Health & Safety	Infestation - Insects	L3	Roaches bdrm
Bldg 16	1601	Walls	Peeling/Needs Paint	L1	Hall
Bldg 19	1903	Ceiling	Peeling/Needs Paint	L2	Ceiling kitchen
Bldg 2	202	Kitchen	Countertops - Missing/Damaged	L2	Damaged
Bldg 21	2101	Ceiling	Mold/Mildew/Water Stains/Water Damage	L3	Hall bath
Bldg 21	2101	Health & Safety	Hazards - Tripping	L3	Cable cord
Bldg 22	2201	Ceiling	Peeling/Needs Paint	L2	Living room
Bldg 22	2201	Health & Safety	Emergency Fire Exits - Emergency/Fire Exits Blocked/Unusable	L3	Bdr 1 (RDI)
Bldg 22	2201	Walls	Damaged	L2	Bath
Bldg 24	2403	Ceiling	Peeling/Needs Paint	L2	Kitchen
Bldg 24	2403	Doors	Damaged Frames/Threshold/Lintels/Trim	L3	Front door
Bldg 24	2403	Doors	Damaged Surface (Holes/Paint/Rusting)	L3	Hall bath
Bldg 24	2403	Walls	Damaged	L2	Hall
Bldg 31	3104	Doors	Damaged Frames/Threshold/Lintels/Trim	L3	Front door
Bldg 31	3104	Health & Safety	Infestation - Insects	L3	Kitchen
Bldg 31	3104	Kitchen	Dishwasher/Garbage Disposal - Inoperable	L2	Disposal
Bldg 9	908	Ceiling	Peeling/Needs Paint	L1	Kitchen

#### Exhibit 2

#### **Texas Administrative Code**

TITLE 10 COMMUNITY DEVELOPMENT

PART 1 TEXAS DEPARTMENT OF HOUSING AND COMMUNITY AFFAIRS

CHAPTER 10 UNIFORM MULTIFAMILY RULES

SUBCHAPTER E POST AWARD AND ASSET MANAGEMENT REQUIREMENTS

RULE §10.406 Ownership Transfers (§2306.6713)

- (a) Ownership Transfer Notification. All multifamily Development Owners must provide written notice and a completed Ownership Transfer packet, if applicable, to the Department at least 45 calendar days prior to any sale, transfer, or exchange of the Development or any portion of or Controlling interest in the Development. Except as otherwise provided herein, the Executive Director's prior written approval of any such transfer is required. The Executive Director may not unreasonably withhold approval of the transfer requested in compliance with this section.
- (b) Exceptions. The exceptions to the ownership transfer process in this subsection are applicable.
- (1) A Development Owner shall be required to notify the Department but shall not be required to obtain Executive Director approval when the transferee is an Affiliate of the Development Owner with no new Principals or the transferee is a Related Party who does not Control the Development and the transfer is being made for estate planning purposes.
- (2) Transfers that are the result of an involuntary removal of the general partner by the investment limited partner do not require advance approval but must be reported to the Department as soon as possible due to the sensitive timing and nature of this decision. In the event the investment limited partner has proposed a new general partner or will permanently replace the general partner, a full Ownership Transfer packet must be submitted.
- (3) Changes to the investment limited partner, non-Controlling limited partner, or other non-Controlling partners affiliated with the investment limited partner do not require Executive Director approval. A General Partner's acquisition of the interest of the investment limited partner does not require Executive Director approval, unless some other change in ownership is occurring as part of the same overall transaction.
- (4) Changes resulting from foreclosure do not require advance approval but acquiring parties must notify the Department as soon as possible of the revised ownership structure and ownership contact information. (c) General Requirements.
- (1) Any new Principal in the ownership of a Development must be eligible under §11.202 of Subchapter C (relating to Ineligible Applicants and Applications). In addition, Persons and Principals will be reviewed in accordance with Chapter 1, Subchapter C of this title (relating to Previous Participation and Executive Award Review and Advisory Committee).
- (2) Changes in Developers or Guarantors must be addressed as non-material amendments to the application under §10.405 of this subchapter (relating to Amendments and Extensions).
- (3) To the extent an investment limited partner or its Affiliate assumes a Controlling interest in a Development Owner, such acquisition shall be subject to the Ownership Transfer requirements set forth herein. Principals of the investment limited partner or Affiliate will be considered new Principals and will be reviewed as stated under paragraph (1) of this subsection.
- (4) Simultaneous transfer or concurrent offering for sale of the General Partner's and Limited Partner's control and interest will be subject to the Ownership Transfer requirements set forth herein and will trigger a Right of First Refusal, if applicable.
- (d) Transfer Actions Warranting Debarment. If the Department determines that the transfer, involuntary removal, or replacement was due to a default by the General Partner under the Limited Partnership Agreement, or other detrimental action that put the Development at risk of failure or the Department at risk for financial exposure as a result of non-compliance, staff will refer the matter to the Enforcement

Committee for debarment consideration pursuant to §2.401 of this title (relating to Enforcement, Debarment from Participation in Programs Administered by the Department). In addition, a record of transfer involving Principals in new proposed awards will be reported and may be taken into consideration in accordance with Chapter 1, Subchapter C of this title (relating to Previous Participation and Executive Award Review and Advisory Committee), prior to recommending any new financing or allocation of credits.

- (e) Transfers Prior to 8609 Issuance or Construction Completion. Prior to the issuance of IRS Form(s) 8609 (for Housing Tax Credits) or the completion of construction (for all Developments funded through other Department programs), an Applicant may request an amendment to its ownership structure to add Principals. The party(ies) reflected in the Application as having Control must remain in the ownership structure and retain Control, unless approved otherwise by the Executive Director. A development sponsor, General Partner or Development Owner may not sell the Development in whole or voluntarily end their Control prior to the issuance of 8609s.
- (f) Nonprofit Organizations. If the ownership transfer request is to replace a nonprofit organization within the Development ownership entity, the replacement nonprofit entity must adhere to the requirements in paragraph (1) or (2) of this subsection.
- (1) If the LURA requires ownership or material participation in ownership by a Qualified Nonprofit Organization, and the Development received Tax Credits pursuant to §42(h)(5) of the Code, the transferee must be a Qualified Nonprofit Organization that meets the requirements of §42(h)(5) of the Code and Tex. Gov't Code §2306.6706, if applicable, and can demonstrate planned participation in the operation of the Development on a regular, continuous, and substantial basis.
- (2) If the LURA requires ownership or material participation in ownership by a nonprofit organization or CHDO, the Development Owner must show that the transferee is a nonprofit organization or CHDO, as applicable, that complies with the LURA. If the transferee has been certified as a CHDO by TDHCA prior to 2016 or has not previously been certified as a CHDO by TDHCA, a new CHDO certification package must be submitted for review. If the transferee was certified as a CHDO by TDHCA after 2016, provided no new federal guidance or rules concerning CHDO have been released and the proposed ownership structure at the time of review meets the requirements in 24 CFR Part 92, the CHDO may instead submit a CHDO Self-Certification form with the Ownership Transfer package.
- (3) Exceptions to paragraphs (1) and (2) of this subsection may be made on a case by case basis if the Development (for MFDL) is past its Federal Affordability Period or (for HTC Developments) is past its Compliance Period, was not reported to the IRS as part of the Department's Nonprofit Set Aside in any HTC Award year, and follows the procedures outlined in §10.405(b)(1) (5) of this subchapter. The Board must find that:
- (A) The selling nonprofit is acting of its own volition or is being removed as the result of a default under the organizational documents of the Development Owner;
- (B) The participation by the nonprofit was substantive and meaningful during the full term of the Compliance Period but is no longer substantive or meaningful to the operations of the Development; and
- (C) The proposed purchaser is an affiliate of the current Owner or otherwise meets the Department's standards for ownership transfers.
- (g) Historically Underutilized Business (HUB) Organizations. If a HUB is the general partner or special limited partner of a Development Owner and it determines to sell its ownership interest, after the issuance of IRS Form(s) 8609, the purchaser of that partnership interest or the general or special limited partner is not required to be a HUB as long as the LURA does not require it or the procedure described in §10.405(b)(1) of this subchapter has been followed and approved. The removal of a HUB requirement prior to filing of IRS Form(s) 8609 is subject to the procedure described in §10.405(b)(2) of this subhapter.
- (h) Documentation Required. A Development Owner must submit documentation requested by the Department to enable the Department to understand fully the facts and circumstances pertaining to the transfer and the effects of approval or denial. Documentation must be submitted as directed in the Post Award Activities Manual, which includes but is not limited to:
- (1) A written explanation outlining the reason for the request;

- (2) Ownership transfer information, including but not limited to the type of sale, terms of any new financing introduced as a result of the transfer, amount of Development reserves to transfer in the event of a property sale, and the prospective closing date;
- (3) Pre and post transfer organizational charts with TINs of each organization down to the level of natural persons in the ownership structure as described in §11.204(13)(B) of Subchapter C of this title (relating to Required Documentation for Application Submission);
- (4) A list of the names and contact information for transferees and Related Parties;
- (5) Previous Participation information for any new Principal as described in §11.204(13)(C) of this title (relating to Required Documentation for Application Submission);
- (6) Agreements among parties associated with the transfer;
- (7) Owners Certifications with regard to materials submitted as further described in the Post Award Activities Manual;
- (8) Detailed information describing the organizational structure, experience, and financial capacity of any party holding a controlling interest in any Principal or Controlling entity of the prospective Development Owner;
- (9) Evidence and certification that the tenants in the Development have been notified in writing of the proposed transfer at least 30 calendar days prior to the date the transfer is approved by the Department. The ownership transfer approval letter will not be issued until this 30-day period has expired; and
- (10) Any required exhibits and the list of exhibits related to specific circumstances of transfer or Ownership as detailed in the Post Award Activities Manual.
- (i) Once the Department receives all necessary information under this section and as required under the Post Award Activities Manual, staff shall initiate a qualifications review of a transferee, in accordance with Chapter 1, Subchapter C of this title (relating to Previous Participation and Executive Award Review and Advisory Committee), to determine the transferee's past compliance with all aspects of the Department's programs, LURAs and eligibility under this chapter and §11.202 of this title (relating to Ineligible Applicants and Applications).
- (j) Credit Limitation. As it relates to the Housing Tax Credit amount further described in §11.4(a) of this title (relating to Tax Credit Request and Award Limits), the credit amount will not be applied in circumstances described in paragraphs (1) and (2) of this subsection:
- (1) In cases of transfers in which the syndicator, investor or limited partner is taking over ownership of the Development and not merely replacing the general partner; or
- (2) In cases where the general partner is being replaced if the award of credits was made at least five years prior to the transfer request date.
- (k) Penalties, Past Due Fees and Underfunded Reserves. The Development Owner must comply with any additional documentation requirements as stated in Subchapter F of this chapter (relating to Compliance Monitoring) and Subchapter G of this chapter (relating to Affirmative Marketing Requirements and Written Policies and Procedures). The Development Owner on record with the Department will be liable for any penalties or fees imposed by the Department (even if such penalty can be attributable to the new Development Owner) unless an ownership transfer has been approved by the Department. In the event a transferring Development has a history of uncorrected UPCS violations, ongoing issues related to keeping housing sanitary, safe, and decent, an account balance below the annual reserve deposit amount as specified in §10.404(a) of this subchapter (relating to Replacement Reserve Accounts), or that appears insufficient to meet capital expenditure needs as indicated by the number or cost of repairs included in a PNA or SCR, the prospective Development Owner may be required to establish and maintain a replacement reserve account or increase the amount of regular deposits to the replacement reserve account by entering into a Reserve Agreement with the Department. The Department may also request a plan and timeline relating to needed repairs or renovations that will be completed by the departing and/or incoming Owner as a condition to approving the Transfer. A PNA or SCR may be requested if one has not already been received under §10.404 of this subchapter.

(I) Ownership Transfer Processing Fee. The ownership transfer request must be accompanied by the corresponding ownership transfer fee as outlined in §11.901 of this title (relating to Fee Schedule).

Source Note: The provisions of this §10.406 adopted to be effective February 3, 2022, 47 TexReg 266

# 1m

#### **BOARD ACTION REQUEST**

#### **MULTIFAMILY FINANCE DIVISION**

#### **NOVEMBER 10, 2022**

Presentation, discussion, and possible action on multiple requests for return and reallocation of tax credits under 10 TAC §11.6(5) related to Credit Returns Resulting from Force Majeure Events for Applications awarded in the 2021 competitive 9% tax credit round

21061	Magnolia Lofts
21064	Fiesta Trails
21101	Longview Crossing
21104	Heritage at Abilene
21113	San Angelo Crossing
21185	Weslaco Village

# **RECOMMENDED ACTION**

**WHEREAS,** the above listed developments were awarded 9% housing tax credits during the 2021 competitive Application round;

WHEREAS, staff executed Carryover Allocation Agreements with the Development Owners, which included certifications from the Development Owners that each building for which the allocations were made would be placed in service by December 31, 2023;

WHEREAS, the Department received requests from the Development Owners to extend the placement in service deadline under the provisions of 10 TAC §11.6(5) related to Credit Returns Resulting from Force Majeure Events;

**WHEREAS,** other than in situations covered by force majeure, the Department lacks authority to extend federal deadlines for placement in service; and

**WHEREAS,** the Development Owners have presented evidence that relief under force majeure is appropriate;

## NOW, therefore, it is hereby

**RESOLVED**, the requests for treatment under an application of the force majeure rule are approved, with the 2021 Qualified Allocation Plan and Uniform Multifamily Rules, and the 2022 Program Calendar applicable to the Developments.

## **BACKGROUND**

Awards of Competitive (9%) Housing Tax Credits were approved by the Board for the above-listed developments in 2021. Staff executed Carryover Allocation Agreements with the Development Owners which included a certification from the Development Owners that documentation for the 10% Test would be submitted by a set date, and, in order to satisfy the requirements of §42 of the Internal Revenue Code, each building for which the allocations were made would be placed in service by December 31, 2023. The Department received requests from the Development Owners to extend the placement in service deadline under the provisions of 10 TAC §11.6(5) related to Credits Returns Resulting from Force Majeure Events. Staff determined that this effective "extension" of the 10% Test deadline due to Force Majeure events was appropriate under these circumstances.

Per 10 TAC §11.6(5) of the Qualified Allocation Plan (QAP), related to Credits Returns Resulting from Force Majeure Events, a Development Owner is allowed to return issued credits within three years of award, and have those credits re-allocated to the Development outside of the usual regional allocation system if all of the requirements of the subsection are met. Per 10 TAC §11.6(5), the Department's Governing Board may approve the execution of a current program year Carryover Allocation Agreement regarding the returned credits with the Development Owner that returned such credits only if:

(A) The credits were returned as a result of "Force Majeure" events that occurred before issuance of Forms 8609. Force Majeure events are the following sudden and unforeseen circumstances outside the control of the Development Owner: acts of God such as fire, tornado, flooding, significant and unusual rainfall or subfreezing temperatures, or loss of access to necessary water or utilities as a direct result of significant weather events; explosion; vandalism; orders or acts of military authority; unrelated party litigation; changes in law, rules, or regulations; national emergency or insurrection; riot; acts of terrorism; supplier failures; or materials or labor shortages. If a Force Majeure event is also a presidentially declared disaster, the Department may treat the matter under the applicable federal provisions. Force Majeure events must make construction activity impossible or materially impede its progress.

The Development Owners have communicated to staff that rising construction costs, labor shortages, supply chain issues, inflation and interest rate increases have impacted the construction timelines.

Staff has determined there is sufficient evidence of "sudden and unforeseen circumstances outside the control of the Development Owner . . . [regarding] supplier failures; or materials or labor shortages," as described in 10 TAC §11.6(5), for the Department to treat the Developments under an application of the force majeure rule. If the Board approves the request to consider these force majeure events, the Development Owners will return the awarded credits and execution of a 2022 Carryover Allocation Agreement will result in a new award and a new placed in service deadline of December 31, 2024, for the Developments, with a new 10% Test deadline of July 1, 2023. The 2021 Qualified Allocation Plan and Uniform Multifamily Rules will be applicable to the Developments for the purposes of the force majeure event.

If the Board denies the requests regarding the force majeure events, the date by which the denied Developments must be placed in service will remain as previously agreed. Because the Development Owners have anticipated not meeting the placed in service deadline, the credits are expected to be returned. If the Development Owners returns the credits, the credits would first be made available in the subregions from which they were originally awarded, pursuant to 10 TAC §11.6(2), related to returned credits. If there are pending Applications on the 2022 or 2023 (depending on when the credits are returned) waiting list from the relevant subregions, the next Application would be awarded, assuming there are enough credits to make the award. If there are not enough credits in the subregion to make an award, the credits will go into the statewide collapse and contribute the next award.

Staff recommends the Board approve the requests for treatment under an application of the force majeure rule for the Developments. Approval of this request does not change any federal or state deadlines for MFDL.



15727 Anthem Parkway, Suite 308 San Antonio, Texas 78249 Phone 210.487.7878 www.nrpgroup.com

October 27, 2022

Mr. Cody Campbell
Director of Multifamily Programs
Texas Department of Housing and Community Affairs
221 E. 11<sup>th</sup> Street
Austin, Texas 78701

RE: Request for 10% Test Deadline Extension Pursuant to Force Majeure / Magnolia Lofts (#21061)

Dear Mr. Campbell,

In July of 2021, Magnolia Lofts Ltd. (the "Owner") received an allocation of 9% Housing Tax Credits from the Texas Department of Housing and Community Affairs ("TDHCA") for the construction of Magnolia Lofts (the "Development") located in Fort Worth, Texas. The Development was scheduled to break ground this Summer, however extraordinary events facing the construction and financing industries have delayed the anticipated start date. The Owner respectfully requests a reallocation of tax credits under Section 11.6(5) of the QAP relating to Force Majeure.

#### **Background Information**

The Development is located in Fort Worth, Texas and consists of 67 units, 60 of which will be rent and income restricted between 30%-60% of the area median income. The Development is a partnership with the Tarrant County Hospital District and will help merge healthcare and housing, creating a transformational living experience for future residents. Since the initial tax credit application was submitted in March 2021, incredible volatility has impacted the construction and financial markets. Labor and material shortages, delays, inflation, and interest rate hikes have led to a funding gap that could not have been anticipated at the time of application. This has led to delays as the Owner worked to identify gap funding and negotiate better financing.

#### **Path Forward**

While the Internal Revenue Service issued Notice 2022-52 extending the placed-in-service deadline for the Development, the Owner is still required to meet the 10% Test deadline of December 31, 2022. The Owner has identified alternative funding sources and is fortunate to be on path to starting construction within the coming months. However, more time is required to finalize these new funding sources, including a multifamily direct loan application which is awaiting final TDHCA Board approval.

#### **Conclusion**

The Owner respectfully requests more time to meet the 10% Test deadline through a reallocation of credits. If any additional information is required, please feel free to contact me directly. As always, I sincerely appreciate your willingness and prompt attention to this matter.

Max Whipple

Vice President of Development



15727 Anthem Parkway, Suite 308 San Antonio, Texas 78249 Phone 210.487.7878 www.nrpgroup.com

October 27, 2022

Mr. Cody Campbell
Director of Multifamily Programs
Texas Department of Housing and Community Affairs
221 E. 11<sup>th</sup> Street
Austin, Texas 78701

RE: Request for 10% Test Deadline Extension Pursuant to Force Majeure / Fiesta Trails (#21064)

Dear Mr. Campbell,

In July of 2021, Fiesta Trails Ltd. (the "Owner") received an allocation of 9% Housing Tax Credits from the Texas Department of Housing and Community Affairs ("TDHCA") for the construction of Fiesta Trails (the "Development") located in San Antonio, Texas. The Development has experienced delays due to the extraordinary events facing the construction and financing environment. The Owner respectfully requests a reallocation of tax credits under Section 11.6(5) of the QAP relating to Force Majeure.

# **Background Information**

The Development is located in San Antonio, Texas and consists of 60 units, all of which will be rent and income restricted between 30%-60% of the area median income. Since the initial tax credit application was submitted in March 2021, incredible volatility has impacted the construction and financial markets. Labor shortages, material shortages and delays, inflation, and interest rate hikes have led to a funding gap that could not have been anticipated. This has led to delays as the Owner worked to identify gap funding and negotiate better financing.

#### **Path Forward**

While the Internal Revenue Service issued Notice 2022-52 extending the placed-in-service deadline for the Development, the Owner is still required to meet the 10% Test deadline of December 31, 2022. The Owner has identified alternative funding sources and is fortunate to be on path to starting construction within the coming months. However, more time is required to finalize these new funding sources, including a multifamily direct loan application which is awaiting final TDHCA Board approval.

# Conclusion

The Owner respectfully requests more time to meet the 10% Test deadline through a reallocation of credits. If any additional information is required, please feel free to contact me directly. As always, I sincerely appreciate your willingness and prompt attention to this matter.

Nicholas Walsh

Vice President of Development

# COBBLESTONE DEVELOPMENT, LLC

October 21st, 2022

Cody Campbell
Director of Multifamily Finance
P.O. Box 13941
Austin, Texas 78701-394
Cody.campbell@tdhca.state.tx.us

RE: Longview Crossing # 21101

Dear Mr. Campbell:

Longview Crossing was awarded 9% Housing Tax Credits in 2021. We are writing today to request a placed in-service extension and an extension of the 10% Test under the force majeure provisions in the Qualified Allocation Plan. We are experiencing force majeure events that are materially impeding our progress on construction, specifically labor shortages and material shortages. Additionally, the rising interest rates have had a significant impact on our budget.

Hamilton Builders Contracting, LLC, the primary subcontractor for Longview Crossing, reports material shortages which are causing significant cost increases. When the tax credit application was submitted, the total construction contract was expected to be \$8,818,021. The most recent estimate is \$10,513,314, an almost 19% increase over the 18-month period from application to current. We have seen significant increases in the costs of plumbing, concrete, roofing, steel and appliances.

Hamilton has provided cost estimations for the project several times during the design process, including at the time of original application. With each subsequent estimation, the development team and Hamilton have collectively worked to find opportunities for value engineering but have been unsuccessful in achieving any significant net savings. With each estimation, overall pricing continues to rise.

We also have seen a significant increase in construction costs between September 2021 and October 2022. All construction materials have increased significantly in cost and there continue to be increases labor charges due to mechanical, electrical, and plumbing trades labor shortages and supply chain issues. We are working diligently to value engineer and mitigate for as many of these increases as possible, while striving to maintain a high-quality housing development.

Shortages in the supply chain have especially impacted electrical materials, causes significant delays at other projects we are developing, with no relief in sight. Other specific materials items that have resulted in construction delays are elevators parts and state inspections, truss design and deliveries, design and manufacturing of storm infrastructure and cabinet, countertop, and flooring shipments as containers have been delayed coming into ports.

Another difficulty we are facing is rising interest rates. At application, the interest rate on our permanent financing was expected to be 4.50%. At this time, the rate is expected to be 7.00%.

This increased interest rate reduces the amount of a mortgage we qualify for and further increases our financing gap.

To cover these unforeseen increased costs, and ensure that our Development remains financially feasible, we have applied for Multifamily Direct Loan funding through TDHCA. We have completed all application processes to secure additional financing.

We anticipate a 14-month construction period, however, we are not able to commence construction until we close on all financing. The investor has yet to be determined but it in order to secure credit approval to close, any investor requires a cushion of 60 to 90 days from the scheduled construction completion date and the placed-in-service deadline. We are hoping to close on the construction financing in March of 2023. Based on the proposed 14-month construction schedule (see attachment), we will miss the Placed-in-Service Deadline of December 31, 2023, for a 2021 Award. Based on the reasons set out in this letter, our situation is consistent with other force majeure approvals granted by the TDHCA Board, and we are requesting to extend the deadline until December 31, 2024.

The acts or events that necessitate this request are not caused by the negligent or willful act or omission of the Development Owner, Affiliate or a Related Party. The increased costs we are experiencing and need to apply for additional funding could not have been reasonably foreseen or mitigated through appropriate planning or risk management. Reasonable steps have been taken to minimize this situation including timely applying for other funding and identifying costs savings. We have already acquired the site. Our development team is fully committed to seeing this project through to successful completion. We appreciate your consideration for this placed in service extension through the force majeure provisions of the Qualified Allocation Plan. We believe our request meets all of the requirements, however, if you need more information or have questions, please do not hesitate to contact me at douglashamilton@hamiltoncorporation.com or by phone at (417) 882-1701.

Cobblestone Development, LLC

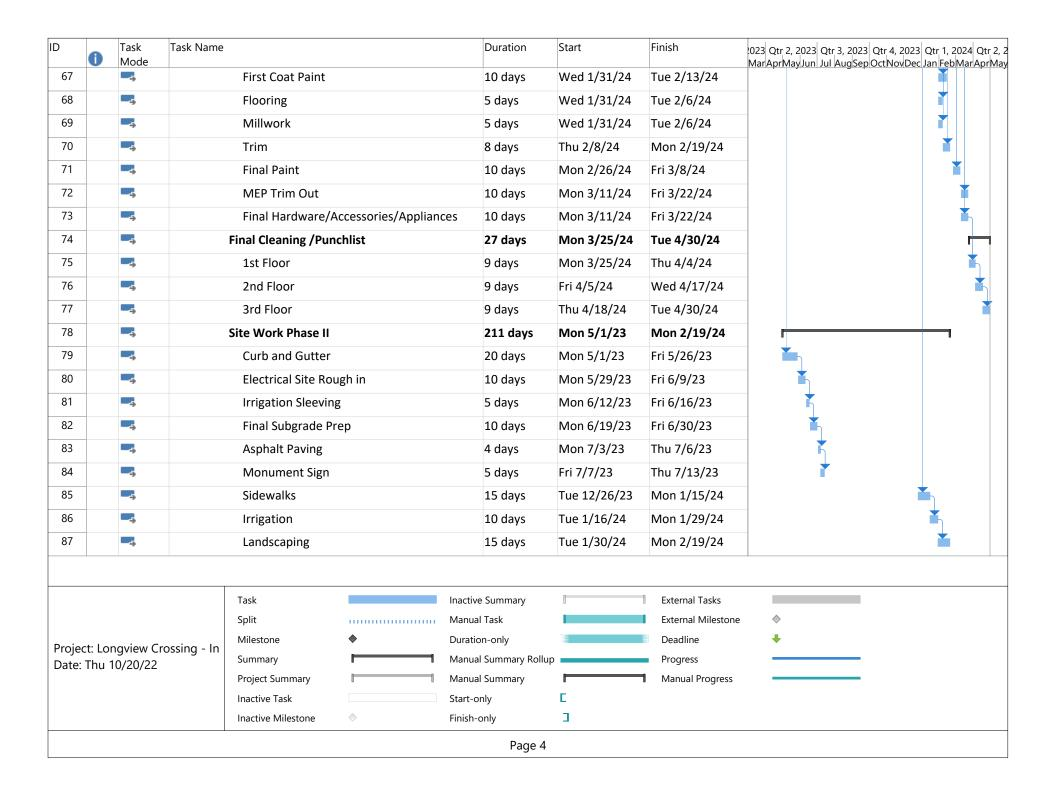
By: Douglas Hamilton, Manager

Attachment: Construction Schedule

)	0	Task Mode	Task Name				Duration	Start	Finish	023 Qtr 2, 2023 Qtr 3, 2023 Qtr 4, 2023 Qtr 1, 2024 Qtr 2, ManAprMayJun Jul AugSep OctNovDec Jan FebMarAprM
1		-3	Longview	Crossing			305 days	Wed 3/1/23	Tue 4/30/24	
2		-5	Site Work Phase I - Through Slab Pour		95 days	Wed 3/1/23	Tue 7/11/23			
3		-5	NTP				1 day	Wed 3/1/23	Wed 3/1/23	
4		-5	Site	Surveying			2 days	Thu 3/2/23	Fri 3/3/23	K
5		-9	SWP	PPP Measures/Site A	ccess		5 days	Mon 3/6/23	Fri 3/10/23	<u>K</u>
6		-5	Roug	gh Grade Site and Ac	ccess Road		15 days	Mon 3/13/23	Fri 3/31/23	
7		-9	Site	Utilities/Pond Const	ruction		20 days	Mon 4/3/23	Fri 4/28/23	<b>*</b>
8		-5	Build	ding Pad			8 days	Mon 5/1/23	Wed 5/10/23	<b>*</b>
9		-5	Foot	ings/Foundation			25 days	Thu 5/11/23	Wed 6/14/23	
10		-5	Unde	erslab MEP			10 days	Thu 6/15/23	Wed 6/28/23	<b>*</b>
11			Slab	Subgrade Prep			5 days	Thu 6/29/23	Wed 7/5/23	
12		-5	Pour	r Slabs			4 days	Thu 7/6/23	Tue 7/11/23	<b>*</b>
13		<b>-</b> 5	Buildin	g Structure			69 days	Wed 7/12/23	Mon 10/16/23	I
14		-5	Woo	od Framing			69 days	Wed 7/12/23	Mon 10/16/23	
15		-5	1s	st Floor			18 days	Wed 7/12/23	Fri 8/4/23	<b>*</b>
16		-5	2r	nd Floor			17 days	Mon 8/7/23	Tue 8/29/23	<b>*</b>
17		-9	3r	rd Floor			17 days	Wed 8/30/23	Thu 9/21/23	
18		-5	Ro	oof Trusses/Deck			17 days	Fri 9/22/23	Mon 10/16/23	
19		-9	Buildin	g Exterior			262 days	Mon 5/1/23	Tue 4/30/24	1
20		-5	1st f	loor windows /Stair	Doors		5 days	Mon 8/7/23	Fri 8/11/23	<b>†</b>
21		-5	2nd	floor windows			5 days	Wed 8/30/23	Tue 9/5/23	<b>*</b>
22		-5	3rd f	floor windows			5 days	Fri 9/22/23	Thu 9/28/23	*
				Task		Inactive	Summary		External Tasks	
				Split		Manual	Task		External Milestone	<b>♦</b>
roiec	t: Lon	naview Cr	rossing - In	Milestone	<b>♦</b>	Duratio	n-only		Deadline	•
•		0/20/22		Summary		Manual	Summary Rollup		Progress	
				Project Summary			Summary		Manual Progress	
				Inactive Task	•	Start-or	-	[		
				Inactive Milestone	<b>♦</b>	Finish-c	only	<u> </u>		

)	0	Task Mode	Task Name			Duration	Start	Finish	023 Qtr 2, 2023 Qtr 3, 2023 Qtr 4, 2023 Qtr 1, 2024 Qtr 2 MarAprMayJun Jul AugSepOctNovDec Jan FebMarAprM
23		-5	MEP	Roof Penetrations		5 days	Tue 10/17/23	Mon 10/23/23	
24		-3	Shin	gle Roofing		5 days	Tue 10/24/23	Mon 10/30/23	T I
25		-3	Dry	In		1 day	Tue 10/31/23	Tue 10/31/23	F
26		-5)	Ston	ne		40 days	Tue 10/31/23	Mon 12/25/23	
27	00	-5	Fibe	r Cement Siding		20 days	Tue 10/31/23	Mon 11/27/23	<b>&gt;=</b>
28		-5)	Stor	efront		3 days	Tue 12/26/23	Thu 12/28/23	<b> </b>
29	00	-5	Soffi	it/Fascia		10 days	Tue 12/26/23	Mon 1/8/24	
30		-5	Gutt	ter/Downspouts		8 days	Tue 1/9/24	Thu 1/18/24	<b>*</b>
31		-5	Build	ding Interior		262 days	Mon 5/1/23	Tue 4/30/24	
32	00	-5	El	levator Installation		30 days	Wed 12/13/23	Tue 1/23/24	
33		-3	19	st Floor		83 days	Wed 11/1/23	Fri 2/23/24	I - I
34		-5		MEP Rough In/Inspe	ections	15 days	Wed 11/1/23	Tue 11/21/23	<b>*</b>
35		-5		Install Insulation		5 days	Wed 11/22/23	Tue 11/28/23	
36		-5		Drywall/Texture		15 days	Wed 11/29/23	Tue 12/19/23	
37		-5		Prime Walls		5 days	Wed 12/20/23	Tue 12/26/23	
38		-5		Set Doors		5 days	Wed 12/27/23	Tue 1/2/24	
39		-5		First Coat Paint		10 days	Wed 1/3/24	Tue 1/16/24	
40		-5		Flooring		5 days	Wed 1/17/24	Tue 1/23/24	
41		-3		Millwork		5 days	Wed 1/17/24	Tue 1/23/24	
42		-5		Trim		8 days	Wed 1/17/24	Fri 1/26/24	
43		-5		Final Paint		10 days	Mon 1/29/24	Fri 2/9/24	
44		-5		MEP Trim Out		10 days	Mon 2/12/24	Fri 2/23/24	
				Task		Inactive Summary		External Tasks	
				Split		Manual Task		External Milestone	<b>♦</b>
Proied	ct: Lor	naview Cr	ossing - In	Milestone	<b>♦</b>	Duration-only		Deadline	•
-		0/20/22		Summary		Manual Summary Rollup		Progress	
				Project Summary		Manual Summary		Manual Progress	
				Inactive Task		Start-only	С		
				Inactive Milestone	<b>&gt;</b>	Finish-only	]		

D	0	Task Mode	Task Name			Duration	Start	Finish	023 Qtr 2, 2023 Qtr 3, 2023 Q MarAprMayJun Jul AugSep C	Qtr 4, 2023 Qtr 1, 2024 Qtr 2
45				Final Hardware/Acc	cessories/Appliances	10 days	Mon 2/12/24	Fri 2/23/24	inaip (primaysam sar ) tagisepie	ee, vo. seesaan es mar, spile
46		-5	Se	econd Floor		262 days	Mon 5/1/23	Tue 4/30/24		
47		<b>-</b> 5		Gypcrete		2 days	Wed 11/22/23	Thu 11/23/23		<b>†</b>
48	00	-5		MEP Rough In/Insp	ections	15 days	Wed 11/22/23	Tue 12/12/23		*
49				Install Insulation		5 days	Wed 12/13/23	Tue 12/19/23		
50		<b>-</b> 5		Drywall/Texture		15 days	Wed 12/20/23	Tue 1/9/24		
51		-		Prime Walls		5 days	Wed 1/10/24	Tue 1/16/24		
52		-		Set Doors		5 days	Wed 1/17/24	Tue 1/23/24		
53		-5		First Coat Paint		10 days	Wed 1/17/24	Tue 1/30/24		
54		-5		Flooring		5 days	Wed 1/24/24	Tue 1/30/24		
55		-5		Millwork		5 days	Wed 1/24/24	Tue 1/30/24		
56		-5		Trim		8 days	Mon 1/29/24	Wed 2/7/24		
57		-5		Final Paint		10 days	Mon 2/12/24	Fri 2/23/24		
58		-5		MEP Trim Out		10 days	Mon 2/26/24	Fri 3/8/24		
59		-		Final Hardware/Acc	cessories/Appliances	10 days	Mon 2/26/24	Fri 3/8/24		
60		-5		3rd Floor		86 days	Fri 11/24/23	Fri 3/22/24		r <del></del>
61	00	-5		Gypcrete		2 days	Fri 11/24/23	Mon 11/27/23		<b>+</b>
62		-5		Completion of Ro	ough In/Inspections	15 days	Wed 12/13/23	Tue 1/2/24		
63		-5		Install Insulation		5 days	Wed 12/20/23	Tue 12/26/23		
64		-5		Drywall/Texture		15 days	Wed 1/10/24	Tue 1/30/24		
65		-5		Prime Walls		5 days	Wed 1/17/24	Tue 1/23/24		
66		-5		Set Doors		5 days	Wed 1/24/24	Tue 1/30/24		
				Task		Inactive Summary		External Tasks		
				Split		Manual Task		External Milestone	<b>♦</b>	
Proied	t: Lor	ngview Cro	ossing - In	Milestone	<b>♦</b>	Duration-only		Deadline	•	
_		0/20/22		Summary		Manual Summary Rollup	-	Progress		
				Project Summary		Manual Summary		Manual Progress		
				Inactive Task		Start-only	_			
				Inactive Milestone	<b>♦</b>	Finish-only	]			





October 18, 2022

Cody Campbell, Director of Multifamily Programs Texas Department of Housing and Community Affairs 221 East 11<sup>th</sup> Street Austin, Texas 78701

Re: Return of 2021 credits and request for 2022 allocation of credits pursuant to Section 11.6(5) Force Majeure for Heritage at Abilene (#21104)

Dear Mr. Campbell:

OPG Heritage at Abilene Partners, LLC ("Owner") received an allocation of Housing Tax Credits from the Texas Department of Housing and Community Affairs ("TDHCA") for the construction of the Heritage at Abilene community ("Development") on July 22, 2021. The owner is required to meet the 10% test by December 31, 2022 and place the Development in service by December 31, 2023. Unfortunately, the Owner faces the possibility of not being able to meet these deadlines as required by \$42(h)(1)(E)(i) and \$42(h)(1)(E)(i) of the Internal Revenue Code because of extraordinary events affecting the construction and financing environment. The need for requesting an extension to meet the 10% test and placed in service deadlines is the direct result of events that we believe should fall under the provisions of \$11.6(5) of the 2021 Qualified Allocation Plan relating to Force Majeure.

Pursuant to §11.6(5) of the 2021 Qualified Allocation Plan, Overland Property Group ("OPG") and its HUB Partner, Sarai Development Consulting, LLC, respectfully request an allocation of 2022 credits in exchange for the return of our 2021 credit allocation for the Heritage at Abilene development. Please note, we are not requesting additional credits at this time.

Since the application submission in 2021, the construction industry has experienced extraordinary volatility due to the pandemic which has created a significant financial impact on the Heritage at Abilene. Labor shortages, material delays, inflation, and interest rate increases have resulted in a substantial increase in project cost and a reduction in supportable mortgage proceeds. The project remains financially feasible, but OPG has been required to raise additional sources to bridge the financial gap.

#### **Background Information**

Located in Abilene, TX (Taylor County) this development will entail the historic rehabilitation of the schoolhouse formerly known as Travis Elementary School, with the addition of one new construction building to accompany the two historic buildings already located on site. The City of Abilene, along with the entire State of Texas, has experienced significant cost increases, supply chain issues, and labor shortages that have impacted and delayed construction commencement. These issues are a direct result of not one, but several events, that when combined have put extreme pressure and timing constraints on the construction industry across the entire State of Texas.



## **Impact and Request**

The construction industry challenges have directly impacted the development which has experienced the full effect of labor shortages, price increases, and supply chain issues that have each threatened the development and construction timeline.

MCP Group, Inc., the General Contractor for Heritage at Abilene reports material and labor shortages that are causing a significant impact to the development budget. When the tax credit application was submitted, the total construction contract was expected to be \$4,588,199 (prior to contingency & GC fees). The most recent estimate is \$6,618,343 (prior to contingency & GC fees), a 44% in cost increase since the time of application.

The OPG and MCP team have a successful and extensive history, having completed dozens of LIHTC developments across the Midwest and Texas over the last two decades. MCP has provided cost estimates for Heritage at Abilene multiple times throughout the design process. With each subsequent estimation, the development and design teams worked to find opportunities for value engineering and have attempted to minimize the impact to the overall development, however, with each estimation the overall pricing has continued to rise.

We saw a significant increase in construction costs between September 2021 and February 2022. The cost of masonry has increased significantly, as well as mechanical, electrical, and plumbing trades due to labor shortages and supply chain issues, especially predominate across the smaller municipalities of Texas. We are working diligently to value engineer and mitigate as many of these increases as possible while striving to maintain the high-quality housing that OPG is known for across the state of Texas, while simultaneously maintaining and restoring the historic elements that make this former elementary school a proud piece of Abilene's history.

Specifically, the cost increases on masonry (\$211,848 to \$531,225), doors & windows (\$314,390 to \$792,033), finishes (\$629,663 to \$1,071,088), and site improvements (\$224,935 to \$411,394) have been substantial, along with nearly every other construction cost included in our hard cost estimates, have proven substantial.

In addition to development cost increases, the current and drastic spike in interest rates further exacerbate the issue. At application, the interest rate on our permanent financing was justifiably estimated at 4.5%. Present day, the perm debt rate is conservatively expected to reach upwards of 6.75% following the US 10-Year Treasury, now exceeding an alarming 4%. Naturally, the increased interest rates reduce the amount of mortgage the development can support and further exacerbates the financing gap caused by rising costs.

To cover these unforeseen increased costs, and reduced sources, and to ensure that the Development remains financially feasible, we have worked with the Abilene Housing Authority who have decided to support this development by offering Project Based Vouchers through an RFP process which they are currently drafting for publication. Additionally, we have worked with our financing partners to ensure that we are maximizing the proceeds from the first mortgage through 40-year amortization and pushing for the best pricing on the tax credits awarded.



Heritage at Abilene received its tax credit reservation in July of 2021. At application, OPG projected a 12-14 month construction schedule based on our historical experience with similar construction projects, with an assumed debt & equity closing in the first quarter of 2022. While we still have confidence in that construction schedule, due to the aforementioned delays this development is now assumed to close on debt and equity in the first quarter of 2023. Given the unpredictability of today's current market, we are unable to execute a contract in good faith that delivers the project by the 2023 PIS deadline. Based on prevailing market conditions, the construction schedule has been pushed back with an updated construction completion date of 3/1/23. The updated construction schedule is attached and labeled **Exhibit A**.

We are requesting that OPG Heritage at Abilene Partners, LLC be permitted to return the tax credits with a reallocation of those tax credits by TDHCA to the development in the current year in accordance with §11.6(5) of the 2021 Qualified Allocation Plan relating to Force Majeure. We believe the Owner and Development meet all the requirements in §11.6(5), in that:

- 1. The events that caused the delay occurred before the issuance of 8609s and were sudden, unforeseen circumstances outside the control of the Development Owner.
- 2. The delays were not caused by willful negligence or acts of the Owner, any Affiliate, or any other Related Party.
- 3. The Owner has provided evidence and a timeline of the events that were the direct result of the delays.
- 4. The Force Majeure threatens to prevent the Owner from meeting the 10% Test and Place in Service requirements of the original allocation.
- 5. The requested current-year Carryover Agreement would allocate the same amount of Tax Credits as those that would be returned.
- 6. The Development continues to be financially feasible at this time, and there have not been any insurance proceeds received related to the Force Majeure event.

The acts or events that necessitate this request are not caused by the negligent or willful act of omission of the development owner and the increased costs we are experiencing, and the need to apply for additional funding could not have been reasonably foreseen or mitigated through the appropriate planning or risk management. Reasonable steps have been taken to minimize this situation including timely applying for other funding and diligently and relentlessly finding ways to reduce costs while maintaining the quality of the development.

Today, the construction market remains just as volatile as at the start of the pandemic and the events of the last two years have truly been unpredictable. OPG is working diligently to absorb this impact and to continue serving the mission of providing high-quality affordable housing. We have already acquired the site, building permit approval, and historic Part II approval. OPG and our financing, design, and construction partners remain fully committed to seeing this project through to successful completion. We appreciate your consideration for this placed-in-service extension through the force majeure provisions of the QAP. We believe our request meets all the requirements, however, should you need additional information or have questions, please do not hesitate to contact me at <a href="majeric@overlandpg.com">april@overlandpg.com</a> or by phone at (785) 212-0810



Sincerely,

April Engstrom

Senior Development Associate Overland Property Group



# **EXHIBIT A**

Updated Construction Schedule



0	% Complet	Task te Mode	Task Name	Duration	Start	Finish	Total Float	ebruary March   April   May   June   July   August   Septembl October   Novembe Decembe January   February March   Ap
	0%	-5	Heritage at Abilene	255 days	Mon 3/6/23	Mon 3/4/24	0 days	Particle Par
	0%	-5	Construction	255 days	Mon 3/6/23	Mon 3/4/24	0 days	255 days
	0%	-5	Building A	255 days	Mon 3/6/23	Mon 3/4/24	0 days	255 days
								<del>-</del>
	0%	->	3rd Floor	115 days	Mon 3/6/23	Tue 8/15/23	0 days	115 days
	0%	-5	Mobilize	1 week	Mon 3/6/23	Fri 3/10/23	0 weeks	– Mobilize
	0%	-5	Demolition	3 weeks	Mon 3/13/23	Fri 3/31/23	0 weeks	—— Demolition
	0%	-5	MEP Rough-in	7 weeks	Mon 4/3/23	Fri 5/19/23	0 weeks	——— MEP Rough-in
	0%	-5	Finishes	12 weeks	Mon 5/22/23	Tue 8/15/23	0 weeks	———— Finishes
	0%	-5	2nd Floor	155 days	Mon 4/3/23	Wed 11/8/23	0 days	155 days
	0%	-5	Demolition	3 weeks	Mon 4/3/23	Fri 4/21/23	9 weeks	—— Demolition
	0%	-5	MEP Rough-in	7 weeks	Mon 5/22/23	Tue 7/11/23	5 weeks	MEP Rough-in
	0%	-5	Finishes	12 weeks	Wed 8/16/23	Wed 11/8/23	0 weeks	———— Finishes
	0%	-5	Elevator Addition	30 weeks	Mon 4/3/23	Wed 11/1/23	15 weeks	Elevator Addition
2	0%	-5	1st Floor	210 days	Mon 4/24/23	Mon 2/19/24	0 days	210 days
3	0%	-5	Demolition	3 weeks	Mon 4/24/23	Fri 5/12/23	18 weeks	—— Demolition
4	0%	-5	MEP Rough-in	7 weeks	Wed 7/12/23	Tue 8/29/23	10 weeks	MEP Rough-in
5	0%	-5	Finishes	14 weeks	Thu 11/9/23	Mon 2/19/24	0 weeks	Finishes
				Task		Inactive Task		Manual Summary Rollup
ject: He	itage at A	bilene		Split			•	Manual Summary Deadline Baseline Summary
ate: Wed	10/19/22			Milestone	<b>▼</b>	Inactive Summary		Start-only C Critical Progress
				Summary Project Summary	,	■ Manual Task ■ Duration-only	*	Finish-only
				Froject Summary	·	- Duration-Offiy		EXCORDI 103K3 DESCRITO



D	% Complete	Task Mode	Task Name	Duration	Start	Finish	Total Float	February March   April   May   June   July   August   Septembl October   Novembe Decembe January   February March	Amril   Ma
17	0%	-s	Punchlist	2 weeks	Tue 2/20/24	Mon 3/4/24	0 weeks		
								— Pund	ichlist
23	0%	-5	Building C	195 days	Mon 3/20/23	Thu 12/21/23	50 days	195 days	
24	0%	-9	Earthwork	1 week	Mon 3/20/23	Fri 3/24/23	10 weeks		
					, ,	, ,		<ul><li>Earthwork</li></ul>	
25	0%	-5	Foundations	3 weeks	Mon 3/27/23	Fri 4/14/23	10 weeks	—— Foundations	
26	0%	-5	Underslab Rough-in	2 weeks	Mon 4/17/23	Fri 4/28/23	10 weeks	Hadawlah Davah in	
								— Underslab Rough-in	
27	0%	-3	Slab on Grade	2 weeks	Mon 5/1/23	Fri 5/12/23	10 weeks	— Slab on Grade	
28	0%	-5	Framing	4 weeks	Mon 5/15/23	Mon 6/12/23	10 weeks		
								Framing	
29	0%	-3	Building Envelope	6 weeks	Tue 6/13/23	Tue 7/25/23	10 weeks	———— Building Envelope	
30	0%	-5	MEP Rough-in	6 weeks	Wed 7/26/23	Wed 9/6/23	10 weeks	MED Daviele in	
24					-1 0/-/00	TI 40/44/00	10	———— MEP Rough-in	
31	0%	->	Finishes	14 weeks	Thu 9/7/23	Thu 12/14/23	10 weeks	——— Finishes	
32	0%	-5	Punchlist	5 days	Fri 12/15/23	Thu 12/21/23	50 days		
								— Punchlist	
18	0%	-5	Building B	110 days	Mon 4/3/23	Wed 9/6/23	125 days	110 days	
19	0%	-5	Demolition	3 weeks	Mon 4/3/23	Fri 4/21/23	25 weeks		
								—— Demolition	
20	0%	-5	MEP Rough-in	6 weeks	Mon 4/24/23	Mon 6/5/23	25 weeks	MEP Rough-in	
21	0%	-5	Finishes	12 weeks	Tue 6/6/23	Tue 8/29/23	25 weeks		
								———— Finishes	
22	0%	-5	Punchlist	5 days	Wed 8/30/23	Wed 9/6/23	125 days	— Punchlist	
				Task		Inactive Task		Manual Summary Rollup	
Project: Heritage at Abilene				Split		Inactive Milestone	<b>♦</b>	Manual Summary ▶ Baseline Summary ▶ Baseline Summary	
Date: Wed 10/19/22			Milestone	•	Inactive Summary	0	Start-only C Critical Progress		
	,			Summary	▼	■ Manual Task		Finish-only 3 Critical Split Manual Progress	
				Project Summary	1	Duration-only		External Tasks Baseline	

# COBBLESTONE DEVELOPMENT, LLC

October 21st, 2022

Cody Campbell
Director of Multifamily Finance
P.O. Box 13941
Austin, Texas 78701-394
Cody.campbell@tdhca.state.tx.us

RE: San Angelo Crossing # 21113 and #22516

Dear Mr. Campbell:

San Angelo Crossing was awarded 9% Housing Tax Credits in 2021. We are writing today to request a placed in-service extension and an extension of the 10% test under the force majeure provisions in the Qualified Allocation Plan. We are experiencing force majeure events that are materially impeding our progress on construction, specifically labor shortages and material shortages. Additionally, the rising interest rates have had a significant impact on our budget.

Hamilton Builders Contracting, LLC, the primary subcontractor for San Angelo Crossing, reports material shortages which are causing significant cost increases. When the tax credit application was submitted, the total construction contract was expected to be \$5,811,359. The most recent estimate is \$7,593,725, an almost 30% increase over the 18-month period from application to current. We have seen significant increases in the costs of plumbing, concrete, roofing, steel and appliances.

Hamilton has provided cost estimations for the project several times during the design process, including at the time of original application. With each subsequent estimation, the development team and Hamilton have collectively worked to find opportunities for value engineering but have been unsuccessful in achieving any significant net savings. With each estimation, overall pricing continues to rise.

We also have seen a significant increase in construction costs between September 2021 and October 2022. All construction materials have increased significantly in cost and there continue to be increases labor charges due to mechanical, electrical, and plumbing trades labor shortages and supply chain issues. We are working diligently to value engineer and mitigate for as many of these increases as possible, while striving to maintain a high-quality housing development.

Shortages in the supply chain have especially impacted electrical materials, causes significant delays at other projects we are developing, with no relief in sight. Other specific materials items that have resulted in construction delays are elevators parts and state inspections, truss design and deliveries, design and manufacturing of storm infrastructure and cabinet, countertop, and flooring shipments as containers have been delayed coming into ports.

Another difficulty we are facing is rising interest rates. At application, the interest rate on our permanent financing was expected to be 4.50%. At this time, the rate is expected to be 7.00%.

This increased interest rate reduces the amount of a mortgage we qualify for and further increases our financing gap.

To cover these unforeseen increased costs, and ensure that our Development remains financially feasible, we have applied for Multifamily Direct Loan funding through TDHCA. We have completed all application processes to secure additional financing.

We anticipate a 14-month construction period, however, we are not able to commence construction until we close on all financing. As detailed in the attached letter from 42 Equity Partners in order to secure credit approval to close, our investor requires a cushion of 60 to 90 days from the scheduled construction completion date and the placed-in-service deadline. We are hoping to close on the construction financing in December of 2022. Based on the attached proposed 14- month construction schedule, we will miss the Placed-in-Service Deadline of December 31, 2023, for a 2021 Award. Based on the reasons set out in this letter, our situation is consistent with other force majeure approvals granted by the TDHCA Board, and we are requesting to extend the deadline until December 31, 2024.

The acts or events that necessitate this request are not caused by the negligent or willful act or omission of the Development Owner, Affiliate or a Related Party. The increased costs we are experiencing and need to apply for additional funding could not have been reasonably foreseen or mitigated through appropriate planning or risk management. Reasonable steps have been taken to minimize this situation including timely applying for other funding and identifying costs savings. We have already acquired the site. Our development team is fully committed to seeing this project through to successful completion. We appreciate your consideration for this placed in service extension through the force majeure provisions of the Qualified Allocation Plan. We believe our request meets all of the requirements, however, if you need more information or have questions, please do not hesitate to contact me at douglashamilton@hamiltoncorporation.com or by phone at (417) 882-1701.

Cobblestone Development, LLC

By:

Douglas Hamilton, Manager

Attachments: Letter from 42 Equity Partners

Construction Schedule



October 21, 2022

#### Via Email

Mr. Bobby Wilkinson
Executive Director
Texas Department of Housing and Community
Affairs
211 East 11<sup>th</sup> Street
Austin, TX 78701

RE: San Angelo Crossing – San Angelo, Texas: TDHCA Reference No. 21113 and 22516 (the "Project")

Dear Mr. Wilkinson:

42 Equity Partners, LLC ("42 Equity") signed a letter of intent dated November 10, 2021 related to a possible equity investment in the above referenced Project. 42 Equity strongly supports the request by Cobblestone Development, LLC ("Cobblestone") to extend the placed-in-service deadline to December 31, 2024, for San Angelo Crossing. Over the last few months, the Project has been impacted by rising interest rates, increased construction costs and broader supply chain issues resulting from the COVID-19 pandemic. Closing has been delayed as Cobblestone has worked through these challenges and has pursued additional soft funds through TDHCA to cover the resulting financing gaps.

These factors have delayed the closing date, which has compromised the ability of the Project to achieve construction completion by the placed-in-service deadline of December 31, 2023. Where the placed-in-service deadline is a "cliff" test for 9% LIHTC projects, such that the LIHTCs awarded to the Project will be lost if the deadline is not achieved, 42 Equity and its investors require a minimum 90-day period between the projected completion date and the placed-in-service deadline in order to obtain the necessary approvals to close the LIHTC transaction. Based on the current proposed 14-month schedule and assuming a closing in December 2022, there is insufficient cushion to ensure that the placed-in-service deadline will be met on time and we kindly request that TDHCA grant a 12-month extension to the placed-in-service deadline for the Project to facilitate our required approvals and those of the other Project financing partners and enable this much needed Project to move forward.

Thank you for your continued support of what will be an impactful new construction project for seniors in San Angelo. Please feel free to contact me with any questions at 330.906.7515 or via email at <a href="mailto:m.haynes@42equity.com">m.haynes@42equity.com</a>.

Sincerely,

42 EQUITY PARTNERS, LLC

Mike Haynes

**Managing Director** 

42 Equity Partners, LLC

2660 EastChase Lane, Suite 100

Montgomery, Alabama 36117

ID	0	Task Name		Duration	Start	Finish	Predecessors	3, 2022 Qtr 4, 2022 Qtr 1, 2023 Qtr 2, 2023 Qtr 3, 2023 AugSepOctNovDecJan FebMarAprMayJun Jul AugSep
1		San Angelo Crossin	ng	300 days	Thu 12/15/22	Tue 2/13/24		, tagaspister to viscelsum contrain privatalysum sulf radioep
2	00	Notice to Procee	ed	1 day	Thu 12/15/22	Thu 12/15/22		1   h
3		Mobilization		4 days	Fri 12/16/22	Wed 12/21/22		m
4		Site Survey &	Layout	3 days	Fri 12/16/22	Tue 12/20/22	2	<u> </u>
5		Temp Sanitar	у	1 day	Wed 12/21/22	Wed 12/21/22	4	<b>†</b>
6		Job Trailer		1 day	Wed 12/21/22	Wed 12/21/22	4	<b>†</b>
7		Site Work		155 days	Wed 12/21/22	Fri 7/28/23		
8		Install Temp (	Construction Exit	2 days	Wed 12/21/22	Thu 12/22/22	4	<b>*</b>
9		Install Perime	ter BMPs/Sed Traps	6 days	Wed 12/21/22	Fri 12/30/22	8SS	<b>\</b>
10		Strip Topsoil 8	& Stockpile	20 days	Mon 1/2/23	Fri 1/27/23	9	<u> </u>
11		Rough Grade		30 days	Mon 1/30/23	Fri 3/10/23	10	
12		Prepare Bldg	Pad 2	12 days	Mon 3/13/23	Tue 3/28/23	11	
13		Prepare Bldg	Pad 1	10 days	Wed 3/29/23	Tue 4/11/23	12	<b> </b>
14		Prepare Comi	munity Bldg Pad	10 days	Wed 4/12/23	Tue 4/25/23	13	
15		Prepare Sport	Court Pad	5 days	Wed 4/26/23	Tue 5/2/23	14	
16		Install Water	and Sewer	35 days	Mon 2/27/23	Fri 4/14/23 11FS-10 days		
17		Install UGE ar	nd Telecom	20 days	Mon 3/13/23	Fri 4/7/23	11	
18		Install Irrigati	on Sleeves	7 days	Mon 3/13/23	Tue 3/21/23 11		T
19		Final Grade a	nd Prepare for Pave	15 days	Mon 4/17/23	Fri 5/5/23	16	
20		Pave Site		15 days	Mon 4/10/23	Fri 4/28/23	17	
21		Pour Sport Co	ourt Pad	7 days	Wed 2/15/23	Thu 2/23/23	70FS+1 day	<b>&gt;</b> III
22		Install Landsc	ape & Irrigation	30 days	Mon 6/19/23	Fri 7/28/23	72	
			Task		Inactive Summ	nary	External T	asks
			Split		Manual Task		External M	Ailestone ♦
Projec	rt. San	n Angelo Crossing -	Milestone	<b>♦</b>	Duration-only		Deadline	+
	Project: San Angelo Crossing - Date: Thu 10/20/22		Summary		Manual Summ	ary Rollup	Progress	
			Project Summary		Manual Summ	ary	Manual Pr	rogress
			Inactive Task		Start-only	Е		
			Inactive Milestone	<b>♦</b>	Finish-only			
					Page 1			

D	Task	Name		Duration	Start	Finish	Predecessors	3, 2022 Qtr 4, 2022 Qtr 1, 2023 Qtr 2, 2023 Qtr 3, 2023 AugSepOctNovDecJanFebMarAprMayJun Jul AugSep
23	В	uilding 2 Const	ruction	228 days	Wed 3/29/23	Tue 2/13/24		ragsepiser, volled and estimate private participation of the control of the contr
24		Form Slab		7 days	Wed 3/29/23	Thu 4/6/23	12	
25		Install Unders	lab MEP	15 days	Fri 4/7/23	Thu 4/27/23	24	
26		Dig Ftgs, Pour	Concrete Fts & Slab	20 days	Fri 4/28/23	Thu 5/25/23	25	
27		Framing/Truss	ses/Windows/Ext Door	45 days	Fri 5/26/23	Fri 7/28/23	26,20	
28		Stairs		15 days	Mon 7/24/23	Fri 8/11/23	27FS-5 days	
29		Masonry		25 days	Mon 7/31/23	Fri 9/1/23	27	
30		Siding/Soffit/F	ascia	20 days	Tue 9/5/23	Mon 10/2/23	29	
31		Roofing		5 days	Mon 7/31/23	Fri 8/4/23	27	
32		MEP Top Out		25 days	Mon 8/7/23	Mon 9/11/23	31	
33		Insulation		5 days	Tue 9/12/23	Mon 9/18/23	32	
34		Sheetrock/Tex	kture	20 days	Tue 9/19/23	Mon 10/16/23	33	
35		Install Interior	Doors/Trim	15 days	Tue 10/17/23	Mon 11/6/23	34	
36		Paint		17 days	Tue 10/31/23	Wed 11/22/23	35FS-5 days	
37		Flooring		10 days	Tue 11/21/23	Mon 12/4/23	36FS-2 days	
38		Cabinets		10 days	Fri 12/1/23	Thu 12/14/23	37FS-2 days	
39		MEP Trim		20 days	Fri 12/15/23	Thu 1/11/24	38	
40		Install Applian	ces	5 days	Fri 1/12/24	Thu 1/18/24	39	
41		Accessories		3 days	Fri 1/12/24	Tue 1/16/24	39	
42		Final Cleaning		5 days	Wed 1/17/24	Tue 1/23/24	41	
43		Inspect/Punch	1	5 days	Wed 1/24/24	Tue 1/30/24	42	
44		Complete Pun	ch	10 days	Wed 1/31/24	Tue 2/13/24	43	
			Task		Inactive Summ	nary	External	l Tasks
			Split		Manual Task		External	l Milestone 🔷
Project <sup>.</sup>	Project: San Angelo Crossing -		Milestone	<b>♦</b>	Duration-only		Deadlin	e 🔱
Date: Thu 10/20/22			Summary		Manual Summ	nary Rollup	Progres	is
			Project Summary		Manual Summ	-	Manual	Progress
			Inactive Task		Start-only	С		
			Inactive Milestone	<b>\langle</b>	Finish-only	3		
					Page 2	<u> </u>		

ID	0	Task Name		Duration	Start	Finish	Predecessors	3, 2022 Qtr 4, 2022 Qtr 1, 2023 Qtr 2, 2023 Qtr AugSep OctNovDec Jan FebMar Apr MayJun Jul A	3, 2023 Aug Sep
45		Building 1 Const	truction	199 days	Wed 4/12/23	Wed 1/17/24		ragsepserver is separate similar participants	ragoci
46		Form Slab		7 days	Wed 4/12/23	Thu 4/20/23	13		
47		Install Unders	lab MEP	12 days	Fri 4/21/23	Mon 5/8/23	46		
48		Dig Fts, Pour (	Concrete Fts. & Slab	15 days	Tue 5/9/23	Tue 5/30/23	47		
49		Framing/Trus	ses/Windows/Ext. Doo	40 days	Wed 5/31/23	Tue 7/25/23	48,20		
50		Stairs		15 days	Thu 7/20/23	Wed 8/9/23	49FS-4 days		í
51		Masonry		25 days	Wed 7/26/23	Tue 8/29/23	49		
52		Siding/Soffit/I	Fascia	20 days	Wed 8/30/23	Wed 9/27/23	51		
53		Roofing		4 days	Wed 7/26/23	Mon 7/31/23	49		
54		MEP Top Out		20 days	Tue 8/1/23	Mon 8/28/23	53		
55		Insulation		5 days	Tue 8/29/23	Tue 9/5/23	54		The state of the s
56		Sheetrock/Te	xture	17 days	Wed 9/6/23	Thu 9/28/23	55		
57		Install Interior	r Doors/Trim	15 days	Fri 9/29/23	Thu 10/19/23	56		
58		Paint		13 days	Fri 10/13/23	Tue 10/31/23	57FS-5 days		
59		Flooring		10 days	Mon 10/30/23	Fri 11/10/23	58FS-2 days		
60		Cabinets		10 days	Thu 11/9/23	Wed 11/22/23	59FS-2 days		
61		MEP Trim		17 days	Thu 11/23/23	Fri 12/15/23	60		
62		Install Appliar	nces	4 days	Mon 12/18/23	Thu 12/21/23	61		
63		Accessories		3 days	Mon 12/18/23	Wed 12/20/23	61		
64		Final Cleaning	Ş	5 days	Thu 12/21/23	Wed 12/27/23	63		
65		Inspect/Punch	n	5 days	Thu 12/28/23	Wed 1/3/24	64		
66		Complete Pur	nch	10 days	Thu 1/4/24	Wed 1/17/24	65		
			Task		Inactive Summ	nary	External	Tasks	
			Split		Manual Task		External I	Milestone	
Project	Project: San Angelo Crossing - Date: Thu 10/20/22		Milestone	<b>♦</b>	Duration-only		Deadline	•	
-			Summary		Manual Summ	nary Rollup	Progress		
			Project Summary		Manual Summ	nary	Manual P	Progress	
			Inactive Task		Start-only	С			
			Inactive Milestone	<b>♦</b>	Finish-only	3			
					Page 3	3			

)	0	Task Name		Duration	Start	Finish	Predeces	J, 2022 Qt	r 4, 2022 Qtr 1, 2023 Qtr 2 NovDec Jan FebMarAprM	2, 2023 Qtr 3, 2 JayJun Jul Aug
67		Community Buil	ding Construction	82 days	Wed 4/26/23	Fri 8/18/23		, agospioe		l l
68		Form Slab		2 days	Wed 4/26/23	Thu 4/27/23	14,46		K	
69		Install Unders	lab MEP	3 days	Fri 4/28/23	Tue 5/2/23	68		ļ.	
70		Dig Ftgs, Pour	Concrete Fts & Slab	6 days	Wed 5/3/23	Wed 5/10/23	69			R
71		Framing/Truss	ses/Windows/Ext Door	14 days	Thu 5/11/23	Wed 5/31/23	70,20			
72		Masonry		12 days	Thu 6/1/23	Fri 6/16/23	71			
73		Siding/Soffit/F	ascia	5 days	Mon 6/19/23	Fri 6/23/23	72			<b>†</b>
74		Roofing		1 day	Mon 6/26/23	Mon 6/26/23	73			5
75		MEP Top Out		5 days	Tue 6/27/23	Mon 7/3/23	74			<b>T</b>
76		Insulation		2 days	Tue 7/4/23	Wed 7/5/23	75			<b>†</b>
77		Sheetrock/Tex	kture	8 days	Thu 7/6/23	Mon 7/17/23	76			
78		Install Interior	Doors/Trim	4 days	Tue 7/18/23	Fri 7/21/23	77			5
79		Paint		5 days	Mon 7/24/23	Fri 7/28/23	78			<b>†</b>
80		Flooring		4 days	Mon 7/31/23	Thu 8/3/23	79			<u> </u>
81		Cabinets		2 days	Fri 8/4/23	Mon 8/7/23	80			<u> </u>
82		MEP Trim		3 days	Tue 8/8/23	Thu 8/10/23	81			5
83		Install Applian	ces	2 days	Fri 8/11/23	Mon 8/14/23	82			5
84		Accessories		1 day	Tue 8/15/23	Tue 8/15/23	83			5
85		Final Cleaning		2 days	Wed 8/16/23	Thu 8/17/23	84			5
86		Inspection/Pu	nch	1 day	Fri 8/18/23	Fri 8/18/23	85			*
			Task		Inactive Sumr	mary		External Tasks		
Project: San Angelo Crossing -			•			TRILL:	419)	External Milestone	<b>♦</b>	
			Milestone	<b>—</b>	Duration-only			Deadline	* 	
ate:	Thu 10	0/20/22	Summary  Project Summary		Manual Sumr  Manual Sumr			Progress Manual Progress		ı
			Project Summary Inactive Task	U	Start-only	nary I	ı	Manual Progress		
			mactive rask		Start-only	L				

Page 4



600 Congress Avenue, Suite 2200 Austin, Texas 78701-2748 Telephone: 512-305-4700 Fax: 512-305-4800 www.lockelord.com

Rajesh Bandla

Direct Telephone: 512-305-4749 Direct Fax: 512-391-4830 raj.bandla@lockelord.com

October 6, 2022

#### **VIA EMAIL DELIVERY**

Rosalio Banuelos Cody Campbell Texas Department of Housing and Community Affairs 221 East 11th Street Austin, Texas 78701-2410

Re: Weslaco Village Apartments, Weslaco, Hidalgo County, Texas (the

"Development")
TDHCA No. 21185

#### Greetings:

We represent TG 105 Weslaco Village, LP, a Texas limited partnership ("Owner"), which submitted an Application¹ for Housing Tax Credits. An award of Tax Credits was conditionally approved in July 2021, and the Commitment was issued by the Department on September 16, 2021. At the time the Application was submitted, Owner contemplated a conservative 16-month construction schedule to allow for a closing in the Spring of 2022 and completion before December 31, 2023. Upon completion of the permit plan in December 2021, the Owner began updating its construction budget and identified a need for additional funding. Owner has identified sources from (i) a Federal Home Loan Bank in the amount of \$750,000, (ii) potential seller financing in the amount of approximately \$1,100,000, (iii) an increased deferral of developer fee by approximately \$500,000 and (iv) additional capital contribution from equity investors.

In addition to increased budgetary challenges, the Development has been challenged with significant delays in the City of Weslaco's review of its plans and specifications and in its permitting process. As described in more detail below, the delays from the City of Weslaco took approximately eight months to resolve, in addition to the delays caused due to the increases to

<sup>&</sup>lt;sup>1</sup> Capitalized terms used but not defined in this letter shall have the meanings assigned to them in the 2021 Qualified Allocation Plan (the "QAP").

the overall development budget. Therefore the current Placed in Service deadline is unattainable and this deadline should be extended by granting our request for Force Majeure.

#### **Relief Sought**

Owner submits this request for approval at TDHCA's November 2022 board meeting of a reallocation of credits to 2023 and a related extension of the placement in service deadline to December 31, 2024, as permitted under to the "Force Majeure" provisions in Section 11.6(5) of the QAP.

#### **Support for Force Majeure Conditions**

Pursuant to Section 11.6(5) of the QAP, a Force Majeure event includes Acts of God; changes in law, rules, or regulations; and supplier failures or materials or labor shortages that make construction activity impossible or materially impede its progress. We know TDHCA is well aware of the general construction market conditions that have changed dramatically since Applications were submitted in the second quarter of 2021. Additionally, specific to this Development:

- Materials Costs and Shortages. Due to the impact of the COVID-19 pandemic on mills, labor, and distribution channels coupled with increased restrictions on cutting/logging in Canada and a significant increase in home improvement projects nationwide, costs for building materials including lumber, steel, and PVC, have increased substantially since Owner filed the Application. While the Development was able to absorb significant material cost escalations throughout 2021 due to favorable Tax Credit equity terms, the cost of building materials continued price increases after the start of 2022; in the period since July 2021, budgeted construction costs rose by \$2.2MM, or 25% of the originally budgeted cost. This is unfortunately an industry-wide problem as the enclosed article from Affordable Housing Finance details (Exhibit B).
- Delays in Approval by City of Weslaco. Plans for the Development were originally submitted to the City of Weslaco (the "City") for review in November of 2021. All departments reviewed the plans and requested minor adjustments with the exception of the City Engineer's office. Owner requested, and attended, a meeting with City stakeholders in March of 2022 to better understand the delay in approval. The Engineer's position was that the City had an ordinance that required onsite detention of storm water. However, this position turned out to be contrary to the City ordinance which requires surface sheet flow to the fronting street. The resulting process of clarifying this fact lasted until May of 2022, when Owner and its consultants presented a plan revision that added both a storm detention basin and decreased the planned impervious concrete cover as a no cost accommodation (i.e., the two changes offset each other financially); the City Engineer agreed to changes but then reneged. Owner continued to seek feedback from

other City departments, the City Manager, and the Mayor to bring resolution to the matter. A second onsite meeting with City stakeholders occurred during which the Director of Code Compliance again pointed out that the actual ordinance does not require onsite detention but did offer other options that should be considered, which led to an agreement to instead provide for an onsite bio-retention facility that was approved by all stakeholders. While Owner was able to resolve the unexpected delays in approval, the resolution of all open items resulted in an unforeseen eight-month delay.

#### **Investor Requirements**

Like many tax equity investors, our investor Wells Fargo requires some cushion in the construction schedule. Due to the delays outside of Owner's control described herein, the Development will not meet Wells Fargo's required cushion. Therefore, Wells Fargo has required Owner to promptly request a force majeure extension from TDHCA (see Exhibit A).

#### **Factors for Consideration**

In accordance with Section 11.6(5) of the QAP, we believe Owner meets TDHCA's requirements for the relief sought, in that:

- 1. Owner has proven up delays resulting from "force majeure" events, including supplier failures and materials and labor shortages, the impact of the February ice storm, and the ongoing COVID-19 pandemic. The delays materially impeded Owner's ability to engage in construction activity.
- 2. When Owner submitted its Tax Credit Application in early 2021, it had no way of knowing what was to come with market conditions that are now commonly referred to as "unprecedented."
- 3. Owner has endeavored to mitigate the delays by working proactively with the local and state agencies providing funding.
- 4. Owner's lender believes there is a reasonable likelihood that it will not be able to meet the placement in service deadline because of the delays experienced. The current schedule calls for completion by February 2024, which raises legitimate concern about meeting the deadline for placement in service.

Although we intend to close on financing within the next 90 days so that we can proceed toward placement in service as expeditiously as possible, the challenges outlined in this letter are significant.

We believe Owner has satisfied TDHCA's requirements for a reallocation of Tax Credits under Section 11.6(5) of the QAP and requests that this matter be considered at the next

TDHCA Page 4

available Board meeting with a recommendation for approval. If additional information is required, please feel free to contact us.

Sincerely,

Rajesh Bandla

cc: TG 105 Weslaco Village, LP

Exhibit A -- Investor Correspondence

#### Exhibit A Investor/Lender Letters

#### **Brad McMurray**

From: Misty.D.Ramsey@wellsfargo.com
Sent: Monday, September 26, 2022 10:54 AM

To: Brad McMurray

Cc: Ray Lucas (luke007rhl@aol.com); Misty Ramsey

Subject: [External] Weslaco Village - PIS Concern

#### Good morning Brad,

Per our conversation, I wanted to follow-up via email regarding the Weslaco Village / TG 105 Weslaco Village, LP project and the timing of closing. As discussed, we are very aware, and understanding, of the current environment and the current workload of HUD, which has continued to cause delays here as we wait for them to sign off on various items, including setting a close date. We are aware these delays are out of your control, which is not a problem for us; however, timing as it relates to the PIS deadline is becoming a concern. Typically, we look for, <u>AT MINIMUM</u>, a 90 day cushion between the PIS deadline and the estimated completion of the project. This is obviously to leave time for unforeseen delays, etc. as to not risk losing the tax credits; although, I would go further to say that we want these projects to be completed well and to be quality structures, not built under a time crunch from day one, which does not make sense from a quality of construction standpoint and does not line up with what we all are trying to accomplish here, which is to provide long-term, quality, affordable housing for our communities.

Given these delays are due to issues outside of anyone's control, we believe that a PIS extension would be a great solution to ease our credit team's concerns and to provide ample time to complete this important project in Weslaco. Please feel free to reach out to me with any additional questions. I am very happy to help and we are so excited to be part of this great project! Thank you again for the opportunity and I hope you have a great afternoon.

#### Misty D. Ramsey

Vice President Community Lending & Investment

Wells Fargo Corporate & Investment Banking 201 Main Street | Suite 300 | Fort Worth, Texas 76102 MAC T9639-031 | Tel 682-316-1299 | Cell 682-802-1488

misty.d.ramsey@wellsfargo.com

This electronic communication is subject to a disclaimer, please click on the following link or cut and paste the link into the address bar of your browser.

https://www.wellsfargo.com/com/disclaimer/ged5

#### **Exhibit B**

#### Affordable Housing Finance Article Link

https://www.housingfinance.com/news/rising-costs-hit-affordable-housing-projects\_o

## 2a



### TDHCA Outreach and Media Analysis, September 2022

A compilation of TDHCA media analysis designed to enhance the awareness of TDHCA programs and services among key stakeholder groups and the general public, and outreach activities, such as trainings and webinars. The following is an analysis of print and broadcast news, and social media reporting for the time period of September 1 through September 30, 2022 (news articles that specifically mentioned the Department, Texas Rent Relief Program, Texas Homeowner Assistance and/or Texas Utility Help).

Total number of articles referencing TDHCA, TRR, TXHAF, TUH: 37 Breakdown by Medium:<sup>1</sup>

Print: 4 (Editorials/Columnists = 0)

Broadcast: 19

Trade, Government or Internet-Based Publications: 14



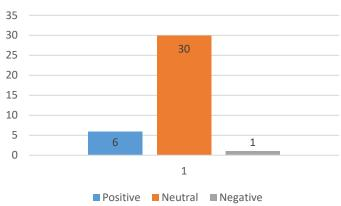
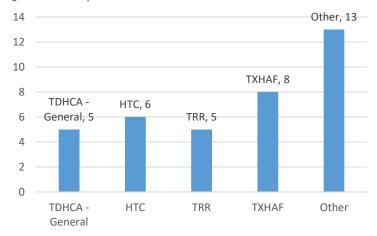
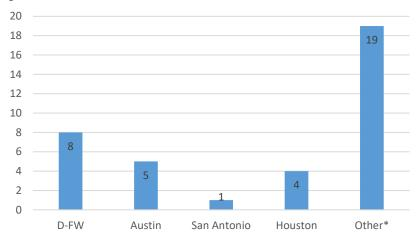


Figure 2 News Topic



<sup>&</sup>lt;sup>1</sup> Broadcast numbers may represent instances in which TDHCA was referenced on a television or radio station's website, rather than in a specific broadcast news segment

Figure 3 Media Market

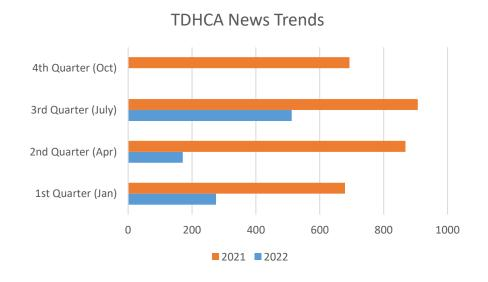


#### **Summary:**

Reporting on activities by the news media totaled 37 references in September 2022. Several TDHCA programs and the Texas Homeowner Assistance Fund dominated the news cycle. All positive news mentions stemmed from TDHCA providing additional funding to the Texas Access to Justice Foundation through the Housing Stability Services Program (funded through Emergency Rental Assistance).

For comparison purposes, the September 2022 news mentions were fewer than in September 2021 (93 total; 70 related to TRR).

The following table illustrates the number of news mentions during each month or quarter of 2022 compared to 2021. There were 512 news articles mentioning TDHCA and/or related programs reported for the third quarter of 2022 (July-September), a decline as compared to the 907 news mentions for the same timeframe in 2021.



#### Social media:

Through September 2022, TDHCA has nearly 3,400 followers to its Twitter account and 6,700 followers to its Facebook account. TDHCA's YouTube channel had more than 4,500 views in September. The following is a summary analysis of TDHCA's efforts to engage stakeholders and the public on federal and state resources, initiatives, and programs.

•							
Month/Yr	Posts	Clicks	Engagements	Shared posts	Liked posts		
January 2022	35	14	118	12	46		
February 2022	47	70	42	2	16		
March 2022	66	43	131	47	48		
April 2022	62	0	51	8	27		
May 2022	66	905	198	71	50		
June 2022	52	8	110	31	31		
July 2022	43	3	53	9	31		
August 2022	13	0	73	14	37		
Sept. 2022	37	13	66	3	54		

<sup>\*</sup> Clicks = number of times an individual clicked on a link provided in a post. Engagements = any action a person takes on our post

	<b>y</b>						
Month/Yr	Tweets	Clicks	Engagements	Retweets	Liked posts		
January 2022	35	128	20	7	13		
February 2022	47	186	14	7	4		
March 2022	67	318	39	12	21		
April 2022	61	171	29	6	17		
May 2022	75	288	31	7	15		
June 2022	55	44	30	6	20		
July 2022	71	23	43	12	21		
August 2022	15	75	24	10	8		
Sept. 2022	36	26	12	3	6		

<sup>\*</sup> Clicks = number of times an individual clicked on a link provided in a post. Engagements = any action a person takes on our post

#### **₽** YouTube

Month	Views	Watch time	Avg. view	Impressions	Impressions
		(hours)	duration		click-through
					rate
January 2022	3,478	176.9	3:03	19,871	4.0%
February 2022	1,839	125.2	4:05	15,141	3.4%
March 2022	1,890	143.2	4:32	16,764	3.5%
April 2022	3,154	205.1	3:54	18,194	4.0%

May 2022	3,043	180.1	3:33	14,734	3.9%
June 2022	3,273	193.7	3:33	14,114	3.9%
July 2022	5,136	268.0	3:07	15,927	4.2%
August 2022	5,249	299.6	3:25	14,8858	3.9%
Sept. 2022	4,559	217.5	2:51	14,181	3.6%

#### <u>Top 50 videos for September 2022</u>

Content	Views ↓	Watch time (hours)	Subscribers	Impressions	Impressions click-through rate
Help For Texans tutorial	1,479 35.2%	43.8 23.3%	4 8.7%	170	1.8%
How to apply: Texas Homeowners Assistance Fund	890 21.2%	13.9 7.4%	15 32.6%	584	9.4%
Texas Homebuyer Program introduction	233 5.6%	2.9 1.5%	0 0.0%	150	6.7%
Texas Rent Relief Program Tutorial – Setting Up Bill.com Account f	219 5.2%	3.2 1.7%	8 17.4%	452	4.9%
Texas Rent Relief Program Registration Tutorial	196 4.7%	1.4 0.7%	2 4.4%	272	2.6%
Texas Rent Relief Program Completing Application Tutorial	174 4.2%	1.6 0.9%	1 2.2%	736	5.6%
Help for Texans in Spanish	90 2.1%	2.6 1.4%	0 0.0%	164	2.4%
TDHCA Training: Section 811 Project Rental Assistance Program	74 1.8%	8.6 4.6%	3 6.5%	915	5.1%
Texas Rent Relief Program Landlord Application Tutorial	58 1.4%	1.8 1.0%	1 2.2%	353	3.4%
Fair Housing 101: The Basics of Fair Housing in Texas	43 1.0%	10.5 5.6%	1 2.2%	334	7.8%
Texas Eviction Diversion Program Overview – September 9, 2021	41 1.0%	3.1 1.6%	2 4.4%	328	4.6%
Fair Housing Special Topics: How to Create an Affirmative Marketin	39 0.9%	5.3 2.8%	0 0.0%	144	4.9%
Utility Allowance Training 2022	39 0.9%	5.8 3.1%	1 2.2%	1,984	0.9%
TDHCA HAF Subrecipient Training Two 2	36 0.9%	4.8 2.6%	0 0.0%	413	3.4%
Utility Allowance Training - May 5, 2021	33 0.8%	3.2 1.7%	0 0.0%	157	4.5%
Low Income Water/Wastewater Assistance Program (LIHWAP) Ove	33 0.8%	5.4 2.9%	0 0.0%	269	3.7%
ERA2 Housing Stability Services Contract Implementation Webinar	30 0.7%	6.6 3.5%	1 2.2%	280	3.9%
CEAP-LIHWAP Quarterly Webinar – September 2022	29 0.7%	4.2 2.2%	0 0.0%	531	1.7%
Monitoring Reviews: Beginning to End	28 0.7%	3.7 2.0%	0 0.0%	346	2.9%
TDHCA HAF Subrecipient Fraud Training	26 0.6%	4.4 2.4%	0 0.0%	281	3.2%
Texas Rent Relief Program Landlord Tips	23 0.6%	0.3 0.2%	0 0.0%	510	1.6%
20 IncomeDeterminationTraining	20 0.5%	3.5 1.9%	0 0.0%	65	6.2%
How to Apply: Texas Homeowners Assistance Fund	19 0.5%	0.3 0.1%	0 0.0%	168	6.6%
TDHCA HAF Subrecipient Training One 1	19 0.5%	2.9 1.6%	0 0.0%	225	2.2%
Como Completar Su Aplicación para el Programa de Asistencia de	17 0.4%	0.2 0.1%	0 0.0%	113	2.7%
Fair Housing Special Topics: Reasonable Accommodations, Modifi	16 0.4%	1.2 0.6%	0 0.0%	297	4.0%
Overview of Updates to Compliance, Affirmative Marketing and Writ	16 0.4%	4.5 2.4%	0 0.0%	93	1.1%
TDHCA's Multifamily Direct Loan Training - Sept. 24, 2020	15 0.4%	3.8 2.0%	0 0.0%	118	4.2%

Content		/iews	<b>4</b>		ch time (hours)	St	bscribers	Impress	ions	Impressions click-through rate
ERA2 Housing Stability Services Contract Implementation Webinar	15	5 (	0.4%	1.2	0.7%	(	0.0%		130	4.6%
Supportive Services for Affordable Developments	14	4 (	0.3%	5.6	3.0%	1	2.2%		207	1.0%
CEAP/LIHWAP Quarterly Webinar - March 2022	14	4 (	0.3%	1.8	1.0%	(	0.0%		51	2.0%
Texas Utility Help Vendor Webinar	14	4 (	0.3%	0.4	0.2%	(	0.0%		192	4.2%
Compliance Monitoring & Tracking System (CMTS) Training	13	3 (	0.3%	0.8	0.5%	(	0.0%		75	1.3%
Fair Housing Special Topics: The Violence Against Women Act in F	12	2 (	0.3%	2.7	1.4%	:	4.4%		243	3.7%
Fair Housing Special Topics: Assistance Animals, Service Animals,	12	2 (	0.3%	3.4	1.8%	(	0.0%		173	5.8%
ERA2 Housing Stability Services Contract Implementation Webinar	11	1 (	0.3%	1.7	0.9%	(	0.0%		124	2.4%
Frequently Asked Questions about Utility Allowances	11	1 (	0.3%	2.0	1.1%	(	0.0%		268	1.5%
Accessing Texas Department of Aging and Disability Services	11	1 (	0.3%	0.9	0.5%	(	0.0%		182	2.8%
Average Income Webinar - Sept. 2, 2020	11	1 (	0.3%	2.8	1.5%	(	0.0%		108	3.7%
Housing Stability Services Contract Implementation Webinar	10	) (	0.2%	2.0	1.1%	(	0.0%		120	5.8%
Introduction to the Low Income Water/Wastewater Assistance Pro	9	9 (	0.2%	0.7	0.4%	(	0.0%		142	4.2%
ERA2 Housing Stability Services NOFA Application Webinar	8	В (	0.2%	0.4	0.2%	(	0.0%		96	2.1%
Texas Emergency Mortgage Assistance Program TEMAP Webinar	7	7 (	0.2%	0.2	0.1%	(	0.0%		133	3.8%
TERAP Application Workshop	-	7 (	0.2%	0.7	0.4%		2.2%		74	0%
Housing Tax Credit after the Federal Compliance Period (Post-15)	-	7 (	0.2%	1.6	0.9%	(	0.0%		65	0%
CEAP-LIHWAP Quarterly Webinar – June 2022	7	7 (	0.2%	0.6	0.3%	(	0.0%		169	1.8%
TXHAF Subrecipient Activities Virtual Forum 20221019 102642 Me	(	5 (	0.1%	0.4	0.2%	(	0.0%		166	3.0%
Housing Stability Services Reporting and Housing Contract System	(	5 (	0.1%	0.2	0.1%	(	0.0%		66	6.1%
Como Registrarse Para el Programa de Asistencia de Pago de Rent	į	5 (	0.1%	0.0	0.0%	(	0.0%		55	1.8%
Energy Assistance	4	4 (	0.1%	0.0	0.0%		0.0%		41	0%

#### **TDHCA Outreach September 2022**

A compilation of outreach activities such as meetings, trainings and webinars.

Department	Meeting	Meeting Title	Attendees
	Date		(includes
			organizer)
Compliance	Sep 08,	Income Determination	135
	2022	training through TAA	
Housing Stability Services	Sep 08,	Monthly HSS office hours for	16
(HSS)	2022	subrecipients	
Community Affairs WAP	Seep 13,	WAP Network Quarterly	94
	2022	Network Call	
Compliance	Sep 13,	Monitoring Review: Beginning	282
	2022	to End	
Community Affairs	Sep 14,	CEAP/LIHWAP Quarterly	113
CEAP/LIHWAP	2022	Network Call	
Compliance	Sep 15,	Housing Tax Credit training	80
	2022	through TAA	
HAF Subrecipient Activities	Sep 27,	Subrecipient training 1,	98
	2022	program overview	

Community Affairs WAP	Sep 26, 2022	Energy Audit Training-Session 1/GETCAP	11
Community Affairs WAP	Sep 27, 2022	Energy Audit Training-Session 2/GETCAP	11
HRC	Sep 28, 2022	TICH Quarterly Meeting, THN conference	40

# 2b



#### **TEXAS DEPARTMENT OF HOUSING AND COMMUNITY AFFAIRS**

#### TDHCA One-Time or Temporary Allocations – Pandemic Response and Other Initiatives Report for November 10, 2022

This report reflects one-time or temporary federally awarded allocations of funds, in addition to those funds focused specifically on the programs TDHCA has targeted to assist with Texas' response to COVID-19. Programs reflected include those that were reprogramming of existing funds and those awarded through the administration of federal bills. Beginning November 2022, all completed programs are reported at the end of the report.

#### PERFORMANCE TO DATE ACROSS ALL OPEN AND CLOSED PROGRAMS

Cumulative Performance to Date Across All Programs Reported									
Total of All Funding	Total Funds Obligated <sup>1,2</sup>	Total Funds Spent <sup>1</sup>	Total Served to Date <sup>3,4,5</sup>						
\$4,359,513,162	\$3,248,777,462 (75%)	\$2,959,987,119 (68%)	388,908 households & 1,054,041 persons						

<sup>1.</sup> May include administrative funds obligated and expended. 2. For TRR and HAF, funds are only considered 'Obligated' when they are expended.3. Based on reporting requirements, some programs report households and some report persons. Persons reported above do not comprise the members of the households reported, but are separate persons assisted. 4. For comparability purposes, if the average Texas household size of 2.83 is applied to the number of households served and converted to an estimate of individuals, that estimate would be 1,100,610; when combined with the 1,054,041 of individuals reported that would result in an estimated 2,154,651 individuals assisted with these programs. 5. An additional 583,247 meals were served through the HSS Program that are not otherwise reflected in either the count of households or persons served.

#### **OPEN PROGRAMS**

Program	Timelines / Contract Periods	Planned Activities	Waivers and Initial Approvals Needed	Program Status	Staffing Admin Funds	Served to Date	Total Program Funding Obligated (%) Expended (%)	Other Notes
			CARES ACT FUN	DS				
CSBG CARES	<ul> <li>Board approved April 2020</li> <li>Must expend 90% by August 31, 2022</li> <li>45 day closeout period</li> </ul>	90% to CAAs using regular CSBG formula for households affected by COVID-19; 2% (\$949,120) to Texas Homeless Network (THN); 7% for an eviction diversion pilot program; 1% for state admin Geography: Available statewide Income Eligibility: 200% of poverty (normally is 125%)	The <u>flexibilities</u> allowed by <u>USHHS</u> have been accepted.	The posting of the information for this program reflects the prior month of activity and subrecipients are provided a close-out period; therefore, this report will not reflect the August 31, 2022 final expenditures until December 2022.	1 Art. IX FTE for CSBG reporting 1% admin (\$474,560)	146,462 persons	\$48,102,282 \$48,102,282 <b>100%</b> \$44,570,526 93%	40 CAA subs
CDBG CARES – Phases I, II and III	Board approved general use of the funds for CDBG Phase I in April 2020 and Plan Amendments in October 2020, January 2021, and July 2021  80% of funds must be expended by November 3, 2023; remaining 20% by November 3, 2026  90-day closeout period	Planned Usage: rental assistance in 40 cities/counties (completed); mortgage payment assistance in 40 counties; legal services; assistance for providers of persons with disabilities (completed); food expenses; and community resiliency activities.  See Also Attached Report.  Geography: Varies by activity type.	HUD agreement executed November 3, 2020. All Plan Amendments approved.	See Attached Report.  Staff has been working closely with all Community Resiliency Program awardees on environmental and other activities which must occur prior to contract execution.	CDBG Director position filled. 7 other positions filled. All FTES are Art. IX Up to 7% admin and TA budget (\$9,929,238)	420,044 persons	1st allocation: \$40,000,886 2nd Allocation: \$63,546,200 3rd Allocation: \$38,299,172 Total: \$141,846,258 \$118,759,714* 83.72% \$86,020,046* 60.64%	Income Eligibility: For persons at or below 80% of AMI. * Figure includes TDHCA admin funds.

Program	Timelines / Contract Periods	Planned Activities	Waivers and Initial Approvals Needed	Program Status	Staffing Admin Funds	Served to Date	Total Program Funding  Obligated (%) Expended (%)	Other Notes
ESG CARES – Phase I & 2	Board approved programming plan for ESG1 on April 2020; ESG1 awards made July 23, 2020 and ESG2 awards made January 14, 2021      Deadline to expend 80% by March 31, 2022 was removed by HUD; new benchmark for June 2022 has been met      Expend original allocation by September 30, 2023      Expend any reallocated funds by June 30, 2024      90 day closeout period	<ul> <li>ESG1: Existing subs were offered funds. ESG         Coordinators decided via local process for their         COC, in three areas without ESG Coordinators awards offered to CoC awardees. Also used for Legal/ HMIS.</li> <li>ESG2: Funding provided for Homelessness Prevention, Rapid Rehousing, HMIS, Street Outreach &amp; Emergency Shelter</li> <li>Geography: Locations of all funded grantees</li> <li>Income Eligibility: 50% AMI for homeless prevention</li> </ul>	TDHCA received a grant agreement for an additional \$5,854,004 in reallocated funds; these funds must be obligated by May 20, 2023 and will expire June 30, 2024.	<ul> <li>152 contracts         executed: 46         active, 104 closed,         2 expired pending         closure.</li> <li>Obligation         updates ongoing         due to         reallocation of         funds.</li> <li>Deobligated funds         offered to other         subrecipients;         contract         amendments         being routed.</li> </ul>	3 Art. IX FTE (1 FTE has left and will not be replaced)  Up to 5 % admin (\$5,187,681.20)  This number may shift over time if unused funds are shifted to subrecipient contracts.	85,147 persons	\$103,646,620* \$97,123,161** 94% \$81,655,875** 78%  **Includes TDHCA admin	*Note that these figures now include the reallocated funds received in September 2022.

Program	Timelines / Contract Periods	Planned Activities	Waivers and Initial Approvals Needed	Program Status	Staffing Admin Funds	Served to Date	Total Program Funding  Obligated (%) Expended (%)	Other Notes
		CORONAVIRUS RELIEF BILL -	ONSOLIDATED APPROPI	RIATIONS ACT OF 2	021			
Texas Rent Relief (TRR) Program (Funded with ERA1 and ERA2)	The program dedicates funds through Treasury specifically for rental and utility assistance. The first allocation (Consolidated Appropriations Act) is ERA1. The second allocation (American Rescue Plan Act) Section 3201, is ERA2.  ERA1: Required to expend original allocation by September 30, 2022 and reallocated funds by December 29, 2022.  ERA2: Required to expend all funds by September 30, 2025.	Program provides up to 18 months of rental and utility assistance including arrears. Households must reapply every 3 months. Program is run by the state with no subrecipients. 10% of funds are for Housing Stability Services (see following row). \$11.5M of ERA2 funds were designated by the Board for other affordable rental housing which is being administered by TDHCA's Multifamily Direct Loans (MFDL) program after 10/01/22. Established a 10% set-aside for eviction diversion; households facing eviction and utility disconnections are prioritized for processing. Treasury has provided periodic updated FAQs as informal guidance — most recently July 27, 2022.  Geography: Statewide. Income Eligibility: For households at or <80% AMI.	Treasury Reallocation: To date, TRR has received \$184M in reallocated funds from the Treasury and local/county programs in Texas.  On 10/14/22, Treasury notified Dept. that \$28M additional ERA2 funds will be reallocated to TDHCA. Once deposited, these funds will be incorporated into this report.	With reallocated funds now available, TRR staff is reviewing previously unfunded applications that had been submitted before the application portal was closed in November 2021. Staff is conducting outreach to applicants to confirm they still need assistance and provide applicants the opportunity to update their applications. TRR has met the expenditure deadline of 9/30/22 for the program's initial ERA1 allocation. The program will continue expending reallocated ERA1 funds through the 12/29/22 deadline.	Positions filled include Director and 20 positions. Staffing includes a team for the Housing Stability Services activity.  All FTES are Art. IX  Admin Allowed (All ERA): 10% ERA1 15% ERA2 \$315,642,040	313,032 house- holds served (As of 10/28/22)	Allocations Initial ERA1: \$1,308,110,630 Initial ERA2: \$1,079,786,857 Reallocated ERA1 and ERA2: \$184,476,305 Interest ERA1 and ERA2*: \$3,526,018  Available for Rent/Utility Payments** \$2,154,057,436  Rent/Utility Expended*** \$2,084,777,431 96.8%  Admin. Expended**** \$189,922,455 74.4%	* Interest was Allocated on 12/2/21, 5/4/22, 8/10/22, and 9/20/22  ** Amount is total allocation less funds for HSS, MFDL and Admin  *** Per Internal Report 10/28/22  **** Per Internal Report as of 10/28/22.
Housing Stability Services (HSS) Program (funded by ERA1 and 2)	These funds are a subset of the ERA funds in the row above. Up to 10% of the funds from ERA1 and ERA2 are authorized for housing stability.  ERA1: Must expend funds by September 30, 2022  ERA2: Must expend funds by September 30, 2025	Program provides funds to local communities or nonprofits for them to provide eligible Texans with a variety of services that help household maintain or obtain stable housing including legal services, outreach services, shelter services, community services, and services offered at permanent supportive housing properties.  Geography: Available where Subrecipients are located. Income Eligibility: For households at or below 80% AMI.	Treasury has provided periodic updated FAQs as informal program guidance. Closeout guidance for ERA1 funds was posted September 19, 2022. As guidance is released, HSS policies are adjusted.	ERA1: 28 contracts executed with TAJF, 1 COG and 26 non-profits; MOU executed with TVC.  ERA2: 46 contracts executed with TAJF, THN, 2 cities, 2 MHMRs, 1 PHA, and 37 other non-profits; MOU with TVC planned for SFY 2023-24.  18 Subrecipients have both ERA1 and ERA2 contracts.	*In the Sept. report, individuals served were reported as households served in error; now corrected.	ERA 1 583,247 meals served ERA 1* 45,329 hh served ERA 2* 7,619 hh served	Total \$163,624,659 <u>HSS ERA1</u> Obligated: \$58,874,659 100% Expended: \$58,710,400.82 99.7% <u>HSS ERA2</u> Obligated: \$104,750,000 100% Expended: \$10,005,748.85 9.55%	27 of the 28 ERA1 HSS contracts ended on August 31, 2022, and are now in the close- out phase. Final ERA1 HSS Program summaries will be made available on the HSS webpage at https://www.tdh ca.state.tx.us/HS S.htm hh=households

Program	Timelines / Contract Periods	Planned Activities	Waivers and Initial Approvals Needed	Program Status	Staffing Admin Funds	Served to Date	Total Program Funding Obligated (%) Expended (%)	Other Notes
Low-Income Household Water Assistance Program (LIHWAP1)	Part of the appropriation bill; provides dedicated funds through HHS for the Low-Income Household Drinking Water and Wastewater Emergency Assistance Program  Must obligate and expend funds by: September 30, 2023	Program provides funds to assist low-income households by providing funds to owners/operators of public water and treatment systems to reduce arrearages charged. Funds are directed through the LIHEAP network of subs and a statewide web-based vendor.  Geography: Statewide Income Eligibility: 150% federal poverty level	Executed agreement for funds on April 22, 2021. HHS approved TDHCA's LIHWAP Plan on October 22, 2021.	33 contracts have been executed. Lubbock declined funds. Statewide availability of these funds through a web-based platform also began in July 2022.	3 Art. IX FTEs  Admin 15% Any FTES will be Art. IX	25,786 persons	\$51,801,876 \$44,031,595 85%* \$4,762,820 9.2%	\$638M Nationally *Remaining 15% is for admin. All program funds are obligated.

Program	Timelines / Contract Periods	Planned Activities	Waivers and Initial Approvals Needed	Program Status	Staffing Admin Funds	Served to Date	Total Program Funding  Obligated (%) Expended (%)	Other Notes
		AMERICA	N RESCUE PLAN	(ARPA) – Public Law 11	7-2			
HOME ARP Program	Section 3205 of the American Rescue Plan. Dedicates funds through HUD allowing flexible uses that can include typical HOME activities as well as homeless services and non-congregate shelter  Must expend funds by September 30, 2030	Funds are programmed for development of rental housing, development of noncongregate shelter, and operating costs/capacity building for eligible nonprofit organizations.  Geography: Available where Subrecipients/developers are located Households Eligibility: (See Other Notes)	The existing waiver from the Governor relating to limits on using the funds in rural areas will be utilized to allow the funds to assist homeless persons in urban and rural areas.	Request received for \$8.1M out of \$10M HOME-ARP National Housing Trust Fund Set-Aside. Two NOFAs are pending release: (1) Rental Development and (2) Nonprofit Capacity Building/Operating Cost for Non-Congregate Shelters.	A HOME-ARP Division has been established, with six FTEs, and additional hires in process.  All FTES are Art. IX  10% for admin/planning (\$13,296,915)	0	*\$119,672,232 \$0 0% \$0 0%	*Excludes admin. Eligibility: homeless, at risk of homelessness, those fleeing Domestic Violence, populations with housing instability
LIHEAP ARP	Passed as Section 2911 of the American Rescue Plan, dedicates funds through HHS for home energy costs.  Must expend funds by: September 30, 2023	99% of funds were programmed in April 2021 to CEAP subs using a modified formula; 1% for state admin. Some funds also being directed to a statewide web-based vendor.  Geography: Available statewide Income Eligibility: 150% of federal poverty level	None needed.	On March 1, 2022, flexibilities were granted. A statewide provider to provide CEAP ARP was selected in May 2022 and made funds available in July 2022.	FTEs noted under CARES LIHEAP will be utilized for both allocations.  1% admin (TBD)	183,752 persons	\$134,407,308 \$129,720,641 96.5% \$121,035,982 93.3%	\$4.5B nationally.
LIHWAP2	Passed as Section 2912 of the American Rescue Plan, dedicates funds through HHS for home water costs  Must obligate and expend funds by: September 30, 2023	See LIHWAP1 above. HHS will administer LIHWAP1 and 2 under one LIHWAP Plan. Because of the different funding sources, separate contracts will be required.  Geography: Statewide  Income Eligibility: TBD	Executed agreement for funds on April 22, 2021. HHS approved TDHCA's LIHWAP Plan on October 22, 2021	Contracts will be released when the first round of LIHWAP is expended. This allocation of funds may be directed to the statewide provider.	FTEs noted under Appropriation Act LIHWAP will be utilized for both allocations. Admin % not yet determined	1,705 Persons	\$40,597,082 \$40,191,111 99% \$3,957,837 9.8%	\$500M Nationally

Program	Timelines / Contract Periods	Planned Activities	Waivers and Initial Approvals Needed	Program Status	Staffing Admin Funds	Served to Date	Total Program Funding  Obligated (%) Expended (%)	Other Notes
Homeowner Assistance Fund (HAF)	Passed as section 3206 of the American Rescue Plan, dedicates funds through Treasury specifically for preventing mortgage delinquencies, defaults, foreclosures, loss of utilities and displacement.  Must expend funds by September 30, 2026	The HAF Plan includes: 1) a Mortgage Reinstatement Program that provides up to \$65,000 per qualified household to eliminate or reduce past-due payments and other delinquent amounts, including payments under a forbearance plan, forward mortgages, reverse mortgages, loans secured by manufactured homes, or contracts for deed; 2) a Property Charge Default Resolution Program that provides up to \$25,000 per qualified household to resolve delinquent property charges, including past due property taxes, insurance premiums, condo and homeowner association fees, and cooperative maintenance or common charges, including up to 90 days of upcoming property charges; and 3) a Monthly (cont. under Other Notes)	Treasury approved the HAF Plan on January 28, 2022. Subsequent plan amendments have been submitted and approval received.  Geography: Statewide Income Eligibility: Household income at or below greater of 100% AMI or 100% of national median income.	All funding has been received.  The program became available statewide on March 2, 2022.	The HAF Division includes 12 FTEs.  All FTES are Art. IX  Up to 15% (\$126,332,101) for admin	19,903 hholds	\$842,214,006 <u>Expended</u> \$196,515,686 23.3%	\$9.9B nationally.  (cont. from Planned Activities) Payment Assistance Program (in addition to the Reinstatement Assistance) that provides up to three months of full monthly payment assistance to qualified homeowners that are past due on their mortgage and are facing a continuing hardship (total household assistance may still not exceed \$65,000).
HAF Subrecipient Activities	These funds are a subset of the HAF funds in the row above. \$30.5 million was programmed in the HAF Plan for Subrecipient Activities.  Must expend funds by September 30, 2026	Program provides funds to local communities or nonprofits for them to provide one or more of three eligible types of assistance: 1) serve as an Intake Center to assist households in applying for HAF funds, 2) provide Housing Counseling Services, and/or 3) provide Legal Services related to Homeownership.  Geography: Available where Subrecipients are located. Income Eligibility: Household income at or below greater of 100% AMI or 100% of national median income.	See above for HAF	Board has approved 27 awards to subrecipients  13 agreements have been executed to date.  Legal and Housing Counsel will have reporting activity in Nov.	HAF Subrecipient Activity Division has 8 FTEs; additional hires may be made	Intake 164 Legal Svcs. 0 Housing Counsel 0	Total \$30,500,000 Obligated: \$18,492,754 61% Expended: \$388,726.80 1.27%	A NOFA was released on October 26 available through December 15 for the remaining \$12K of funding to fill gaps in service types and underserved populations

Program	Timelines / Contract Periods	Planned Activities	Waivers and Initial Approvals Needed	Program Status	Staffing Admin Funds	Served to Date	Total Program Funding  Obligated (%) Expended (%)	Other Notes
Emergency Housing Vouchers (EHV)	Passed as Section 3202 of the American Rescue Plan, dedicates vouchers through HUD for emergency rental assistance.  HUD Authority to Recapture May Occur as Early As: 1 Year from Funding (if vouchers are unissued)  Initial Funding Term Expires: Dec. 31, 2022  Can Reissue EHV until: Sept. 30, 2023  Renewal Funds Available for 'Occupied Units' through: Sept. 30, 2030	TDHCA was allocated 798 vouchers by HUD. The award includes funds for the vouchers (\$7,933,560) plus funds to provide services (\$2,793,000) and funds for admin (\$763,788). Vouchers are for households who are: (1) homeless, (2) at risk of homelessness, (3) fleeing, or attempting to flee, domestic violence, dating violence, sexual assault, stalking, or human trafficking, or (4) recently homeless.  Geography: Balance of State Continuum of Care counties underserved by an EHV- awarded PHA and Heart of Texas Homeless Coalition service area Income Eligibility: Not to exceed 50% of AMI	Significant waivers have been authorized by HUD, with most expiring 6/30/2022. TDHCA will seek to maximize its use of these waivers, potentially requesting extensions to the extent that households will not be offered a voucher if they would be ineligible at renewal.  TDHCA updated its PHA Admin Plan to reflect our plan for the service fee (see last column) and other program elements.	Executed contracts with CoC partners: the Heart of Texas Homeless Coalition and Texas Homeless Network (the Balance of State CoC).  Referrals to TDHCA: 411 Vouchers Issued: 204 Declined: 51 Housed: 75	Program is being administered jointly by the Section 8 and Section 811 areas due to the unique nature of the program.  3 new positions are now in place. All paid for by EHV Admin and CSBG Admin.  FTES are Art. IX	75	Total \$11,490,348 Rent Payments Avail: \$7,933,560 HAP Obligated: \$109,678 1.38% HAP Expended: \$103,693 1.38% Service Contracts Avail: \$2,793,000 Obligated: \$1,504,868 53.88% Expended: \$223,725 8%	\$5 billion Nationally  A service fee of \$3,500 per unit is authorized separate from the rental assistance payment. The fee total is not tied to each voucher, but is a combined total of funds for services. Services may include: housing search assistance; deposits, holding fees, and application fees; owner- related uses; and other eligible uses.

Program	Timelines / Contract Periods	Planned Activities	Waivers and Initial Approvals Needed	Program Status	Staffing Admin Funds	Served to Date	Total Program Funding Obligated (%) Expended (%)	Other Notes
		INFRASTRUCTUR	E INVESTMENT A	ND JOBS ACT – Public I	aw 117-58			
LIHEAP*	Passed as Section 501 of the Infrastructure Investment and Jobs Act, dedicates funds through HHS for home energy costs.  Must expend funds by: September 30, 2026	Funds nationally to be released in annual increments of \$100 million each year for the next 5 years. These funds will be made available to each state as part of its annual LIHEAP allocation; the Department therefore will handle these as part of our annual allocation.  Geography: Available statewide Income Eligibility: 150% of poverty	None needed.	On March 1, 2022, flexibilities were granted. A statewide provider to provide LIHEAP was selected in May 2022 and made funds available in July 2022.	FTEs noted under CARES LIHEAP will be utilized for both allocations.	0	Total \$9,627,413 \$9,627,413 100% \$647,392 7%	\$500 million nationally *Nationally LIHEAP also received an additional \$1 billion in 2023 grant funds that will generate an increase for Texas of approximately \$40-50 million. HHS has not released allocations at this time.
BIL WAP (Bipartisan Infrastructure Law Weatherization Assistance Program)	Passed as Section 40551 of the Infrastructure Investment and Jobs Act (Public Law 117- 58), dedicates funds through Department of Energy for home weatherization.  Law has no date by which funds must be expended; DOE strongly recommends activities be completed within 5 years of receipt of the funds.	Single family and multifamily weatherization of units.  Additional restrictions added to the program through the bill beyond typical DOE WAP include Davis-Bacon, Buy American, NEPA, etc. In addition, DOE has applied several Administration priorities, including a focus on workforce development and diversity, and inclusion and equity on delivering funds.  Because this award amount is more than 20 times the typical annual DOE award, staff obtained Board authority in December 2021 to procure a statewide DOE WAP administrator to augment the work of the network.  Geography: Available statewide Income Eligibility: 200% of poverty	Not yet known.	In September 2022 DOE directed TDHCA to proceed with release of its 5-Year Plan for public comment. Staff had obtained Board authority to do so in May 2022. The public comment period was held from Sept. 18 to 28, and the Plan was submitted to DOE on September 30. Statewide provider procurement is in drafting.	FTEs will be added once further guidance and information is available from DOE. Admin. TBD	0	\$173,162,598 (\$142,944,233 for Program and \$30,218,365 for Training and TA)	15% of grant made available initially.

#### CLOSED / COMPLETED PROGRAMS

Program	Timelines / Contract Periods	eriods		Program Status	Staffing Admin Funds	Served to Date	Total Program Funding Obligated (%) Drawn (%)	Other Notes
EARLY REPROGRAMMING OF EXISTING TDHCA PROG					FUNDS			
HOME Program Tenant Based Rental Assistance (TBRA) for COVID-19 DR	NA: Reservation Agreements	Program provided 3-6 months of rental assistance through existing or new HOME subrecipients.  Geography: Was available where subrecipients applied. 23 administrators covered 120 counties Income Eligibility: Households at or below 80% AMFI based on current circumstances	All necessary waivers for this activity were authorized by the OOG and HUD via HUD's mega- waiver of April 10, 2020. HUD waivers were extended by HUD in December 2020 to expire September 30, 2021.	COMPLETED	No added TDHCA staffing No added admin funds	2,612 house- holds	\$11,026,701* \$11,026,701 100% \$11,026,701 100%	* Total Program Funding was originally authorized up to \$11,290,076. Ultimately 97.7% of that (\$11,026,701) was obligated and utilized.
Reprogram 2019 and 2020 CSBG Discretionary and Admin. Funds	<ul> <li>Board approval March 2020</li> <li>Recipients contracts were effective March 26, 2020</li> <li>Expenditure Deadline was August 31, 2020</li> </ul>	Used the existing network of Community Action Agencies to provide direct client assistance to low income households economically impacted by COVID- 19  Geography: Available statewide (excluding CWCCP and CSI) Income Eligibility: 200% poverty (normally is 125%)	None	COMPLETED  100% expended	No added TDHCA staffing No added admin funds	9,468 persons	\$1,434,352 1,434,352 100% \$1,434,352 100%	38 CAA subs
Recaptured 2018/2019 HHSP	<ul> <li>Board approval March 2020</li> <li>2018 had to be spent by August 31, 2020; 2019 had to be spent by December 31, 2020</li> </ul>	Allow subrecipients to perform HHSP eligible activities in addressing homelessness and those at risk of homelessness  Geography: Available 9 largest metro areas Income Eligibility: Generally 30%  AMFI if applicable	Approval from Comptroller granted	COMPLETED 100% expended	No added TDHCA staffing No added admin funds	462 persons	\$191,939.53 \$191,939.53 100% \$191,939.53 100%	9 subs

Program	Timelines / Contract Periods	Planned Activities	Waivers and Initial Approvals Needed	Program Status	Staffing Admin Funds	Served to Date	Total Program Funding Obligated (%) Drawn (%)	Other Notes
			CARES ACT FUN	DS				
LIHEAP CARES	<ul> <li>Board approved April 2020</li> <li>Expend deadline was Sept. 30, 2021</li> <li>45 day closeout period</li> </ul>	99% to CEAP subs for households affected by COVID-19; 1% for state admin (no weatherization)  Geography: Available statewide Income Eligibility: 150% of poverty	The <u>flexibilities</u> allowed by <u>USHHS</u> were accepted	COMPLETED	1 Art. IX FTE for CEAP TA/capacity (1 Filled) 1% admin (\$892,670)	181,215 persons	\$94,023,896 \$93,483,658 99% \$63,898,418 68%	An estimated \$29,676,554 was not expended by subrecipients by the deadline. Unused funds were returned to HHS.
Housing Choice Voucher Program Admin	Expend deadline was Dec. 31, 2021  • 1 <sup>st</sup> Award: \$117,268  • 2 <sup>nd</sup> Award: \$140,871	Software upgrades with     Housing Pro to allow more     efficient remote interface     Landlord incentive payments     Ordered 3 tablets for     inspections     October 2020 Board     approved use of funds for     retention payments to     existing owners to ensure     their ongoing participation in     the program	Received HUD interpretation that using funds for software upgrades are acceptable. \$11,620 was paid for the system purchase.	COMPLETED*	No added TDHCA staffing.	142 Land- lord renewals 17 new landlords added	\$258,139 \$83,700 32.42% \$83,700 32.42%	* \$174,439 of admin was returned to HUD. Funds were not allowed to be used for direct household assistance nor were there higher admin expenses.
Housing Choice Voucher Program MVP	Had to issue vouchers by December 31, 2021.  Orig. Allocation: \$105,034*	15 additional MVP vouchers consistent with our award of MVP, which for TDHCA is for Project Access households.  Received award from HUD. Issued the 15 vouchers on May 22, 2020. All 15 were leased.	None needed.	COMPLETED  100% of vouchers utilized	No added TDHCA staffing. No added admin funds.	15 families	\$110,302 <u>HAP Paid*</u> \$53,664 48.65%	Effective Dec. 31, 2021, the funding authority for the 15 housed families was rolled into TDHCA's regular yearly HAP authority.



## Texas Department of Housing and Community Affairs CDBG CARES (Coronavirus Aid, Relief, and Economic Security) Act Programs

***							
Texas Emergency Rental Assistance Program (TERAP)	Texas Emergency Mortgage Assistance Program (TEMAP)	Legal Services to Persons with Disabilities	Relief to Service Providers for Persons with Disabilities	Food Distribution	Community Resiliency Program		
Rental assistance (up to six months, including arrears) to income-eligible households impacted by COVID-19 to help provide housing stability during the pandemic. Funds can also be used for eviction diversion, which provides rental assistance to tenants who have been sued for eviction. TERAP was initially funded for \$33,981,073.89, however small amounts of funds have been unused or deobligated*.	Mortgage assistance (up to six months, including arrears) to income- eligible homeowners who have been  economically impacted by COVID-19  to help provide housing stability  during the pandemic.	COMPLETED Legal services assistance for persons with disabilities to obtain or retain housing as a result of COVID-19. Legal services include legal advice and legal representation by licensed attorneys in good standing with the State Bar of Texas.	Assistance to help providers continue serving residential persons with disabilities during the pandemic by reimbursing for allowable expenses undertaken to prevent, prepare for, or respond to COVID-19. Assistance was initially programmed for \$5,000,000, but \$1,695,017.65 was unused and deobligated by the administrator*.	Assistance to eligible food bank providers that have been economically impacted by COVID-19. Funds will be utilized to reimburse food banks for bulk food purchases to be distributed statewide.	Assistance to low- and moderate- income persons, and rural and small metro communities, to create, expand or enhance public facilities that provide medical care, social services, and/or emergency housing to prevent the transmission of COVID-19 and allow for adequate social distancing or remote access.		
Start Date: January 15, 2021 Persons Assisted: 16,606	Start Date: June 15, 2021 Persons Assisted to Date: 11,777	Start Date: April 1, 2021 Persons Assisted: 750	Start Date: April 15, 2021 Persons Assisted: 3,592 Providers Assisted: 50	Start Date: October 1, 2021 Persons Assisted to Date: 387,319	Start Date: May 2022		
Program Administrators: 41 entitlement city and county governments throughout Texas	Program Administrators: 48 cities, counties and other local and regional service providers	Program Administrator: Disability Rights Texas	Program Administrator: My Health My Resources of Tarrant County	Program Administrator: Feeding Texas, a network of 21 member food banks	Program Administrators: 15 Non-Entitlement Communities throughout Texas		
Service Area: 41 entitlement cities and counties	Service area: Statewide - All 254 counties in Texas	Service area: Statewide - All 254 counties in Texas	Service area: Statewide - All 254 counties in Texas	Service area: Statewide - All 254 counties in Texas	Service Area: Non-Entitlement communities in Texas		
Programmed Funds: \$29,130,628.78	Programmed Funds: \$22,606,262.70	Programmed Funds: \$445,000.00	Programmed Funds: \$3,304,982.35	Programmed Funds: \$30,000,000.00	Programmed Funds: \$43,389,567.99		
Contracted Funds: \$29,130,628.78	Contracted Funds: \$22,606,262.70	Contracted Funds: \$445,000.00	Contracted Funds: \$3,304,982.35	Contracted Funds: \$30,000,000.00	Contracted Funds: \$23,788,602.24		
Expended Funds: \$29,130,628.78	Expended Funds: \$20,431,068.98	Expended Funds: \$445,000.00	Expended Funds: \$3,304,982.35	Expended Funds: \$29,971,341.47	Expended Funds: \$42,536.58		
CDBG CARE	\$ Funds by Program \$29,130,628.78	\$50,000,000.00	CDBG CARES Pro	ogram Funds by Status			
\$43,389,567.99 \$22,606,262.70 \$30,000,000.00 \$20,000,000.00 \$445,000.00 Legal Services \$-  TERAP  TEMAP  TEMAP  Legal Services Relief to Providers Food Distribution  CRP							
Food							

<sup>\*</sup> In the case of funds unused by administrators or deobligated, funds will be reprogrammed and used for awards under the Community Resiliency Program or another existing program.

# **c**

#### **BOARD REPORT ITEM**

#### **BOND FINANCE DIVISION**

#### **NOVEMBER 10, 2022**

Report on the Department's  $4^{TH}$  Quarter Investment Report relating to funds held under Bond Trust Indentures

#### **BACKGROUND**

- The Department's Investment Policy excludes funds invested under a bond trust indenture for the benefit of bond holders because the trustee for each trust indenture controls the authorized investments in accordance with the requirements of that indenture. Management of assets within an indenture is the responsibility of the Trustee. This internal management report is for informational purposes only and, while not required under the Public Funds Investment Act, it is consistent with the prescribed format and detail as required by the Public Funds Investment Act. It details the types of investments, maturity dates, carrying (face amount) values, and fair market values at the beginning and end of the quarter.
- Overall, the portfolio carrying value increased by approximately \$183.3 million (see page 3), resulting in an end of quarter balance of \$2,054,111,896.

The portfolio consists of those investments described in the attached Bond Trust Indentures Supplemental Management Report.

	Beginning	Ending
	Quarter	Quarter
Mortgage Backed Securities (MBS)	80%	78%
Guaranteed Investment Contracts/Investment Agreements	4%	2%
Repurchase Agreements (Cash Equivalents)	5%	11%
Account Control Agreements (Cash Equivalents)	0%	0%
Municipal Bonds	1%	1%
Treasury Backed Mutual Funds	6%	4%
Treasury Notes / Bonds / SLGs	4%	4%

The decrease in percentage of MBS is due to the repayment of mortgage principal on the MBS. The increase of Repurchase Agreements is due to the issuance of single family bonds, and the temporary reinvestment of mortgage repayments until funds are utilized for bond debt service. The decrease in Investment Contracts/Agreements is due to the origination of mortgage loans and purchase of MBS. The decrease in Treasury Backed Mutual Funds is due to the draw and expenditure of multifamily bond proceeds.

#### Portfolio activity for the quarter:

- The MBS purchases this quarter were approximately \$122.3 million, due to the issuance of single family and multifamily bonds and the investment of proceeds in MBS.
- The maturities in MBS were approximately \$40.3 million, which represent loan repayments or payoffs.

The table below shows the trend in MBS activity.

	4th Qtr 1st Qtr		2nd Qtr	3rd Qtr	4th Qtr		
	FY 21	FY 22	FY 22	FY 22	FY 22	Total	
Purchases	\$ 77,639,238	\$ 67,227,078	\$123,480,568	\$159,385,638	\$ 122,340,335	\$ 550,072,857	
Sales						\$ -	
Maturities	\$ 40,977,810	\$ 39,701,230	\$ 44,208,870	\$ 37,808,668	\$ 40,398,574	\$ 203,095,152	
Transfers						\$ -	

- The process of valuing investments at fair market value identifies unrealized gains and losses. These gains or losses do not impact the overall portfolio because the Department typically holds MBS investments until maturity.
- The fair market value (the amount at which a financial instrument could be exchanged in a current transaction between willing parties) decreased \$38.4 million (see pages 3 and 4), with fair market value less than the carrying value. The national average for a 30-year fixed rate mortgage, as reported by the Freddie Mac Primary Mortgage Market Survey as of August 31, 2022 was 5.55%, up from 5.10% at the end of May 2022. Various factors affect the fair market value of these investments, but there is a correlation between the prevailing mortgage interest rates and the change in market value.
- Given the current financial environment, this change in market value is to be expected.
- The ability of the Department's investments to provide the appropriate cash flow to pay debt service and eventually retire the related bond debt is of more importance than the assessed relative value in the bond market as a whole.
- The more relevant measures of indenture parity are reported on page 5 in the Bond Trust Indenture Parity Comparison. This report shows parity (ratio of assets to liabilities) by indenture with assets greater than liabilities in a range from 105.29% to 107.92%, which would indicate the Department has sufficient assets to meet its obligations.

## TEXAS DEPARTMENT OF HOUSING AND COMMUNITY AFFAIRS HOUSING FINANCE DIVISION PUBLIC FUNDS INVESTMENT ACT Internal Management Report (Sec. 2256.023)

Quarter Ending August 31, 2022

	FAIR VALUE (MARKET) @ 05/31/22	CARRYING VALUE @ 05/31/22	ACCRETION / PURCHASES	AMORTIZATION/ SALES	MATURITIES	TRANSFERS	CARRYING VALUE @ 08/31/22	FAIR VALUE (MARKET) @ 08/31/22	CHANGE IN FAIR VALUE (MARKET)	ACCRUED INT RECVBL F @ 08/31/22	RECOGNIZED GAIN
INDENTURE RELATED:					-					'	
Single Family	787,836,165	785,859,702	217,265,756	(7,700,125)	(28,606,592)	-	966,818,741	952,588,932	(16,206,272)	2,325,164	
RMRB	513,484,642	512,358,567	49,460,150	(51,201,326)	(10,444,204)	-	500,173,187	489,734,084	(11,565,178)	1,614,057	
Taxable Mortgage Prog	2,504,407	2,504,407	29,097	-	-	-	2,533,504	2,533,504	-	937,128	
Multi Family	531,970,919	570,028,194	46,397,021	(30,490,973)	(1,347,778)	-	584,586,464	535,858,251	(10,670,938)	881,915	
	1,835,796,132	1,870,750,871	313,152,023	(89,392,424)	(40,398,574)	-	2,054,111,896	1,980,714,770	(38,442,388)	5,758,264	-

(b) (8) The Department is in compliance with regards to investing its funds in a manner which will provide by priority the following objectives: (1) safety of principal, (2) sufficient liquidity to meet Department cash flow needs, (3) a market rate of return for the risk assumed, and (4) conformation to all applicable state statutes governing the investment of public funds including Section 2306 of the Department's enabling legislation and specifically, Section 2256 of the Texas Government Code, the Public Funds Investment Act.

Per Section 2256.007(d) of the Texas Government Code, the Public Funds Investment Act: Scott Fletcher completed 5.0 hrs. of training on the Texas Public Funds Investment Act on August 5, 2022

Vacant
Director of Administration

10/26/2022
Scott Fletcher
Director of Bond Finance

# TEXAS DEPARTMENT OF HOUSING & COMMUNITY AFFAIRS BOND FINANCE DIVISION BOND TRUST INDENTURES Supplemental Management Report Quarter Ending August 31, 2022

INVESTMENT TYPE	FAIR VALUE (MARKET) @ 05/31/22	CARRYING VALUE @ 05/31/22	ACCRETION / PURCHASES	AMORTIZATION/ SALES	MATURITIES	TRANSFERS	CARRYING VALUE @ 08/31/22	FAIR VALUE (MARKET) @ 08/31/22	CHANGE IN FAIR VALUE (MARKET)	RECOGNIZED GAIN
INDENTURE RELATED:										
Mortgage-Backed Securities	1,468,171,835	1,503,126,573	122,340,335	-	(40,398,574)	-	1,585,068,335	1,513,116,993	(36,996,604)	
Guaranteed Inv Contracts	82,148,866	82,148,866	291,827	(49,093,835)	-	-	33,346,858	33,346,858	-	
Investment Agreements	1,330,796	1,330,796	268,377	-	-	-	1,599,173	1,599,173	-	
Treasury-Backed Mutual Funds	97,774,960	97,774,960	8,238,916	(15,777,689)	-	-	90,236,187	90,236,187	-	
Account Control Agreements	2,615,959	2,615,959	22,869,188	(2,118,588)	-	-	23,366,560	23,366,560	-	
Municpal Bonds	30,065,536	30,065,536	780,750	(4,591,031)	-	-	26,255,254	26,151,326	(103,929)	
Repurchase Agreements	89,640,522	89,640,522	143,854,462	(9,807,615)	-	-	223,687,369	223,687,369	-	
Treasury Notes / Bonds	64,047,657	64,047,657	14,508,167	(8,003,665)	-	-	70,552,160	69,210,305	(1,341,855)	
•	1,835,796,132	1,870,750,871	313,152,023	(89,392,424)	(40,398,574)	-	2,054,111,896	1,980,714,770	(38,442,388)	-

(b) (8) The Department is in compliance with regards to investing its funds in a manner which will provide by priority the following objectives: (1) safety of principal, (2) sufficient liquidity to meet Department cash flow needs, (3) a market rate of return for the risk assumed, and (4) conformation to all applicable state statutes governing the investment of public funds including Section 2306 of the Department's enabling legislation and specifically, Section 2256 of the Texas Government Code, the Public Funds Investment Act.

Per Section 2256.007(d) of the Texas Government Code, the Public Funds Investment Act: Scott Fletcher completed 5.0 hrs. of training on the Texas Public Funds Investment Act on August 5, 2022

Vacant

Director of Administration

Scott Fletcher

Director of Bond Finance

10/26/2022

# Texas Department of Housing and Community Affairs Bond Finance Division

#### **Executive Summary**

As of August 31, 2022

	ingle Family lenture Funds	Residential Mortgage Revenue Bond Indenture Funds		Multi-Family Indenture Funds		Combined Totals	
PARITY COMPARISON:							
PARITY ASSETS							
Cash	\$ 180,822			\$	79,877,634	\$	80,058,456
Investments <sup>(1)</sup>	\$ 205,809,377	\$	49,424,882	\$	662,462,456	\$	917,696,715
Mortgage Backed Securities <sup>(1)</sup>	\$ 760,246,575	\$	450,748,304			\$	1,210,994,879
Loans Receivable <sup>(2)</sup>				\$	1,005,310,831	\$	1,005,310,831
Accrued Interest Receivable	\$ 2,325,164	\$	1,614,057	\$	4,959,002	\$	8,898,223
TOTAL PARITY ASSETS	\$ 968,561,938	\$	501,787,243	\$	1,752,609,923	\$	3,222,959,104
PARITY LIABILITIES							
Notes Payable	\$ -	\$	10,000,000	\$	392,927,299	\$	402,927,299
Bonds Payable <sup>(1)</sup>	\$ 909,511,252	\$	452,285,680	\$	986,426,383	\$	2,348,223,315
Accrued Interest Payable	\$ 10,163,348	\$	2,689,449	\$	5,033,508	\$	17,886,305
Other Non-Current Liabilities (3)	\$ 191,089			\$	241,016,320	\$	241,207,409
TOTAL PARITY LIABILITIES	\$ 919,865,689	\$	464,975,129	\$	1,625,403,510	\$	3,010,244,328
PARITY DIFFERENCE PARITY	\$ 48,696,249 <b>105.29%</b>	\$	36,812,114 <b>107.92%</b>	\$	127,206,413 <b>107.83%</b>	\$	212,714,776 <b>107.07%</b>

<sup>(1)</sup> Investments, Mortgage Backed Securities and Bonds Payable reported at par value not fair value. This adjustment is consistent with indenture cashflows prepared for Also, the CHMRB Bonds were redeemed in full in January 2019.

<sup>(2)</sup> Loans Receivable include whole loans only. Special mortgage loans are excluded.

<sup>(3)</sup> Other Non-Current Liabilities include "Due to Developers" (for insurance, taxes and other operating expenses) and "Earning Due to Developers" (on investments).

Note: Based on preliminary and unaudited financial statements, subject to change in audited financial statements.

# 2d

# BOARD REPORT ITEM BOND FINANCE DIVISION NOVEMBER 10, 2022

Report on the closing of the Department's Residential Mortgage Revenue Bonds, Series 2022B (Non-AMT) (Social Bonds)

#### **BACKGROUND**

On July 7, 2022, the Board approved the issuance of Residential Mortgage Revenue Bonds, Series 2022B (the Bonds). The Preliminary Official Statement (POS) was published September 6, 2022. The Bonds were priced September 14 and 15, 2022 and closed October 19, 2022.

The financing team included Bracewell LLP, Bond Counsel; McCall, Parkhurst & Horton L.L.P., Disclosure Counsel; Stifel, Nicolaus & Co., Inc., Financial Advisor; and an underwriting team led by Jefferies as Book Running Senior Manager, Barclays, and RBC Capital Markets, as cosenior managers, and Morgan Stanley, Piper Sandler & Co., and Ramirez & Co., Inc. as comanagers.

The 2022B Bonds, issued to provide funds for new loan origination, were structured to maximize premium received while keeping mortgage rates as low as possible. Fixed rate and tax-exempt, the bond structure included par and premium serial bonds, par and premium term bonds, and a premium PAC (Planned Amortization Class) bond. The par amount of 2022B Bonds sold was \$150,000,000, and the premium received was \$8,366,661.95, for total 2022B Bond proceeds of \$158,366,661.95. The premium funded the down payment and closing cost assistance for loans originated through this bond issue, as well as a portion of lender compensation. Issuer Contribution was \$3,233,346.97. This series mad \$150,000,000 available for assisted loans, providing 3 and 4 points of down payment and closing cost assistance in the form of 30-year, non-amortizing, 0% interest second loans that are due on sale or refinance of the first mortgage. Eligible loan types are FHA, VA and USDA-RD loans. Mortgage rates were 5.875% and 6.375% respectively, with 4 point DPA later reduced to 6.25%. Funds were released on September 26, 2022 and fully reserved by October 17, 2022.

On the following page is a summary of mortgage rates provided through the tax-exempt bond issue, and a comparison of those rates with current rates through the Department's TMP Program.

# Comparison of Mortgage Rates Offered through TDHCA's Tax-Exempt Bond Program vs. TDHCA's TMP Taxable Mortgage Program on October 4, 2022.

	Repayable DPA		
DPA AND CLOSING COST ASSISTANCE:	3 Points	4 Points	
Mortgage Rate, First Mortgage,	5.875%	6.250%	
RMRB Series 2022B Program 101	5.875%	0.230%	
Mortgage Rate, First Mortgage,	7.375%	Not Offered	
TDHCA TMP Program Taxable TBA Rate 10/4/2022*	7.575/6	Not Offered	
Rate Benefit of Tax Exempt Bonds	-1.500%		

MONTHLY MORTGAGE PAYMENT COMPARISON							
Loan Amount	\$ 230,000						
Mortgage Payment (P&I)	\$1,361	\$1,416					
Tax-Exempt Bond	\$1,501	\$1,410					
Mortgage Payment (P&I)	ć1 E90	Not Offered					
Taxable TBA	\$1,589	Not Offered					
HOMEBUYER SAVINGS, Monthly Mortgage	(\$228)						
Payment (P&I) with Tax-Exempt Bond	(3220)						

<sup>\*</sup> Under TDHCA's TMP Program, there were days during this time when TDHCA was unable to offer Mortgage Loans with 3 points of DPA; and loans with 4 points of DPA were not offered.

Attached is a detailed summary of the pricing that was prepared by Jefferies.



# Texas Department of Housing and Community Affairs Residential Mortgage Revenue Bonds Series 2022 B

Retail Pricing: September 13, 2022

Institutional Pricing: September 14, 2022

Closing: October 19, 2022

#### **Table of Contents**

### 1. Overview of Financing

- Executive Summary
- Preliminary Official Statement Cover
- Official Statement Cover
- Financing Schedule

## 2. Pricing Information

- Pre-Pricing: Market Data and Comparable Pricing Information
- Investor Roadshow
- Daily Rate Sheets (September 12, 2022 September 14, 2022)
- Pricing Wires

## 3. Financing Results

- Summary of Results
- Pricing Progression
- Pricing Comparisons

#### 4. Order Book

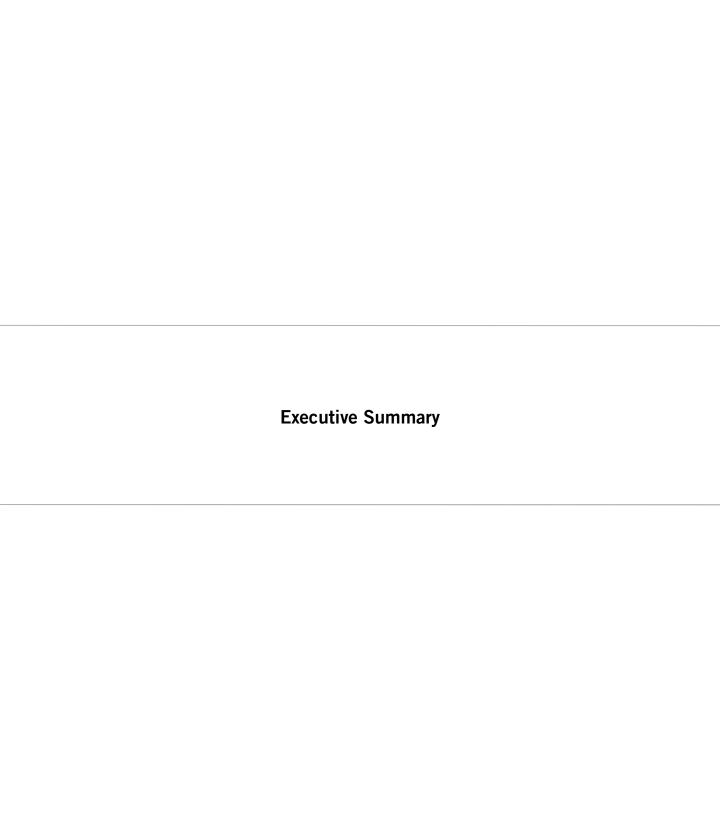
Orders and Allotments Summary

## 5. Rating Reports

- Moody's
- Standard & Poor's

# 1. Overview of Financing





#### **EXECUTIVE SUMMARY**

Timing and Underwriting Retail Order Period: September 13, 2022 September 14, 2022 Institutional Pricing: Method of Sale:

Negotiated

**Underwriters** 

Senior Manager: Jefferies LLC Co-Senior Managers: Barclays

**RBC Capital Markets** Piper Sandler & Co. Co-Managers:

Morgan Stanley Ramirez & Co., Inc.

Use of Proceeds: The Series 2022B Bonds are being issued for the primary purpose of providing funds for the purchase of mortgage-backed, pass-through certificates, funding loans for down payment and closing cost assistance, and paying lender compensation related to the Mortgage Loans. The Mortgage Certificates purchased with the proceeds of the Series 2022B Bonds will be guaranteed as to timely payment of principal and interest by the Government National Mortgage Association.

#### **Bond Structure** & Results

		Serial Bon	ds		
<u>Maturity</u>	<b>Principal</b>	Coupon	<u>Price</u>	<u>Premium</u>	Yield
1/1/2024	\$420,000	2.650%	100.000%		2.650%
7/1/2024	\$595,000	2.700%	100.000%		2.700%
1/1/2025	\$610,000	2.800%	100.000%		2.800%
7/1/2025	\$625,000	2.850%	100.000%		2.850%
1/1/2026	\$635,000	2.950%	100.000%		2.950%
7/1/2026	\$650,000	3.000%	100.000%		3.000%
1/1/2027	\$665,000	3.150%	100.000%		3.150%
	Pro	emium Seria	l Bonds		
7/1/2027	\$675,000	5.500%	110.601%	71,556.75	3.060%
1/1/2028	\$695,000	5.500%	111.134%	77,381.30	3.160%
7/1/2028	\$720,000	5.500%	111.836%	85,219.20	3.210%
1/1/2029	\$740,000	5.500%	112.179%	90,124.60	3.310%
7/1/2029	\$765,000	5.500%	112.738%	97,445.70	3.360%
1/1/2030	\$785,000	5.500%	113.238%	103,918.30	3.410%
7/1/2030	\$810,000	5.500%	113.680%	110,808.00	3.460%
1/1/2031	\$835,000	5.500%	113.685%	114,269.75	3.560%
7/1/2031	\$860,000	5.500%	113.998%	120,382.80	3.610%
1/1/2032	\$885,000	5.500%	113.838%	122,466.30	3.710%
7/1/2032	\$915,000	5.500%	113.587%	124,321.05	3.740%
1/1/2033	\$945,000	5.500%	112.757%	120,553.65	3.840%
		Serial Bon	ds		
7/1/2033	\$975,000	4.150%	100.000%		4.150%
1/1/2034	\$995,000	4.250%	100.000%		4.250%
7/1/2034	\$1,025,000	4.250%	100.000%		4.250%
		Term Bon	ds		
7/1/2037	\$6,770,000	4.400%	100.000%		4.400%
7/1/2042	\$14,030,000	4.700%	100.000%		4.700%
7/1/2047	\$18,545,000	5.000%	101.615%	299,501.75	4.780%
7/1/2052	\$24,680,000	5.125%	101.791%	442,018.80	4.880%
1/1/2053 (PAC)	\$69,150,000	5.750%	109.236%	6,386,694.00	3.960%
TOTAL	\$150,000,000				

**Tax Status** 

Non-AMT

Moody's: Aaa

S&P: AA+

# Bondholder Security

The Series 2022B Bonds, the Prior Bonds, and, unless subordinated, all Bonds subsequently issued under the Trust Indenture are equally and ratably secured by the Trust Estate held by the Trustee under the Trust Indenture.

Principal or Redemption Price of and interest on all Bonds are payable solely from and are secured by a pledge of and lien on the Trust Estate, which consists generally of the Revenues, Mortgages, Mortgage Loans (including Mortgage Certificates), money, and Investment Securities held in the Funds (excluding the Rebate Fund), and other property pledged under the Trust Indenture and any Supplemental Indenture. Revenues include all payments with respect to the Mortgage Loans (net of servicing, accounting and collection fees) which include Mortgage Certificates (net of servicing and guaranty fees) and the earnings on investments of amounts held under the Trust Indenture and any Supplemental Indenture. Revenues do not include payments made in order to obtain or maintain mortgage insurance and fire and other hazard insurance with respect to Mortgage Loans (including Mortgage Certificates), and any payments required to be made with respect to Mortgage Loans (including Mortgage Certificates) for taxes, other governmental charges, and other similar charges customarily required to be escrowed on mortgage loans or commitment fees or other financing charges paid by a Mortgage Lender or the Master Servicer to the Department in connection with a commitment to sell and deliver Mortgage Loans (including Mortgage Certificates) to the Department.

# Retail Investor Participation

Bond Issue Component	Buyer Profile		
\$7,195,000	Retail:	50.5%	
2024 - 2027, 2033 - 2034 Par Serial Bonds	Institutional:	49.5%	
9,630,000	Retail:	89.2%	
2027-2033 Premium Serial Bonds	Institutional:	10.8%	
6,770,000	Retail:	10.3%	
2037 Term Bonds	Institutional:	89.7%	
14,030,000	Retail:	59.7%	
2042 Term Bonds	Institutional:	40.3%	
18,545,000	Retail:	0.7%	
2047 Premium Term Bonds	Institutional:	99.3%	
24,680,000	Retail:	13.3%	
2052 Premium Term Bonds	Institutional:	86.7%	
69,150,000	Retail:	0.0%	
2053 Premium PAC	Institutional:	100.0%	

# Market Conditions

In the four weeks leading up to pricing, municipal bond funds saw \$5.3 billion in outflows, adding to pressure on the primary market. Tax-exempt rates rose an average of 15 basis points in the prior 2 weeks. During the retail order period, the Consumer Price Index printed Year-over-Year changes from August 2021 at 8.3%, a significant factor in Treasury volatility for the week as the 10-year jumped 15 basis points immediately following the announcement as well as an 8-basis point rise in MMD

#### Commentary

The transaction was structured to generate enhanced premium for TDHCA's DPA programs through the offering of \$9.6 million in premium lockout serial bonds at 5.50% coupons, \$43.2 million in premium term bonds, and \$69.2 million in premium PAC Bonds with a 6.0-year average life at a 5.75% coupon, generating a total of \$8.4 million in premium (5.58% on the total bond issue). This was the first use of 5.50% coupons for premium serials and a 5.75% coupon for a PAC bond. Additionally, structuring the PAC with a 6-year average life increased the size of the PAC and additional incremental premium.

#### **PARTICIPANTS**

**Issuer** Texas Department of Housing and Community Affairs

Bond Counsel Bracewell LLP

**Disclosure Counsel** McCall, Parkhurst & Horton, L.L.P.

Financial Advisor Stifel, Nicolaus & Company

Senior Manager Jefferies LLC

**Co-Senior Managers** Barclays

**RBC Capital Markets** 

**Co-Managers** Piper Sandler & Co.

Morgan Stanley Ramirez & Co.

Underwriter's Counsel Chapman and Cutler, LLP

**Trustee** Bank of New York Mellon

**Trustee's Counsel** McGuire, Craddock & Strother, P.C.

**Rating Agencies** Moody's Investors Service, S&P Global Ratings

**Printer** ImageMaster, Inc.

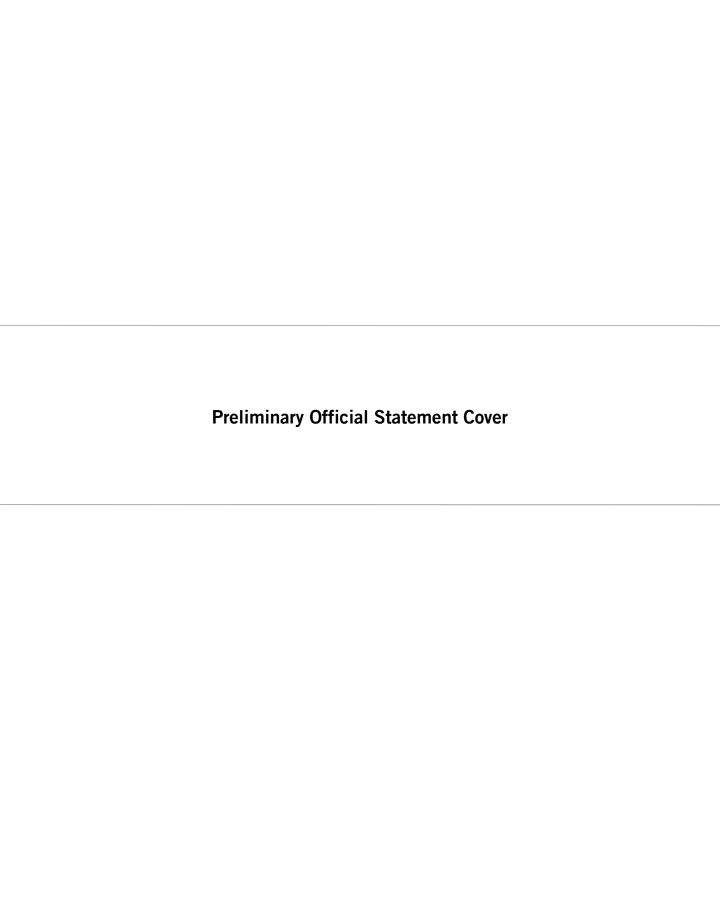
UNDERWRITER'S DISCOUNT							
TOTAL UNDERWRITER'S DISCOUNT	(\$/Bond)	\$ Amount					
Takedown	\$5.57758	\$836,637.50					
Management Fee	\$1.00000	\$150,000.00					
Underwriting Expenses	\$0.46714	\$70,071.42					
Total Underwriter's Discount	\$7.04473	\$1,056,708.92					
BREAKDOWN OF UNDERWRITING EXPENSES	(\$/Bond)	\$ Amount					
Underwriter's Counsel Fees	\$0.33333	\$50,000.00					
CUSIP Fee (27 CUSIPs)	\$0.00969	\$1,453.50					
iPreo (i.e., Order Entry, Wires, Taxes, etc.)	\$0.06859	\$10,288.69					
iPreo Order Monitor	\$0.03266	\$4,899.38					
Day Loan	\$0.01457	\$2,184.86					
DTC	\$0.00533	\$800.00					
DAC	\$0.00297	\$445.00					
Total Underwriting Expenses	\$0.46714	\$70,071.42					

#### **SOURCES AND USES OF FUNDS**

Sources of F	unds
Bond Proceeds	\$158,366,661.95
Issuer Contribution	3,233,346.97
Total Sources	\$161,600,008.92

Uses of Funds						
Series 2022 B Mortgage Loan Account	\$159,450,000.00					
Underwriter Compensation	1,056,708.92					
Cost of Issuance	1,093,300.00					
Total Uses	\$161,600,008.92					

.



#### PRELIMINARY OFFICIAL STATEMENT DATED SEPTEMBER 6, 2022

**NEW ISSUE - BOOK ENTRY ONLY** 

RATINGS: Moody's: "AAA" S & P: "AA+" See "RATINGS" herein

Bracewell LLP, Bond Counsel, is of the opinion that, subject to certain conditions described herein and under existing law, interest on the Series 2022B Bonds (i) is excludable from gross income for federal income tax purposes and (ii) is not an item of tax preference for purposes of the alternative minimum tax on individuals. See "TAX MATTERS" herein, including information regarding potential alternative minimum tax consequences for corporations.

#### TEXAS DEPARTMENT OF HOUSING AND COMMUNITY AFFAIRS



#### \$150,000,000\* Residential Mortgage Revenue Bonds Series 2022B (Non-AMT)

(Social Bonds)

Dated Date/Delivery Date: October 19, 2022\*

Due: January 1 and July 1, as shown on the inside cover.

Interest Payment Dates: Interest accrued on the Series 2022B Bonds will be payable on each January 1 and July 1, commencing

January 1, 2023\* as described herein.

Interest Rates: Payable at the rates as shown on the inside cover.

Redemption: The Series 2022B Bonds are subject to redemption on the dates and at the Redemption Prices more fully

described herein. See "THE SERIES 2022B BONDS - Redemption Provisions."

Denominations: The Series 2022B Bonds will be available to purchasers in book-entry form only in \$5,000 or any integral

multiple thereof as described herein.

Tax Matters: Bracewell LLP, Bond Counsel, is of the opinion that, subject to certain conditions described herein and

under existing law, interest on the Series 2022B Bonds (i) is excludable from gross income for federal income tax purposes and (ii) is not an item of tax preference for purposes of the alternative minimum tax on individuals. See "TAX MATTERS" herein, including information regarding potential alternative

minimum tax consequences for corporations.

Purpose: The Series 2022B Bonds are being issued for the primary purpose of providing funds for the purchase of

mortgage-backed, pass-through certificates (the "Mortgage Certificates"), funding loans for down payment and closing cost assistance, and paying lender compensation related to the Mortgage Loans. The Mortgage Certificates purchased with the proceeds of the Series 2022B Bonds will be guaranteed as to timely payment of principal and interest by the Government National Mortgage Association ("Ginnie Mae") ("Ginnie Mae Certificates" or "GNMA Certificates"). See "APPENDIX B-1 – GNMA AND THE GNMA CERTIFICATES."

Security: The Series 2022B Bonds, the Prior Bonds (as defined herein), and, unless subordinated, all Bonds

subsequently issued under the Trust Indenture (as defined herein) are equally and ratably secured by the Trust Estate (as defined herein) held by the Trustee under the Trust Indenture. The Series 2022B Bonds are limited obligations of the Department and are payable solely from the revenues and funds pledged for the payment thereof as more fully described herein. Neither the State of Texas (the "State") nor any agency of the State, other than the Department, nor the United States of America or any agency, department or other instrumentality thereof, including Ginnie Mae, is obligated to pay the principal or Redemption Price of or interest on the Series 2022B Bonds. Neither the faith and credit nor the taxing power of the state or the United States of America is pledged, given or loaned to such payment. The Department has no taxing power. Ginnie Mae guarantees only the payment of the principal of and interest on the Ginnie Mae Certificates when due and does not guarantee the payment of the Series 2022B Bonds or any other obligations issued

by the Department. See "SECURITY FOR THE BONDS" and "THE TRUST INDENTURE."

Book-Entry Only System: The Series 2022B Bonds will be registered in the name of Cede & Co., as nominee of The Depository

Trust Company, New York, New York ("DTC"). See "APPENDIX H – SUMMARY OF INFORMATION REGARDING THE PROGRAM AND MORTGAGE LOANS AND OTHER MATTERS – DTC and Book-Entry."

Trustee: The Bank of New York Mellon Trust Company, N.A.

Bond Counsel: Bracewell LLP

Disclosure Counsel: McCall, Parkhurst & Horton L.L.P.

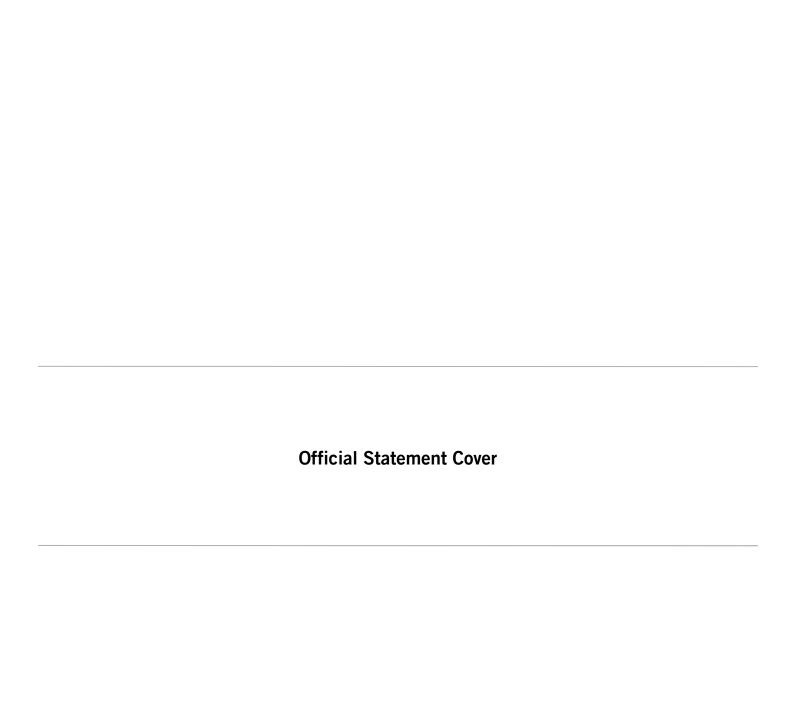
Underwriters' Counsel: Chapman and Cutler LLP Financial Advisor: Stifel, Nicolaus & Co., Inc.

**Jefferies** 

Barclays RBC Capital Markets

Piper Sandler & Co. Morgan Stanley Ramirez & Co., Inc.

<sup>\*</sup> Preliminary, subject to change.



**NEW ISSUE** – BOOK ENTRY ONLY

RATINGS: Moody's: "Aaa" S & P: "AA+" See "RATINGS" herein

Bracewell LLP, Bond Counsel, is of the opinion that, subject to certain conditions described herein and under existing law, interest on the Series 2022B Bonds (i) is excludable from gross income for federal income tax purposes and (ii) is not an item of tax preference for purposes of the alternative minimum tax on individuals. See "TAX MATTERS" herein, including information regarding potential alternative minimum tax consequences for corporations.



#### TEXAS DEPARTMENT OF HOUSING AND COMMUNITY AFFAIRS

#### \$150,000,000 Residential Mortgage Revenue Bonds Series 2022B (Non-AMT)

(Social Bonds)

Dated Date/Delivery Date: October 19, 2022

Due: January 1 and July 1, as shown on the inside cover.

Interest Payment Dates: Interest accrued on the Series 2022B Bonds will be payable on each January 1 and July 1, commencing

January 1, 2023, as described herein.

Interest Rates: Payable at the rates as shown on the inside cover.

Redemption: The Series 2022B Bonds are subject to redemption on the dates and at the Redemption Prices more fully

described herein. See "THE SERIES 2022B BONDS - Redemption Provisions."

Denominations: The Series 2022B Bonds will be available to purchasers in book-entry form only in \$5,000 or any integral

multiple thereof as described herein.

Tax Matters: Bracewell LLP, Bond Counsel, is of the opinion that, subject to certain conditions described herein and

under existing law, interest on the Series 2022B Bonds (i) is excludable from gross income for federal income tax purposes and (ii) is not an item of tax preference for purposes of the alternative minimum tax on individuals. See "TAX MATTERS" herein, including information regarding potential alternative

minimum tax consequences for corporations.

Purpose: The Series 2022B Bonds are being issued for the primary purpose of providing funds for the purchase

of mortgage-backed, pass-through certificates (the "Mortgage Certificates"), funding loans for down payment and closing cost assistance, and paying lender compensation related to the Mortgage Loans. The Mortgage Certificates purchased with the proceeds of the Series 2022B Bonds will be guaranteed as to timely payment of principal and interest by the Government National Mortgage Association ("Ginnie Mae") ("Ginnie Mae Certificates" or "GNMA Certificates"). See "APPENDIX B-1 – GNMA AND THE

GNMA CERTIFICATES."

Security: The Series 2022B Bonds, the Prior Bonds (as defined herein), and, unless subordinated, all Bonds

subsequently issued under the Trust Indenture (as defined herein) are equally and ratably secured by the Trust Estate (as defined herein) held by the Trustee under the Trust Indenture. The Series 2022B Bonds are limited obligations of the Department and are payable solely from the revenues and funds pledged for the payment thereof as more fully described herein. Neither the State of Texas (the "State") nor any agency of the State, other than the Department, nor the United States of America or any agency, department or other instrumentality thereof, including Ginnie Mae, is obligated to pay the principal or Redemption Price of or interest on the Series 2022B Bonds. Neither the faith and credit nor the taxing power of the state or the United States of America is pledged, given or loaned to such payment. The Department has no taxing power. Ginnie Mae guarantees only the payment of the principal of and interest on the Ginnie Mae Certificates when due and does not guarantee the payment of the Series 2022B Bonds or any other obligations issued by the Department. See "SECURITY FOR THE BONDS" and "THE

TRUST INDENTURE."

Book-Entry Only System: The Series 2022B Bonds will be registered in the name of Cede & Co., as nominee of The Depository

Trust Company, New York, New York ("DTC"). See "APPENDIX H – SUMMARY OF INFORMATION REGARDING THE PROGRAM AND MORTGAGE LOANS AND OTHER MATTERS – DTC and Book-Entry."

Trustee: The Bank of New York Mellon Trust Company, N.A.

Bond Counsel: Bracewell LLP

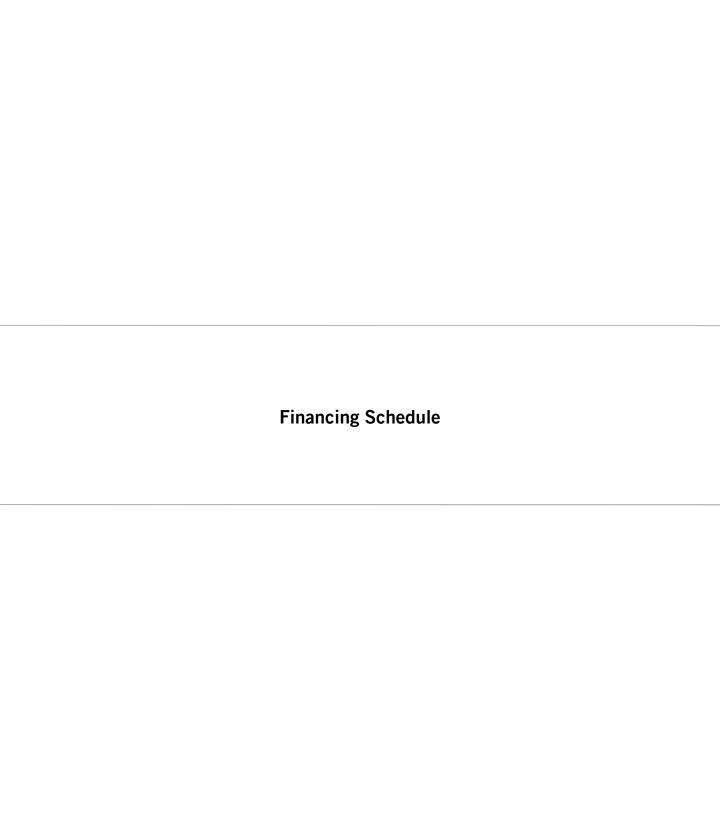
Disclosure Counsel: McCall, Parkhurst & Horton L.L.P.

Underwriters' Counsel: Chapman and Cutler LLP Financial Advisor: Stifel, Nicolaus & Co., Inc.

**Jefferies** 

Barclays RBC Capital Markets

Piper Sandler & Co. Morgan Stanley Ramirez & Co., Inc.



#### **Texas Department of Housing and Community Affairs**

#### 2022B Residential Mortgage Revenue Bonds Program 101

Program 101				
	Financing Team			
Issuer	Texas Department of Housing and Community Affairs	TDHCA		
Bond Counsel	Bracewell	BC		
Disclosure Counsel	McCall, Parkhurst & Horton LLP	DC		
Financial Advisor	Stifel	FA		
Senior Manager	Jefferies	SM		
Co-Managers	Piper Sandler; Ramirez	UW		
Underwriter's Counsel Working Group	Chapman & Cutler All Parties Above	UWC WG		
Working Group	All Falties Above	WG		
Date	Action	Party		
05/24-Tue	Underwriter Engagement Call	TDHCA/UW/FA		
	Small Group Kickoff Call	TDHCA/BC/DC/FA		
05/26 -Thu		- , -, -,		
05/30 -Mon	Memorial Day	Holiday		
<del>06/03 -Fri</del>	-Distribute First Drafts of Documents & POS	BC / DC		
06/08-Wed	-Rating Agency Submission (RMRB Consol Cashflows)	FA		
<del>06/09 Thu</del>	-Comments due on docs	₩G		
<del>06/10 - Fri</del>	-Rating Agency Submission (New Money Standalone)	FA		
06/14 -Tue	-Distribute 2nd Round of Documents & POS	BC / DC		
<del>06/14 -Tue</del>	-Send First Draft of BPA	UWC		
<del>06/16 Thu</del>	-Comments on BPA and 2nd Round of Docs Due	₩G		
<del>06/16 -Thu</del>	TDHCA Board Meeting (No Action)			
<del>06/19 -Sun</del>	Emancipation Day	Holiday		
06/21 -Tue	-Small Working Group Document Call (2pm)	WG		
06/21 Tue		110		
·	TDHCA to Request 1295s	1440		
06/22 Wed	-Confirm Fees before Draft BRB NOI	₩G		
<del>06/23 Thu</del>	-1295s Due From Underwriters	₩		
<del>06/24 Fri</del>	-Distribute Draft of BRB Exempt Issuer State Debt NOI	WG		
<del>06/24 -Fri</del>	-Submit Documents to Kestrel	TDHCA		
<del>06/27 -Mon</del>	-Substantially final docs due for TDHCA Board Posting	<del>WG</del>		
<del>06/28 -Tue</del>	-Comments due on Draft of BRB Exempt Issuer NOI	₩G		
<del>06/29 -Wed</del>	-Submit Exempt Issuer State Debt Notice of Intent to BRB	TDHCA, BC, FA		
<del>07/01 -Fri</del>	-Receive Ratings	TDHCA/FA		
<del>07/01 FII</del>	-Receive Ratings	+DHCA/FA		
07/04 - Mon	Independence Day	Holiday		
·	-			
07/04 -Mon	Independence Day	Holiday		
<del>07/04 Mon</del> <del>07/07 Thu</del>	Independence Day  TDHCA Board Meeting (Final Approval)	Holiday TDHCA / FA		
07/04 - Mon 07/07 - Thu 07/07 - Thu	Independence Day  -TDHCA Board Meeting (Final Approval)  -BRB Exempt Track - Begin 6-day clock -Submit Volume Cap Application	Holiday TDHCA / FA TDHCA		
07/04 Mon 07/07 Thu 07/07 Thu 07/07 Thu 07/11 Mon 07/12 Tue	Independence Day  -TDHCA Board Meeting (Final Approval)  -BRB Exempt Track - Begin 6-day clock  -Submit Volume Cap Application  BRB Planning Session	Holiday TDHCA / FA TDHCA		
07/04 Mon 07/07 Thu 07/07 Thu 07/11 Mon 07/12 Tue 07/20 Wed	Independence Day  -TDHCA Board Meeting (Final Approval)  -BRB Exempt Track - Begin 6-day clock -Submit Volume Cap Application  BRB Planning Session  -Receive BRB Approval (after 5pm)	Holiday TDHCA / FA TDHCA		
07/04 Mon 07/07 Thu 07/07 Thu 07/11 Mon 07/12 Tue 07/20 Wed 07/21 Thu	Independence Day  -TDHCA Board Meeting (Final Approval)  -BRB Exempt Track - Begin 6-day clock -Submit Volume Cap Application  BRB Planning Session  -Receive BRB Approval (after 5pm)  BRB Meeting	Holiday TDHCA / FA TDHCA TDHCA TDHCA/BC		
07/04 Mon 07/07 Thu 07/07 Thu 07/11 Mon 07/12 Tue 07/20 Wed 07/21 Thu 07/27 Wed	Independence Day  TDHCA Board Meeting (Final Approval)  BRB Exempt Track - Begin 6-day clock  Submit Volume Cap Application  BRB Planning Session  Receive BRB Approval (after 5pm)  BRB Meeting  FOMC Meeting	Holiday  TDHCA / FA  TDHCA  TDHCA/BC  Eco-Calendar		
07/04 Mon 07/07 Thu 07/07 Thu 07/11 Mon 07/12 Tue 07/20 Wed 07/21 Thu 07/27 Wed 07/27 Thu	Independence Day  TDHCA Board Meeting (Final Approval)  BRB Exempt Track - Begin 6-day clock -Submit Volume Cap Application  BRB Planning Session  Receive BRB Approval (after 5pm)  BRB Meeting -FOMC Meeting -TDHCA Board Meeting (No Action)	TDHCA/FA TDHCA/BC TDHCA/BC  Eco Calendar TDHCA Board		
07/04 Mon 07/07 Thu 07/07 Thu 07/11 Mon 07/12 Tue 07/20 Wed 07/21 Thu 07/27 Wed 07/28 Thu 08/22 Mon	Independence Day  TDHCA Board Meeting (Final Approval)  BRB Exempt Track - Begin 6-day clock -Submit Volume Cap Application  BRB Planning Session  Receive BRB Approval (after 5pm)  BRB Meeting -FOMC Meeting -TDHCA Board Meeting (No Action)  -BRB Volume Cap 35-Day Filing Deadline	TDHCA/FA TDHCA/BC TDHCA/BC  Eco Calendar TDHCA/Board TDHCA/BC		
07/04 Mon 07/07 Thu 07/07 Thu 07/11 Mon 07/12 Tue 07/20 Wed 07/21 Thu 07/27 Wed 07/28 Thu 08/22 Mon 08/27 Set	Independence Day  TDHCA Board Meeting (Final Approval)  BRB Exempt Track - Begin 6-day clock -Submit Volume Cap Application  BRB Planning Session  Receive BRB Approval (after 5pm)  BRB Meeting -FOMC Meeting -TDHCA Board Meeting (No Action)  BRB Volume Cap 35-Day Filing Deadline  LBJ Day	TDHCA/FA TDHCA/BC TDHCA/BC  Eco Calendar TDHCA/BO TDHCA/BO TDHCA/BO TDHCA/BO Holiday		
07/04 Mon 07/07 Thu 07/07 Thu 07/11 Mon 07/12 Tue 07/20 Wed 07/21 Thu 07/27 Wed 07/28 Thu 08/22 Mon	Independence Day  TDHCA Board Meeting (Final Approval)  BRB Exempt Track - Begin 6-day clock -Submit Volume Cap Application  BRB Planning Session  Receive BRB Approval (after 5pm)  BRB Meeting -FOMC Meeting -TDHCA Board Meeting (No Action)  -BRB Volume Cap 35-Day Filing Deadline	TDHCA/FA TDHCA/BC TDHCA/BC  Eco Calendar TDHCA/Board TDHCA/BC		
07/04 Mon 07/07 Thu 07/07 Thu 07/11 Mon 07/12 Tue 07/20 Wed 07/21 Thu 07/27 Wed 07/28 Thu 08/22 Mon 08/27 Set	Independence Day  TDHCA Board Meeting (Final Approval)  BRB Exempt Track - Begin 6-day clock -Submit Volume Cap Application  BRB Planning Session  Receive BRB Approval (after 5pm)  BRB Meeting -FOMC Meeting -TDHCA Board Meeting (No Action)  BRB Volume Cap 35-Day Filing Deadline  LBJ Day	TDHCA/FA TDHCA/BC TDHCA/BC  Eco Calendar TDHCA/BO TDHCA/BO TDHCA/BO TDHCA/BO Holiday		
07/04 Mon 07/07 Thu 07/07 Thu 07/11 Mon 07/12 Tue 07/20 Wed 07/21 Thu 07/21 Thu 07/28 Thu 08/22 Mon 08/27 Set	Independence Day  TDHCA Board Meeting (Final Approval)  BRB Exempt Track - Begin 6-day clock  Submit Volume Cap Application  BRB Planning Session  Receive BRB Approval (after 5pm)  BRB Meeting  -FOMC Meeting  TDHCA Board Meeting (No Action)  BRB Volume Cap 35 Day Filing Deadline  LBJ Day  - Draft Due Diligence Questionnaire Due	TDHCA/FA TDHCA/BC TDHCA/BC  Eco Calendar TDHCA/BC TDHCA/BC  Holiday UWC		
07/04 Mon 07/07 Thu 07/07 Thu 07/11 Mon 07/12 Tue 07/20 Wed 07/21 Thu 07/21 Thu 07/28 Thu 08/22 Mon 08/27 Set 08/29 Mon 08/30 Tue	Independence Day  TDHCA Board Meeting (Final Approval)  BRB Exempt Track - Begin 6-day clock  Submit Volume Cap Application  BRB Planning Session  Receive BRB Approval (after 5pm)  BRB Meeting  -FOMC Meeting  TDHCA Board Meeting (No Action)  BRB Volume Cap 35 Day Filing Deadline  LBJ Day  Draft Due Diligence Questionnaire Due  Receive Draft of Investor Roadshow	#Oliday TDHCA/FA TDHCA/BC TDHCA/BC  Eco Calendar TDHCA/BC TDHCA/BC #Oliday UWC SM		
07/04 Mon 07/07 Thu 07/07 Thu 07/11 Mon 07/12 Tue 07/22 Wed 07/21 Thu 07/21 Thu 07/22 Wed 07/28 Thu 08/22 Mon 08/27 Set 08/29 Mon 08/30 Tue 09/01 Thu	Independence Day  TDHCA Board Meeting (Final Approval)  BRB Exempt Track - Begin 6-day clock  Submit Volume Cap Application  BRB Planning Session  Receive BRB Approval (after 5pm)  BRB Meeting  -FOMC Meeting  TDHCA Board Meeting (No Action)  BRB Volume Cap 35 Day Filing Deadline  LBJ Day  Draft Due Diligence Questionnaire Due  Receive Draft of Investor Roadshow  -Kestrel Opinion Due	#Oliday TDHCA/FA TDHCA TDHCA/BC  FOO Calendar TDHCA/BC TDHCA/BC #Oliday UWC SM Kestrel		
07/04 Mon 07/07 Thu 07/07 Thu 07/11 Mon 07/12 Tue 07/22 Wed 07/21 Thu 07/21 Thu 07/22 Wed 07/28 Thu 08/22 Mon 08/27 Set 08/29 Mon 08/30 Tue 09/01 Thu	Independence Day  TDHCA Board Meeting (Final Approval)  BRB Exempt Track - Begin 6-day clock - Submit Volume Cap Application  BRB Planning Session  Receive BRB Approval (after 5pm)  BRB Meeting - FOMC Meeting - TDHCA Board Meeting (No Action)  BRB Volume Cap 35 Day Filing Deadline  LBI Day  Draft Due Diligence Questionnaire Due Receive Draft of Investor Roadshow  Kestrel Opinion Due  TDHCA Board Meeting (No Action)  - Due Diligence Call (11am Central)	#Oliday TDHCA/FA TDHCA/BC TDHCA/BC  Eco Calendar TDHCA Board TDHCA/BC #Oliday UWC SM Kestrel TDHCA Board WG		
07/04 Mon 07/07 Thu 07/07 Thu 07/07 Thu 07/11 Mon 07/12 Tue 07/20 Wed 07/21 Thu 07/21 Thu 07/27 Wed 07/28 Thu 08/22 Mon 08/27 Set 08/29 Mon 08/30 Tue 09/01 Thu 09/01 Thu	Independence Day  TDHCA Board Meeting (Final Approval)  BRB Exempt Track - Begin 6-day clock - Submit Volume Cap Application  BRB Planning Session  Receive BRB Approval (after 5pm)  BRB Meeting -FOMC Meeting -TDHCA Board Meeting (No Action)  BRB Volume Cap 35 Day Filing Deadline  LBI Day  Draft Due Diligence Questionnaire Due Receive Draft of Investor Roadshow  Kestrel Opinion Due -TDHCA Board Meeting (No Action)  Due Diligence Call (11am Central)  Labor Day	#Oliday TDHCA/FA TDHCA/BC  TDHCA/BC  Eco Calendar TDHCA/BC  #Oliday UWC SM Kestrel TDHCA Board		
07/04 Mon 07/07 Thu 07/07 Thu 07/07 Thu 07/11 Mon 07/12 Tue 07/20 Wed 07/21 Thu 07/27 Wed 07/28 Thu 08/22 Mon 08/27 Sat 08/29 Mon 08/30 Tue 09/01 Thu 09/01 Thu 09/01 Thu 09/05 Mon 09/05 -Mon 09/06 Tue	Independence Day  TDHCA Board Meeting (Final Approval)  BRB Exempt Track - Begin 6-day clock - Submit Volume Cap Application  BRB Planning Session  Receive BRB Approval (after 5pm)  BRB Meeting -FOMC Meeting -TDHCA Board Meeting (No Action)  BRB Volume Cap 35 Day Filing Deadline  LBI Day  Draft Due Diligence Questionnaire Due Receive Draft of Investor Roadshow  Kestrel Opinion Due -TDHCA Board Meeting (No Action)  Due Diligence Call (11am Central)  Labor Day  -Release POS	Holiday TDHCA/FA TDHCA/FA TDHCA/BC  FOO Calendar TDHCA Board TDHCA/BC Holiday UWC SM Kestrel TDHCA Board WG Holiday WG		
07/04 Mon 07/07 Thu 07/07 Thu 07/07 Thu 07/11 Mon 07/12 Tue 07/20 Wed 07/21 Thu 07/27 Wed 07/28 Thu 08/22 Mon 08/27 Sat 08/29 Mon 08/30 Tue 09/01 Thu 09/01 Thu 09/01 Thu 09/05 -Mon 09/05 -Tue 09/13 -Tue	Independence Day  TDHCA Board Meeting (Final Approval)  BRB Exempt Track - Begin 6-day clock - Submit Volume Cap Application  BRB Planning Session  Receive BRB Approval (after 5pm)  BRB Meeting - FOMC Meeting - TDHCA Board Meeting (No Action)  BRB Volume Cap 35 Day Filing Deadline  LBI Day  Draft Due Diligence Questionnaire Due Receive Draft of Investor Roadshow  Kestrel Opinion Due - TDHCA Board Meeting (No Action)  Due Diligence Call (11am Central)  Labor Day  - Release POS - Pre-Pricing	# Holiday  TDHCA / FA  TDHCA  TDHCA/BC   Eco Calendar  TDHCA/BC  # Holiday  UWC  SM  Kestrel  TDHCA Board  WG  Holiday  WG  WG		
07/04 Mon 07/07 Thu 07/07 Thu 07/07 Thu 07/11 Mon 07/12 Tue 07/20 Wed 07/21 Thu 07/27 Wed 07/22 Thu 08/22 Mon 08/22 Mon 08/29 Mon 08/30 Tue 09/01 Thu	Independence Day  TDHCA Board Meeting (Final Approval)  BRB Exempt Track - Begin 6-day clock  Submit Volume Cap Application  BRB Planning Session  Receive BRB Approval (after 5pm)  BRB Meeting  -FOMC Meeting  -TDHCA Board Meeting (No Action)  BRB Volume Cap 35 Day Filing Deadline  LBI Day  Draft Due Diligence Questionnaire Due  Receive Draft of Investor Roadshow  Kestrel Opinion Due  -TDHCA Board Meeting (No Action)  Due Diligence Call (11am Central)  Labor Day  -Release POS  -Pre-Pricing  -Price and Execute BPA	# Holiday  TDHCA / FA  TDHCA  TDHCA  TDHCA/BC   Eco Calendar  TDHCA/BC  # Holiday  UWC  SM  Kestrel  TDHCA Board  TDHCA Board  WG  Holiday  WG  WG  WG  WG;FA		
07/04 Mon 07/07 Thu 07/07 Thu 07/07 Thu 07/11 Mon 07/12 Tue 07/20 Wed 07/21 Thu 07/21 Thu 07/27 Wed 07/28 Thu 08/22 Mon 08/27 Sat 08/29 Mon 08/30 Tue 09/01 Thu 09/01 Thu 09/01 Thu 09/01 -Thu 09/01 -Tue 09/13 -Tue 09/13 -Tue 09/14 -Wed 09/16 -Fri	Independence Day  TDHCA Board Meeting (Final Approval)  BRB Exempt Track - Begin 6-day clock  Submit Volume Cap Application  BRB Planning Session  Receive BRB Approval (after 5pm)  BRB Meeting  -FOMC Meeting  TDHCA Board Meeting (No Action)  BRB Volume Cap 35 Day Filing Deadline  LBJ Day  Draft Due Diligence Questionnaire Due  Receive Draft of Investor Roadshow  Kestrel Opinion Due  TDHCA Board Meeting (No Action)  Due Diligence Call (11am Central)  Labor Day  -Release POS  -Pre-Pricing  -Price and Execute BPA  -Verification of Premium Redemption Prices Due	# Holiday  TDHCA / FA  TDHCA  TDHCA  TDHCA/BC   Eco Calendar  TDHCA/BC  # Holiday  UWC  SM  Kestrel  TDHCA Board  # Holiday  WG  WG  WG  WG  FA;Causey		
07/04 Mon 07/07 Thu 07/07 Thu 07/07 Thu 07/11 Mon 07/12 Tue 07/20 Wed 07/21 Thu 07/21 Thu 07/27 Wed 07/28 Thu 08/22 Mon 08/27 Sat 08/29 Mon 08/30 Tue 09/01 Thu 09/01 Thu 09/01 Thu 09/01 -Thu 09/01 -Tue 09/13 -Tue 09/13 -Tue 09/16 -Fri 09/14 -Wed	Independence Day  TDHCA Board Meeting (Final Approval)  BRB Exempt Track - Begin 6-day clock  Submit Volume Cap Application  BRB Planning Session  Receive BRB Approval (after 5pm)  BRB Meeting  -FOMC Meeting  TDHCA Board Meeting (No Action)  BRB Volume Cap 35 Day Filing Deadline  LBJ Day  Draft Due Diligence Questionnaire Due  Receive Draft of Investor Roadshow  Kestrel Opinion Due  TDHCA Board Meeting (No Action)  Due Diligence Call (11am Central)  Labor Day  -Release POS  -Pre-Pricing  -Price and Execute BPA  -Verification of Premium Redemption Prices Due  -FOMC Meeting	# Holiday  TDHCA / FA  TDHCA  TDHCA/BC   Eco Calendar  TDHCA/BC  # Holiday  UWC  SM  Kestrel  TDHCA Board  WG  Holiday  WG  WG  WG  FA; Causey  Eco Calendar		
07/04 Mon 07/07 Thu 07/07 Thu 07/07 Thu 07/11 Mon 07/12 Tue 07/12 Tue 07/20 Wed 07/21 Thu 07/27 Wed 07/28 Thu 08/22 Mon 08/27 Sat 08/29 Mon 08/30 Tue 09/01 Thu 09/01 Thu 09/01 Thu 09/05 Mon 09/06 Tue 09/13 Tue 09/14 Wed 09/16 -Fri 09/21 -Wed	Independence Day  TDHCA Board Meeting (Final Approval)  BRB Exempt Track - Begin 6-day clock  Submit Volume Cap Application  BRB Planning Session  Receive BRB Approval (after 5pm)  BRB Meeting  -FOMC Meeting  -TDHCA Board Meeting (No Action)  BRB Volume Cap 35 Day Filing Deadline  LBI Day  Draft Due Diligence Questionnaire Due  Receive Draft of Investor Roadshow  Kestrel Opinion Due  -TDHCA Board Meeting (No Action)  Due Diligence Call (11am Central)  Labor Day  -Release POS  -Pre-Pricing  -Price and Execute BPA  -Verification of Premium Redemption Prices Due  -FOMC Meeting  -Bid GIC (TBD)	# Holiday  TDHCA / FA  TDHCA  TDHCA  TDHCA/BC   Eco Calendar  TDHCA/BC  # Holiday  UWC  SM  Kestrel  TDHCA Board  # Holiday  WG  WG  WG  WG  FA;Causey		
07/04 Mon 07/07 Thu 07/07 Thu 07/07 Thu 07/11 Mon 07/12 Tue 07/20 Wed 07/21 Thu 07/21 Thu 07/27 Wed 07/28 Thu 08/22 Mon 08/27 Sat 08/29 Mon 08/30 Tue 09/01 Thu 09/01 Thu 09/01 Thu 09/01 -Thu 09/01 -Tue 09/13 -Tue 09/13 -Tue 09/16 -Fri 09/14 -Wed	Independence Day  TDHCA Board Meeting (Final Approval)  BRB Exempt Track - Begin 6-day clock  Submit Volume Cap Application  BRB Planning Session  Receive BRB Approval (after 5pm)  BRB Meeting  -FOMC Meeting  TDHCA Board Meeting (No Action)  BRB Volume Cap 35 Day Filing Deadline  LBJ Day  Draft Due Diligence Questionnaire Due  Receive Draft of Investor Roadshow  Kestrel Opinion Due  TDHCA Board Meeting (No Action)  Due Diligence Call (11am Central)  Labor Day  -Release POS  -Pre-Pricing  -Price and Execute BPA  -Verification of Premium Redemption Prices Due  -FOMC Meeting	# Holiday  TDHCA / FA  TDHCA  TDHCA/BC   Eco Calendar  TDHCA/BC  # Holiday  UWC  SM  Kestrel  TDHCA Board  WG  Holiday  WG  WG  WG  FA; Causey  Eco Calendar		
07/04 Mon 07/07 Thu 07/07 Thu 07/07 Thu 07/11 Mon 07/12 Tue 07/12 Tue 07/20 Wed 07/21 Thu 07/27 Wed 07/28 Thu 08/22 Mon 08/27 Sat 08/29 Mon 08/30 Tue 09/01 Thu 09/01 Thu 09/01 Thu 09/05 Mon 09/06 Tue 09/13 Tue 09/14 Wed 09/16 -Fri 09/21 -Wed	Independence Day  TDHCA Board Meeting (Final Approval)  BRB Exempt Track - Begin 6-day clock  Submit Volume Cap Application  BRB Planning Session  Receive BRB Approval (after 5pm)  BRB Meeting  -FOMC Meeting  -TDHCA Board Meeting (No Action)  BRB Volume Cap 35 Day Filing Deadline  LBI Day  Draft Due Diligence Questionnaire Due  Receive Draft of Investor Roadshow  Kestrel Opinion Due  -TDHCA Board Meeting (No Action)  Due Diligence Call (11am Central)  Labor Day  -Release POS  -Pre-Pricing  -Price and Execute BPA  -Verification of Premium Redemption Prices Due  -FOMC Meeting  -Bid GIC (TBD)	# Holiday TDHCA / FA TDHCA TDHCA/BC  FECO Calendar TDHCA/BC  ## Holiday  UWC SM Kestrel TDHCA Board ## Holiday  WG WG WG WG FA FA;Causey Eco Calendar WG;FA		
07/04 Mon 07/07 Thu 07/07 Thu 07/07 Thu 07/11 Mon 07/12 Tue 07/12 Tue 07/20 Wed 07/21 Thu 07/27 Wed 07/28 Thu 08/22 Mon 08/27 Sot 08/29 Mon 08/30 Tue 09/01 Thu 09/01 Thu 09/01 Thu 09/05 -Mon 09/06 -Tue 09/13 -Tue 09/14 -Wed 09/16 -Fri 09/21 -Wed 09/22 -Thu 09/22 -Thu	Independence Day  TDHCA Board Meeting (Final Approval)  BRB Exempt Track - Begin 6-day clock  Submit Volume Cap Application  BRB Planning Session  Receive BRB Approval (after 5pm)  BRB Meeting  -FOMC Meeting  -TDHCA Board Meeting (No Action)  BRB Volume Cap 35 Day Filing Deadline  LBI Day  Draft Due Diligence Questionnaire Due  Receive Draft of Investor Roadshow  Kestrel Opinion Due  -TDHCA Board Meeting (No Action)  Due Diligence Call (11am Central)  Labor Day  -Release POS  -Pre-Pricing  -Price and Execute BPA  -Verification of Premium Redemption Prices Due  -FOMC Meeting  -Bid GIC (TBD)  -Distribute Official Statement	# Holiday  TDHCA / FA  TDHCA / FA  TDHCA/BC   ### Eco Calendar  TDHCA/BC  ### Holiday  UWC  SM  Kestrel  TDHCA Board  WG  Holiday  WG  WG  WG  WG  WG  WG  WG;FA  FA;Causey  Eco Calendar  WG;FA  WG  WG;FA  WG  WG;FA		
07/04 Mon 07/07 Thu 07/07 Thu 07/07 Thu 07/11 Mon 07/12 Tue 07/12 Tue 07/20 Wed 07/21 Thu 07/27 Wed 07/28 Thu 08/22 Mon 08/27 Set 08/29 Mon 08/30 Tue 09/01 Thu 09/01 Thu 09/01 Thu 09/01 Thu 09/01 -Tue 09/13 -Tue 09/14 -Wed 09/16 -Fri 09/21 -Wed 09/22 -Thu 09/22 -Thu	Independence Day  TDHCA Board Meeting (Final Approval)  BRB Exempt Track - Begin 6-day clock  Submit Volume Cap Application  BRB Planning Session  Receive BRB Approval (after 5pm)  BRB Meeting  -FOMC Meeting  -TDHCA Board Meeting (No Action)  BRB Volume Cap 35 Day Filing Deadline  LBJ Day  Draft Due Diligence Questionnaire Due  Receive Draft of Investor Readshow  Kestrel Opinion Due  TDHCA Board Meeting (No Action)  -Due Diligence Call (11am Central)  Labor Day  -Release POS  -Pre-Pricing  -Price and Execute BPA  -Verification of Premium Redemption Prices Due  -FOMC Meeting  -Bid GIC (TBD)  -Distribute Official Statement  -Submit AG Transcript	# Holiday  TDHCA / FA  TDHCA / FA  TDHCA/BC  FOR Calendar  TDHCA/BC  # Holiday  UWC  SM  Kestrel  TDHCA Board  WG  Holiday  WG  WG;FA  FA;Causey  Eco Calendar  WG;FA  WG;FA  WG  WG;FA  WG  WG;FA  WG  WG  WG;FA  WG  WG  WG  WG  WG;FA		
07/04 Mon 07/07 Thu 07/07 Thu 07/07 Thu 07/11 Mon 07/12 Tue 07/12 Tue 07/20 Wed 07/21 Thu 07/27 Wed 07/28 Thu 08/22 Mon 08/27 Set 08/29 Mon 08/30 Tue 09/01 Thu 09/02 Thu 09/03 -Tue	Independence Day  TDHCA Board Meeting (Final Approval)  BRB Exempt Track - Begin 6-day clock  Submit Volume Cap Application  BRB Planning Session  Receive BRB Approval (after 5pm)  BRB Meeting  -FOMC Meeting  -TDHCA Board Meeting (No Action)  BRB Volume Cap 35 Day Filing Deadline  LBJ Day  Draft Due Diligence Questionnaire Due  Receive Draft of Investor Roadshow  Kestrel Opinion Due  TDHCA Board Meeting (No Action)  Due Diligence Call (11am Central)  Labor Day  -Release POS  -Pre-Pricing  -Price and Execute BPA  -Verification of Premium Redemption Prices Due  -FOMC Meeting  -Bid GIC (TBD)  -Distribute Official Statement  -Submit AG Transcript  -Verification of Yield Due	Holiday TDHCA/FA TDHCA/FA TDHCA/BC  FECO Calendar TDHCA/BC  Holiday UWC SM Kestrel TDHCA Board WG Holiday WG WG;FA FA;Causey WG;FA WG WG FA;Causey		
07/04 - Mon 07/07 - Thu 07/07 - Thu 07/07 - Thu 07/11 - Mon 07/12 - Tue 07/12 - Tue 07/20 - Wed 07/21 - Thu 07/27 - Wed 07/28 - Thu 08/22 - Mon 08/27 - Sot 08/29 - Mon 08/30 - Tue 09/01 - Thu 09/01 - Thu 09/01 - Thu 09/01 - Thu 09/05 - Mon 09/06 - Tue 09/13 - Tue 09/14 - Wed 09/16 - Fri 09/21 - Wed 09/22 - Thu 09/22 - Thu 09/23 - Fri 09/26 - Mon 10/13 - Thu	Independence Day  TDHCA Board Meeting (Final Approval)  BRB Exempt Track - Begin 6-day clock -Submit Volume Cap Application  BRB Planning Session  Receive BRB Approval (after 5pm)  BRB Meeting -FOMC Meeting -TDHCA Board Meeting (No Action)  BRB Volume Cap 35 Day Filing Deadline  LBJ Day  Draft Due Diligence Questionnaire Due Receive Draft of Investor Roadshow -Kestrel Opinion Due -TDHCA Board Meeting (No Action)  Due Diligence Call (11am Central)  Labor Day -Release POS -Pre-Pricing -Price and Execute BPA  -Verification of Premium Redemption Prices Due -FOMC Meeting -Bid GIC (TBD) -Distribute Official Statement -Submit AG Transcript -Verification of Yield Due -TDHCA Board Meeting (No Action) -Pre-Closing	Holiday TDHCA/BC TDHCA/BC  FECO Calendar TDHCA/BC TDHCA/BC  FOR TDHCA/BC  Holiday UWC SM Kestrel TDHCA Board WG Holiday WG WG WG;FA FA;Causey FA;Causey TDHCA Board WG FA;Causey TDHCA Board		
07/04 - Mon 07/07 - Thu 07/07 - Thu 07/07 - Thu 07/11 - Mon 07/12 - Tue 07/20 - Wed 07/21 - Thu 07/21 - Thu 07/27 - Wed 07/23 - Thu 08/22 - Mon 08/27 - Sat 08/29 - Mon 08/30 - Tue 09/01 - Thu 09/01 - Thu 09/01 - Thu 09/01 - Thu 09/05 - Mon 09/06 - Tue 09/13 - Tue 09/14 - Wed 09/16 - Fri 09/21 - Thu 09/22 - Thu 09/22 - Thu 09/22 - Thu 09/23 - Fri 09/26 - Mon 10/13 - Thu	Independence Day  TDHCA Board Meeting (Final Approval)  BRB Exempt Track - Begin 6-day clock  Submit Volume Cap Application  BRB Planning Session  Receive BRB Approval (after 5pm)  BRB Meeting  -FOMC Meeting  TDHCA Board Meeting (No Action)  BRB Volume Cap 35 Day Filing Deadline  LBJ Day  Draft Due Diligence Questionnaire Due  Receive Draft of Investor Roadshow  Kestrel Opinion Due  TDHCA Board Meeting (No Action)  Due Diligence Call (11am Central)  Labor Day  -Release POS  -Pre-Pricing  -Price and Execute BPA  -Verification of Premium Redemption Prices Due  -FOMC Meeting  -Bid GIC (TBD)  -Distribute Official Statement  -Submit AG Transcript  -Verification of Yield Due  -TDHCA Board Meeting (No Action)	Holiday TDHCA/BC TDHCA/BC  FECO Calendar TDHCA/BC TDHCA/BC  HOLIDAY WE SM Kestrel TDHCA Board WG Holiday WG WG;FA FA;Causey FCO Calendar WG;FA WG WG FA;Causey TDHCA Board WG WG WG;FA		

2022	July
SUNDAY	MONDAY

SUNDAY	MONDAY	TUESDAY	WEDNESDAY	THURSDAY	FRIDAY	SATURDAY
26	27	28	29 -Submit Exempt Issuer State Debt Notice of Intent to BRB	30	01	02
03	04 Independence Day	05	06	<b>07</b> -TDHCA Board Meeting (Final Approval) -BRB Exempt Track - Begin 6-day clock	08	09
10	11 -Submit Volume Cap Application	12 BRB Planning Session	13	14	15	16
17	18	19	20 -Receive BRB Approval (after 5pm)	21 BRB Meeting	22	23
24	25	26	27 -FOMC Meeting	28 -TDHCA Board Meeting (No Action)	29	30

0000	۸
2022	August

SUNDAY	MONDAY	TUESDAY	WEDNESDAY	THURSDAY	FRIDAY	SATURDAY
31	01	02	03	04	05	06
07	08	09	10	11	12	13
14	15	16	17	18	19	20
21	22 -BRB Volume Cap 35- Day Filing Deadline	23	24	25	26	27
28	29 -Draft Due Diligence Questionnaire Due	30 -Receive Draft of Investor Roadshow	31	O1  -Kestrel Opinion Due -TDHCA Board Meeting (No Action) -Due Diligence Call (11am Central)	02	03

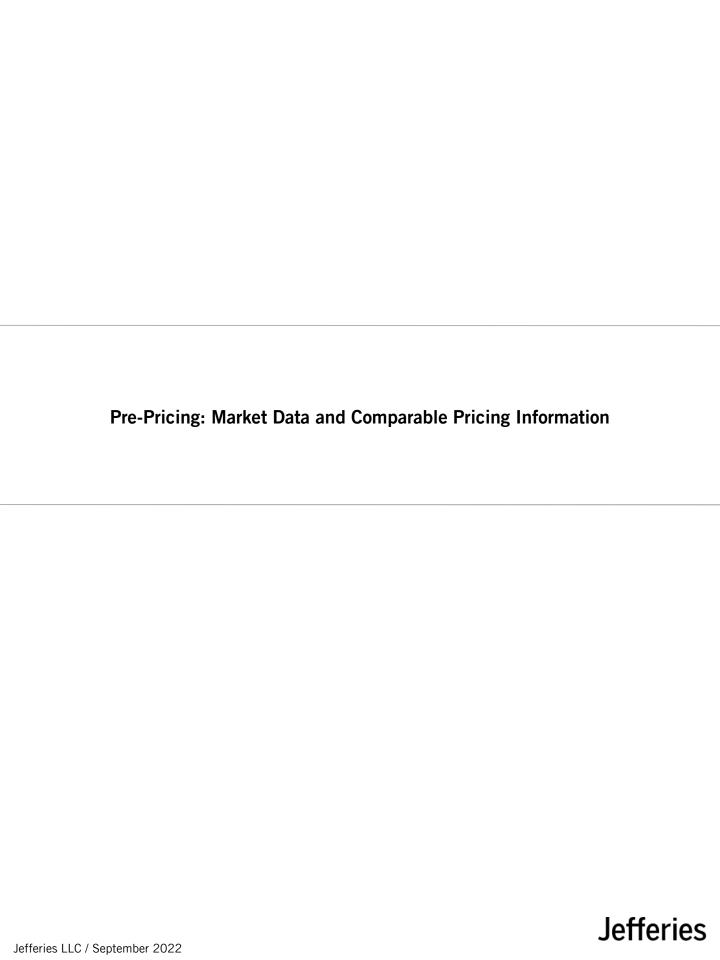
SUNDAY	MONDAY	TUESDAY	WEDNESDAY	THURSDAY	FRIDAY	SATURDAY
28	29 -Draft Due Diligence Questionnaire Due	30 -Receive Draft of Investor Roadshow	31	O1 -Kestrel Opinion Due -TDHCA Board Meeting (No Action) -Due Diligence Call (11am Central)	02	03
04	<b>05</b> Labor Day	<b>06</b> -Release POS	07	08	09	10
11	12	13 -Pre-Pricing	14 -Price and Execute BPA	15	16 -Verification of Premium Redemption Prices Due	17
18	19	20	21 -FOMC Meeting	22 -Bid GIC (TBD) -Distribute Official Statement	23 -Submit AG Transcript	24
25	26 -Verification of Yield Due	27	28	29	30	01

# 2022 October

SUNDAY	MONDAY	TUESDAY	WEDNESDAY	THURSDAY	FRIDAY	SATURDAY
25	26 -Verification of Yield Due	27	28	29	30	01
02	03	04	05	06	07	08
09	10	11	12	13 -TDHCA Board Meeting (No Action)	14	15
16	17	18 -Pre-Closing	19 -Close the Bonds + Close GIC	20	21	22
23	24	25	26	27	28	29

# 2. Pricing Information





# Texas Department of Housing and Community Affairs

Residential Mortgage Revenue Bonds (Social Bonds)
Series 2022 B (Non-AMT)

**Pre-Pricing Materials** 



## **Municipal Securities Disclaimer**

Jefferies LLC ("Jefferies") is providing the information contained in this document for discussion purposes only.

Jefferies is registered with the Commodity Futures Trading Commission as a commodity trading advisor and is therefore exempt from the Securities and Exchange Commission's Municipal Advisor Rule as it relates to providing advice on certain swaps or commodities. Jefferies does not intend to be counterparty to your swap transaction. Jefferies is providing the information contained in this document for discussion purposes only. This document is intended to be reviewed in conjunction with an oral presentation by representatives of Jefferies and is therefore incomplete on a standalone basis. It is intended for the exclusive use of the entity identified on the cover page and may contain information proprietary to Jefferies. The fact that Jefferies has made the materials or any other materials available to you constitutes neither a recommendation, opinion, nor a call to action that you enter into or maintain a particular transaction or position. While Jefferies would like to work with you to develop specific recommendations or opinions, Jefferies makes no representation that any transaction is suitable or appropriate for you at this time. For the avoidance of doubt, Jefferies can provide advice on swaps but will require additional discussions with you before Jefferies can recommend a specific course of action.

As it relates to the issuance of municipal securities, Jefferies is not acting as a municipal advisor, financial advisor or fiduciary. Jefferies will not have any duties or liability to any person or entity in connection with the municipal securities information being provided herein. The information provided is not intended to be and should not be construed as "advice" within the meaning of Section 15B of the Securities Exchange Act of 1934. The Issuer should consult with its own financial and/or municipal, legal, accounting, tax, and other advisors, as applicable, to the extent it deems appropriate as it relates to the issuance of municipal securities.

As it relates to the issuance of municipal securities (a) Jefferies is not recommending an action to you as the municipal entity or obligated person; (b) Jefferies is not acting as an advisor to you and does not owe a fiduciary duty pursuant to Section 15B of the Exchange Act to you with respect to the information and material contained in this communication; (c) Jefferies is acting for its own interests; (d) you should discuss any information and material contained in this communication with any and all internal or external advisors and experts that you deem appropriate before acting on this information or material; and (e) Jefferies seeks to serve as an underwriter on a future transaction and not as a financial advisor or municipal advisor. The information provided is for discussion purposes only in anticipation of being engaged to serve as underwriter. The primary role of an underwriter is to purchase securities with a view to distribution in an arm's-length commercial transaction with the issuer. The underwriter has financial and other interests that differ from those of the Issuer.

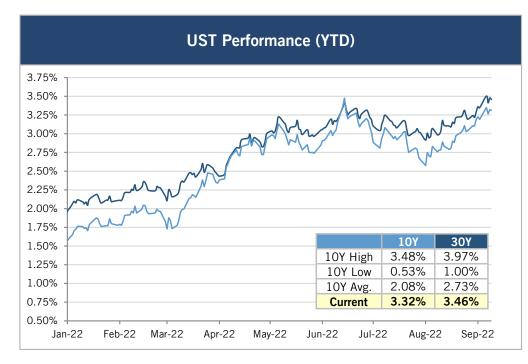
This document is intended to be reviewed in conjunction with an oral presentation by representatives of Jefferies and is therefore incomplete on a stand-alone basis. It is intended for the exclusive use of the entity identified on the cover page and may contain information proprietary to Jefferies. The fact that Jefferies has made the materials or any other materials available to you constitutes neither a recommendation that you enter into or maintain a particular transaction or position nor a representation that any transaction is suitable or appropriate for you.

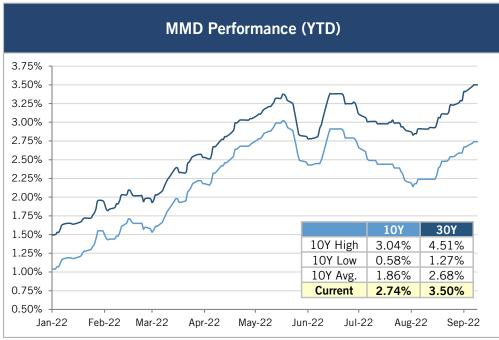
This document is not a product of any Jefferies research department and should not be construed as a research report. All materials, including proposed terms and conditions, are indicative and for discussion purposes only. The information contained herein is confidential. By accepting this information, the recipient agrees that it will, and it will cause its directors, partners, officers, employees and representatives to use the information only to evaluate its potential interest in the strategies described herein and for no other purpose and will not divulge any such information to any other party. Any reproduction of this information, in whole or in part, is prohibited; except in so far as required to do so to comply with applicable law or regulation. No warranty, express or implied, including but not limited to, warranties as to quality, accuracy, performance, timeliness, continued availability or completeness of any information contained herein is made. Any pricing or value information provided herein are also only as of the date indicated, taking into account prevailing market conditions and forecasts of expected market conditions (which may or may not be realized), is subject to change without notice and is not a complete analysis of every material fact associated with a transaction. The information contained herein has been prepared solely for informational purposes and is not an offer to buy or sell or a solicitation of an offer to buy or sell any security or instrument or to participate in any trading strategy. Transactions involving derivative or other financial products may involve significant risk and you should not enter into any transaction unless you fully understand all such risks and have independently determined that such transaction is appropriate for you. Jefferies does not provide accounting, tax or legal advice; however, you should be aware that any proposed indicative transaction could have accounting, tax, legal or other implications that should be discussed with your advisors and or cou

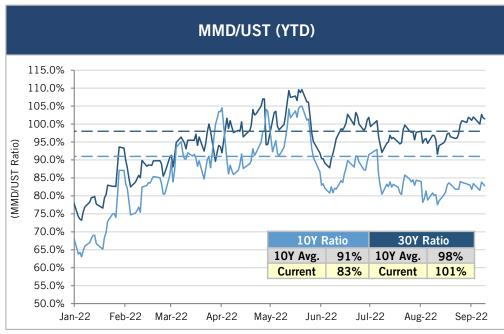
Jefferies shall have no liability, contingent or otherwise, to the user or to third parties, or any responsibility whatsoever, for the correctness, quality, accuracy, timeliness, pricing, reliability, performance or completeness of the data or formulae provided herein or for any other aspect of the performance of these materials. In no event will Jefferies be liable for any special, indirect, incidental or consequential damages which may be incurred or experienced on account of the user using the data provided herein or these materials, even if Jefferies has been advised of the possibility of such damages. Jefferies will have no responsibility to inform the user of any difficulties experienced by Jefferies or third parties with respect to the use of the materials or to take any action in connection therewith.

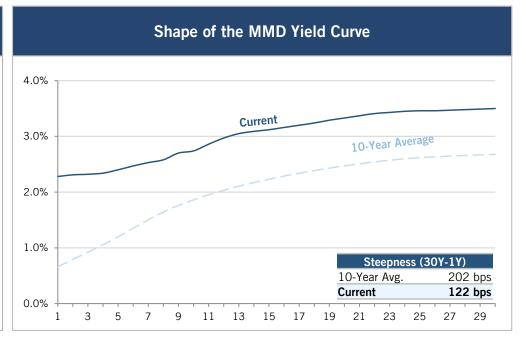
As permitted by law, we may share information about you with other companies affiliated with Jefferies, that is, companies that are owned or controlled by Jefferies Group LLC. You may instruct us not to share information with our affiliates for certain purposes by contacting the sender of this presentation.

#### **Benchmark Rates**



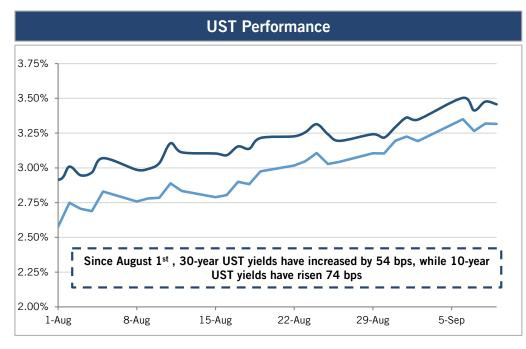


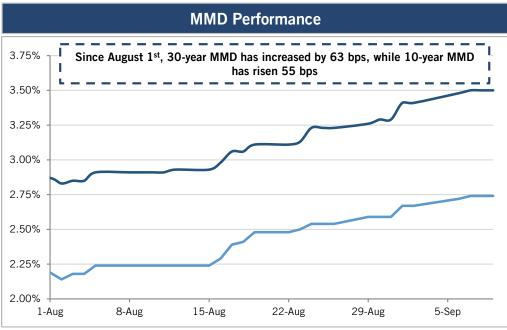




Source: Bloomberg and Thomson Reuters as of 9/9/2022

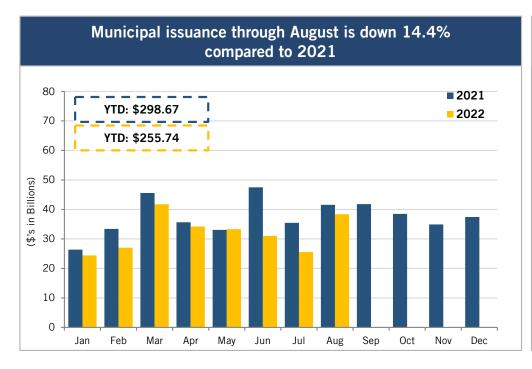
# Benchmark Rates Since August 1st

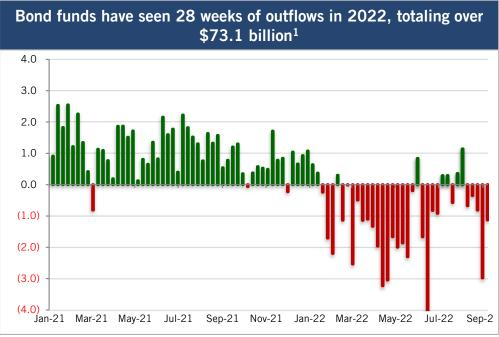




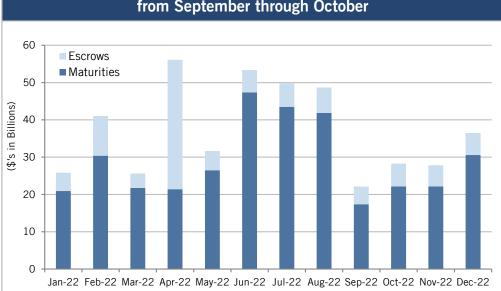
	MMD	Curve Movement	
	MN	ID (1 – 30 Years)	
Year	8/1/2022	8/1/2022 Δ 9/9/2022	Current MMD (9/9/2022)
1	1.410%	+ 87 bps	2.280%
2	1.610%	+ 70 bps	2.310%
3	1.650%	+ 67 bps	2.320%
4	1.760%	+ 58 bps	2.340%
5	1.790%	+ 61 bps	2.400%
6	1.930%	+ 54 bps	2.470%
7	2.010%	+ 52 bps	2.530%
8	2.060%	+ 52 bps	2.580%
9	2.140%	+ 56 bps	2.700%
10	2.190%	+ 55 bps	2.740%
11	2.300%	+ 56 bps	2.860%
12	2.380%	+ 59 bps	2.970%
13	2.440%	+ 61 bps	3.050%
14	2.480%	+ 61 bps	3.090%
15	2.510%	+ 61 bps	3.120%
16	2.550%	+ 61 bps	3.160%
17	2.590%	+ 61 bps	3.200%
18	2.630%	+ 61 bps	3.240%
19	2.700%	+ 59 bps	3.290%
20	2.730%	+ 60 bps	3.330%
21	2.750%	+ 62 bps	3.370%
22	2.770%	+ 64 bps	3.410%
23	2.790%	+ 64 bps	3.430%
24	2.810%	+ 64 bps	3.450%
25	2.820%	+ 64 bps	3.460%
26	2.830%	+ 63 bps	3.460%
27	2.840%	+ 63 bps	3.470%
28	2.850%	+ 63 bps	3.480%
29	2.860%	+ 63 bps	3.490%
30	2.870%	+ 63 bps	3.500%
	30 Yea	r MMD -1 Year MMD	
20-Year Avera	_		243 bps
10-Year Avera	age		202 bps
8/1/2022			146 bps
Current			122 bps

# **Municipal Supply and Demand**

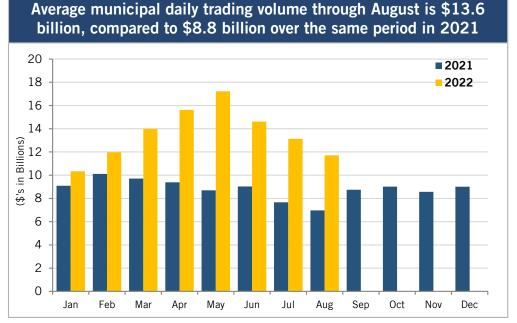








Source: EPFR as of 9/9/2022; <sup>1</sup>Includes monthly and weekly funds which report through September 7<sup>th</sup>



Source: SIFMA as of 9/9/2022

Jefferies

Source: Bloomberg as of 9/9/2022

# **Economic Activity and Consensus Forecasts**



Note: Bars indicate the number of cumulative hikes (+) or cuts (-) estimated by the associated meeting; for example, it is estimated there is a 100% chance of 2 hikes and 90.7% chance of an additional hike by the September FOMC meeting. Lines indicate the Fed Funds Rate expected after the corresponding FOMC meeting; for example, the implied policy rate for the September FOMC meeting is 3.058%.

Percent Chance of Rate Hike/Cut							
	9/2022	11/2022	12/2022	2/2023	3/2023		
25-bp Hike	100.0%	100.0%	100.0%	42.1%	11.9%		
50-bp Hike	100.0%	100.0%	12.8%				
75-bp Hike	90.7%	15.3%					

Market Consensus Interest Rate Forecasts						
	Q3 2022	Q4 2022	Q1 2023	Q2 2023	Q3 2023	
Fed Funds Target Rate	3.10%	3.75%	3.85%	3.80%	3.65%	
3-Month Libor	3.03%	3.58%	3.70%	3.65%	3.33%	
2-Year UST	3.43%	3.55%	3.52%	3.42%	3.16%	
10-Year UST	3.18%	3.18%	3.19%	3.18%	3.10%	
30-Year UST	3.32%	3.35%	3.35%	3.33%	3.29%	
Steepness (30Y less 2Y)	- 11 bps	- 20 bps	- 17 bps	- 9 bps	13 bps	

Source: Bloomberg as of 9/9/2022

# **Forward Negotiated Calendar**

Week of September 12, 2022 (Sorted by Par Size and Including Housing Transactions)							
Date	Issuer	State	Amount (\$000's)	Ratings (M/S&P/F)			
9/14	Texas Department of Housing and Community Affairs	TX	\$150,000	Aaa/AA+/NR/NR			
- 11 -							
9/15	Utility Debt Securitization Authority	NY	\$815,520	Aaa/AAA/NR/NR			
9/14	North Texas Tollway Authority	TX	667,185	A1/AA-/NR/NR			
9/13	The Black Belt Energy Gas District	AL	491,015	Baa1/NR/A-/NR			
9/13	Public Finance Authority	N/A	451,700	Aa3/A/NR/NR			
9/15	The Port Authority of New York & New Jersey	NY / NJ	450,000	Aa3/AA-/A+/NR			
9/15	Bon Secours Mercy Health	N/A	400,675	A1/A+/AA-/NR			
9/15	Los Angeles Community College District	CA	375,000	Aaa/AA+/NR/NR			
9/12	Board of Regents of the University of Texas System	TX	338,100	Aaa/AAA/AAA/NR			
9/15	National Finance Authority	N/A	319,674	NR/BBB/NR/NR			
9/13	City of Colorado Springs	CO	286,275	Aa2/AA+/NR/NR			
9/14	City of Austin	TX	241,365	NR/AAA/AA+/NR			
9/13	Minnesota Housing Finance Agency	MN	\$40,0001	Aa1/AA+/NR/NR			
Week of	Illinois Housing Development Authority	IL	8,650	Aaa/NR/NR/NR			
Total Negotia	ted Volume for the Week		\$7,368,533				

Note: Totals may not add due to rounding. Excludes daily issues, corporate issues, VR issues and notes. Blue fill denotes housing issuance. Source: IHS Markit's Negotiated Forward Calendar as of 9/9/2022, Bloomberg. 1. Includes only Fixed-Rate NAMT Series, total issuance amount including Taxable Series is \$74.990 million

# **Economic Calendar**

Monday September 12	Tuesday September 13	Wednesday September 14	Thursday September 15	Friday September 16				
	Economic Releases							
	■ 8:30 am – CPI MoM	<ul> <li>7:00 am – MBA Mortgage Applications</li> <li>8:30 am – PPI Final Demand MoM</li> </ul>	<ul> <li>8:30 am – Retail Sales Advance MoM</li> <li>8:30 am – Initial Jobless Claims</li> <li>9:15 am – Industrial Production MoM</li> </ul>	<ul> <li>10:00 am – U. of Mich. Sentiment</li> </ul>				
		Treasury Auctions						
<ul><li>3-Year Note</li><li>10-Year Note</li><li>13-Week Bill</li><li>26-Week Bill</li></ul>	■ 30-Year Bond		<ul><li>4-Week Bill</li><li>8-Week Bill</li></ul>					

# **Recently Priced Housing Transactions**

Indiana Housing and Community Development Authority
Single Family Mortgage Revenue Bonds
2022 Series C-1 (Social Bonds)
9/8/2022
Aaa | NR | AAA
Non-AMT
\$149,825,000
Optional Call in 1/1/2032 @ 100.00

Maturity Par Coupon Yield Spread 1/1/2033 1,705 4.000 4.000 2.82 + 118 7/1/2033 1,760 4.050 4.050 2.85 + 120 1/1/2034 1,820 4.150 4.150 2.96 + 119 7/1/2034 1,875 4.150 4.150 2.97 + 118 7/1/2037 12,570 4.350 4.350 3.10 + 125 7/1/2042 27,025 4.600 4.600 3.31 + 129 7/1/2047 37,015 4.750 4.750 3.44 + 131 7/1/2051 41,055 4.850 4.850 3.47 + 138 7/1/2053 25,000 5.000 3.750 2.40 **+ 135** 105.579 \*PAC Avg Life 5 yrs over range of 100-500% PSA @ 5.0% coupon New Jersey Housing and Mortgage Finance Agency
Single Family Housing Revenue Bonds
2022 Series I (Social Bonds)
8/31/2022
Aa2 | AA | NR
Non-AMT
\$315,730,000
Optional Call in 4/1/2031 @ 100.00

<u>Maturity</u>	<u>Par</u>	Coupon	<u>Yield</u>	MMD	<b>Spread</b>
10/1/2023	590	2.350	2.350	2.20	+ 15
4/1/2024	2,655	2.600	2.600	2.25	+ 35
10/1/2024	2,995	2.650	2.650	2.26	+ 39
4/1/2025	3,255	2.750	2.750	2.28	+ 47
10/1/2025	3,330	2.800	2.800	2.28	+ 52
4/1/2026	3,405	2.900	2.900	2.30	+ 60
10/1/2026	3,440	2.950	2.950	2.30	+ 65
4/1/2027	3,515	3.100	3.100	2.32	+ 78
10/1/2027	3,555	3.150	3.150	2.33	+ 82
4/1/2028	3,630	3.250	3.250	2.35	+ 90
10/1/2028	3,675	3.300	3.300	2.38	+ 92
4/1/2029	3,755	3.400	3.400	2.40	+ 100
10/1/2029	3,800	3.450	3.450	2.41	+ 104
4/1/2030	3,885	3.550	3.550	2.45	+ 110
10/1/2030	3,935	3.600	3.600	2.47	+ 113
4/1/2031	4,020	3.750	3.750	2.52	+ 123
10/1/2031	4,080	3.800	3.800	2.55	+ 125
4/1/2032	4,135	3.850	3.850	2.59	+ 126
10/1/2032	4,200	3.900	3.900	2.60	+ 130
4/1/2033	4,260	4.000	4.000	2.67	+ 133
10/1/2033	4,330	4.000	4.000	2.70	+ 130
4/1/2034	4,395	4.100	4.100	2.80	+ 130
10/1/2034	4,470	4.100	4.100	2.81	+ 129
10/1/2037	28,395	4.250	4.250	2.91	+ 134
10/1/2042	54,350	4.500	4.500	3.12	+ 138
10/1/2046	45,610	4.600	4.600	3.22	+ 138
10/1/2052	104,065	5.000	3.800 <b>105.331</b>	2.32	+ 148
*PAC Avg Life	e 5 yrs over	range of 3	L00-400% P	SA @ 5.0%	6 coupon

Illinois Housing Development Authority
Revenue Bonds
2022 Series E (Social Bonds)
8/30/2022
Aaa | NR | NR
Non-AMT
\$100,000,000
Optional Call in 10/1/2031 @ 100.00

Optional Call in 10/1/2031 @ 100.00						
<b>Maturity</b>	<u>Par</u>	Coupon	<u>Yield</u>	MMD	<b>Spread</b>	
4/1/2023	1,120	2.300	2.300	2.19	+ 11	
10/1/2023	1,450	2.350	2.350	2.20	+ 15	
4/1/2024	1,470	2.500	2.500	2.25	+ 25	
10/1/2024	1,495	2.550	2.550	2.26	+ 29	
4/1/2025	1,515	2.650	2.650	2.28	+ 37	
10/1/2025	1,540	2.700	2.700	2.28	+ 42	
4/1/2026	1,560	2.800	2.800	2.30	+ 50	
10/1/2026	1,585	2.850	2.850	2.30	+ 55	
4/1/2027	-,	3.000	3.000	2.32	+ 68	
10/1/2027	1,635	3.050	3.050	2.33	+ 72	
4/1/2028	1,665	3.100	3.100	2.35	+ 75	
10/1/2028	1,695	3.150	3.150	2.38	+ 77	
4/1/2029	1,720	3.250	3.250	2.40	+ 85	
10/1/2029	1,755	3.300	3.300	2.41	+ 89	
4/1/2030	1,785	3.400	3.400	2.45	+ 95	
10/1/2030	1,815	3.450	3.450	2.47	+ 98	
4/1/2031	1,850	3.600	3.600	2.52	+ 108	
10/1/2031	1,885	3.650	3.650	2.55	+ 110	
4/1/2032	1,920	3.750	3.750	2.59	+ 116	
10/1/2032	1,960	3.800	3.800	2.60	+ 120	
10/1/2035	11,575	4.050	4.050	2.85	+ 120	
10/1/2052	55,395	5.250	3.720	2.32	+ 140	
			106.784			
	_				- <i>-</i>	

\*PAC Avg Life 5 yrs over range of 100-400% PSA @ 5.25% coupon



# **Recently Priced Housing Transactions (cont.)**

Nevada Housing Division

Mortgage Revenue Bonds

Series 2022 B

8/24/2022

NR | AA+ | NR

Non-AMT

\$43,515,000

U	ptional Ca	II in 10/:	1/2031 @ ˈ	100.00	
Maturity	<u>Par</u>	Coupon	Yield	MMD	Spread
10/1/2023	415	2.300	2.300	2.17	+ 13
4/1/2024	290	2.450	2.450	2.18	+ 27
10/1/2024	300	2.500	2.500	2.18	+ 32
4/1/2025	305	2.600	2.600	2.19	+ 41
10/1/2025	315	2.650	2.650	2.19	+ 46
4/1/2026	320	2.800	2.800	2.20	+ 60
10/1/2026	335	2.850	2.850	2.20	+ 65
4/1/2027	340	2.950	2.950	2.22	+ 73
10/1/2027	350	3.000	3.000	2.23	+ 77
4/1/2028	365	3.100	3.100	2.23	+ 87
10/1/2028	370	3.150	3.150	2.26	+ 89
4/1/2029	380	3.200	3.200	2.29	+ 91
10/1/2029	395	3.350	3.350	2.32	+ 103
4/1/2030	405	3.500	3.500	2.36	+ 114
10/1/2030	415	3.550	3.550	2.38	+ 117
4/1/2031	425	3.600	3.600	2.43	+ 117
10/1/2031	440	3.650	3.650	2.46	+ 119
4/1/2032	450	3.700	3.700	2.50	+ 120
10/1/2032	465	3.750	3.750	2.51	+ 124
4/1/2033	480	3.850	3.850	2.60	+ 125
10/1/2033	490	3.900	3.900	2.62	+ 128
4/1/2034	505	3.950	3.950	2.69	+ 126
10/1/2034	515	4.000	4.000	2.70	+ 130
10/1/0007	2 440	4 1 5 0	4 1 5 0	0.00	. 122
10/1/2037	3,440	4.150	4.150	2.82	+ 133
10/1/2042	7,175	4.350	4.350	3.01	+ 134
10/1/2047	8,975	4.450	4.450	3.09	+ 136
10/1/2052	14,855	5.000	3.610	2.23	+ 138
			106.747		

\*PAC Avg Life 5.5 yrs over range of 100-400% PSA @ 5.00% coupon

Pennsylvania Housing Finance Agency Single Family Mortgage Revenue Bonds Series 2022 140A (Social Bonds) 8/24/2022 Aa1 | AA+ | NR Non-AMT \$129,685,000

0	\$129,685,000 Optional Call in 4/1/2032 @ 100.00									
Maturity	ptional Ca <u>Par</u>	all in 4/1/2 Coupon	2032 @ 10 <u>Yield</u>	00.00 <u>MMD</u>	Spread					
10/1/2042	33,800	4.300	4.300	3.01	+ 129					
10/1/2047 10/1/2050 10/1/2052	24,410 22,805 48,670	4.500 5.000	4.450 4.500 3.580 106.342	3.09 3.11 2.22	+ 136 + 139 + 136					
*PAC Avg Life 5	5.0 yrs over	range of 1	00-500% P	SA @ 5.00	% coupon					

South Carolina State Housing Finance and Development Agency
Mortgage Revenue Bonds
Series 2022 B
8/23/2022
Aaa | NR | NR
Non-AMT
\$160,000,000
Optional Call in 7/1/2031 @ 100.00

Optional Call in 7/1/2031 @ 100.00							
<b>Maturity</b>	<u>Par</u>	Coupon	Yield	MMD	<b>Spread</b>		
1/1/2024	735	2.400	2.400	2.16	+ 24		
7/1/2024	800	2.400	2.400	2.16	+ 24		
1/1/2025	820	2.550	2.550	2.17	+ 38		
7/1/2025	845	2.550	2.550	2.17	+ 38		
1/1/2026	865	2.600	2.600	2.18	+ 42		
7/1/2026	890	2.600	2.600	2.18	+ 42		
1/1/2027	910	2.800	2.800	2.20	+ 60		
7/1/2027	935	2.800	2.800	2.20	+ 60		
1/1/2028	960	2.950	2.950	2.21	+ 74		
7/1/2028	990	3.000	3.000	2.22	+ 78		
1/1/2029	1,015	3.050	3.050	2.25	+ 80		
7/1/2029	1,040	3.100	3.100	2.29	+ 81		
1/1/2030	1,070	3.200	3.200	2.32	+ 88		
7/1/2030	1,100	3.250	3.250	2.35	+ 90		
1/1/2031	1,125	3.400	3.400	2.40	+ 100		
7/1/2031	1,155	3.450	3.450	2.43	+ 102		
1/1/2032	1,190	3.500	3.500	2.47	+ 103		
7/1/2032	1,210	3.550	3.550	2.48	+ 107		
1/1/2033	1,235	3.650	3.650	2.56	+ 109		
7/1/2033	1,260	3.700	3.700	2.59	+ 111		
1/1/2034	1,280	3.750	3.750	2.66	+ 109		
7/1/2034	1,310	3.750	3.750	2.67	+ 108		
7/1/2037	8,465	4.000	4.000	2.80	+ 120		
7/1/2042	16,850	4.200	4.200	2.99	+ 121		
7/1/2047	21,155	4.350	4.350	3.07	+ 128		
1/1/2052	62,000	5.000	3.560	2.21	+ 135		
(PAC)			106.991				
7/1/2052	28,790	4.400	4.400	3.11	+ 129		
*PAC Avg Life	5.48 yrs ove	er range of	100-400% P	SA @ 5.00	% coupon		

# **Recently Priced Housing Transactions (cont.)**

**Spread** 

	State of N	lew York N	lortgage <i>l</i>	Agency					
	Homeowne	er Mortgage	e Revenue	e Bonds					
	Serie	s 246 (So	cial Bond	s)					
		8/18/20	)22						
		Aa1   NR	INR						
Non-AMT									
	\$77,030,000								
	Optional Ca	all in 10/1	/2031 @	100.00					
Maturity	<u>Par</u>	Coupon	Yield	MMD					

Wisconsin Housing and Economic Development Authority
Home Ownership Revenue Bonds
2022 Series A (Social Bonds)
8/18/2022
Aa2 | AA | NR
Non-AMT
\$52,500,000

Optional Call in 9/1/2031 @ 100.00									
<u>Maturity</u>	<u>Par</u>	Coupon	<u>Yield</u>	MMD	Spread				
					į				
9/1/2023	585	2.250	2.250	2.10	+ 15				
3/1/2024	595	2.350	2.350	2.01	+ 34				
9/1/2024	605	2.400	2.400	2.01	+ 39				
3/1/2025	615	2.500	2.500	2.01	+ 49				
9/1/2025	625	2.550	2.550	2.01	+ 54				
3/1/2026	635	2.650	2.650	2.01	+ 64				
9/1/2026	650	2.750	2.750	2.01	+ 74				
3/1/2027	660	2.800	2.800	2.04	+ 76				
9/1/2027	675	2.900	2.900	2.05	+ 85				
3/1/2028	690	3.000	3.000	2.08	+ 92				
9/1/2028	700	3.050	3.050	2.13	+ 92				
3/1/2029	720	3.100	3.100	2.18	+ 92				
9/1/2029	735	3.200	3.200	2.21	+ 99				
3/1/2030	750	3.400	3.400	2.24	+ 116				
9/1/2030	770	3.450	3.450	2.26	+ 119				
3/1/2031	785	3.500	3.500	2.32	+ 118				
9/1/2031	805	3.550	3.550	2.35	+ 120				
3/1/2032	825	3.600	3.600	2.38	+ 122				
9/1/2032	845	3.650	3.650	2.39	+ 126				
3/1/2033	865	3.750	3.750	2.48	+ 127				
9/1/2033	890	3.800	3.800	2.50	+ 130				
3/1/2034	910	3.900	3.900	2.57	+ 133				
9/1/2034	935	3.900	3.900	2.58	+ 132				
					- !				
9/1/2037	6,145	4.000	4.000	2.71	+ 129				
9/1/2040	6,435	4.150	4.150	2.83	+ 132				
					- 1				
					i				
2/1/20F2	22 UEV	5 000	3.430	2.05	+ 138				
3/1/2053	23,050	5.000	3.430 <b>107.044</b>	2.05	+ 136				
			107.044						
*PAC Avg Life !	5.0 yrs ovei	range of	100-500% P	SA @ 5.00	0% coupon				

Iowa Finance Authority
Single Family Mortgage Bonds
2022 Series G (MBS Program) (Social Bonds)
8/17/2022
Aaa | AAA | NR
Non-AMT
\$64,805,000
Optional Call in 1/1/2032 @ 100.00

Optional Call in 1/1/2032 @ 100.00										
<u>Maturity</u>	<u>Par</u>	Coupon	<u>Yield</u>	<u>MMD</u>	Spread					
					į					
					į					
					1					
					i					
					į					
					į					
					į					
7/1/2029	145	3.000	3.000	2.10	+ 90					
1/1/2030	985	3.200	3.200	2.13	+ 107					
7/1/2030	975	3.250	3.250	2.16	+ 109					
1/1/2031	1,000		3.300	2.21	+ 109					
7/1/2031	1,030	3.350	3.350	2.24	+ 111					
1/1/2032	1,050	3.400	3.400	2.28	+ 112					
7/1/2032	1,080	3.450	3.450	2.29	+ 116					
1/1/2033	1,105	3.550	3.550	2.37	+ 118					
7/1/2033	1,135		3.600	2.40	+ 120					
1/1/2034	1,165		3.700	2.47	+ 123					
7/1/2034	1,190	3.700	3.700	2.48	+ 122					
7/1/2054	1,130	3.700	3.700	2.40	T 122					
7/1/2027	E C10	2.050	2.050	0.61	. 104					
7/1/2037	5,610	3.850	3.850	2.61	+ 124					
					100					
7/1/2042	11,430	4.100	4.100	2.84	+ 126					
					-					
7/1/2044	4,830	4.150	4.150	2.88	+ 127					
7/1/2052	32,075	5.000	3.290	1.96	+ 133					
	,		108.401							
*PAC Avg Life	*PAC Avg Life 5.0 yrs over range of 100-500% PSA @ 5.00% coupon									

4/1/2033

10/1/2033

4/1/2034

10/1/2034

10/1/2037

4/1/2044

300

10/1/2042 14,630 4.200

10/1/2048 43,395 5.000

2,285 3.650

2,350 3.700

2,405 3.750

3,275 4.000

8,390 4.250

3.600

3.600

3.650

3.700

3.750

3.950

4.200

4.250

3.430

107.064

\*PAC Avg Life 5.0 yrs over range of 100-500% PSA @ 5.00% coupon

2.49

2.51

2.58

2.59

2.05

2.94

2.98

2.05

+ 111

+ 114

+ 112

+ 116

+ 190

+ 126

+ 127

+ 138



### **Recently Priced TDHCA Non-AMT Transactions**

Texas Department of Housing and Community Affairs
Single Family Mortgage Revenue Bonds
2022 Series A (Social Bonds)
5/3/2022
Aaa | AA+ | NR
Non-AMT
\$190,000,000

Optional Call in 3/1/2032 @ 100.00 Maturity Par Coupon Yield MMD Spread 3/1/2023 105 2.050 2.050 1.93 + 12 9/1/2023 745 2.300 2.300 2.06 + 24 3/1/2024 2.500 2.500 2.21 + 29 760 9/1/2024 780 2.700 2.700 2.26 + 44 3/1/2025 795 2.850 2.850 2.38 + 47 9/1/2025 2.42 810 3.000 3.000 + 58 3/1/2026 825 2.43 3.100 3.100 + 67 9/1/2026 850 3.150 3.150 2.44 +71 3/1/2027 865 5.500 3.190 2.48 +71 9/1/2027 890 5.500 3.230 2.49 + 74 3/1/2028 915 5.500 3.290 2.53 + 76 9/1/2028 945 5.500 3.330 2.55 + 78 3/1/2029 970 5.500 3.400 2.60 + 80 5.500 2.62 9/1/2029 1.000 3.440 +82 3/1/2030 1.030 5.500 3.490 2.65 + 84 1,060 9/1/2030 5.500 3.530 2.67 + 86 3/1/2031 1,095 5.500 3.580 2.70 + 88 9/1/2031 1.125 5.500 3.630 2.73 + 90 3/1/2032 1.165 3.850 3.850 2.76 +1099/1/2032 1.195 3.900 3.900 2.77 + 113 2.80 3/1/2033 1,225 3.950 3.950 +1159/1/2033 1,255 4.000 4.000 2.81 + 119 9/1/2037 16.125 4.050 4.050 2.88 + 117 9/1/2040 6,075 4.100 4.100 2.93 + 117 9/1/2047 30,080 4.300 4.300 3.04 +1263/1/2052 4.350 4.350 3.09 26,790 + 126 9/1/2052 90,525 5.500 3.900 2.53 + 137 108.173 \*PAC Avg Life 5.9 yrs over range of 100-500% PSA @ 5.50%

Texas Department of Housing and Community Affairs
Residential Mortgage Revenue Bonds
Series 2022 A (Social Bonds)
1/19/2022
Aaa | AA+ | NR
Non-AMT
\$190,000,000

Optional Call in 1/1/2031 @ 100.00									
<u>Maturity</u>	<u>Par</u>	<u>Coupon</u>	<u>Yield</u>	<u>MMD</u>	<u>Spread</u>				
1/1/2023	265	0.500	0.500	0.35	+ 15				
7/1/2023	1,080	0.600	0.600	0.40	+ 20				
1/1/2024	1,090	0.750	0.750	0.48	+ 27				
7/1/2024	1,100	0.850	0.850	0.53	+ 32				
1/1/2025	1,115	0.900	0.900	0.62	+ 28				
7/1/2025	1,130	1.000	1.000	0.68	+ 32				
1/1/2026	1,145	1.100	1.100	0.73	+ 37				
7/1/2026	1,160	1.200	1.200	0.80	+ 40				
1/1/2027	1,165	5.000	1.150	0.83	+ 32				
7/1/2027	1,190	5.000	1.250	0.92	+ 33				
1/1/2028	1,220	5.000	1.350	0.97	+ 38				
7/1/2028	1,250	5.000	1.450	1.03	+ 42				
1/1/2029	1,280	5.000	1.500	1.06	+ 44				
7/1/2029	1,310	5.000	1.600	1.10	+ 50				
1/1/2030	1,345	5.000	1.650	1.13	+ 52				
7/1/2030	1,375	5.000	1.700	1.15	+ 55				
7/1/2031	2,855	2.000	2.000	1.19	+ 81				
1/1/2032	1,465	2.100	2.100	1.21	+ 89				
7/1/2032	1,485	2.150	2.150	1.22	+ 93				
1/1/2033	1,510	2.200	2.200	1.23	+ 97				
7/1/2033	1,530	2.200	2.200	1.24	+ 96				
7/1/2037	13,175	2.150	2.150	1.35	+ 80				
7/1/2042	19,080	2.600	2.600	1.50	+ 110				
7/1/2047	22,790	3.125	2.750 <b>102.926</b>	1.62	+ 113				
1/1/2052	24,505	3.125	2.850 <b>102.136</b>	1.67	+ 118				
7/1/2052	83,385	3.500	1.610 <b>109.750</b>	0.93	+ 68				
*PAC Avg I	ife 5.5 yrs	over range coup	of 100-40	0% PSA (	@ 3.50%				

Texas Department of Housing and Community Affairs
Single Family Mortgage Revenue Bonds
2021 Series A (Social Bonds)
7/27/2021
Aaa | AA+ | NR
Non-AMT
\$150,000,000
Optional Call in 3/1/2030 @ 100.00

Optional Call in 3/1/2030 @ 100.00								
<b>Maturity</b>	<u>Par</u>	Coupon	<u>Yield</u>	MMD	<b>Spread</b>			
9/1/2022	640	0.125	0.125	0.05	+ 8			
3/1/2023	995	0.150	0.150	0.05	+ 10			
9/1/2023	995	0.200	0.200	0.06	+ 14			
3/1/2024	1,005	0.300	0.300	0.09	+ 21			
9/1/2024	1,005	0.350	0.350	0.14	+ 21			
3/1/2025	1,005	0.500	0.500	0.18	+ 32			
9/1/2025	1,015	0.550	0.550	0.25	+ 30			
3/1/2026	1,020	0.600	0.600	0.32	+ 28			
9/1/2026	1,030	0.700	0.700	0.38	+ 32			
3/1/2027	1,035	5.000	0.750	0.42	+ 33			
9/1/2027	1,065	5.000	0.820	0.49	+ 33			
3/1/2028	1,090	5.000	0.900	0.55	+ 35			
9/1/2028	1,120	5.000	0.970	0.60	+ 37			
3/1/2029	1,155	5.000	1.150	0.64	+ 51			
9/1/2029	1,185	5.000	1.210	0.69	+ 52			
3/1/2030	1,215	1.550	1.550	0.75	+ 80			
9/1/2030	1,225	1.600	1.600	0.78	+ 82			
3/1/2031	1,235	1.650	1.650	0.81	+ 84			
9/1/2031	1,255	1.700	1.700	0.84	+ 86			
3/1/2032	1,265	1.750	1.750	0.87	+ 88			
9/1/2032	1,285	1.750	1.750	0.89	+ 86			
3/1/2033	1,295	1.800	1.800	0.91	+ 89			
9/1/2033	1,310	1.800	1.800	0.93	+ 87			
9/1/2036	8,225	1.850	1.850	1.01	+ 84			
9/1/2041	15,195	2.050	2.050	1.16	+ 89			
9/1/2046	17,390	2.250	2.200	1.31	+ 91			
9/1/2051	19,995	2.350	2.320	1.36	+ 96			
			100.230					
3/1/2052	63,750	3.000	0.850	0.42	+ 43			
			111.478					
*PAC Avg I	Life 5.5 yrs	s over rang coup	e of 100-40 oon	00% PSA	@ 3.00%			

Social Bond Issuance


Social Bond Issuance

Social Bond Issuance

# Series 2022 B Syndicate Price Views

					Texas De	partment of	f Housing a	nd Commu	nity Affairs						
					Resident	ial Mortgage	e Revenue E	Bonds, Seri	es 2022 B						
Maturity	Par	MMD	Premium	Jeff	eries	Baro	clays	R	ВС	Piper S	Sandler	Morgan	Stanley	Ramire	ez & Co.
Maturity	Гаі	IVIIVID	Coupon	Yield	Spread	Yield	Spread	Yield	Spread	Yield	Spread	Yield	Spread	Yield	Spread
1/1/2024	420,000	2.30		2.550	+ 25	2.500	+ 20	2.550	+ 25	2.700	+ 40	2.550	+ 25	2.600	+ 30
7/1/2024	620,000	2.30		2.600	+ 30	2.550	+ 25	2.600	+ 30	2.750	+ 45	2.600	+ 30	2.650	+ 35
1/1/2025	630,000	2.32		2.700	+ 38	2.650	+ 33	2.700	+ 38	2.800	+ 48	2.750	+ 43	2.750	+ 45
7/1/2025	645,000	2.32		2.750	+ 43	2.700	+ 38	2.750	+ 43	2.850	+ 53	2.800	+ 48	2.800	+ 50
1/1/2026	660,000	2.34		2.850	+ 51	2.800	+ 46	2.850	+ 51	2.900	+ 56	2.900	+ 56	2.900	+ 55
7/1/2026	670,000	2.34		2.900	+ 56	2.900	+ 56	2.900	+ 56	2.950	+ 61	3.000	+ 66	3.000	+ 65
1/1/2027	690,000	2.40		3.050	+ 65	3.000	+ 60	3.100	+ 70	3.050	+ 65	3.100	+ 70	3.150	+ 75
7/1/2027	695,000	2.40	5.500	3.000	+ 60	3.000	+ 60	3.000	+ 60	3.150	+ 75	3.150	+ 75	3.050	+ 65
1/1/2028	720,000	2.45	5.500	3.100	+ 65	3.100	+ 65	3.050	+ 60	3.200	+ 75	3.200	+ 75	3.100	+ 65
7/1/2028	740,000	2.46	5.500	3.150	+ 69	3.150	+ 69	3.100	+ 64	3.250	+ 79	3.250	+ 79	3.160	+ 70
1/1/2029	760,000	2.51	5.500	3.250	+ 74	3.250	+ 74	3.150	+ 64	3.300	+ 79	3.300	+ 79	3.210	+ 70
7/1/2029	780,000	2.52	5.500	3.300	+ 78	3.330	+ 81	3.200	+ 68	3.350	+ 83	3.350	+ 83	3.270	+ 75
1/1/2030	805,000	2.55	5.500	3.350	+ 80	3.400	+ 85	3.300	+ 75	3.400	+ 85	3.400	+ 85	3.300	+ 75
7/1/2030	825,000	2.58	5.500	3.400	+ 82	3.480	+ 90	3.350	+ 77	3.450	+ 87	3.450	+ 87	3.380	+ 80
1/1/2031	850,000	2.66	5.500	3.500	+ 84	3.610	+ 95	3.500	+ 84	3.600	+ 94	3.550	+ 89	3.460	+ 80
7/1/2031	875,000	2.69	5.500	3.550	+ 86	3.690	+ 100	3.550	+ 86	3.650	+ 96	3.650	+ 96	3.540	+ 85
1/1/2032	895,000	2.73	5.500	3.650	+ 92	3.780	+ 105	3.650	+ 92	3.700	+ 97	3.750	+ 102	3.580	+ 85
7/1/2032	925,000	2.74		3.950	+ 121	3.950	+ 121	3.950	+ 121	3.800	+ 106	4.000	+ 126	3.850	+ 110
1/1/2033	945,000	2.82		4.000	+ 118	4.000	+ 118	4.000	+ 118	3.950	+ 113	4.050	+ 123	3.950	+ 115
7/1/2033	970,000	2.85		4.050	+ 120	4.050	+ 120	4.050	+ 120	4.050	+ 120	4.100	+ 125	4.000	+ 115
1/1/2034	995,000	2.96		4.150	+ 119	4.150	+ 119	4.100	+ 114	4.150	+ 119	4.150	+ 119	4.150	+ 120
7/1/2034	1,015,000	2.97		4.150	+ 118	4.150	+ 118	4.150	+ 118	4.150	+ 118	4.200	+ 123	4.150	+ 120
7/1/2037	6,650,000	3.12		4.300	+ 118	4.300	+ 118	4.250	+ 113	4.350	+ 123	4.350	+ 123	4.350	+ 125
7/1/2042	13,600,000	3.33		4.600	+ 127	4.550	+ 122	4.550	+ 122	4.600	+ 127	4.600	+ 127	4.650	+ 130
7/1/2047	17,575,000	3.46	4.875	4.700	+ 124	4.625	+ 117	4.700	+ 124	4.750	+ 129	4.700	+ 124	4.810	+ 135
7/1/2052	22,820,000	3.50	5.000	4.800	+ 130	4.750	+ 125	4.750	+ 125	4.900	+ 140	4.800	+ 130	4.850	+ 135
1/1/2053	72,225,000	2.48	5.750	3.880	+ 140	3.830	+ 135	3.880	+ 140	3.900	+ 142	3.850	+ 137	3.875	+ 140
Total	150,000,000														

Note: MMD rates as of 9/8/2022. Blue fill denotes premium bonds.





# Texas Department of Housing and Community Affairs

\$150,000,000\*

Residential Mortgage Revenue Bonds

Consisting of:

\$150,000,000\* Series 2022B (Non-AMT) (Social Bonds)

## **Scott Fletcher**

Director of Bond Finance (512) 936-9268 scott.fletcher@tdhca.state.tx.us

# **Heather Hodnett**

Manager of Single Family Finance (512) 475-1899 heather.hodnett@tdhca.state.tx.us

# **Investor Presentation**

September 6, 2022

<sup>\*</sup>Preliminary subject to change

# **Disclaimer**

This document and any other materials accompanying this document (collectively, the "Materials") are provided for your information. By accepting any Materials, the recipient acknowledges and agrees to the matters set forth below.

This electronic Investor Presentation you are about to view is provided as of September 6, 2022 for a proposed offering by the Texas Department of Housing and Community Affairs of its proposed Residential Mortgage Revenue Bonds, Series 2022B (the "Series 2022B Bonds"). If you are viewing this presentation after September 6, there may have been events that occurred subsequent to such date that would have a material adverse effect on the financial information that is presented herein, and the Texas Department of Housing and Community Affairs has not undertaken any obligation to update this electronic presentation. All market prices, financial data and other information provided herein are not warranted as to completeness or accuracy and are subject to change without notice.

The Materials are not part of the preliminary official statement or the final official statement as those terms are defined in SEC rule 15c2-12, and are qualified in all respects by reference to the Preliminary Official Statement (the "POS"). Prospective purchasers of the Bonds should rely only on the Preliminary Official Statement, and not the Materials, in making an investment decision. The Materials and statements contained in this presentation do not constitute an offer to sell or a solicitation of any offer to buy any securities of the Texas Department of Housing and Community Affairs to any person in any jurisdiction; nor shall there be any sale of securities, in any jurisdiction in which such offer, solicitation or sale would be unlawful prior to registration or qualification under the securities laws of such jurisdiction. To the extent there are conflicts between statements made in the Preliminary Official Statement and this presentation, the information contained in the Preliminary Official Statement should be deemed more reliable.

Any opinions or estimates contained in the Materials represent the judgment of Texas Department of Housing and Community Affairs at this time, and are subject to change without notice.

This presentation may contain statements that, to the extent they are not recitations of historical fact, may constitute "forward-looking statements." In this respect, the words "estimate," "project," "anticipate," "expect," "intend," "believe," and similar expressions are intended to identify forward-looking statements. Any forward-looking statements made herein are subject to a variety of risks and uncertainties that could cause actual results to differ materially from those that have been projected. Such forward-looking statements speak only as of the date of the Preliminary Official Statement of September 6. The Texas Department of Housing and Community Affairs disclaims any obligation or undertaking to release publicly any updates or revisions to any forward-looking statement contained herein to reflect any changes in the Texas Department of Housing and Community Affairs expectations with regard thereto or any change in events, conditions or circumstances on which any such statement is based. Given these uncertainties, readers are cautioned not to rely on forward-looking statements.

# **Definitions**

TDHCA or the Department	Texas Department of Housing and Community Affairs
the State	State of Texas
RMRB	Residential Mortgage Revenue Bonds
Series 2022B or the Bonds	Residential Mortgage Revenue Bonds, Series 2022B
ICMA	International Capital Markets Association
UNSDG	United Nations 17 Sustainable Development Goals

# **Transaction Overview\***

Issuer	Texas Department of Housing and Community Affairs
Bond Program	Residential Mortgage Revenue Bonds
Designation	The Series 2022B Bonds are designated as Social Bonds
Bond Series	\$150,000,000* Series 2022B
Use of Proceeds	Proceeds will be used to provide funds for the purchase of mortgage-backed, pass-through certificates, fund loans for down payment and closing cost assistance, and pay lender compensation related to the mortgage loans
Security	The Bonds are limited obligations of the Department and are payable solely from the revenues and funds pledged for the payment thereof as more fully described in the POS
Tax Status	Non-AMT
Interest Payment Dates	Payable on January 1 and July 1 of each year, commencing January 1, 2023
Ratings	Aaa (Moody's) and AA+ (S&P)
Redemption Features	Subject to Optional Redemption (on or after January 1, 2032), Mandatory Sinking Fund Redemptions and Special Redemptions from Unexpended Proceeds, 2022B Mortgage Loan Principal Prepayments, and Excess Revenues, as more fully described in the POS  The Series 2022B premium serial bonds are not subject to Optional Redemption or Special Redemption from 2022B Mortgage Loan Principal Payments and Excess Revenues
Pricing	Retail Order Period*: Tuesday, September 13 <sup>th</sup> Institutional Pricing*: Wednesday, September 14 <sup>th</sup>
Closing Date	*Wednesday, October 19 <sup>th</sup> , 2022

Source: Preliminary Official Statement \*Preliminary subject to change

# **Preliminary Bond Structure\***

Maturity	Par Amount and	Description
1/1/2024	\$430,000	
7/1/2024	660,000	
1/1/2025	675,000	
7/1/2025	690,000	Par Serials
1/1/2026	705,000	
7/1/2026	720,000	
1/1/2027	740,000	
7/1/2027	750,000	
1/1/2028	775,000	
7/1/2028	795,000	
1/1/2029	820,000	
7/1/2029	845,000	Premium Serials
1/1/2030	865,000	Premium Serials
7/1/2030	895,000	
1/1/2031	920,000	
7/1/2031	945,000	
1/1/2032	975,000	
7/1/2032	1,010,000	
1/1/2033	1,035,000	
7/1/2033	1,060,000	Par Serials
1/1/2034	1,085,000	rai Sciiais
7/1/2034	1,115,000	
1/1/2035	1,140,000	
7/1/2037	6,155,000	Par Terms
7/1/2042	14,960,000	i di Telliis
7/1/2047	19,530,000	Premium Terms
7/1/2052	25,665,000	
1/1/2053	64,040,000	PAC
Total	\$150,000,000	

- Optional redemption at par on or after 01/01/2032
- Special redemptions as described in the POS, beginning on page 6
- The premium serial bonds will not be subject to Special Redemption from Mortgage Prepayments or Repayments, Excess Revenues or Optional Redemption
- The par term bond maturing in 2037 is to be called on a priority basis after meeting the Premium PAC Term Bond Outstanding Applicable Amount as of such date and prior to the redemption of other bonds as described on page 9 of the POS
- 5.5-year average life of premium PAC (100% through 400% PSA)

Source: Preliminary Official Statement

\*Preliminary subject to change

# **Projected Weighted Average Life Data\***

					PAC Term Bonds	s Due 1/1/2053
SIFMA Prepayment Model	Term Bond due 7/1/2037	Term Bond due 7/1/2042	Premium Term Bond due 7/1/2047	Premium Term Bond due 7/1/2052	(Optional Call not Exercised)	(Optional Call Exercised)
0%	13.7	17.6	22.6	27.3	17.3	8.5
50%	13.7	17.5	21.5	23.1	8.3	6.8
75%	13.0	16.8	19.4	20.1	6.4	6.1
100%	9.4	15.9	17.6	17.8	5.5	5.4
125%	3.3	14.7	15.9	15.9	5.5	5.4
150%	2.3	13.2	14.0	14.0	5.5	5.4
175%	2.0	11.9	12.3	12.3	5.5	5.4
200%	1.8	10.7	11.0	10.9	5.5	5.4
300%	1.4	7.1	7.2	7.2	5.5	5.4
400%	1.3	4.9	4.9	4.9	5.5	5.4
500%	1.2	4.6	4.6	4.6	4.2	4.1

The weighted average life of a bond is determined by (i) multiplying the amount of each principal payment by the number of years from the date of issuance of the bonds to the related principal payment date, (ii) adding the results and (iii) dividing the sum by the total principal paid on the bond

■ In addition to the above table, see Appendix F of the POS for additional average-life data for the Bonds at various prepayment speeds

Source: Preliminary Official Statement \*Preliminary subject to change

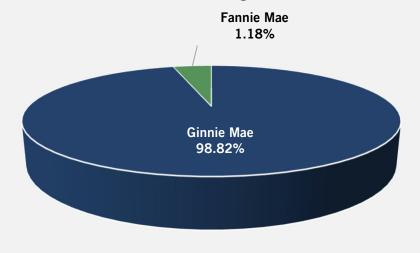
# **Issuer Overview**

## **Overview and Mission**

- Public and official agency of the State of Texas created on September 1, 1991; the Department is the successor agency to the Texas Housing Agency and the Texas Department of Community Affairs
- Mission of the TDHCA is to administer its assigned programs efficiently, transparently, and lawfully and to invest its resources strategically and develop high quality affordable housing which allows Texas communities to thrive
- Single family program loans are financed through the Department's Residential Mortgage Revenue Bond ("RMRB"), Single Family Mortgage Revenue Bond ("SFMRB") and Mortgage Credit Certificate ("MCC") programs and the sale of MBS
- The RMRB Program is rated Aaa (Moody's) and AA+ (S&P)

## **MBS Composition**

- RMRB Indenture consists of 100 percent MBS guaranteed by Ginnie Mae and Fannie Mae
- As of June 30, 2022, Mortgage Loans and Mortgage Certificates under the RMRB Program totaled \$452.8 million



# Single Family Bond Issuance by Fiscal Year

 Since 2016, the Department has issued \$1.63 billion of single family bonds, including \$517.7 million of RMRB



Source: Preliminary Official Statement, TDHCA Audited Financials

# **Social Bonds Designation**

	<ul> <li>Kestrel Verifiers has designated the Series 20</li> </ul>	022B Bonds as Social Bonds						
	<ul> <li>The Series 2022B Bonds are in conformance with the four pillars of the ICMA Social Bond Principles, as described in Kestrel Verifiers' Second Party Opinion in the POS</li> </ul>							
	<ul> <li>Proceeds of the Series 2022B Bonds will be used to purchase Mortgage Certificates, fund down payment and closing cost assistance and to pay lender compensation related to the 2022B Mortgage Loans</li> </ul>							
	UNSDG	Mapping to Social Bond Principle						
Use of Proceeds	Goal 1: No Poverty	Affordable Housing, Access to Essential Services, Socioeconomic Advancement and Empowerment						
	Goal 8: Decent Work and Economic Growth	Access to Essential Services						
	Goal 10: Reduced Inequalities	Socioeconomic Advancement and Empowerment, Access to Essential Services						
	Goal 11: Sustainable Cities and Communities	Affordable Housing, Affordable Basic Infrastructure						
Project Evaluation and Selection		s, including the Series 2022B Bonds, must meet s and underwriting standards consistent with the Program						
Management of Proceeds	<ul> <li>Net of certain transaction costs, the proceeds of the Series 2022B Bonds shall be deposited into the Mortgage Loan Fund and invested according to the Residential Mortgage Revenue Bond Trust Indenture prior to purchasing Mortgage Certificates backed by Mortgage Loans</li> </ul>							
Tracking/ Reporting/ Investments	· · · · · · · · · · · · · · · · · · ·	f the Series 2022B Bonds to acquire Mortgage are a report regarding the 2022B Mortgage Loans endix J of the POS						

Source: Preliminary Official Statement, Kestrel Second Party Opinion

# The Single Family Mortgage Purchase Program (the "Program")

The Department has established a single family mortgage purchase program for the purpose of assisting in financing the costs of acquisition of residences within the State of Texas by Eligible Borrowers (as described below)

### Low- and Moderate-Income Reservations

- For the first one-year period, 30% of the funds from the Series 2022B Bonds will be reserved for Mortgage Loans for individuals and families of low income (not exceeding 80% of AMFI)
- The remaining lendable funds will be made available for Mortgage Loans to low and moderate incomes whose family income does not exceed:
  - ✓ 115% AMFI for 3+ person households, 140% in targeted areas
  - √ 100% AMFI for 1-2 person households, 120% in targeted areas

# **Servicing and Master Servicers**

- Idaho Housing and Finance Association ("Idaho HFA") will serve as Master Servicer of Mortgage Loans related to the Series 2022B Bonds
- Idaho HFA, Bank of America and US Bank are the three Master Servicers for loans financed under the Program
- As of 6/30/2022, Idaho HFA services approximately 2,083 loans (\$399.1 million), Bank of America with 589 loans (\$50.8 million) and US Bank with 31 loans (\$2.8 million)

## **Targeted Areas**

- Targeted Areas consist of (i) Census tracts that have high concentrations of low-income persons and (ii) areas of chronic distress identified by the State and approved by HUD
- The Code requires that either an amount equal to (a) at least 20% of the lendable bond proceeds or (b) 40% of the average annual aggregate principal amount of mortgages executed during the immediately preceding three calendar years for single family, owneroccupied residences in targeted areas within the Department's jurisdiction, if such amount is less, must be reserved for at least one year for Targeted Area residences

## Mortgage Eligibility Requirements

- Federal Tax Requirements set limitations on the Mortgage Loans, including, among other things, the following:
  - 95% of net bond proceeds for 1<sup>st</sup> time homebuyers
     (Targeted Area Residences, residences of qualified veterans and certain residences on possessed land are exempt)
  - Purchase price limits
  - Family income limits
    - ✓ Non-Targeted Areas: capped at 115% AMFI (or 100%, for 1-2 person households) of the greater of area or state median income
    - ✓ Targeted Areas: No income limit for 1/3 of Mortgage Loans financed; balance of loans capped at 140% AMFI (or 120% for 1-2 person households) of median family income, subject to increase due to "high housing cost areas"

Source: Preliminary Official Statement

# **TDHCA Borrower Profile**

#### Income Bands of Loans Financed by the Department's Single Family Bond Program (1/1/2020 – 7/31/2022) \$ Amount of 1st Liens \$ Amount of 2<sup>nd</sup> Liens **Number of Loans** % of Proceeds \$ of Loans % of Proceeds # of Loans % of Loans **AMI Band** \$ of Loans <50.0% \$97,127,296 14% 4,284,458 14% 628 18% 105,361,922 15% 4,599,697 15% 565 16% 50.00%-59.999% 60.0%-69.999% 142,765,747 21% 6,287,208 21% 702 20% 20% 5,908,811 19% 626 18% 135,285,009 70.0%-79.999% 126,652,700 18% 5,459,490 18% 563 16% 80.0%-89.999% 85,823,745 12% 3,767,498 12% 373 11% 90.00%-100%

32,937

\$30,340,099

<0%

100%

3

3,460

<0%

100%

Source: Preliminary Official Statement, Kestrel Second Party Opinion

658,729

\$693,675,148

<0%

100%

Note: Totals may not add due to rounding

>100.00%

Total

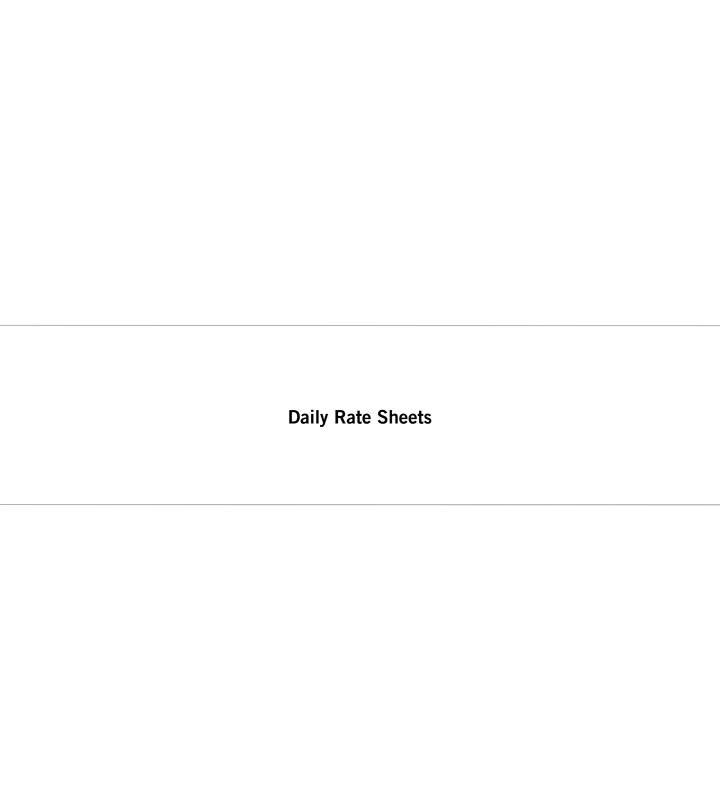
# **RMRB Indenture Overview**

RMRB History	The RMRB Indenture was established in 1987 and amended and restated in 2019
Ratings	Aaa by Moody's and AA+ by S&P
Bonds Outstanding	\$460.95 million as of June 30, 2022
Security	The Series 2022B Bonds are limited obligations of the Department and are payable solely from the Revenues and funds pledged for the payment thereof as more fully described in the POS. Neither the State of Texas (the "State"), nor any agency of the State, other than the Department, nor the United States of America nor any agency, department or other instrumentality thereof, including GNMA, and Fannie Mae, is obligated to pay the principal or Redemption Price of, or interest on, the Series 2022B Bonds. Neither the faith and credit nor the taxing power of the State or the United States of America is pledged, given or loaned to such payment. The Department has no taxing power. GNMA and Fannie Mae guarantee only the payment of the principal of and interest on the GNMA Certificates and Fannie Mae Certificates, respectively, when due and do not guarantee the payment of the Series 2022B Bonds or any other obligations issued by the Department
MBS Guarantee	All mortgage loans in the RMRB Indenture have been pooled into MBS guaranteed by Ginnie Mae or Fannie Mae

# **Conclusion and Financing Schedule**

	<ul> <li>The Bonds are the Department's 5<sup>th</sup></li> </ul>							
Program Highlights	<ul> <li>The Bonds have ratings of Aaa and AA+ by Moody's and S&amp;P, respectively</li> <li>All mortgage loans in the RMRB Indenture have been pooled into MBS guaranteed by Ginnie Mae or Fannie Mae</li> </ul>							
Anticipated Financing Schedule*	<ul> <li>POS Posting: Tuesday, September 6, 2022</li> <li>Retail Order Period: Tuesday, September 13, 2022</li> <li>Institutional Pricing Date: Wednesday, September 14, 2022</li> <li>Closing Date: Wednesday, October 19, 2022</li> </ul>							
TDHCA Contact Information	Scott Fletcher  Director of Bond Finance (512) 936-9268 scott.fletcher@tdhca.state.tx.us	S	Heather Hodnett  Manager of Single Family Finance (512) 475-1899 heather.hodnett@tdhca.state.tx.us					
Financial Advisor Contact Information	<b>Gary Machak</b> <i>Managing Director</i> (469) 676-5348 machakg@stifel.com		Barton Withrow  Director (469) 676-5345  withrowb@stifel.com					
Senior Manager (Jefferies) Contact Information	Robert Foggio Senior Vice President (973) 747-7656 rfoggio@jefferies.com	Alan Jaffe Managing Director (917) 715-8144 ajaffe@jefferies.com	Sammi Chhea Senior Vice President (347) 495-1111 schhea@jefferies.com					

<sup>\*</sup>Preliminary subject to change



29

30

3.52%

3.53%

0.00% 0.13%

0.00% 0.13% 1.80%



SIFMA/LIBOR

64.25%

66.50%

69.50%

72.38%

75.25%

76.82%

78.13%

79.29%

80.21%

80.88%

81.66%

82.50%

83.08%

83.67%

84.25%

84.64%

85.04%

85.44%

85.84%

86.25%

86.64%

87.03%

87.43%

87.83%

88.24%

88.61%

88.98%

89.36%

89.74%

90.13%

	J	efferies	' AAA Sca	ale			UST			SIFMA	Swaps			LIBOI	R Swaps		Jefferies' AAA Scale/UST
Yr.	Rate	Δ1 Day	Δ1 Week	Δ1 Year	Ra	e Δ10	ay Δ1 Wee	k Δ1 Year	Rate	Δ1 Day	Δ1 Week	Δ1 Year	Rat	e Δ1 Day	Δ1 Week	Δ1 Year	Ratio
1	2.23%	0.00%	0.07%	2.15%	3.6	3% 0.02	% 0.15%	3.57%	2.58%	0.00%	0.07%	2.50%	4.02	% 0.00%	0.11%	3.86%	61.42%
2	2.30%	0.00%	0.08%	2.21%	3.5	7% 0.01	% 0.08%	3.36%	2.60%	0.00%	0.04%	2.42%	3.91	% 0.00%	0.07%	3.60%	64.35%
3	2.30%	0.00%	0.08%	2.12%	3.6	0.01	% 0.10%	3.17%	2.58%	0.00%	0.04%	2.25%	3.72	% 0.01%	0.06%	3.16%	63.68%
4	2.36%	0.00%	0.08%	2.09%	3.5	3% 0.01	% 0.10%	2.91%	2.60%	0.01%	0.05%	2.11%	3.59	% 0.01%	0.07%	2.84%	66.83%
5	2.42%	0.00%	0.10%	2.00%	3.4	0.01	% 0.10%	2.65%	2.64%	0.01%	0.06%	2.02%	3.51	% 0.01%	0.08%	2.61%	70.12%
6	2.53%	0.00%	0.11%	1.92%	3.4	1% 0.02	% 0.11%	2.48%	2.67%	0.02%	0.08%	1.94%	3.47	% 0.02%	0.10%	2.44%	73.53%
7	2.64%	0.00%	0.12%	1.82%	3.4	0.03	% 0.12%	2.32%	2.69%	0.02%	0.09%	1.87%	3.45	% 0.03%	0.12%	2.31%	76.95%
8	2.74%	0.00%	0.12%	1.76%	3.4	0.03	% 0.14%	2.23%	2.72%	0.02%	0.10%	1.82%	3.43	% 0.03%	0.13%	2.21%	80.41%
9	2.84%	0.00%	0.13%	1.76%	3.3	3% 0.04	% 0.15%	2.13%	2.75%	0.03%	0.11%	1.78%	3.42	% 0.03%	0.14%	2.13%	83.93%
10	2.93%	0.00%	0.13%	1.76%	3.3	0.04	% 0.17%	2.03%	2.77%	0.03%	0.12%	1.74%	3.43	% 0.04%	0.15%	2.08%	87.20%
11	3.02%	0.00%	0.13%	1.77%	3.4	0.04	% 0.17%	2.02%	2.81%	0.03%	0.13%	1.72%	3.44	% 0.04%	0.15%	2.03%	88.84%
12	3.11%	0.00%	0.13%	1.79%	3.4	1% 0.04	% 0.17%	2.01%	2.84%	0.03%	0.13%	1.70%	3.44	% 0.04%	0.16%	2.00%	90.44%
13	3.17%	0.00%	0.13%	1.79%	3.4	0.05	% 0.17%	2.00%	2.86%	0.03%	0.13%	1.69%	3.45	% 0.04%	0.16%	1.97%	91.15%
14	3.23%	0.00%	0.13%	1.80%	3.5	2% 0.05	% 0.17%	1.99%	2.89%	0.03%	0.14%	1.68%	3.45	% 0.04%	0.16%	1.94%	91.83%
15	3.27%	0.00%	0.13%	1.79%	3.5	0.05	% 0.17%	1.97%	2.91%	0.04%	0.14%	1.67%	3.45	% 0.04%	0.16%	1.92%	91.94%
16	3.31%	0.00%	0.13%	1.80%	3.6	0.05	% 0.18%	1.96%	2.91%	0.04%	0.14%	1.65%	3.44	% 0.04%	0.16%	1.89%	92.05%
17	3.34%	0.00%	0.13%	1.80%	3.6	1% 0.05	% 0.18%	1.95%	2.92%	0.04%	0.14%	1.63%	3.43	% 0.04%	0.16%	1.86%	91.88%
18	3.37%	0.00%	0.13%	1.81%	3.6	7% 0.05	% 0.18%	1.94%	2.92%	0.04%	0.14%	1.62%	3.42	% 0.04%	0.17%	1.83%	91.72%
19	3.39%	0.00%	0.13%	1.81%	3.7	0.05	% 0.18%	1.93%	2.93%	0.04%	0.14%	1.60%	3.41	% 0.04%	0.17%	1.80%	91.28%
20	3.41%	0.00%	0.13%	1.81%	3.7	0.05	% 0.18%	1.92%	2.93%	0.04%	0.14%	1.58%	3.40	% 0.04%	0.17%	1.77%	90.86%
21	3.43%	0.00%	0.13%	1.81%	3.7	0.05	% 0.19%	1.89%	2.93%	0.04%	0.15%	1.57%	3.38	% 0.05%	0.17%	1.75%	91.98%
22	3.45%	0.00%	0.13%	1.81%	3.7	0.05	% 0.19%	1.86%	2.92%	0.04%	0.15%	1.55%	3.36	% 0.05%	0.17%	1.72%	93.11%
23	3.46%	0.00%	0.13%	1.80%	3.6	3% 0.05	% 0.19%	1.82%	2.92%	0.04%	0.15%	1.54%	3.34	% 0.05%	0.17%	1.70%	93.99%
24	3.47%	0.00%	0.13%	1.80%	3.6	0.05	% 0.20%	1.79%	2.91%	0.04%	0.15%	1.53%	3.31	% 0.05%	0.17%	1.67%	94.88%
25	3.48%	0.00%	0.13%	1.80%	3.6	3% 0.05	% 0.20%	1.76%	2.91%	0.04%	0.15%	1.51%	3.29	% 0.05%	0.17%	1.64%	95.78%
26	3.49%	0.00%	0.13%	1.80%	3.6	0.05	% 0.20%	1.73%	2.90%	0.05%	0.15%	1.50%	3.27	% 0.05%	0.17%	1.62%	96.69%
27	3.50%	0.00%	0.13%	1.80%	3.5	0.05	% 0.21%	1.70%	2.89%	0.05%	0.16%	1.48%	3.25	% 0.05%	0.17%	1.60%	97.61%
28	3.51%	0.00%	0.13%	1.80%	3.5	0.06	% 0.21%	1.67%	2.89%	0.05%	0.16%	1.47%	3.23	% 0.05%	0.18%	1.58%	98.55%
	2 = 200/	0 000/	0 (00)	4 000/													

Key Rates							
	Today	Δ1 Day	Δ1 Week	Δ1 Year			
SIFMA*	1.39%	0.00%	-0.11%	1.37%			
1M LIBOR	2.77%	0.02%	0.22%	2.69%			
3M LIBOR	3.25%	0.01%	0.15%	3.13%			
Fed Fund	2.32%	0.00%	0.00%	2.25%			
Prime	5.50%	0.00%	0.00%	2.25%			
SOFR	2.28%	0.00%	-0.01%	2.23%			

1.80%

SIFMA/1M LIBOR RATIO							
	Today	Δ1 Day	Δ1 Week	Δ1 Year			
Spot	50.12%	-0.30%	-8.62%	26.24%			
6M Avg.	61.99%	-0.36%	-0.86%	0.96%			
2-Yr. Avg.	60.71%	-0.08%	0.26%	-14.07%			

2.88%

2.88%

0.05%

0.05%

0.16%

0.16% 1.44%

1.46%

Reinvestment Rates						
Years	UST	Agencies				
1	3.63%	3.55%				
2	3.57%	3.65%				
3	3.61%	3.56%				
4	3.53%	3.59%				
5	3.45%	3.63%				
7	3.43%	3.49%				
10	3.36%	3.65%				

3.21%

0.06%

3.19% 0.06% 0.18%

0.18%

1.30/0										
1.56%	99.49%									
1.54%	100.46%									
	110 1%									
Gener	ric GO (	Credit 9	preads*							
OCITO		or care s	predas							
Years	AA	Α	BBB							
10	22 bps	42 bps	89 bps							
20	35 bps	56 bps	95 bps							
30	36 bps 56 bps 95 bps									
*Source: Thomson Reuters										

3.54%

3.51%

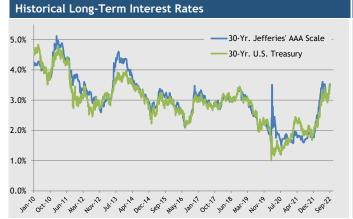
0.06%

0.06%

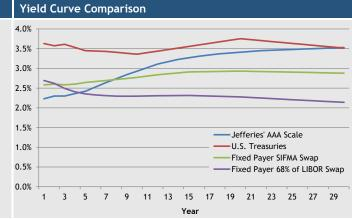
0.22%

0.22% 1.61%

1.64%







THIS MESSAGE CONTAINS INSUFFICIENT INFORMATION TO MAKE AN INVESTMENT DECISION.

<sup>\*</sup>Represents reset on September 07, 2022, effective from September 08, 2022 to September 14, 2022



	J	efferies'	AAA Sca	ale			US	ST			SIFMA	Swaps			LIBOR	Swaps		Jefferies' AAA Scale/UST	SIFMA/LIBOR
Yr.	Rate	Δ1 Day	Δ1 Week	Δ1 Year	Rat	Δ1	Day	Δ1 Week	Δ1 Year	Rate	Δ1 Day	Δ1 Week	Δ1 Year	Rate	Δ1 Day	Δ1 Week	Δ1 Year	Ratio	Ratio
1	2.28%	0.05%	0.08%	2.20%	3.84	6 0.	21%	0.37%	3.77%	2.71%	0.13%	0.18%	2.62%	4.22%	0.20%	0.28%	4.06%	59.38%	64.25%
2	2.35%	0.05%	0.08%	2.26%	3.76	6 0.	18%	0.26%	3.54%	2.73%	0.12%	0.16%	2.55%	4.10%	0.19%	0.23%	3.79%	62.53%	66.50%
3	2.36%	0.06%	0.09%	2.18%	3.76	6 0.	15%	0.22%	3.32%	2.70%	0.12%	0.14%	2.36%	3.89%	0.17%	0.20%	3.33%	62.75%	69.50%
4	2.42%	0.06%	0.09%	2.15%	3.67	6 0.	14%	0.20%	3.05%	2.70%	0.10%	0.13%	2.22%	3.73%	0.14%	0.18%	2.99%	65.93%	72.38%
5	2.48%	0.06%	0.11%	2.06%	3.58	6 0.	13%	0.18%	2.77%	2.73%	0.09%	0.12%	2.11%	3.63%	0.12%	0.16%	2.73%	69.27%	75.25%
6	2.59%	0.06%	0.11%	1.98%	3.55	6 0.	11%	0.17%	2.59%	2.74%	0.08%	0.11%	2.02%	3.57%	0.10%	0.15%	2.54%	72.98%	76.83%
7	2.70%	0.06%	0.11%	1.88%	3.52	6 0.	09%	0.15%	2.41%	2.75%	0.06%	0.11%	1.93%	3.53%	0.08%	0.14%	2.39%	76.75%	78.13%
8	2.80%	0.06%	0.11%	1.82%	3.48	6 0.	07%	0.15%	2.30%	2.77%	0.05%	0.11%	1.88%	3.50%	0.07%	0.14%	2.27%	80.42%	79.31%
9	2.90%	0.06%	0.11%	1.82%	3.45	6 0.	06%	0.15%	2.19%	2.79%	0.04%	0.10%	1.82%	3.48%	0.05%	0.13%	2.19%	84.17%	80.24%
10	2.99%	0.06%	0.11%	1.82%	3.41	6 0.	05%	0.15%	2.08%	2.81%	0.04%	0.10%	1.77%	3.47%	0.04%	0.12%	2.12%	87.71%	80.88%
11	3.08%	0.06%	0.11%	1.83%	3.44	6 0.	04%	0.15%	2.06%	2.84%	0.03%	0.10%	1.75%	3.48%	0.04%	0.12%	2.07%	89.46%	81.49%
12	3.17%	0.06%	0.11%	1.85%	3.48	6 0.	04%	0.14%	2.05%	2.86%	0.02%	0.10%	1.73%	3.47%	0.03%	0.12%	2.02%	91.19%	82.50%
13	3.24%	0.07%	0.12%	1.86%	3.51	6 0.	03%	0.14%	2.03%	2.88%	0.02%	0.09%	1.71%	3.47%	0.02%	0.11%	1.99%	92.31%	83.08%
14	3.29%	0.06%	0.11%	1.86%	3.54	6 0.	03%	0.13%	2.01%	2.90%	0.01%	0.09%	1.69%	3.47%	0.02%	0.11%	1.96%	92.84%	83.67%
15	3.33%	0.06%	0.11%	1.85%	3.58	6 0.	02%	0.13%	2.00%	2.92%	0.01%	0.09%	1.68%	3.46%	0.01%	0.11%	1.93%	93.08%	84.25%
16	3.37%	0.06%	0.11%	1.86%	3.61	6 0.	02%	0.12%	1.98%	2.92%	0.01%	0.09%	1.66%	3.45%	0.01%	0.10%	1.89%	93.32%	84.64%
17	3.40%	0.06%	0.11%	1.86%	3.64	6 0.	01%	0.12%	1.96%	2.92%	0.00%	0.09%	1.64%	3.44%	0.00%	0.10%	1.86%	93.28%	85.04%
18	3.43%	0.06%	0.11%	1.87%	3.68	6 0.	00%	0.11%	1.94%	2.92%	0.00%	0.08%	1.62%	3.42%	0.00%	0.10%	1.83%	93.24%	85.44%
19	3.45%	0.06%	0.11%	1.87%	3.71	6 0.	00%	0.11%	1.93%	2.92%	0.00%	0.08%	1.60%	3.41%	0.00%	0.10%	1.80%	92.93%	85.84%
20	3.47%	0.06%	0.11%	1.87%	3.75	6 -0.	01%	0.11%	1.91%	2.93%	-0.01%	0.08%	1.58%	3.39%	-0.01%	0.09%	1.77%	92.63%	86.25%
21	3.49%	0.06%	0.11%	1.87%	3.72	6 -0.	01%	0.11%	1.88%	2.92%	-0.01%	0.08%	1.56%	3.37%	-0.01%	0.09%	1.74%	93.81%	86.64%
22	3.51%	0.06%	0.11%	1.87%	3.69	6 -0.	01%	0.11%	1.84%	2.91%	-0.01%	0.08%	1.55%	3.35%	-0.01%	0.09%	1.71%	95.00%	87.04%
23	3.52%	0.06%	0.11%	1.86%	3.67	6 -0.	01%	0.11%	1.81%	2.91%	-0.01%	0.08%	1.53%	3.32%	-0.01%	0.09%	1.69%	95.94%	87.44%
24	3.53%	0.06%	0.11%	1.86%	3.64	6 -0.	01%	0.11%	1.78%	2.90%	-0.01%	0.08%	1.52%	3.30%	-0.01%	0.09%	1.66%	96.89%	87.85%
25	3.54%	0.06%	0.11%	1.86%	3.62	6 -0.	02%	0.12%	1.75%	2.89%	-0.01%	0.08%	1.50%	3.28%	-0.01%	0.09%	1.63%	97.86%	88.27%
26	3.55%	0.06%	0.11%	1.86%	3.59	6 -0.	02%	0.12%	1.71%	2.89%	-0.01%	0.08%	1.48%	3.26%	-0.02%	0.09%	1.61%	98.84%	88.63%
27	3.56%	0.06%	0.11%	1.86%	3.57	6 -0.	02%	0.12%	1.68%	2.88%	-0.01%	0.09%	1.47%	3.24%	-0.02%	0.09%	1.59%	99.83%	89.00%
28	3.57%	0.06%	0.11%	1.86%	3.54	6 -0.	02%	0.12%	1.65%	2.87%	-0.02%	0.09%	1.45%	3.22%	-0.02%	0.10%	1.57%	100.84%	89.37%
29	3.58%	0.06%	0.11%	1.86%	3.51	6 -0.	02%	0.12%	1.62%	2.87%	-0.02%	0.09%	1.44%	3.19%	-0.02%	0.10%	1.54%	101.86%	89.74%
30	3.59%	0.06%	0.11%	1.86%	3.49	6 -0.	03%	0.13%	1.58%	2.86%	-0.02%	0.09%	1.42%	3.17%	-0.02%	0.10%	1.52%	102.89%	90.13%

Key Rates										
Today Δ1 Day Δ1 Week Δ1 Year										
SIFMA*	1.39%	0.00%	-0.11%	1.37%						
1M LIBOR	2.78%	0.01%	0.15%	2.70%						
3M LIBOR	3.27%	0.02%	0.13%	3.15%						
Fed Fund	2.32%	0.00%	0.00%	2.25%						
Prime	5.50%	0.00%	0.00%	2.25%						
SOFR	2 28%	0.00%	-0.01%	2 23%						

\*Represents reset on September 07, 2022, effective from September 08, 2022 to September 14, 2022

SIFMA/1M LIBOR RATIO										
	Today	Δ1 Day	Δ1 Week	Δ1 Year						
Spot	49.94%	-0.19%	-7.02%	26.06%						
6M Avg.	61.55%	-0.35%	-0.84%	1.16%						
2-Yr. Avg.	60.10%	-0.08%	0.26%	-14.56%						

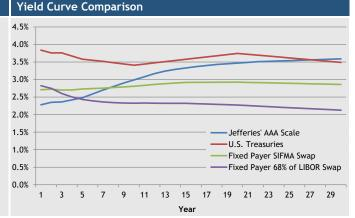
Reinvestment Rates								
Years	UST	Agencies						
1	3.84%	3.74%						
2	3.76%	3.86%						
3	3.76%	3.73%						
4	3.67%	3.76%						
5	3.58%	3.78%						
7	3.52%	3.61%						
10	3.41%	3.71%						

Generic GO Credit Spreads*									
Years	AA	Α	BBB						
10	22 bps	42 bps	89 bps						
20	35 bps	56 bps	95 bps						
30	36 bps	56 bps	95 bps						

\*Source: Thomson Reuters







THIS MESSAGE CONTAINS INSUFFICIENT INFORMATION TO MAKE AN INVESTMENT DECISION.

Jefferies' Municipal Securities Group is providing this providing this informational purposes only. It reflects data as of the date and time identified above, and we do not undertake any obligation to update it. The data underlying the information has been obtained from public sources believed to be reliable, but we do not guarantee its accuracy. This material is not a research product of Jefferies' Municipal

Securities Group and its should not be regarded as research or a research report. This is not a solicitation of any transaction. Jefferies' Municipal Securities Group and its affiliates may trade or make markets as principal or otherwise in financial instruments referred to herein. Jefferies' AAA scale is reflective of a AAA State GO and assumes a 5% coupon and 10-year par call.

30

3.60%



90.13%

	Je	efferies'	AAA Sc	ale			U	ST		SIFMA Swaps				LIBO	R Swaps		Jefferies' AAA Scale/UST	SIFMA/LIBO		
Yr.	Rate	Δ1 Day	Δ1 Week	Δ1 Year	Ra	te	Δ1 Day	Δ1 Week	Δ1 Year		Rate	Δ1 Day	Δ1 Week	Δ1 Year	Rate	Δ1 Day	Δ1 Week	Δ1 Year	Ratio	Ratio
1	2.29%	0.01%	0.09%	2.21%	3.	1%	0.07%	0.49%	3.84%		2.78%	0.08%	0.31%	2.70%	4.33%	0.12%	0.48%	4.18%	58.62%	64.25%
2	2.36%	0.01%	0.09%	2.27%	3.1	9%	0.03%	0.40%	3.58%		2.80%	0.07%	0.29%	2.62%	4.20%	0.10%	0.44%	3.89%	62.27%	66.50%
3	2.37%	0.01%	0.10%	2.19%	3.1	9%	0.03%	0.36%	3.36%		2.76%	0.05%	0.27%	2.42%	3.96%	0.08%	0.39%	3.42%	62.48%	69.50%
4	2.43%	0.01%	0.10%	2.17%	3.1	'0%	0.03%	0.34%	3.09%		2.74%	0.04%	0.25%	2.26%	3.79%	0.06%	0.34%	3.05%	65.70%	72.38%
5	2.49%	0.01%	0.12%	2.08%	3.	0%	0.02%	0.31%	2.82%		2.76%	0.03%	0.23%	2.16%	3.67%	0.04%	0.30%	2.79%	69.09%	75.25%
6	2.60%	0.01%	0.12%	2.00%	3.	7%	0.02%	0.28%	2.64%		2.77%	0.03%	0.21%	2.06%	3.60%	0.03%	0.27%	2.59%	72.88%	76.84%
7	2.71%	0.01%	0.12%	1.90%	3.	3%	0.01%	0.26%	2.46%		2.77%	0.02%	0.19%	1.97%	3.55%	0.02%	0.25%	2.44%	76.75%	78.13%
8	2.81%	0.01%	0.12%	1.84%	3.4	9%	0.01%	0.24%	2.34%		2.79%	0.01%	0.18%	1.91%	3.51%	0.02%	0.23%	2.32%	80.54%	79.34%
9	2.91%	0.01%	0.12%	1.84%	3	5%	0.00%	0.23%	2.23%		2.80%	0.01%	0.17%	1.86%	3.49%	0.01%	0.21%	2.23%	84.42%	80.23%
10	3.00%	0.01%	0.12%	1.84%	3	1%	0.00%	0.21%	2.12%		2.81%	0.01%	0.15%	1.81%	3.48%	0.01%	0.19%	2.17%	88.11%	80.88%
11	3.09%	0.01%	0.12%	1.85%	3	4%	-0.01%	0.20%	2.10%		2.84%	0.00%	0.15%	1.78%	3.48%	0.00%	0.17%	2.11%	89.90%	81.66%
12	3.18%	0.01%	0.12%	1.87%	3	7%	-0.01%	0.19%	2.08%		2.86%	0.00%	0.14%	1.76%	3.47%	0.00%	0.17%	2.06%	91.65%	82.50%
13	3.25%	0.01%	0.13%	1.88%	3.	0%	-0.01%	0.18%	2.07%		2.88%	0.00%	0.13%	1.74%	3.47%	0.00%	0.16%	2.03%	92.81%	83.08%
14	3.30%	0.01%	0.12%	1.88%	3.	3%	-0.01%	0.17%	2.05%		2.90%	0.00%	0.13%	1.72%	3.46%	0.00%	0.15%	1.99%	93.37%	83.67%
15	3.34%	0.01%	0.12%	1.87%	3.	7%	-0.01%	0.16%	2.03%		2.91%	-0.01%	0.12%	1.70%	3.46%	-0.01%	0.15%	1.96%	93.65%	84.25%
16	3.38%	0.01%	0.12%	1.88%	3.	0%	-0.01%	0.15%	2.01%		2.91%	-0.01%	0.12%	1.68%	3.44%	-0.01%	0.14%	1.92%	93.92%	84.64%
17	3.41%	0.01%	0.12%	1.88%	3.	3%	-0.01%	0.14%	1.99%		2.91%	-0.01%	0.12%	1.66%	3.43%	-0.01%	0.14%	1.89%	93.91%	85.04%
18	3.44%	0.01%	0.12%	1.89%	3.	6%	-0.02%	0.13%	1.98%		2.91%	-0.01%	0.11%	1.63%	3.41%	-0.01%	0.13%	1.86%	93.90%	85.44%
19	3.46%	0.01%	0.12%	1.89%	3.	'0%	-0.02%	0.12%	1.96%		2.91%	-0.01%	0.11%	1.61%	3.39%	-0.01%	0.13%	1.83%	93.62%	85.84%
20	3.48%	0.01%	0.12%	1.89%	3.	'3%	-0.02%	0.11%	1.94%		2.91%	-0.01%	0.10%	1.59%	3.38%	-0.01%	0.12%	1.79%	93.35%	86.25%
21	3.50%	0.01%	0.12%	1.89%	3.	'0%	-0.02%	0.11%	1.91%		2.91%	-0.01%	0.10%	1.58%	3.36%	-0.01%	0.12%	1.76%	94.57%	86.64%
22	3.52%	0.01%	0.12%	1.89%	3.	7%	-0.02%	0.11%	1.87%		2.90%	-0.01%	0.10%	1.56%	3.33%	-0.02%	0.12%	1.74%	95.80%	87.04%
23	3.53%	0.01%	0.12%	1.88%	3.	5%	-0.02%	0.11%	1.84%		2.89%	-0.01%	0.10%	1.54%	3.31%	-0.02%	0.12%	1.71%	96.78%	87.45%
24	3.54%	0.01%	0.12%	1.87%	3.	2%	-0.02%	0.11%	1.80%		2.89%	-0.01%	0.10%	1.53%	3.28%	-0.02%	0.11%	1.68%	97.78%	87.86%
25	3.55%	0.01%	0.12%	1.87%	3.	9%	-0.02%	0.11%	1.77%		2.88%	-0.01%	0.10%	1.51%	3.26%	-0.02%	0.11%	1.65%	98.79%	88.28%
26	3.56%	0.01%	0.12%	1.87%	3.	7%	-0.03%	0.11%	1.74%		2.87%	-0.02%	0.10%	1.50%	3.24%	-0.02%	0.11%	1.63%	99.81%	88.64%
27	3.57%	0.01%	0.12%	1.87%	3.	4%	-0.03%	0.11%	1.70%		2.86%	-0.02%	0.10%	1.48%	3.22%	-0.02%	0.11%	1.61%	100.86%	89.00%
28	3.58%	0.01%	0.12%	1.87%	3.	1%	-0.03%	0.11%	1.67%		2.86%	-0.02%	0.10%	1.46%	3.20%	-0.02%	0.11%	1.58%	101.91%	89.37%
29	3.59%	0.01%	0.12%	1.87%	3.4	9%	-0.03%	0.11%	1.63%		2.85%	-0.02%	0.10%	1.45%	3.17%	-0.02%	0.11%	1.56%	102.99%	89.75%

Key Rates									
	Today	Δ1 Day	Δ1 Week	Δ1 Year					
SIFMA*	1.44%	0.05%	-0.06%	1.42%					
1M LIBOR	2.82%	0.03%	0.16%	2.73%					
3M LIBOR	3.29%	0.02%	0.13%	3.17%					
Fed Fund	2.32%	0.00%	0.00%	2.25%					
Prime	5.50%	0.00%	0.00%	2.25%					
SOFR	2.28%	0.00%	-0.01%	2.23%					

3.46% -0.03% 0.11% 1.60%

\*Represents reset on September 14, 2022, effective from September 15, 2022 to September 21, 2022

SIFMA/1M LIBOR RATIO										
	Today	Δ1 Day	Δ1 Week	Δ1 Year						
Spot	51.11%	1.17%	-5.38%	27.47%						
6M Avg.	62.44%	-0.36%	-0.88%	0.26%						
2-Yr. Avg.	61.86%	-0.08%	0.27%	-13.40%						

2.84% -0.02% 0.10% 1.43%

Reinvestment Rates									
Years	UST	Agencies							
1	3.91%	3.80%							
2	3.79%	3.91%							
3	3.79%	3.78%							
4	3.70%	3.80%							
5	3.60%	3.81%							
7	3.53%	3.64%							
10	3.41%	3.70%							

3.15% -0.02% 0.11% 1.54%

Generic GO Credit Spreads*									
Years	AA	Α	BBB						
10	22 bps	42 bps	89 bps						
20	35 bps	56 bps	95 bps						
30	36 bps	56 bps	95 bps						

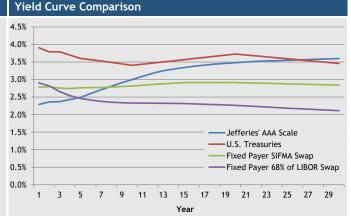
104.08%

\*Source: Thomson Reuters



0.01% 0.12% 1.87%

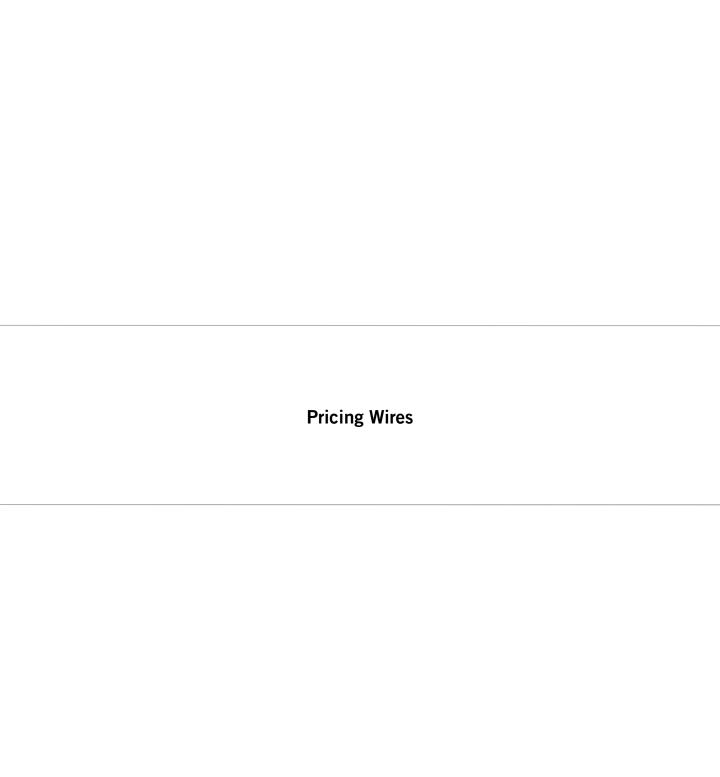




THIS MESSAGE CONTAINS INSUFFICIENT INFORMATION TO MAKE AN INVESTMENT DECISION.

Jefferies' Municipal Securities Group is providing this providing this informational purposes only. It reflects data as of the date and time identified above, and we do not undertake any obligation to update it. The data underlying the information has been obtained from public sources believed to be reliable, but we do not guarantee its accuracy. This material is not a research product of Jefferies' Municipal

Securities Group and its should not be regarded as research or a research report. This is not a solicitation of any transaction. Jefferies' Municipal Securities Group and its affiliates may trade or make markets as principal or otherwise in financial instruments referred to herein. Jefferies' AAA scale is reflective of a AAA State GO and assumes a 5% coupon and 10-year par call.



RE: \$ 150,000,000\*

Texas Department of Housing and Community Affairs

Residential Mortgage Revenue Bonds Series 2022 B (Non-AMT) (Social Bonds)

POS URL: https://www.munios.com/munios-notice.aspx?i=UCN7StXxKyN4

PLEASE USE THE FOLLOWING FOR PRE MARKETING PURPOSES.

TRANSACTION SCHEDULE IS AS FOLLOWS:

PREMARKETING: MONDAY, SEPTEMBER 12, 2022

RETAIL ORDER PERIOD: TUESDAY, SEPTEMBER 13, 2022

INSTITUTIONAL PRICING: WEDNESDAY, SEPTEMBER 14, 2022

MOODY'S: Aaa (Stable) S&P: AA+ (Stable)

FITCH: KROLL:

DATED:10/19/2022 FIRST COUPON:01/01/2023

DUE: 01/01 & 07/01

			ADD'L TAKEDOWN	
MATURITY	AMOUNT*	COUPON	PRICE ( Pts )	SPREAD
01/01/2024	420M	2.55%	100.00	+ 25
07/01/2024	620M	2.60%	100.00	+ 30
01/01/2025	630M	2.70%	100.00	+ 38
07/01/2025	645M	2.75%	100.00	+ 43
01/01/2026	660M	2.85%	100.00	+ 51
07/01/2026	670M	2.90%	100.00	+ 56
01/01/2027	690M	3.05%	100.00	+ 65
07/01/2027	695M	5.50%	3.00	+ 60
		(Approx. \$	Price 110.878)	
01/01/2028	720M	5.50%	3.10	+ 65
		(Approx. \$	Price 111.439)	
07/01/2028	740M	5.50%	3.15	+ 69
		(Approx. \$	Price 112.168)	
01/01/2029	760M	5.50%	3.25	+ 74
		(Approx. \$	Price 112.537)	
07/01/2029	780M	5.50%	3.30	+ 78
		(Approx. \$	Price 113.122)	
01/01/2030	805M	5.50%	3.35	+ 80
		(Approx. \$	Price 113.648)	
07/01/2030	825M	5.50%	3.40	+ 82
		(Approx. \$	Price 114.116)	
01/01/2031	850M	5.50%	3.50	+ 84
		(Approx. \$	Price 114.144)	

07/01/2031	875M	5.50%	3.55	+	86			
	()	Approx. \$	Price 11	4.480)				
01/01/2032	895M	5.50%	3.65	+	92			
	()	Approx. \$	Price 11	4.341)				
07/01/2032	925M	3.95%	100.00	+	121			
01/01/2033	945M	4.00%	100.00	+	118			
07/01/2033	970M	4.05%	100.00	+	120			
01/01/2034	995M	4.15%	100.00	+	119			
07/01/2034	1,015M	4.15%	100.00	+	118			
07/01/2037	6,650M	4.30%	100.00	+	118			
07/01/2042	13,600M	4.60%	100.00	+	127			
07/01/2047	17,575M	4.875%	4.70	+	124			
	(Ap	prox. \$ P	rice PTC	01/01/2032	101.288	Approx.	YTM 4	1.785)
07/01/2052	22,820M	5.00%	4.80	+	130			
	(Ap	prox. \$ P	rice PTC	01/01/2032	101.466	Approx.	YTM 4	1.905)
01/01/2053	72 <b>,</b> 225M	5.75%	109.613	+	140			
		(Approx.	Yield 3.	880)				
(PAC)								
(Avg. Life:	6.00 years	over a r	ange of 1	00.00 to 40	00.00% of	F PSA exp	perier	nce)
* \ D D D \ \ \ \ \ \ \ \ \ \ \ \ \ \ \	AMEDACE ITEE	האייני 10	/07/2028					

<sup>\*</sup>APPROXIMATE AVERAGE LIFE DATE: 10/07/2028

\_\_\_\_\_

CALL FEATURES: Optional call in 01/01/2032 @ 100.00

-----

EXCEPT: The PAC Term bonds are subject to redemption prior to maturity, in whole or in part at any time and from time to time, on and after January 1, 2032, at the option of the Department, at the redemption prices set forth below (expressed as a percentage of the principal amount to be redeemed):

Redemption Date	Redemption Price
January 1, 2032	<u> </u>
July 1, 2032	%
January 1, 2033	%
July 1, 2033	<u></u> %
January 1, 2034 and thereafter	100%

The Series 2022 B bonds are subject to special redemption from mortgage loan principal payments, unexpended proceeds, excess revenues and mandatory sinking fund redemption as more fully described in the Preliminary Official Statement beginning on page 6.

The Series 2022 B premium serial bonds are not subject to special redemption from mortgage loan principal payments, excess revenues or mandatory sinking fund redemption as described in the Preliminary Official Statement on pages 6 to 15.

### TABLE OF PROJECTED WEIGHTED AVERAGE LIFE DATA AT VARIOUS PREPAYMENT SPEEDS

SIFM	I	Term	Term	Premium Term	Premium Term	Premium Pi Due 1/1,	
Prepa Model	ayment L	2037	2042	2047	2052	Opt Call NOT Exercised	Opt Call Exercised
0%	Avg Life Avg Mty Date 1st Redemption Last Redemption		01/01/2038	01/01/2043	27.4 03/16/2050 01/01/2048 11/01/2051	18.1 11/11/2040 03/01/2023 03/01/2051	8.6 05/02/2031 03/01/2023 01/01/2032
50%	Avg Life Avg Mty Date 1st Redemption Last Redemption	07/01/2035			24.5 04/10/2047 03/01/2042 01/01/2050	9.3 02/09/2032 03/01/2023 03/01/2042	7.1 11/21/2029 03/01/2023 01/01/2032
75%	Avg Life Avg Mty Date 1st Redemption Last Redemption	07/01/2035	17.2 01/12/2040 07/01/2037 07/01/2042		21.5 04/14/2044 07/01/2037 10/01/2048	7.2 01/10/2030 03/01/2023 07/01/2037	6.4 03/17/2029 03/01/2023 01/01/2032
100%	Avg Life Avg Mty Date 1st Redemption Last Redemption	01/01/2032	16.4 03/15/2039 04/01/2035 07/01/2042	04/01/2035	19.0 09/29/2041 04/01/2035 08/01/2047	6.1 11/23/2028 03/01/2023 08/01/2036	5.8 07/27/2028 03/01/2023 01/01/2032
125%	Avg Life Avg Mty Date 1st Redemption Last Redemption		08/01/2029	16.8 07/22/2039 08/01/2029 12/01/2046	08/01/2029	6.0 10/07/2028 03/01/2023 08/01/2036	5.7 06/11/2028 03/01/2023 01/01/2032
150%	Avg Life Avg Mty Date 1st Redemption Last Redemption	04/01/2023	13.6 06/06/2036 04/01/2026 07/01/2042	04/01/2026	14.7 06/29/2037 04/01/2026 02/01/2046	6.0 10/07/2028 03/01/2023 08/01/2036	5.7 06/11/2028 03/01/2023 01/01/2032
175%	Avg Life Avg Mty Date 1st Redemption Last Redemption	2.0 10/20/2024 04/01/2023 08/01/2025	08/01/2025	12.8 07/24/2035 08/01/2025 05/01/2045	08/01/2025	6.0 10/07/2028 03/01/2023 08/01/2036	5.7 06/11/2028 03/01/2023 01/01/2032
200%	Avg Life Avg Mty Date 1st Redemption Last Redemption	1.8 08/01/2024 03/01/2023 04/01/2025	04/01/2025	11.3 01/13/2034 04/01/2025 09/01/2044	04/01/2025	6.0 10/07/2028 03/01/2023 08/01/2036	5.7 06/11/2028 03/01/2023 01/01/2032
300%	Avg Life Avg Mty Date 1st Redemption Last Redemption	1.4 03/06/2024 03/01/2023 09/01/2024	09/01/2024	6.9 09/20/2029 09/01/2024 09/01/2042	09/01/2024	6.0 10/07/2028 03/01/2023 08/01/2036	5.7 06/11/2028 03/01/2023 01/01/2032
400%	Avg Life Avg Mty Date	1.2 01/05/2024	4.3 02/02/2027	4.3 02/05/2027	4.3 01/28/2027	6.0 10/15/2028	5.7 06/11/2028

	1st Red	lemption	03/01/2023	06/01/2024	06/01/2024	06/01/2024	03/01/2023	03/01/2023
		=	05/01/2024			06/01/2041	11/01/2036	01/01/2032
500%	Avg Lif		1.1	4.6	4.6	4.6	4.3	4.2
	, ,	Date	11/29/2023			05/04/2027	01/23/2027	12/11/2026
		=	03/01/2023			04/01/2024	03/01/2023	03/01/2023
	Last Re	edemption	04/01/2024	02/01/2038	02/01/2038	02/01/2038	12/01/2036	01/01/2032
Sin	king Fur	nd Schedul	le					
2037	Term Bo	ond						
01/0	1/2035	1,040M						
07/0	1/2035	1,065M						
01/0	1/2036	1,095M						
07/0	1/2036	1,120M						
01/0	1/2037	1,150M						
07/0	1/2037	1,180M						
Sin	king Fur	nd Schedul	le					
2042	Term Bo	ond						
	1/2038	1,210M						
	1/2038	1,240M						
	1/2039	1,275M						
	1/2039	1,305M						
	1/2040	1,340M						
	1/2040	1,370M						
	1/2041	1,410M						
	1/2041	1,445M						
	1/2042	1,480M						
07/0	1/2042	1,525M						
Sin	king Fur	nd Schedu	le					
2047	Term Bo	ond						
01/0	1/2043	1,560M						
	1/2043	1,605M						
01/0	1/2044	1,640M						
	1/2044	1,685M						
	1/2045	1,730M						
	1/2045	1,775M						
	1/2046	1,820M						
	1/2046	1,870M						
	1/2047	1,920M						
	1/2047	1,970M						
Sin	king Fur	nd Schedul	le					

2052 Term Bond

01/01/2048 2,025M 07/01/2048 2,075M

01/01/2049	2,130M
07/01/2049	2,190M
01/01/2050	2,245M
07/01/2050	2,305M
01/01/2051	2,365M
07/01/2051	2,430M
01/01/2052	2,495M
07/01/2052	2,560M

### Sinking Fund Schedule

## 2053 Term Bond

2033 16111	БОПО
01/01/2024	4 355M
07/01/2024	
01/01/2025	
07/01/2025	
01/01/2026	
07/01/2026	
01/01/2027	
07/01/2027	
01/01/2028	
07/01/2028	
01/01/2029	
07/01/2029	
01/01/2030	
07/01/2030	
01/01/2031	
07/01/2031	
01/01/2032	
07/01/2032	
01/01/2033	
07/01/2033	835M
01/01/2034	855M
07/01/2034	1 880M
01/01/2035	900M
07/01/2035	925M
01/01/2036	945M
07/01/2036	5 970M
01/01/2037	7 995M
07/01/2037	7 1,020M
01/01/2038	3 1,045M
07/01/2038	
01/01/2039	
07/01/2039	
01/01/2040	
07/01/2040	
01/01/2041	
07/01/2041	
01/01/2042	
07/01/2042	
01/01/2043	
07/01/2043	
01/01/2044	=
07/01/2044	
01/01/2045	=
07/01/2045	1,540M

```
01/01/2046 1,580M

07/01/2046 1,620M

01/01/2047 1,665M

07/01/2047 1,705M

01/01/2048 1,750M

07/01/2048 1,800M

01/01/2049 1,845M

07/01/2049 1,895M

01/01/2050 1,945M

07/01/2050 2,000M

01/01/2051 2,050M

07/01/2051 2,105M

01/01/2052 2,160M

07/01/2052 2,20M

01/01/2053 4,905M
```

#### \* - APPROXIMATE SUBJECT TO CHANGE

The compliance addendum MSRB Rule G-11 will apply.

Delivery is expected on Wednesday, October 19, 2022.

This issue is book entry only. This issue is clearing through DTC.

Jefferies LLC
Barclays Capital Inc.
RBC Capital Markets
Piper Sandler & Co
Morgan Stanley & Co. LLC
Ramirez & Co., Inc.

By: Jefferies LLC  $\,$  New York,  $\,$  NY  $\,$ 

RE: \$ 150,000,000\*

Texas Department of Housing and Community Affairs

Residential Mortgage Revenue Bonds Series 2022 B (Non-AMT) (Social Bonds)

POS URL: https://www.munios.com/munios-notice.aspx?i=UCN7StXxKyN4

WE HAVE A RELEASE FOR THE RETAIL ORDER PERIOD.

THE ORDER BOOK WILL BE OPEN UNTIL 4:00PM EASTERN.

THE INSTITUTIONAL ORDER PERIOD IS SCHEDULED FOR TOMORROW.

THE ISSUER RESERVES THE RIGHT TO ACCELERATE.

PLEASE NOTE: THE PAC BONDS WILL NOT BE OFFERED IN THE RETAIL ORDER PERIOD.

ADD'L

MOODY'S: Aaa (Stable) S&P: AA+ (Stable) FITCH: KROLL:

riich.

DATED:10/19/2022 FIRST COUPON:01/01/2023

DUE: 01/01 & 07/01

					ADD. L		
					TAKEDOWN		
MATURITY	AMOUNT*	COUPON		PRICE	(Pts)	SI	PREAD
01/01/2024	420M	2.55%		100.00	1/4	+	25
07/01/2024	620M	2.60%		100.00	1/4	+	30
01/01/2025	630M	2.70%		100.00	1/4	+	38
07/01/2025	645M	2.75%		100.00	3/8	+	43
01/01/2026	660M	2.85%		100.00	3/8	+	51
07/01/2026	670M	2.90%		100.00	1/2	+	56
01/01/2027	690M	3.05%		100.00	1/2	+	65
07/01/2027	695M	5.50%			1/2	+	60
		(Approx.	Ś				
01/01/2028	720M	5.50%			1/2	+	65
		(Approx.			,		
07/01/2028	740M	5.50%			1/2	+	69
01,01,2020	, 1011	(Approx.				·	0.5
01/01/2029	760M	5.50%	~	3.25	1/2	+	74
01/01/2025	7 0 0 1 1	(Approx.	Ś				, -
07/01/2029	780M	5.50%	Ÿ	3.30	5/8	_	78
07/01/2023	70011	(Approx.	¢		- , -	'	70
01/01/2030	805M	5.50%	Y	3.35	5/8	_	80
01/01/2030	00 JM	(Approx.	Ċ		- , -	Т	00
07/01/2030	825M	5.50%	Ÿ	3.40	5/8		82
07/01/2030	02JM	(Approx.	ċ		- , -	т	02
01/01/0001	850M	5.50%					84
01/01/2031	85UM				5/8	+	84
07/01/0001	0751	(Approx.			5/8		0.0
07/01/2031	875M	5.50%			- , -	+	86
01/01/0000	00514	(Approx.					0.0
01/01/2032	895M	5.50%			5/8	+	92
0= /04 /0000	0.0.5	(Approx.					
07/01/2032	925M			100.00	5/8		121
01/01/2033	945M	4.00%		100.00	5/8		118
07/01/2033	970M	4.05%		100.00	5/8		120
01/01/2034	995M	4.15%		100.00	5/8		119
07/01/2034	1,015M	4.15%		100.00	5/8	+	118
07/01/2037	6,650M	4.30%		100.00	5/8	+	118
07/01/2042	13,600M	4.60%		100.00	5/8	+	127
05/04/0045	40.505				_ / -		
07/01/2047	17 <b>,</b> 575M	4.875%		4.70	5/8	+	124

(Approx. \$ Price PTC 01/01/2032 101.288 Approx.

YTM 4.785)

07/01/2052 22,820M 5.00% 4.80 5/8 + 130 (Approx. \$ Price PTC 01/01/2032 101.466 Approx.

YTM 4.905)

01/01/2053 72,225M 5.75% 109.613 1/2 NO RETAIL + 140

(Approx. Yield 3.880)

(PAC)

(Avg. Life: 6.00 years over a range of 100.00 to 400.00% of PSA experience)

\*APPROXIMATE AVERAGE LIFE DATE: 10/07/2028

-----

CALL FEATURES: Optional call in 01/01/2032 @ 100.00

-----

EXCEPT: The PAC Term bonds are subject to redemption prior to maturity, in whole or in part at any time and from time to time, on and after January 1, 2032, at the option of the Department, at the redemption prices set forth below (expressed as a percentage of the principal amount to be redeemed):

Redemption Date Redemption Price

January 1, 2032

July 1, 2032

January 1, 2033

July 1, 2033

January 1, 2034 and thereafter

3008

The Series 2022 B bonds are subject to special redemption from mortgage loan principal payments, unexpended proceeds, excess revenues and mandatory sinking fund redemption as more fully described in the Preliminary Official Statement beginning on page 6.

The Series 2022 B premium serial bonds are not subject to special redemption from mortgage loan principal payments, excess revenues or mandatory sinking fund redemption as described in the Preliminary Official Statement on pages 6 to 15.

#### TABLE OF PROJECTED WEIGHTED AVERAGE LIFE DATA AT VARIOUS PREPAYMENT SPEEDS

				Premium	Premium	Premium P.	AC Term
SIFM	A	Term	Term	Term	Term	Due 1/1	/2053
Prepa	ayment	2037	2042	2047	2052	Opt Call NOT	Opt Call
Mode.	1					Exercised	Exercised
0%	Avg Life	13.7	17.6	22.6	27.4	18.1	8.6
	Avg Mty Date				03/16/2050	11/11/2040	05/02/2031
	1st Redemption		01/01/2038		01/01/2048	03/01/2023	03/01/2023
	Last Redemption				11/01/2051	03/01/2051	01/01/2032
		. , . ,	. , . , .	, , , ,	, . ,	, . ,	. , . ,
50%	Avg Life	13.7	17.6	22.2	24.5	9.3	7.1
	Avg Mty Date	07/10/2036	05/08/2040	12/17/2044	04/10/2047	02/09/2032	11/21/2029
	1st Redemption	07/01/2035	01/01/2038	03/01/2042	03/01/2042	03/01/2023	03/01/2023
	Last Redemption	07/01/2037	07/01/2042	07/01/2047	01/01/2050	03/01/2042	01/01/2032
75%	Avg Life	13.7	17.2	20.5	21.5	7.2	6.4
	Avg Mty Date	07/10/2036	01/12/2040	04/08/2043	04/14/2044	01/10/2030	03/17/2029
	1st Redemption	07/01/2035	07/01/2037	07/01/2037	07/01/2037	03/01/2023	03/01/2023
	Last Redemption	07/01/2037	07/01/2042	07/01/2047	10/01/2048	07/01/2037	01/01/2032
100%	Avg Life	11.1	16.4	18.6	19.0	6.1	5.8
	Avg Mty Date	12/03/2033	03/15/2039	05/11/2041	09/29/2041	11/23/2028	07/27/2028

	1st Redemption Last Redemption				04/01/2035 08/01/2047	03/01/2023 08/01/2036	03/01/2023 01/01/2032
125%	Avg Life Avg Mty Date 1st Redemption Last Redemption		08/01/2029	08/01/2029	16.9 09/20/2039 08/01/2029 12/01/2046	6.0 10/07/2028 03/01/2023 08/01/2036	5.7 06/11/2028 03/01/2023 01/01/2032
150%	Avg Life Avg Mty Date 1st Redemption Last Redemption	04/01/2023	13.6 06/06/2036 04/01/2026 07/01/2042	04/01/2026	14.7 06/29/2037 04/01/2026 02/01/2046	6.0 10/07/2028 03/01/2023 08/01/2036	5.7 06/11/2028 03/01/2023 01/01/2032
175%	Avg Life Avg Mty Date 1st Redemption Last Redemption	10/20/2024 04/01/2023	08/01/2025	12.8 07/24/2035 08/01/2025 05/01/2045	08/04/2035 08/01/2025	6.0 10/07/2028 03/01/2023 08/01/2036	5.7 06/11/2028 03/01/2023 01/01/2032
200%	Avg Life Avg Mty Date 1st Redemption Last Redemption	1.8 08/01/2024 03/01/2023 04/01/2025	04/01/2025	11.3 01/13/2034 04/01/2025 09/01/2044	12/24/2033 04/01/2025	6.0 10/07/2028 03/01/2023 08/01/2036	5.7 06/11/2028 03/01/2023 01/01/2032
300%	Avg Life Avg Mty Date 1st Redemption Last Redemption	1.4 03/06/2024 03/01/2023 09/01/2024	09/01/2024	6.9 09/20/2029 09/01/2024 09/01/2042	09/01/2024	6.0 10/07/2028 03/01/2023 08/01/2036	5.7 06/11/2028 03/01/2023 01/01/2032
400%	Avg Life Avg Mty Date 1st Redemption Last Redemption	1.2 01/05/2024 03/01/2023 05/01/2024	06/01/2024	4.3 02/05/2027 06/01/2024 07/01/2041	06/01/2024	6.0 10/15/2028 03/01/2023 11/01/2036	5.7 06/11/2028 03/01/2023 01/01/2032
500%	Avg Life Avg Mty Date 1st Redemption Last Redemption	1.1 11/29/2023 03/01/2023 04/01/2024	04/01/2024	4.6 05/08/2027 04/01/2024 02/01/2038	04/01/2024	4.3 01/23/2027 03/01/2023 12/01/2036	4.2 12/11/2026 03/01/2023 01/01/2032

Sinking Fund Schedule

2037 Term Bond

01/01/2035 1,040M 07/01/2035 1,065M 01/01/2036 1,095M 07/01/2036 1,120M 01/01/2037 1,150M 07/01/2037 1,180M

Sinking Fund Schedule

2042 Term Bond

01/01/2038 1,210M 07/01/2038 1,240M 01/01/2039 1,275M 07/01/2039 1,305M 01/01/2040 1,340M 07/01/2040 1,370M 01/01/2041 1,410M 07/01/2041 1,445M 01/01/2042 1,480M 07/01/2042 1,525M

Sinking Fund Schedule

2047 Term Bond

01/01/2043 1,560M

07/01/2043	1,605M
01/01/2044	1,640M
07/01/2044	1,685M
01/01/2045	1,730M
07/01/2045	1,775M
01/01/2046	1,820M
07/01/2046	1,870M
01/01/2047	1,920M
07/01/2047	1,970M

## Sinking Fund Schedule

#### 2052 Term Bond

01/01/2048	2,025M
07/01/2048	2,075M
01/01/2049	2,130M
07/01/2049	2,190M
01/01/2050	2,245M
07/01/2050	2,305M
01/01/2051	2,365M
07/01/2051	2,430M
01/01/2052	2,495M
07/01/2052	2,560M

## Sinking Fund Schedule

### 2053 Term Bond

01/01/2024	355M
07/01/2024	530M
01/01/2025	545M
07/01/2025	555M
01/01/2026	565M
07/01/2026	580M
01/01/2027	590M
07/01/2027	610M
01/01/2028	625M
07/01/2028	640M
01/01/2029	660M
07/01/2029	680M
01/01/2030	695M
07/01/2030	715M
01/01/2031	735M
07/01/2031	755M
01/01/2032	780M
07/01/2032	795M
01/01/2033	815M
07/01/2033	835M
01/01/2034	855M
07/01/2034	880M
01/01/2035	900M
07/01/2035	925M
01/01/2036	945M
07/01/2036	970M
01/01/2037	995M
07/01/2037	1,020M
01/01/2038	1,045M
07/01/2038	1,075M
01/01/2039	1,100M
07/01/2039	1,130M
01/01/2040	1,160M
07/01/2040	1,190M
01/01/2041	1,220M
07/01/2041	1,250M
01/01/2042	1,285M
07/01/2042	1,315M
01/01/2043	1,350M
07/01/2043	1,385M
01/01/2044	1,425M
07/01/2044	1,460M

01/01/2045	1,500M
07/01/2045	1,540M
01/01/2046	1,580M
07/01/2046	1,620M
01/01/2047	1,665M
07/01/2047	1,705M
01/01/2048	1,750M
07/01/2048	1,800M
01/01/2049	1,845M
07/01/2049	1,895M
01/01/2050	1,945M
07/01/2050	2,000M
01/01/2051	2,050M
07/01/2051	2,105M
01/01/2052	2,160M
07/01/2052	2,220M
01/01/2053	4,905M

#### \* - APPROXIMATE SUBJECT TO CHANGE

Order period until today 4:00 PM, Eastern, Tuesday, 09/13/22. Please use Electronic Order Entry to enter orders or call (212) 336-7151.

The managers reserve the right to terminate or extend the order period prior to or later than the above-mentioned time and date and to confirm bonds at their discretion.

PRIORITY OF ORDERS AS FOLLOWS:

- 1. Texas Retail
- 2. National Retail

A "RETAIL" ORDER IS DEFINED AS AN ORDER PLACED FOR THE ACCOUNT OF AN INDIVIDUAL, BANK TRUST, OR INVESTMENT ADVISOR ACTING ON BEHALF OF AN INDIVIDUAL, WITH A MAXIMUM OF \$500,000 PER ACCOUNT, OR AT THE DISCRETION OF THE ISSUER, SOME LARGER AMOUNT. RETAIL ORDERS DO NOT INCLUDE BANK PORTFOLIOS, INSURANCE COMPANIES, BOND FUNDS OR MUNICIPALITIES. ZIP CODES ARE REQUIRED WITH ALL RETAIL ORDERS.

The compliance addendum MSRB Rule G-11 will apply.

Delivery is expected on Wednesday, October 19, 2022.

This issue is book entry only. This issue is clearing through DTC.

Jefferies LLC Barclays Capital Inc. RBC Capital Markets Piper Sandler & Co Morgan Stanley & Co. LLC Ramirez & Co., Inc.

By: Jefferies LLC New York, NY

RE: \$ 150,000,000\*

Texas Department of Housing and Community Affairs

Residential Mortgage Revenue Bonds

Series 2022 B (Non-AMT) (Social Bonds)

POS URL: https://www.munios.com/munios-notice.aspx?i=UCN7StXxKyN4

WE HAVE A RELEASE. ORDERS WILL BE TAKEN UNTIL 12:00PM, EASTERN.

MOODY'S: Aaa (Stable) S&P: AA+ (Stable) KROLL:

FITCH:

DATED:10/19/2022 FIRST COUPON:01/01/2023

DUE: 01/01 & 07/01

				ADD'L TAKEDOWN	
MATURITY AND 01/01/2024 OFFERED AMOUNT:	420M				
07/01/2024 OFFERED AMOUNT:		2.70%	100.00	1/4	+ 32
01/01/2025 OFFERED AMOUNT:		2.80%	100.00	1/4	+ 40
07/01/2025 OFFERED AMOUNT:		2.85%	100.00	3/8	+ 45
01/01/2026 OFFERED AMOUNT:		2.95%	100.00	3/8	+ 53
07/01/2026 OFFERED AMOUNT:		3.00%	100.00	1/2	+ 58
01/01/2027 OFFERED AMOUNT:		3.15%	100.00	1/2	+ 67
07/01/2027		5.50% (Approx.			+ 58
OFFERED AMOUNT:					
01/01/2028		5.50% (Approx.			+ 63
OFFERED AMOUNT:	NMO				
07/01/2028	720M	5.50%	3.21	1/2	+ 67
OFFERED AMOUNT:	NMO	(Approx.	\$ FIICE 1	.11.030)	
01/01/2029	740M	5.50%	3.31	1/2	+ 72
OFFERED AMOUNT:	NMO	(Approx.	\$ Price 1	.12.179)	
07/01/2029	765M	5.50%	3.36	5/8	+ 76
OFFERED AMOUNT:	NMO	(Approx.	\$ Price 1	.12.738)	
01/01/2030	785M				+ 78
OFFERED AMOUNT:	NMO	(Approx.	\$ Price 1	13.238)	
07/01/2030	810M	5.50%	3.46	5/8	+ 80

(Approx. \$ Price 113.680)

OFFERED AMOUNT: NMO

835M 5.50% 3.56 5/8 + 82 01/01/2031

(Approx. \$ Price 113.685)

OFFERED AMOUNT: NMO

860M 5.50% 3.61 5/8 + 84 07/01/2031

(Approx. \$ Price 113.998)

OFFERED AMOUNT: NMO

01/01/2032 885M 5.50% 3.71 5/8 + 90

(Approx. \$ Price 113.838)

OFFERED AMOUNT: NMO

915M 5.50% 3.74 5/8 + 92 07/01/2032

(Approx. \$ Price PTC 01/01/2032 113.587 Approx. YTM 3.811)

OFFERED AMOUNT: 775M

945M 5.50% 01/01/2033 3.84 5/8 + 94

(Approx. \$ Price PTC 01/01/2032 112.757 Approx. YTM 3.966)

OFFERED AMOUNT: 880M

07/01/2033 975M 4.15% 100.00 5/8 + 122

OFFERED AMOUNT: 600M

995M 4.25% 100.00 5/8 + 121 01/01/2034

OFFERED AMOUNT: 445M

1,025M 4.25% 100.00 07/01/2034 5/8 + 120

OFFERED AMOUNT: 250M

07/01/2037 6,770M 4.40% 100.00 5/8 + 120

OFFERED AMOUNT: 4,600M

07/01/2042 14,030M 4.70% 100.00 5/8 + 129

OFFERED AMOUNT: 3,100M

07/01/2047 18,545M 5.00% 4.78 5/8 + 124

(Approx. \$ Price PTC 01/01/2032 101.615 Approx. YTM 4.886)

OFFERED AMOUNT: 18,200M

07/01/2052 24,680M 5.125% 4.88 5/8 + 130

(Approx. \$ Price PTC 01/01/2032 101.791 Approx. YTM 5.008)

OFFERED AMOUNT: 18,000M

01/01/2053 69,150M 5.75% 3.96 1/2 + 140

(Approx. \$ Price 109.236)

(Avg. Life: 6.00 years over a range of 100.00 to 400.00% of PSA experience)

OFFERED AMOUNT: 69,150M

\*APPROXIMATE AVERAGE LIFE DATE: 10/07/2028

\_\_\_\_\_

CALL FEATURES: Optional call in 01/01/2032 @ 100.00

EXCEPT: The PAC Term bonds are subject to redemption prior to maturity, in whole or in part at any time and from time to time, on and after January 1, 2032, at the option of the Department, at the redemption prices set forth below (expressed as a percentage of the principal amount to be redeemed):

Redemption Date	Redemption Price
January 1, 2032	%
July 1, 2032	<del></del> %

The Series 2022 B bonds are subject to special redemption from mortgage loan principal payments, unexpended proceeds, excess revenues and mandatory sinking fund redemption as more fully described in the Preliminary Official Statement beginning on page 6.

The Series 2022 B premium serial bonds are not subject to special redemption from mortgage loan principal payments, excess revenues or mandatory sinking fund redemption as described in the Preliminary Official Statement on pages 6 to 15.

#### TABLE OF PROJECTED WEIGHTED AVERAGE LIFE DATA AT VARIOUS PREPAYMENT SPEEDS

SIFM. Prep. Mode	ayment	Term 2037	Term 2042	Premium Term 2047	Premium Term 2052	Premium P. Due 1/1 Opt Call NO Exercised	/2053
0%	Avg Life Avg Mty Date 1st Redemption Last Redemption	13.5 04/15/2036 01/01/2035 07/01/2037	17.6 05/11/2040 01/01/2038 07/01/2042	01/01/2043	27.5 04/02/2050 01/01/2048 01/01/2052	03/01/2023	8.5 05/03/2031 03/01/2023 01/01/2032
50%	Avg Life Avg Mty Date 1st Redemption Last Redemption	13.5 04/15/2036 01/01/2035 07/01/2037	17.6 05/08/2040 01/01/2038 07/01/2042	03/01/2041	24.1 12/03/2046 03/01/2041 01/01/2050	03/01/2023	7.0 10/24/2029 03/01/2023 01/01/2032
75%	Avg Life Avg Mty Date 1st Redemption Last Redemption	13.3 02/02/2036 01/01/2035 01/01/2037	17.1 11/19/2039 01/01/2037 07/01/2042	01/01/2037	21.1 11/09/2043 01/01/2037 10/01/2048	03/01/2023	6.3 02/08/2029 03/01/2023 01/01/2032
100%	Avg Life Avg Mty Date 1st Redemption Last Redemption	9.8 07/20/2032 08/01/2023 02/01/2034	16.2 12/20/2038 02/01/2034 07/01/2042	02/01/2034	18.6 05/14/2041 02/01/2034 08/01/2047	03/01/2023	5.6 06/12/2028 03/01/2023 01/01/2032
125%	Avg Life Avg Mty Date 1st Redemption Last Redemption	3.6 05/27/2026 04/01/2023 01/01/2029	15.0 10/01/2037 01/01/2029 07/01/2042	01/01/2029	16.5 04/29/2039 01/01/2029 01/01/2047	03/01/2023	5.6 06/07/2028 03/01/2023 01/01/2032
150%	Avg Life Avg Mty Date 1st Redemption Last Redemption	2.5 04/01/2025 04/01/2023 05/01/2026	13.4 03/02/2036 05/01/2026 07/01/2042	05/01/2026	14.4 03/07/2037 05/01/2026 04/01/2046	03/01/2023	5.6 06/07/2028 03/01/2023 01/01/2032
175%	Avg Life Avg Mty Date 1st Redemption Last Redemption	2.1 11/14/2024 04/01/2023 09/01/2025	11.9 09/19/2034 09/01/2025 07/01/2042	09/01/2025	12.6 05/09/2035 09/01/2025 08/01/2045	03/01/2023	5.6 06/07/2028 03/01/2023 01/01/2032
200%	Avg Life Avg Mty Date 1st Redemption Last Redemption	1.9 08/26/2024 04/01/2023 05/01/2025	10.6 06/12/2033 05/01/2025 07/01/2042	05/01/2025	11.0 10/29/2033 05/01/2025 01/01/2045	03/01/2023	5.6 06/07/2028 03/01/2023 01/01/2032
300%	Avg Life Avg Mty Date	1.4 03/30/2024	6.8 08/07/2029	6.9 09/10/2029	6.8 08/22/2029	6.0 10/25/2028	5.6 06/07/2028

	1st Redemption Last Redemption					03/01/2023 04/01/2037	
400%	Avg Life Avg Mty Date 1st Redemption Last Redemption	01/26/2024 03/01/2023	01/20/2027	01/29/2027 07/01/2024	01/22/2027 07/01/2024	6.0 10/26/2028 03/01/2023 05/01/2037	5.6 06/07/2028 03/01/2023 01/01/2032
500%	Avg Life Avg Mty Date 1st Redemption Last Redemption	12/18/2023 03/01/2023	04/29/2027 05/01/2024	04/23/2027 05/01/2024	04/24/2027 05/01/2024	4.2 01/13/2027 03/01/2023 09/01/2037	
Sin	king Fund Schedu	le					
2037	Term Bond						
	1/2035 1,055M 1/2035 1,080M						

07/01/2035 1,080M 01/01/2036 1,115M 07/01/2036 1,140M 01/01/2037 1,175M 07/01/2037 1,205M

Sinking Fund Schedule

2042 Term Bond

01/01/2038 1,235M 07/01/2038 1,270M 01/01/2039 1,305M 07/01/2039 1,345M 01/01/2040 1,380M 07/01/2040 1,420M 01/01/2041 1,455M 07/01/2041 1,500M 01/01/2042 1,540M 07/01/2042 1,580M

Sinking Fund Schedule

## 2047 Term Bond

01/01/2043 1,625M 07/01/2043 1,675M 01/01/2044 1,720M 07/01/2044 1,770M 01/01/2045 1,820M 07/01/2046 1,930M 07/01/2046 1,985M 01/01/2047 2,045M 07/01/2047 2,100M

Sinking Fund Schedule

### 2052 Term Bond

01/01/2048 2,165M 07/01/2048 2,225M 01/01/2049 2,290M 07/01/2049 2,355M 01/01/2050 2,425M 07/01/2050 2,495M 01/01/2051 2,565M 07/01/2051 2,640M 01/01/2052 2,720M 07/01/2052 2,800M

Sinking Fund Schedule

## \* - APPROXIMATE SUBJECT TO CHANGE

Order period until today 12:00 PM, Eastern, Wednesday, 09/14/22. Please use Electronic Order Entry to enter orders or call (212) 336-7151.

The managers reserve the right to terminate or extend the order period prior to or later than the above-mentioned time and date and to confirm bonds at their discretion.

PRIORITY OF ORDERS AS FOLLOWS:

- Net Designated (Exception: if an investor is affiliated with a syndicate member and that syndicate member may not be compensated for the investor's order, the investor will not be required to designate that syndicate member.)
- 2. Texas Retail
- 3. National Retail
- 4. Member

#### PRIORITY POLICY:

At least 3 firm(s) must be designated.

No firm may receive more than 55.00% of any designation.

Each designee must receive a minimum of 5.00% for each priority order.

The Senior Manager requests the identification of all priority orders at the time the orders are entered.

The Senior Manager will pay out all designations.

A "RETAIL" ORDER IS DEFINED AS AN ORDER PLACED FOR THE ACCOUNT OF AN INDIVIDUAL, BANK TRUST, OR INVESTMENT ADVISOR ACTING ON BEHALF OF AN INDIVIDUAL, WITH A MAXIMUM OF \$500,000 PER ACCOUNT, OR AT THE DISCRETION OF THE ISSUER, SOME LARGER AMOUNT. RETAIL ORDERS DO NOT INCLUDE BANK PORTFOLIOS, INSURANCE COMPANIES, BOND FUNDS OR MUNICIPALITIES. ZIP CODES ARE REQUIRED WITH ALL RETAIL ORDERS.

The compliance addendum MSRB Rule G-11 will apply.

Delivery is expected on Wednesday, October 19, 2022.

This issue is book entry only. This issue is clearing through DTC.

Jefferies LLC
Barclays Capital Inc.
RBC Capital Markets
Piper Sandler & Co
Morgan Stanley & Co. LLC
Ramirez & Co., Inc.

By: Jefferies LLC New York, NY

### Verbal Award Wire

RE: \$ 150,000,000\*

Texas Department of Housing and Community Affairs

Residential Mortgage Revenue Bonds Series 2022 B (Non-AMT) (Social Bonds)

POS URL: https://www.munios.com/munios-notice.aspx?i=UCN7StXxKyN4

WE HAVE RECEIVED THE VERBAL AWARD.

S&P: AA+ (Stable) MOODY'S: Aaa (Stable) KROLL:

FITCH:

DATED:10/19/2022 FIRST COUPON:01/01/2023

DUE: 01/01 & 07/01

			ADD'L			
	211011111111		TAKEDOWN			
MATURITY		PON PRICE				
01/01/2024		.65% 100.00				
07/01/2024		.70% 100.00				
01/01/2025		.80% 100.00				
07/01/2025		.85% 100.00				
01/01/2026		.95% 100.00				
07/01/2026		.00% 100.00				
01/01/2027		.15% 100.00				
07/01/2027		.50% 3.06				
	(App	rox. \$ Price	110.601)			
01/01/2028	695M 5	.50% 3.16	1/2			
	(App	rox. \$ Price	111.134)			
07/01/2028		.50% 3.21				
	(App	rox. \$ Price	111.836)			
01/01/2029	740M 5	.50% 3.31	1/2			
	(App	rox. \$ Price	112.179)			
07/01/2029		.50% 3.36				
	aaA)	rox. \$ Price	112.738)			
01/01/2030		.50% 3.41				
, , , ,		rox. \$ Price				
07/01/2030		.50% 3.46				
, ,		rox. \$ Price				
01/01/2031		.50% 3.56				
01/01/2001		rox. \$ Price				
07/01/2031		.50% 3.61				
077 017 2001		rox. \$ Price				
01/01/2032		.50% 3.71				
01/01/2002		rox. \$ Price				
07/01/2032		.50% 3.74				
07/01/2032		x. \$ Price PT		113 597	Annroy	VTM 3 911)
01/01/2033		.50% 3.84		113.307	Approx.	11M 3.011)
01/01/2033		x. \$ Price PT		110 757	7nnrow	Amm 3 0667
07/01/2033		.15% 100.00		112.757	Approx.	11M 3.500)
01/01/2034		.25% 100.00				
07/01/2034	1,025M 4	.25% 100.00	3/0			
07/01/2037	6,770M 4	.40% 100.00	5/8			
	,					
07/01/2042	14,030M 4	.70% 100.00	5/8			
07/01/2047	18,545M 5	.00% 4.78	5/8			
	(Appro	x. \$ Price PT	C 01/01/2032	101.615	Approx.	YTM 4.886)
07/01/2052	•	125% 4.88				
	(Appro	x. \$ Price PT	C 01/01/2032	101.791	Approx.	YTM 5.008)
01/01/2053	69 <b>,</b> 150M 5	.75% 3.96	1/2			

#### Verbal Award Wire

(Approx. \$ Price 109.236)

(PAC)

(Avg. Life: 6.00 years over a range of 100.00 to 400.00% of PSA experience)

\*APPROXIMATE AVERAGE LIFE DATE: 10/25/2028

-----

CALL FEATURES: Optional call in 01/01/2032 @ 100.00

-----

EXCEPT: The PAC Term bonds are subject to redemption prior to maturity, in whole or in part at any time and from time to time, on and after January 1, 2032, at the option of the Department, at the redemption prices set forth below (expressed as a percentage of the principal amount to be redeemed):

Redemption Date Redemption Price

January 1, 2032

July 1, 2032

January 1, 2033

July 1, 2033

January 1, 2034 and thereafter

1008

The Series 2022 B bonds are subject to special redemption from mortgage loan principal payments, unexpended proceeds, excess revenues and mandatory sinking fund redemption as more fully described in the Preliminary Official Statement beginning on page 6.

The Series 2022 B premium serial bonds are not subject to special redemption from mortgage loan principal payments, excess revenues or mandatory sinking fund redemption as described in the Preliminary Official Statement on pages 6 to 15.

#### TABLE OF PROJECTED WEIGHTED AVERAGE LIFE DATA AT VARIOUS PREPAYMENT SPEEDS

				Premium	Premium Premium PAC Teri		AC Term
SIFMA		Term	Term	Term	Term	Due 1/1/2053	
Prepayment		2037	2042	2047	2052	Opt Call NO	T Opt Call
Mode	±					Exercised	-
	_						
0%	Avg Life	13.5	17.6	22.6	27.5	18.1	8.5
	Avg Mty Date	04/15/2036	05/11/2040		04/02/2050		05/03/2031
	1st Redemption	01/01/2035	01/01/2038		01/01/2048		03/01/2023
	Last Redemption		07/01/2042		01/01/2040		01/01/2032
	Last Redemption	07/01/2037	07/01/2042	07/01/2047	01/01/2032	03/01/2031	01/01/2032
50%	Avg Life	13.5	17.6	22.0	24.1	9.0	7.0
000	Avg Mty Date	04/15/2036	05/08/2040		12/03/2046		10/24/2029
	1st Redemption	01/01/2035	01/01/2038		03/01/2041		03/01/2023
			07/01/2038		01/01/2050		01/01/2023
	Last Redemption	07/01/2037	07/01/2042	07/01/2047	01/01/2050	03/01/2041	01/01/2032
75%	Avg Life	13.3	17.1	20.1	21.1	7.0	6.3
	Avg Mtv Date	02/02/2036	11/19/2039	12/08/2042	11/09/2043	10/01/2029	02/08/2029
	1st Redemption	01/01/2035	01/01/2037		01/01/2037		03/01/2023
	Last Redemption		07/01/2042		10/01/2048		01/01/2032
	Tast Kedemption	01/01/2037	07/01/2042	07/01/2047	10/01/2040	04/01/2037	01/01/2032
100%	Avg Life	9.8	16.2	18.2	18.6	6.0	5.6
	Avg Mty Date	07/20/2032	12/20/2038	01/03/2041	05/14/2041	10/30/2028	06/12/2028
	1st Redemption	08/01/2023	02/01/2034		02/01/2034		03/01/2023
	Last Redemption		07/01/2042		08/01/2047		01/01/2032
	Tast Kedemption	02/01/2034	07/01/2042	07/01/2047	00/01/204/	04/01/2037	01/01/2032
125%	Avg Life	3.6	15.0	16.4	16.5	6.0	5.6
	Avg Mty Date	05/27/2026	10/01/2037	03/16/2039	04/29/2039	10/25/2028	06/07/2028
	1st Redemption	04/01/2023	01/01/2029		01/01/2029		03/01/2023
	100 Modeliperon	01/01/2020	01,01,2029	01,01/2029	01,01,2025	00,01,2020	00,01,2020

# Verbal Award Wire

	Last Redemption	01/01/2029	07/01/2042	01/01/2047	01/01/2047	04/01/2037	01/01/2032
150%	Avg Life Avg Mty Date 1st Redemption Last Redemption		13.4 03/02/2036 05/01/2026 07/01/2042	05/01/2026	14.4 03/07/2037 05/01/2026 04/01/2046	03/01/2023	5.6 06/07/2028 03/01/2023 01/01/2032
175%	Avg Life Avg Mty Date 1st Redemption Last Redemption		11.9 09/19/2034 09/01/2025 07/01/2042	09/01/2025	12.6 05/09/2035 09/01/2025 08/01/2045	03/01/2023	5.6 06/07/2028 03/01/2023 01/01/2032
200%	Avg Life Avg Mty Date 1st Redemption Last Redemption		10.6 06/12/2033 05/01/2025 07/01/2042	05/01/2025	11.0 10/29/2033 05/01/2025 01/01/2045	03/01/2023	5.6 06/07/2028 03/01/2023 01/01/2032
300%	Avg Life Avg Mty Date 1st Redemption Last Redemption		6.8 08/07/2029 10/01/2024 07/01/2042	10/01/2024	6.8 08/22/2029 10/01/2024 08/01/2043	03/01/2023	5.6 06/07/2028 03/01/2023 01/01/2032
400%	Avg Life Avg Mty Date 1st Redemption Last Redemption		4.3 01/20/2027 07/01/2024 03/01/2042	07/01/2024	4.3 01/22/2027 07/01/2024 03/01/2042	03/01/2023	5.6 06/07/2028 03/01/2023 01/01/2032
500%	Avg Life Avg Mty Date 1st Redemption Last Redemption		4.5 04/29/2027 05/01/2024 01/01/2039	05/01/2024	4.5 04/24/2027 05/01/2024 02/01/2039	03/01/2023	4.1 11/29/2026 03/01/2023 01/01/2032
Sin	king Fund Schedu	le					
2037	Term Bond						
07/0 01/0 07/0 01/0	1/2035 1,055M 1/2035 1,080M 1/2036 1,115M 1/2036 1,140M 1/2037 1,175M 1/2037 1,205M						
Sin	king Fund Schedu	le					
2042	Term Bond						
07/0 01/0 07/0 01/0 07/0 01/0 07/0 01/0	1/2038 1,235M 1/2038 1,270M 1/2039 1,305M 1/2039 1,345M 1/2040 1,380M 1/2040 1,420M 1/2041 1,455M 1/2041 1,500M 1/2042 1,540M 1/2042 1,580M						
Sin	king Fund Schedu	le					
2047	Term Bond						
07/0 01/0 07/0 01/0 07/0 01/0 07/0	1/2043 1,625M 1/2043 1,675M 1/2044 1,720M 1/2045 1,820M 1/2045 1,875M 1/2046 1,930M 1/2046 1,985M 1/2047 2,045M						

#### Verbal Award Wire

#### 07/01/2047 2,100M

#### Sinking Fund Schedule

#### 2052 Term Bond

01/01/2048	2,165M
07/01/2048	2,225M
01/01/2049	2,290M
07/01/2049	2,355M
01/01/2050	2,425M
07/01/2050	2,495M
01/01/2051	2,565M
07/01/2051	2,640M
01/01/2052	2,720M
07/01/2052	2,800M

#### Sinking Fund Schedule

#### 2053 Term Bond

01/01/2024	330M
07/01/2024	465M
01/01/2025	475M
07/01/2025	485M
01/01/2026	500M
07/01/2026	510M
01/01/2027	520M
07/01/2027	
07/01/2027	540M
01/01/2028	555M
07/01/2028	570M
01/01/2029	590M
07/01/2029	605M
01/01/2030	625M
07/01/2030	645M
01/01/2031	665M
07/01/2031	685M
01/01/2032	705M
07/01/2032	725M
01/01/2033	745M
07/01/2033	765M
01/01/2034	
01/01/2034	790M
07/01/2034	810M
01/01/2035	830M
07/01/2035	855M
01/01/2036	875M
07/01/2036	900M
01/01/2037	925M
07/01/2037	
	950M
01/01/2038	980M
07/01/2038	1,005M
01/01/2039	1,035M
07/01/2039	1,060M
01/01/2040	1,090M
07/01/2040	1,120M
01/01/2041	1,155M
07/01/2041	1,185M
01/01/2042	1,220M
07/01/2042	1,255M
01/01/2043	1,290M
07/01/2043	1,325M
01/01/2044	1,365M
07/01/2044	
	1,405M
01/01/2045	1,445M
07/01/2045	1,485M
01/01/2046	1,530M
07/01/2046	1,570M
01/01/2047	1,615M
07/01/2047	1,665M
01/01/2048	1,710M
01/01/2048	
07/01/2048	1,760M

#### Verbal Award Wire

01/01/2049	1,815M
07/01/2049	1,865M
01/01/2050	1,920M
07/01/2050	1,975M
01/01/2051	2,035M
07/01/2051	2,095M
01/01/2052	2,155M
07/01/2052	2,215M
01/01/2053	5,165M

#### \* - APPROXIMATE SUBJECT TO CHANGE

#### PRIORITY OF ORDERS AS FOLLOWS:

- Net Designated (Exception: if an investor is affiliated with a syndicate member and that syndicate member may not be compensated for the investor's order, the investor will not be required to designate that syndicate member.)
- 2. Texas Retail
- 3. National Retail
- 4. Member

#### PRIORITY POLICY:

At least 3 firm(s) must be designated.

No firm may receive more than 55.00% of any designation.

Each designee must receive a minimum of 5.00% for each priority order.

The Senior Manager requests the identification of all priority orders at the time the orders are entered.

The Senior Manager will pay out all designations.

A "RETAIL" ORDER IS DEFINED AS AN ORDER PLACED FOR THE ACCOUNT OF AN INDIVIDUAL, BANK TRUST, OR INVESTMENT ADVISOR ACTING ON BEHALF OF AN INDIVIDUAL, WITH A MAXIMUM OF \$500,000 PER ACCOUNT, OR AT THE DISCRETION OF THE ISSUER, SOME LARGER AMOUNT. RETAIL ORDERS DO NOT INCLUDE BANK PORTFOLIOS, INSURANCE COMPANIES, BOND FUNDS OR MUNICIPALITIES. ZIP CODES ARE REQUIRED WITH ALL RETAIL ORDERS.

The compliance addendum MSRB Rule G-11 will apply.

Delivery is expected on Wednesday, October 19, 2022.

This issue is book entry only. This issue is clearing through DTC.

Jefferies LLC
Barclays Capital Inc.
RBC Capital Markets
Piper Sandler & Co
Morgan Stanley & Co. LLC
Ramirez & Co., Inc.
By: Jefferies LLC New York, NY

RE: \$ 150,000,000

Texas Department of Housing and Community Affairs

Residential Mortgage Revenue Bonds Series 2022 B (Non-AMT) (Social Bonds)

POS URL: https://www.munios.com/munios-notice.aspx?i=UCN7StXxKyN4

WE HAVE RECEIVED THE WRITTEN AWARD. TRADE TIME IS SET FOR 11:30AM EASTERN.

MOODY'S: Aaa (Stable) S&P: AA+ (Stable) FITCH: KROLL:

DATED:10/19/2022 FIRST COUPON:01/01/2023

DUE: 01/01 & 07/01

INITIAL TRADE DATE: 09/15/2022 @ 11:30AM Eastern

						D'L KEDOWN		
MATURITY	AMOUNT	COUPON		PRICE		Pts )	CUSIP	
01/01/2024	420M	2.65%		100.00	`	1/4	882750RV	76
07/01/2024	595M	2.70%		100.00		1/4	882750RV	14
01/01/2025	610M	2.80%		100.00		1/4	882750RX	ζ2
07/01/2025	625M	2.85%		100.00		3/8	882750RY	70
01/01/2026	635M	2.95%		100.00		3/8	882750R2	37
07/01/2026	650M	3.00%		100.00			882750SA	
01/01/2027	665M	3.15%		100.00		,	882750SE	
07/01/2027	675M	5.50%		3.06		1/2	882750SC	27
		(Approx.			10	,		
01/01/2028	695M	5.50%		3.16		1/2	882750SI	05
		(Approx.			11			
07/01/2028	720M	5.50%		3.21		1/2	882750SE	Ξ3
/ /		(Approx.			11	,		_
01/01/2029	740M	5.50%		3.31		1/2	882750SE	70
0= /04 /0000	B 65	(Approx.			12			- 0
07/01/2029	765M	5.50%		3.36	1.0	5/8	882750sc	38
01 /01 /0000	785M	(Approx.			12	./38) 5/8	0007500	1.0
01/01/2030	/85M	5.50% (Approx.		3.41	1 2		882750SF	10
07/01/2030	810M	5.50%		3.46	13	.230) 5/8	882750s3	т2
07/01/2030	01011	(Approx.			1 2		00275050	12
01/01/2031	835M	5.50%		3.56	ΤJ	5/8	882750SF	<i>7</i> 9
01/01/2001	03311	(Approx.			13		00273081	
07/01/2031	860M	5.50%				5/8	882750SI	.7
,,		(Approx.			13			- '
01/01/2032	885M	5.50%		3.71		5/8	882750SN	45
		(Approx.	\$	Price 1	13	.838)		
07/01/2032	915M	5.50%		3.74			882750SN	13
	(A	pprox. \$	Pı	rice PTC	0	1/01/2032	113.587	Approx.
YTM 3.811)								
01/01/2033	945M	5.50%		3.84		5/8	882750SI	
	(A	pprox. \$	Pı	rice PTC	0	1/01/2032	112.757	Approx.
YTM 3.966)								
07/01/2033	975M	4.15%		100.00		5/8	882750SÇ	
01/01/2034	995M	4.25%		100.00			882750SF	
07/01/2034	1,025M	4.25%		100.00		5/8	882750ss	32
07/01/2037	6,770M	4.40%		100.00		5/8	882750S1	0.0
07/01/2042	14,030M	4.70%		100.00		5/8	882750St	J7
07/01/2047	18,545M	5.00%		4.78	0	5/8 1/01/2032	882750SV	
YTM 4.886)	(A	bhrox. 3	-1	LICE PIC	0.	1/01/2032	101.012	whhtox.

07/01/2052 24,680M 5.125% 4.88 5/8 882750sW3 (Approx. \$ Price PTC 01/01/2032 101.791 Approx.

YTM 5.008)

01/01/2053 69,150M 5.75% 3.96 1/2 882750SX1

(Approx. \$ Price 109.236)

(PAC

(Avg. Life: 6.00 years over a range of 100.00 to 400.00% of PSA experience)

\*APPROXIMATE AVERAGE LIFE DATE: 10/25/2028

-----

CALL FEATURES: Optional call in 01/01/2032 @ 100.00

-----

EXCEPT: The PAC Term bonds are subject to redemption prior to maturity, in whole or in part at any time and from time to time, on and after January 1, 2032, at the option of the Department, at the redemption prices set forth below (expressed as a percentage of the principal amount to be redeemed):

Redemption	on Da	ate	Redemption Pric
1/1/2032			103.793%
7/1/2032			103.444%
1/1/2033			102.975%
7/1/2033			102.713%
1/1/2034			102.424%
7/1/2034			102.101%
1/1/2035			101.375%
7/1/2035			100.773%
1/1/2036			100.361%
7/1/2036			100.109%
1/1/2037	and	thereafter	100%

The Series 2022 B bonds are subject to special redemption from mortgage loan principal payments, unexpended proceeds, excess revenues and mandatory sinking fund redemption as more fully described in the Preliminary Official Statement beginning on page 6.

The Series 2022 B premium serial bonds are not subject to special redemption from mortgage loan principal payments, excess revenues or mandatory sinking fund redemption as described in the Preliminary Official Statement on pages 6 to 15.

#### TABLE OF PROJECTED WEIGHTED AVERAGE LIFE DATA AT VARIOUS PREPAYMENT SPEEDS

				Premium	Premium	Premium F	PAC Term
SIFMA		Term	Term	Term	Term	Due 1	./1/2053
Prepa	yment	2037	2042	2047	2052	Opt Call NO	T Opt Call
Model						Exercised	Exercised
0%	Avg Life	13.5	17.6	22.6	27.5	18.5	8.6
	Avg Mty Date	04/15/2036	05/11/2040	05/13/2045	04/24/2050	04/14/2041	05/10/2031
	1st Redemption	01/01/2035	01/01/2038	01/01/2043	01/01/2048	03/01/2023	03/01/2023
	Last Redemption	07/01/2037	07/01/2042	07/01/2047	03/01/2052	11/01/2051	01/01/2032
50%	Avg Life	13.5	17.6	22.1	24.6	9.1	7.0
	Avg Mty Date	04/15/2036	05/10/2040	12/02/2044	05/24/2047	11/18/2031	11/02/2029
	1st Redemption	01/01/2035	01/01/2038	09/01/2041	09/01/2041	03/01/2023	03/01/2023
	Last Redemption	07/01/2037	07/01/2042	07/01/2047	06/01/2050	09/01/2041	01/01/2032
75%	Avg Life	13.4	17.2	20.4	21.5	7.0	6.3

	Avg Mty Date 1st Redemption Last Redemption	01/01/2035	02/01/2037	02/27/2043 02/01/2037 07/01/2047	02/01/2037	10/21/2029 03/01/2023 04/01/2037	02/16/2029 03/01/2023 01/01/2032				
100%	Avg Life Avg Mty Date 1st Redemption Last Redemption	09/01/2023	16.3 01/21/2039 06/01/2034 07/01/2042	06/01/2034	06/01/2034	6.0 11/06/2028 03/01/2023 04/01/2037	5.7 06/18/2028 03/01/2023 01/01/2032				
125%	Avg Life Avg Mty Date 1st Redemption Last Redemption	04/01/2023		05/01/2029	05/01/2029	6.0 10/25/2028 03/01/2023 04/01/2037	5.6 06/07/2028 03/01/2023 01/01/2032				
150%	Avg Life Avg Mty Date 1st Redemption Last Redemption	04/01/2023	05/01/2026		05/01/2026	6.0 10/25/2028 03/01/2023 04/01/2037	5.6 06/07/2028 03/01/2023 01/01/2032				
175%	Avg Life Avg Mty Date 1st Redemption Last Redemption	04/01/2023	12.0 10/20/2034 09/01/2025 07/01/2042	09/01/2025	09/01/2025	6.0 10/25/2028 03/01/2023 04/01/2037	5.6 06/07/2028 03/01/2023 01/01/2032				
200%	Avg Life Avg Mty Date 1st Redemption Last Redemption	04/01/2023	10.7 07/08/2033 05/01/2025 07/01/2042	05/01/2025	05/01/2025	6.0 10/25/2028 03/01/2023 04/01/2037	5.6 06/07/2028 03/01/2023 01/01/2032				
300%	Avg Life Avg Mty Date 1st Redemption Last Redemption	03/01/2023		10/01/2024	10/01/2024	6.0 10/25/2028 03/01/2023 04/01/2037	5.6 06/07/2028 03/01/2023 01/01/2032				
400%	Avg Life Avg Mty Date 1st Redemption Last Redemption	03/01/2023		07/01/2024	07/01/2024	6.0 10/26/2028 03/01/2023 05/01/2037	5.6 06/07/2028 03/01/2023 01/01/2032				
500%	Avg Life Avg Mty Date 1st Redemption Last Redemption	03/01/2023	05/01/2024		05/01/2024	4.2 01/16/2027 03/01/2023 10/01/2037	4.1 12/01/2026 03/01/2023 01/01/2032				
Sink	ing Fund Schedule	е									
2037 Term Bond											
01/01/2035    1,055M 07/01/2035    1,080M 01/01/2036    1,115M 07/01/2036    1,140M 01/01/2037    1,175M 07/01/2037    1,205M											
Sink	Sinking Fund Schedule										

2042 Term Bond

01/01/2038 1,235M 07/01/2038 1,270M 01/01/2039 1,305M 07/01/2039 1,345M 01/01/2040 1,380M 07/01/2040 1,420M 01/01/2041 1,455M 07/01/2041 1,500M 01/01/2042 1,540M 07/01/2042 1,580M

Sinking Fund Schedule

01/01/2034

07/01/2034

01/01/2035

07/01/2035 01/01/2036

07/01/2036

01/01/2037

07/01/2037

01/01/2038 07/01/2038

01/01/2039

07/01/2039

01/01/2040 07/01/2040

01/01/2041 07/01/2041

01/01/2042

07/01/2042

790M

810M

830M

855M 875M

900M

925M

950M

980M 1,005M

1,035M

1,060M

1,090M 1,120M 1,155M

1,185M

1,220M

1,255M

005
,325M
,365M
,405M
,445M
,485M
,530M
,570M
,615M
,665M
,710M
,760M
,815M
,865M
,920M
,975M
,035M
,095M
,155M
,215M
,165M

#### PRIORITY OF ORDERS AS FOLLOWS:

- 1. Net Designated (Exception: if an investor is affiliated with a syndicate member and that syndicate member may not be compensated for the investor's order, the investor will not be required to designate that syndicate member.)
- 2. Texas Retail
- 3. National Retail
- 4. Member

#### PRIORITY POLICY:

At least 3 firm(s) must be designated.

No firm may receive more than 55.00% of any designation.

Each designee must receive a minimum of 5.00% for each priority order.

The Senior Manager requests the identification of all priority orders at the time the orders are entered.

The Senior Manager will pay out all designations.

A "RETAIL" ORDER IS DEFINED AS AN ORDER PLACED FOR THE ACCOUNT OF AN INDIVIDUAL, BANK TRUST, OR INVESTMENT ADVISOR ACTING ON BEHALF OF AN INDIVIDUAL, WITH A MAXIMUM OF \$500,000 PER ACCOUNT, OR AT THE DISCRETION OF THE ISSUER, SOME LARGER AMOUNT. RETAIL ORDERS DO NOT INCLUDE BANK PORTFOLIOS, INSURANCE COMPANIES, BOND FUNDS OR MUNICIPALITIES. ZIP CODES ARE REQUIRED WITH ALL RETAIL ORDERS.

The compliance addendum MSRB Rule G-11 will apply.

The Award is final for Thursday, September 15, 2022 at 9:00AM Eastern.

Delivery is firm for Wednesday, October 19, 2022.

This issue is book entry only. This issue is clearing through DTC.

Award: 09/15/2022

Award Time: 9:00AM Eastern

Delivery: 10/19/2022 (Firm)

Initial trade: 09/15/2022

Date of Execution: 09/15/2022

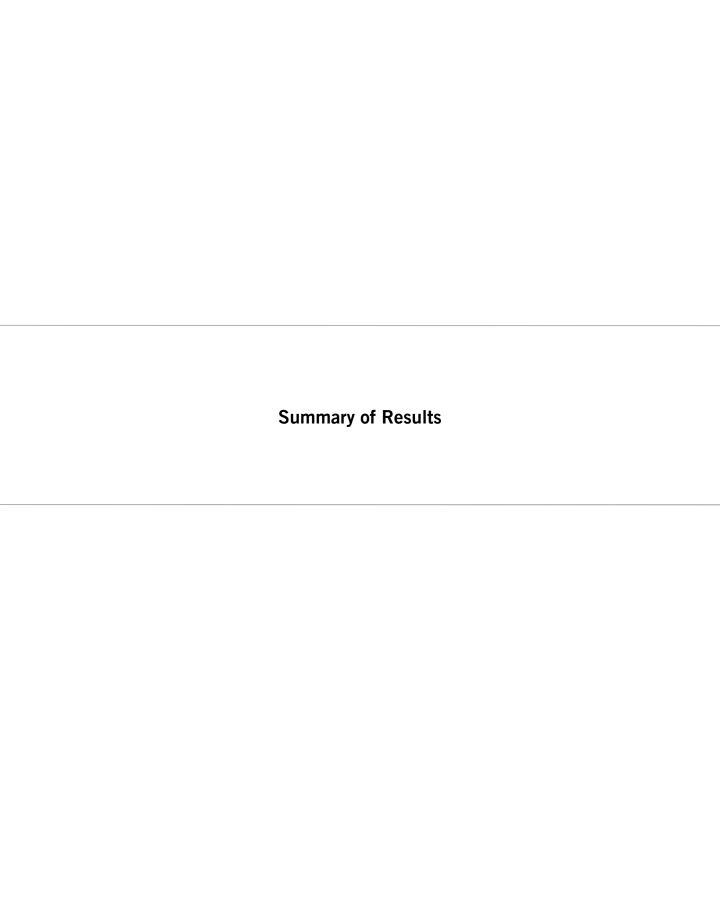
Time of Execution: 11:30AM Eastern

Jefferies LLC Barclays Capital Inc. RBC Capital Markets Piper Sandler & Co Morgan Stanley & Co. LLC Ramirez & Co., Inc.

By: Jefferies LLC New York, NY

## 3. Financing Results



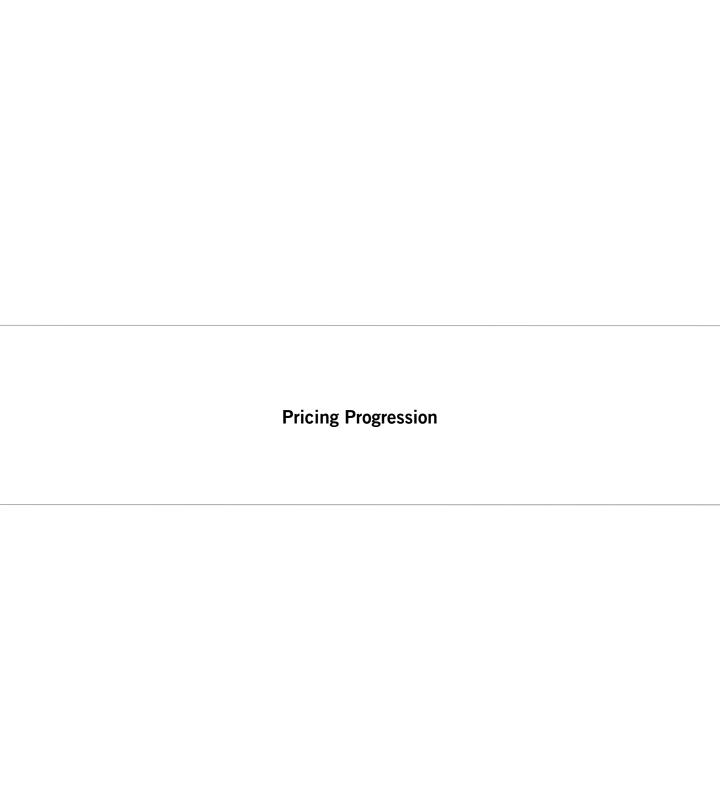


#### Summary of Results - Series 2022 B

**Market Bonds** \$150,000,000 **Bond Retail Pricing** 9/13/2022 **Bond Pricing Date** 9/14/2022 Sign BPA 9/15/2022 **Delivery Date** 10/19/2022

**Rating Reports** Moody's Aaa S&P AA+

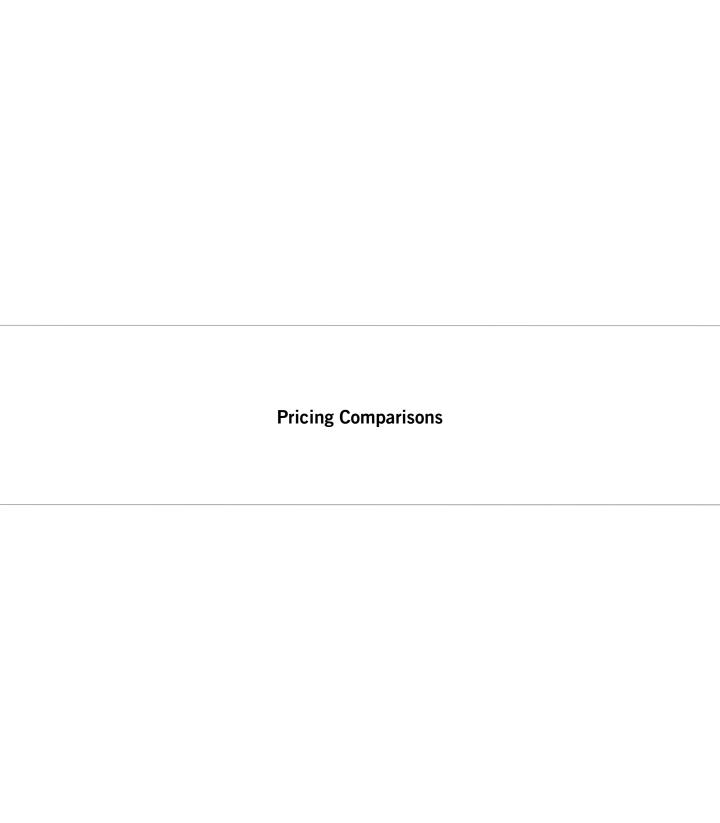
		Serial Bond	ds		
<u>Maturity</u>	<u>Principal</u>	Coupon	<u>Price</u>	<u>Premium</u>	<u>Yield</u>
1/1/2024	\$420,000	2.650%	100.000%		2.650%
7/1/2024	\$595,000	2.700%	100.000%		2.700%
1/1/2025	\$610,000	2.800%	100.000%		2.800%
7/1/2025	\$625,000	2.850%	100.000%		2.850%
1/1/2026	\$635,000	2.950%	100.000%		2.950%
7/1/2026	\$650,000	3.000%	100.000%		3.000%
1/1/2027	\$665,000	3.150%	100.000%		3.150%
	Pr	emium Serial	Bonds		
7/1/2027	\$675,000	5.500%	110.601%	71,556.75	3.060%
1/1/2028	\$695,000	5.500%	111.134%	77,381.30	3.160%
7/1/2028	\$720,000	5.500%	111.836%	85,219.20	3.210%
1/1/2029	\$740,000	5.500%	112.179%	90,124.60	3.310%
7/1/2029	\$765,000	5.500%	112.738%	97,445.70	3.360%
1/1/2030	\$785,000	5.500%	113.238%	103,918.30	3.410%
7/1/2030	\$810,000	5.500%	113.680%	110,808.00	3.460%
1/1/2031	\$835,000	5.500%	113.685%	114,269.75	3.560%
7/1/2031	\$860,000	5.500%	113.998%	120,382.80	3.610%
1/1/2032	\$885,000	5.500%	113.838%	122,466.30	3.710%
7/1/2032	\$915,000	5.500%	113.587%	124,321.05	3.740%
1/1/2033	\$945,000	5.500%	112.757%	120,553.65	3.840%
		Serial Bond	ds		
7/1/2033	\$975,000	4.150%	100.000%		4.150%
1/1/2034	\$995,000	4.250%	100.000%		4.250%
7/1/2034	\$1,025,000	4.250%	100.000%		4.250%
		Term Bond	ls		
7/1/2037	\$6,770,000	4.400%	100.000%		4.400%
7/1/2042	\$14,030,000	4.700%	100.000%		4.700%
7/1/2047	\$18,545,000	5.000%	101.615%	299,501.75	4.780%
7/1/2052	\$24,680,000	5.125%	101.791%	442,018.80	4.880%
1/1/2053 (PAC)	\$69,150,000	5.750%	109.236%	6,386,694.00	3.960%



#### Texas Department of Housing and Community Affairs Residential Mortgage Revenue Bonds Series 2022 B \$150,000,000

	Serial Bonds											
			Premarketing			Retail Pricing		ı	Institutional Pricing Final Pricing			
<b>Maturity</b>	<u>Par</u>	MMD (9/9)	Spread to MMD	Yield	MMD (9/12)	Spread to MMD	Yield	MMD (9/13)	Spread to MMD	Yield	Spread to MMD	Yield
1/1/2024	\$420,000	2.30%	+ 25	2.550%	2.30%	+ 25	2.550%	2.38%	+ 27	2.650%	+ 27	2.650%
7/1/2024	\$595,000	2.30%	+ 30	2.600%	2.30%	+ 30	2.600%	2.38%	+ 32	2.700%	+ 32	2.700%
1/1/2025	\$610,000	2.32%	+ 38	2.700%	2.32%	+ 38	2.700%	2.40%	+ 40	2.800%	+ 40	2.800%
7/1/2025	\$625,000	2.32%	+ 43	2.750%	2.32%	+ 43	2.750%	2.40%	+ 45	2.850%	+ 45	2.850%
1/1/2026	\$635,000	2.34%	+ 51	2.850%	2.34%	+ 51	2.850%	2.42%	+ 53	2.950%	+ 53	2.950%
7/1/2026	\$650,000	2.34%	+ 56	2.900%	2.34%	+ 56	2.900%	2.42%	+ 58	3.000%	+ 58	3.000%
1/1/2027	\$665,000	2.40%	+ 65	3.050%	2.40%	+ 65	3.050%	2.48%	+ 67	3.150%	+ 67	3.150%
Premium Serial Bonds												
7/1/2027	\$675,000	2.40%	+ 60	3.000%	2.40%	+ 60	3.000%	2.48%	+ 58	3.060%	+ 58	3.060%
1/1/2028	\$695,000	2.45%	+ 65	3.100%	2.45%	+ 65	3.100%	2.53%	+ 63	3.160%	+ 63	3.160%
7/1/2028	\$720,000	2.46%	+ 69	3.150%	2.46%	+ 69	3.150%	2.54%	+ 67	3.210%	+ 67	3.210%
1/1/2029	\$740,000	2.51%	+ 74	3.250%	2.51%	+ 74	3.250%	2.59%	+ 72	3.310%	+ 72	3.310%
7/1/2029	\$765,000	2.52%	+ 78	3.300%	2.52%	+ 78	3.300%	2.60%	+ 76	3.360%	+ 76	3.360%
1/1/2030	\$785,000	2.55%	+ 80	3.350%	2.55%	+ 80	3.350%	2.63%	+ 78	3.410%	+ 78	3.410%
7/1/2030	\$810,000	2.58%	+ 82	3.400%	2.58%	+ 82	3.400%	2.66%	+ 80	3.460%	+ 80	3.460%
1/1/2031	\$835,000	2.66%	+ 84	3.500%	2.66%	+ 84	3.500%	2.74%	+ 82	3.560%	+ 82	3.560%
7/1/2031	\$860,000	2.69%	+ 86	3.550%	2.69%	+ 86	3.550%	2.77%	+ 84	3.610%	+ 84	3.610%
1/1/2032	\$885,000	2.73%	+ 92	3.650%	2.73%	+ 92	3.650%	2.81%	+ 90	3.710%	+ 90	3.710%
7/1/2032	\$915,000							2.82%	+ 92	3.740%	+ 92	3.740%
1/1/2033	\$945,000							2.90%	+ 94	3.840%	+ 94	3.840%
						Serial Bonds						
7/1/2032	*	2.74%	+ 121	3.950%	2.74%	+ 121	3.950%					
1/1/2033	*	2.82%	+ 118	4.000%	2.82%	+ 118	4.000%					
7/1/2033	\$975,000	2.85%	+ 120	4.050%	2.85%	+ 120	4.050%	2.93%	+ 122	4.150%	+ 122	4.150%
1/1/2034	\$995,000	2.96%	+ 119	4.150%	2.96%	+ 119	4.150%	3.04%	+ 121	4.250%	+ 121	4.250%
7/1/2034	\$1,025,000	2.97%	+ 118	4.150%	2.97%	+ 118	4.150%	3.05%	+ 120	4.250%	+ 120	4.250%
						Term Bonds						
7/1/2037	\$6,770,000	3.12%	+ 118	4.300%	3.12%	+ 118	4.300%	3.20%	+ 120	4.400%	+ 120	4.400%
7/1/2042	\$14,030,000	3.33%	+ 127	4.600%	3.33%	+ 127	4.600%	3.41%	+ 129	4.700%	+ 129	4.700%
7/1/00/1-	****			. ====		emium Term Bonds				. =0.04		. ====
7/1/2047	\$18,545,000	3.46%	+ 124	4.700%	3.46%	+ 124	4.700%	3.54%	+ 124	4.780%	+ 124	4.780%
7/1/2052	\$24,680,000	3.50%	+ 130	4.800%	3.50%	+ 130	4.800%	3.58%	+ 130	4.880%	+ 130	4.880%
1/1/2053	\$69,150,000	2.48%	+ 140	3.880%	2.48%	+ 140	3.880%	2.56%	+ 140	3.960%	+ 140	3.960%
(PAC)												
TOTAL	\$150,000,000											

<sup>\*</sup> Denotes Maturities that were restructured as Premium Serial Bonds after the Retail Order Period



# Minnesota Housing Finance Agency Residential Housing Finance Bonds 9/13/2022 Aa1 | AA+ | NR Non-AMT \$40,000,000 Optional Call in 1/1/2032 @ 100.00 Par Coupon Yield MMD Sprea

Maturity	<u>Par</u>	Coupon Yield		MMD	<b>Spread</b>
7/1/2023	100	2.450	2.450	2.26	+ 19
1/1/2024	235	2.500	2.500	2.30	+ 20
7/1/2024	340	2.600	2.600	2.30	+ 30
1/1/2025	350	2.650	2.650	2.32	+ 33
7/1/2025	355	2.700	2.700	2.32	+ 38
1/1/2026	360	2.850	2.850	2.34	+ 51
7/1/2026	370	2.900	2.900	2.34	+ 56
1/1/2027	375	3.000	3.000	2.40	+ 60
7/1/2027	380	3.100	3.100	2.40	+ 70
1/1/2028	390	3.150	3.150	2.45	+ 70
7/1/2028	395	3.200	3.200	2.46	+ 74
1/1/2029	400	3.300	3.300	2.51	+ 79
7/1/2029	410	3.350	3.350	2.52	+ 83
1/1/2030	420	3.450	3.450	2.55	+ 90
7/1/2030	425	3.500	3.500	2.58	+ 92
1/1/2031	435	3.700	3.700	2.66	+ 104
7/1/2031	445	3.750	3.750	2.69	+ 106
1/1/2032	455	3.850	3.850	2.73	+ 112
7/1/2032	465	3.900	3.900	2.74	+ 116
1/1/2033	475	4.000	4.000	2.82	+ 118
7/1/2033	485	4.000	4.000	2.85	+ 115
1/1/2034	495	4.100	4.100	2.96	+ 114
7/1/2034	510	4.125	4.125	2.97	+ 116
1/1/2035	520	4.150	4.150	3.04	+ 111
7/1/2035	125	4.200	4.200	3.05	+ 115
7/1/2053	30,285	5.000	3.830 <b>105.189</b>	2.40	+ 143

\*PAC Avg Life 5 yrs over range of 100-400% PSA @ 5.0% coupon

#### Texas Department of Housing and Community Affairs

Residential Mortgage Revenue Bonds 9/14/2022

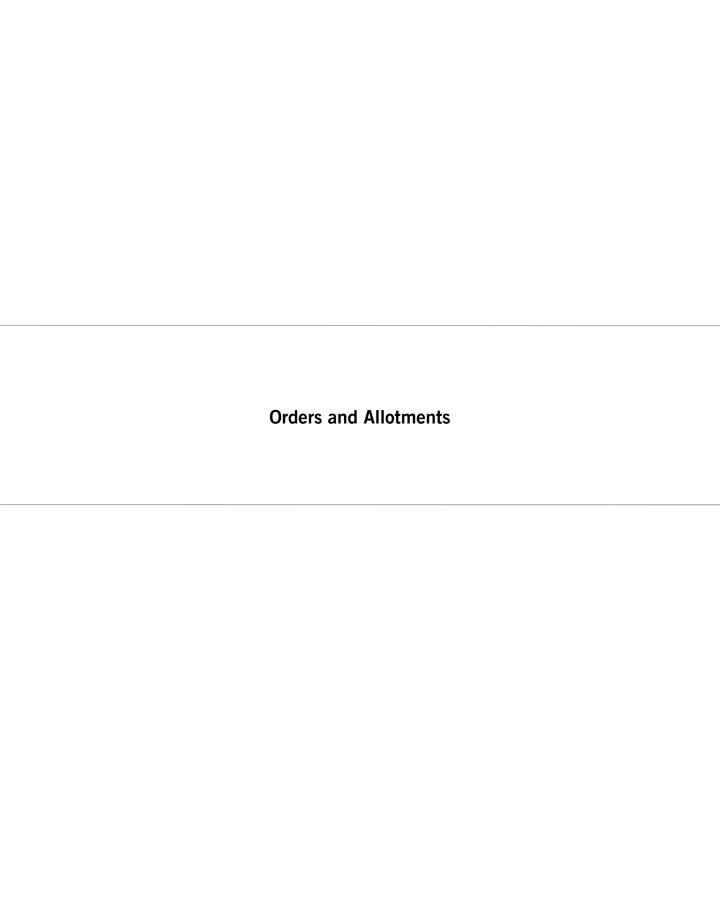
Aaa | AA+ | NR Non-AMT \$150,000,000

Optional Call in 1/1/2032 @ 100.00

Optional Call in 1/1/2032 @ 100.00												
Maturity	<u>Par</u>	Coupon	<u>Yield</u>	MMD	<b>Spread</b>							
1/1/2024	420	2.650	2.650	2.38	+ 27							
7/1/2024	595	2.700	2.700	2.38	+ 32							
1/1/2025	610	2.800	2.800	2.40	+ 40							
7/1/2025	625	2.850	2.850	2.40	+ 45							
1/1/2026	635	2.950	2.950	2.42	+ 53							
7/1/2026	650	3.000	3.000	2.42	+ 58							
1/1/2027	665	3.150	3.150	2.48	+ 67							
7/1/2027	675	5.500	3.060	2.48	+ 58							
1/1/2028	695	5.500	3.160	2.53	+ 63							
7/1/2028	720	5.500	3.210	2.54	+ 67							
1/1/2029	740	5.500	3.310	2.59	+ 72							
7/1/2029	765	5.500	3.360	2.60	+ 76							
1/1/2030	785	5.500	3.410	2.63	+ 78							
7/1/2030	810	5.500	3.460	2.66	+ 80							
1/1/2031	835	5.500	3.560	2.74	+ 82							
7/1/2031	860	5.500	3.610	2.77	+ 84							
1/1/2032	885	5.500	3.710	2.81	+ 90							
7/1/2032	915	5.500	3.740	2.82	+ 92							
1/1/2033	945	5.500	3.840	2.90	+ 94							
7/1/2033	975	4.150	4.150	2.93	+ 122							
1/1/2034	995	4.250	4.250	3.04	+ 121							
7/1/2034	1,025	4.250	4.250	3.05	+ 120							
7/1/2037	6,770	4.400	4.400	3.20	+ 120							
7/1/2042	14,030	4.700	4.700	3.41	+ 129							
7/1/2047	18,545	5.000	4.780	3.54	+ 124							
			101.615									
7/1/2052	24,680	5.125	4.880	3.58	+ 130							
			101.791									
1/1/2052	69,150	5.750	3.960	2.56	+ 140							
			109.236									
*PAC Av	g Life 6 yrs o	ver range of 1	100-400% P	SA @ 5.759	% coupon							

### 4. Order Book





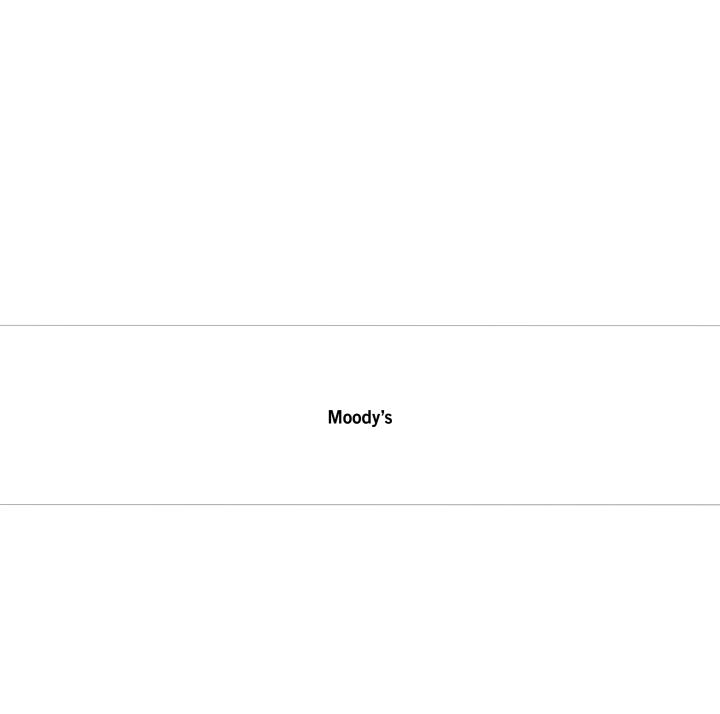
	Orders and Allotments by Maturity Series 2022 B													
		Texas	Retail	Nationa	al Retail	Institu	utional	Mem	ber	To	tal			
Maturity	Par Amount (\$000)	Orders	Allotments	Orders	Allotments	Orders	Allotments	Orders	<b>Allotments</b>	Orders	Allotments			
1/1/2024	420	-	-	660	420	-	-	-	-	660	420			
7/1/2024	595	50	50	500	500	-	-	-	45	550	595			
1/1/2025	610	300	300	390	310	-	-	-	-	690	610			
7/1/2025	625	-	-	225	225	315	315	-	85	540	625			
1/1/2026	635	-	-	-	-	245	245	-	390	245	635			
7/1/2026	650	-	-	250	250	1,300	400	-	-	1,550	650			
1/1/2027	665	-	-	340	340	-	-	-	325	340	665			
7/1/2027	675	-	-	1,370	675	-	-	-	-	1,370	675			
1/1/2028	695	-	-	725	695	-	-	-	-	725	695			
7/1/2028	720	-	-	770	720	-	-	-	-	770	720			
1/1/2029	740	-	-	1,480	740	-	-	-	-	1,480	740			
7/1/2029	765	-	-	1,530	765	-	-	-	-	1,530	765			
1/1/2030	785	-	-	1,570	785	-	-	-	-	1,570	785			
7/1/2030	810	-	-	1,620	810	-	-	-	-	1,620	810			
1/1/2031	835	950	820	2,220	15	-	-	-	-	3,170	835			
7/1/2031	860	-	-	860	860	-	-	-	-	860	860			
1/1/2032	885	885	885	885	-	-	-	-	-	1,770	885			
7/1/2032	915	-	-	25	25	890	890	-	-	915	915			
1/1/2033	945	-	-	25	25	920	920	-	-	945	945			
7/1/2033	975	5	5	525	525	600	445	-	-	1,130	975			
1/1/2034	995	-	-	550	550	995	445	-	-	1,545	995			
7/1/2034	1,025	-	-	775	775	1,025	250	-	-	1,800	1,025			
7/1/2037	6,770	75	-	2,030	2,105	18,400	4,665	4,000	-	24,505	6,770			
7/1/2042	14,030	60	-	10,845	10,905	7,350	3,125	8,600	-	26,855	14,030			
7/1/2047	18,545	-	-	250	250	36,500	18,295	12,500	-	49,250	18,545			
7/1/2052	24,680	2,060	2,035	4,705	4,730	44,000	17,915	12,500	-	63,265	24,680			
1/1/2053	69,150	-	-	-	-	164,150	69,150	32,500	-	196,650	69,150			
Total	150,000	4,385	4,095	35,125	28,000	276,690	117,060	70,100	845	386,300	150,000			

	Orders and Allotments by Manager													
	Texas	Retail	Nationa	al Retail	Institu	ıtional	Mem	ber	Total					
Syndicate Member	Orders Allotments		Orders	<b>Allotments</b>	Orders	Allotments	Orders	<b>Allotments</b>	Orders	Allotments				
Jefferies LLC	4,020	3,905	7,080	3,815	274,070	115,920	-	845	285,170	124,485				
Barclays	-	-	-	-	-	-	26,000	-	26,000	-				
RBC Capital Markets	40	40	10,900	8,090	2,620	1,140	17,000	-	30,560	9,270				
Piper Sandler & Co	160	150	1,215	1,225	-	-	5,000	-	6,375	1,375				
Morgan Stanley	165	-	15,930	14,870	-	-	9,000	-	25,095	14,870				
Ramirez & Co						13,100 -		13,100	-					
Total	4,385	4,095	35,125	28,000	276,690	117,060	70,100	845	386,300	150,000				

	Allotments per Syndicate Member														
	Series 2022 B														
	Jefferies Barclays RBC								ndler	Morgan S	Stanley	Ramirez		Tatal Allatmanta	
Maturity	Par Amount (\$000)	<b>Allotments</b>	%	Allotments	%	<b>Allotments</b>	%	<b>Allotments</b>	%	<b>Allotments</b>	%	Allotments	%	Total Allotments	
1/1/2024	420	-	-	-	-	-	-	-	-	420	100.0%	-	-	420	
7/1/2024	595	45	7.6%	-	-	-	-	50	8.4%	500	84.0%	-	-	595	
1/1/2025	610	300	49.2%	-	-	-	-	-	-	310	50.8%	-	-	610	
7/1/2025	625	400	64.0%	-	-	-	-	-	-	225	36.0%	-	-	625	
1/1/2026	635	635	100.0%	-	-	-	-	-	-	-	-	-	-	635	
7/1/2026	650	400	61.5%	-	-	-	-	-	-	250	38.5%	-	-	650	
1/1/2027	665	325	48.9%	-	-	-	-	-	-	340	51.1%	-	-	665	
7/1/2027	675	-	-	-	-	335	49.6%	-	-	340	50.4%	-	-	675	
1/1/2028	695	-	-	-	-	665	95.7%	-	-	30	4.3%	-	-	695	
7/1/2028	720	-	-	-	-	670	93.1%	-	-	50	6.9%	-	-	720	
1/1/2029	740	370	50.0%	-	-	370	50.0%	-	-	-	-	-	-	740	
7/1/2029	765	385	50.3%	-	-	380	49.7%	-	-	-	-	-	-	765	
1/1/2030	785	395	50.3%	-	-	390	49.7%	-	-	-	-	-	-	785	
7/1/2030	810	405	50.0%	-	-	405	50.0%	-	-	-	-	-	-	810	
1/1/2031	835	720	86.2%	-	-	-	-	100	12.0%	15	1.8%	-	-	835	
7/1/2031	860	860	100.0%	-	-	-	-	-	-	-	-	-	-	860	
1/1/2032	885	885	100.0%	-	-	-	-	-	-	-	-	-	-	885	
7/1/2032	915	890	97.3%	-	-	-	-	-	-	25	2.7%	-	-	915	
1/1/2033	945	920	97.4%	-	-	-	-	25	2.6%	-	-	-	-	945	
7/1/2033	975	-	-	-	-	450	46.2%	100	10.3%	425	43.6%	-	-	975	
1/1/2034	995	400	40.2%	-	-	445	44.7%	-	-	150	15.1%	-	-	995	
7/1/2034	1,025	-	-	-	-	750	73.2%	50	4.9%	225	22.0%	-	-	1,025	
7/1/2037	6,770	5,665	83.7%	-	-	-	-	25	0.4%	1,080	16.0%	-	-	6,770	
7/1/2042	14,030	3,125	22.3%	-	-	350	2.5%	595	4.2%	9,960	71.0%	-	-	14,030	
7/1/2047	18,545	18,295	98.7%	-	-	-	-	250	1.3%	-	-	-	-	18,545	
7/1/2052	24,680	19,915	80.7%	-	-	4,060	16.5%	180	0.7%	525	2.1%	-	-	24,680	
1/1/2053	69,150	69,150	100.0%	-	-	-	-	-	-	-	-	-	-	69,150	
Total	150,000	124,485	82.99%	0	0.00%	9,270	6.18%	1,375	0.92%	14,870	9.91%	0	0.00%	150,000	

## 5. Rating Reports







## Rating Action: Moody's assigns Aaa to TDHCA's Residential Mortgage Revenue Bonds Series 2022B; outlook stable

#### 27 Jun 2022

New York, June 27, 2022 -- Moody's Investors Service has assigned a rating of Aaa to the proposed Texas Department of Housing and Community Affairs' (TDHCA) \$150M Residential Mortgage Revenue Bonds (RMRB) Series 2022B (Non-AMT) (Social Bonds). The outlook is stable. Moody's maintains Aaa ratings on all outstanding parity debt issued under the RMRB Indenture.

#### **RATINGS RATIONALE**

The Aaa rating on the Bonds reflects the strong program portfolio which consists of 100% mortgage-backed securities (MBS) and a program asset-to-debt ratio (PADR, excluding loan loss on second lien loans) of 1.48x (1.07x excluding all second lien loans) as of August 31, 2021. The rating also incorporates a sound legal structure and cash flow projections that exhibit sufficient revenues to pay timely debt service.

#### **RATING OUTLOOK**

The outlook is stable based on our expectation of continued solid financial performance of the program in the near term.

#### FACTORS THAT COULD LEAD TO AN UPGRADE OF THE RATING

Not applicable.

#### FACTORS THAT COULD LEAD TO A DOWNGRADE OF THE RATING

Substantial and sustained decrease in program PADR.

#### LEGAL SECURITY

The bonds are special, limited obligation revenue bonds of the Department payable solely from the revenues pledged under the resolution. The bonds are on parity with other obligations secured by the existing RMRB master resolution.

#### **USE OF PROCEEDS**

Proceeds of the Series 2022B bonds are expected to be primarily used to purchase GNMA MBS backed by pools of qualifying mortgages to finance the acquisition of single-family residences in the State of Texas.

#### **PROFILE**

The Residential Mortgage Revenue Bonds Program was established in 1987. The proceeds of bonds issued under this indenture are used to finance affordable residential housing to low and moderate income persons in the State of Texas. All the bonds under the indenture are secured equally by all of the mortgage loans.

#### **METHODOLOGY**

The principal methodology used in this rating was US Housing Finance Agency Single-Family Housing Methodology published in October 2019 and available at <a href="https://ratings.moodys.com/api/rmc-documents/62560">https://ratings.moodys.com/api/rmc-documents/62560</a>. Alternatively, please see the Rating Methodologies page on <a href="https://ratings.moodys.com">https://ratings.moodys.com</a> for a copy of this methodology.

#### REGULATORY DISCLOSURES

For further specification of Moody's key rating assumptions and sensitivity analysis, see the sections Methodology Assumptions and Sensitivity to Assumptions in the disclosure form. Moody's Rating Symbols and Definitions can be found on <a href="https://ratings.moodys.com/rating-definitions">https://ratings.moodys.com/rating-definitions</a>.

For ratings issued on a program, series, category/class of debt or security this announcement provides certain regulatory disclosures in relation to each rating of a subsequently issued bond or note of the same series, category/class of debt, security or pursuant to a program for which the ratings are derived exclusively from existing ratings in accordance with Moody's rating practices. For ratings issued on a support provider, this announcement provides certain regulatory disclosures in relation to the credit rating action on the support provider and in relation to each particular credit rating action for securities that derive their credit ratings from the support provider's credit rating. For provisional ratings, this announcement provides certain regulatory disclosures in relation to the provisional rating assigned, and in relation to a definitive rating that may be assigned subsequent to the final issuance of the debt, in each case where the transaction structure and terms have not changed prior to the assignment of the definitive rating in a manner that would have affected the rating. For further information please see the issuer/deal page for the respective issuer on <a href="https://ratings.moodys.com">https://ratings.moodys.com</a>.

Regulatory disclosures contained in this press release apply to the credit rating and, if applicable, the related rating outlook or rating review.

Moody's general principles for assessing environmental, social and governance (ESG) risks in our credit analysis can be found at https://ratings.moodys.com/documents/PBC\_1288235.

Please see https://ratings.moodys.com for any updates on changes to the lead rating analyst and to the Moody's legal entity that has issued the rating.

Please see the issuer/deal page on https://ratings.moodys.com for additional regulatory disclosures for each credit rating.

Jacqueline McFadyen Lead Analyst Housing Moody's Investors Service, Inc. 7 World Trade Center 250 Greenwich Street New York 10007 JOURNALISTS: 1 212 553 0376 Client Service: 1 212 553 1653

Eva Bogaty
Additional Contact

PF Healthcare JOURNALISTS: 1 212 553 0376 Client Service: 1 212 553 1653

Releasing Office: Moody's Investors Service, Inc. 250 Greenwich Street New York, NY 10007 U.S.A

JOURNALISTS: 1 212 553 0376 Client Service: 1 212 553 1653



© 2022 Moody's Corporation, Moody's Investors Service, Inc., Moody's Analytics, Inc. and/or their licensors and affiliates (collectively, "MOODY'S"). All rights reserved.

CREDIT RATINGS ISSUED BY MOODY'S CREDIT RATINGS AFFILIATES ARE THEIR CURRENT OPINIONS OF THE RELATIVE FUTURE CREDIT RISK OF ENTITIES, CREDIT COMMITMENTS, OR DEBT OR DEBT-LIKE SECURITIES, AND MATERIALS, PRODUCTS, SERVICES AND INFORMATION PUBLISHED BY MOODY'S (COLLECTIVELY, "PUBLICATIONS") MAY INCLUDE SUCH CURRENT OPINIONS. MOODY'S DEFINES CREDIT RISK AS THE RISK THAT AN ENTITY MAY NOT MEET ITS CONTRACTUAL FINANCIAL OBLIGATIONS AS THEY COME DUE AND ANY

ESTIMATED FINANCIAL LOSS IN THE EVENT OF DEFAULT OR IMPAIRMENT. SEE APPLICABLE MOODY'S RATING SYMBOLS AND DEFINITIONS PUBLICATION FOR INFORMATION ON THE TYPES OF CONTRACTUAL FINANCIAL OBLIGATIONS ADDRESSED BY MOODY'S CREDIT RATINGS. CREDIT RATINGS DO NOT ADDRESS ANY OTHER RISK, INCLUDING BUT NOT LIMITED TO: LIQUIDITY RISK, MARKET VALUE RISK, OR PRICE VOLATILITY. CREDIT RATINGS, NON-CREDIT ASSESSMENTS ("ASSESSMENTS"), AND OTHER OPINIONS INCLUDED IN MOODY'S PUBLICATIONS ARE NOT STATEMENTS OF CURRENT OR HISTORICAL FACT. MOODY'S PUBLICATIONS MAY ALSO INCLUDE QUANTITATIVE MODEL-BASED ESTIMATES OF CREDIT RISK AND RELATED OPINIONS OR COMMENTARY PUBLISHED BY MOODY'S ANALYTICS, INC. AND/OR ITS AFFILIATES. MOODY'S CREDIT RATINGS, ASSESSMENTS, OTHER OPINIONS AND PUBLICATIONS DO NOT CONSTITUTE OR PROVIDE INVESTMENT OR FINANCIAL ADVICE. AND MOODY'S CREDIT RATINGS. ASSESSMENTS. OTHER OPINIONS AND PUBLICATIONS ARE NOT AND DO NOT PROVIDE RECOMMENDATIONS TO PURCHASE. SELL. OR HOLD PARTICULAR SECURITIES. MOODY'S CREDIT RATINGS, ASSESSMENTS, OTHER OPINIONS AND PUBLICATIONS DO NOT COMMENT ON THE SUITABILITY OF AN INVESTMENT FOR ANY PARTICULAR INVESTOR, MOODY'S ISSUES ITS CREDIT RATINGS, ASSESSMENTS AND OTHER OPINIONS AND PUBLISHES ITS PUBLICATIONS WITH THE EXPECTATION AND UNDERSTANDING THAT EACH INVESTOR WILL, WITH DUE CARE, MAKE ITS OWN STUDY AND **EVALUATION OF EACH SECURITY THAT IS UNDER CONSIDERATION FOR PURCHASE,** HOLDING. OR SALE.

MOODY'S CREDIT RATINGS, ASSESSMENTS, OTHER OPINIONS, AND PUBLICATIONS ARE NOT INTENDED FOR USE BY RETAIL INVESTORS AND IT WOULD BE RECKLESS AND INAPPROPRIATE FOR RETAIL INVESTORS TO USE MOODY'S CREDIT RATINGS, ASSESSMENTS, OTHER OPINIONS OR PUBLICATIONS WHEN MAKING AN INVESTMENT DECISION. IF IN DOUBT YOU SHOULD CONTACT YOUR FINANCIAL OR OTHER PROFESSIONAL ADVISER.

ALL INFORMATION CONTAINED HEREIN IS PROTECTED BY LAW, INCLUDING BUT NOT LIMITED TO, COPYRIGHT LAW, AND NONE OF SUCH INFORMATION MAY BE COPIED OR OTHERWISE REPRODUCED, REPACKAGED, FURTHER TRANSMITTED, TRANSFERRED, DISSEMINATED, REDISTRIBUTED OR RESOLD, OR STORED FOR SUBSEQUENT USE FOR ANY SUCH PURPOSE, IN WHOLE OR IN PART, IN ANY FORM OR MANNER OR BY ANY MEANS WHATSOEVER, BY ANY PERSON WITHOUT MOODY'S PRIOR WRITTEN CONSENT.

MOODY'S CREDIT RATINGS, ASSESSMENTS, OTHER OPINIONS AND PUBLICATIONS ARE NOT INTENDED FOR USE BY ANY PERSON AS A BENCHMARK AS THAT TERM IS DEFINED FOR REGULATORY PURPOSES AND MUST NOT BE USED IN ANY WAY THAT COULD RESULT IN THEM BEING CONSIDERED A BENCHMARK.

All information contained herein is obtained by MOODY'S from sources believed by it to be accurate and reliable. Because of the possibility of human or mechanical error as well as other factors, however, all information contained herein is provided "AS IS" without warranty of any kind. MOODY'S adopts all necessary measures so that the information it uses in assigning a credit rating is of sufficient quality and from sources MOODY'S considers to be reliable including, when appropriate, independent third-party sources. However, MOODY'S is not an auditor and cannot in every instance independently verify or validate information received in the rating process or in preparing its Publications.

To the extent permitted by law, MOODY'S and its directors, officers, employees, agents, representatives, licensors and suppliers disclaim liability to any person or entity for any indirect, special, consequential, or incidental losses or damages whatsoever arising from or in connection with the information contained herein or the use of or inability to use any such information, even if MOODY'S or any of its directors, officers, employees, agents, representatives, licensors or suppliers is advised in advance of the possibility of such losses or damages, including but not limited to: (a) any loss of present or prospective profits or (b) any loss or damage arising where the relevant financial instrument is not the subject of a particular credit rating assigned by MOODY'S.

To the extent permitted by law, MOODY'S and its directors, officers, employees, agents, representatives, licensors and suppliers disclaim liability for any direct or compensatory losses or damages caused to any person or entity, including but not limited to by any negligence (but excluding fraud, willful misconduct or any other type of liability that, for the avoidance of doubt, by law cannot be excluded) on the part of, or any

contingency within or beyond the control of, MOODY'S or any of its directors, officers, employees, agents, representatives, licensors or suppliers, arising from or in connection with the information contained herein or the use of or inability to use any such information.

NO WARRANTY, EXPRESS OR IMPLIED, AS TO THE ACCURACY, TIMELINESS, COMPLETENESS, MERCHANTABILITY OR FITNESS FOR ANY PARTICULAR PURPOSE OF ANY CREDIT RATING, ASSESSMENT, OTHER OPINION OR INFORMATION IS GIVEN OR MADE BY MOODY'S IN ANY FORM OR MANNER WHATSOEVER.

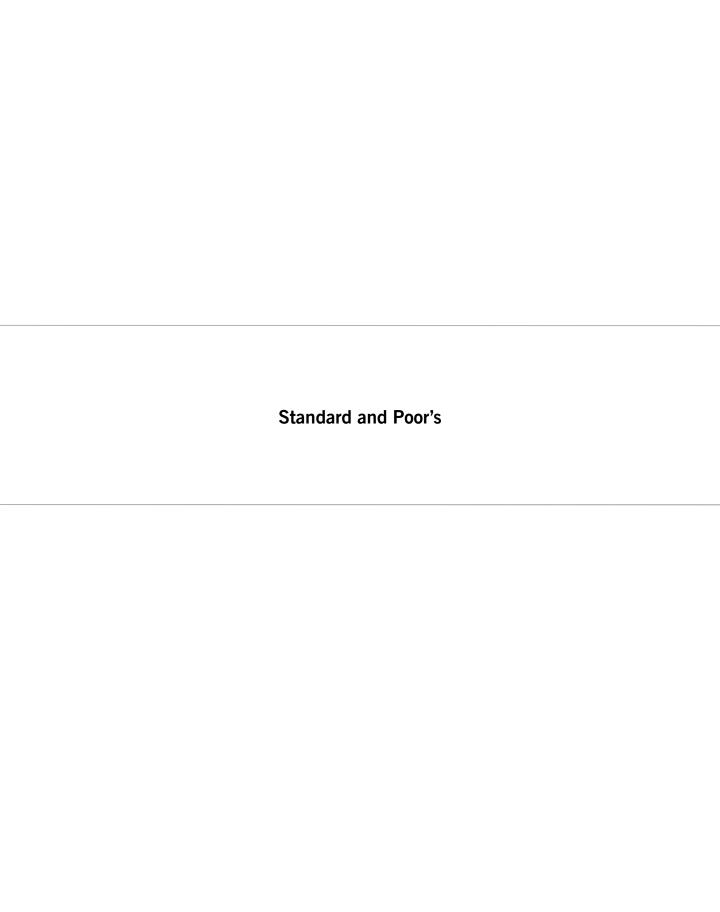
Moody's Investors Service, Inc., a wholly-owned credit rating agency subsidiary of Moody's Corporation ("MCO"), hereby discloses that most issuers of debt securities (including corporate and municipal bonds, debentures, notes and commercial paper) and preferred stock rated by Moody's Investors Service, Inc. have, prior to assignment of any credit rating, agreed to pay to Moody's Investors Service, Inc. for credit ratings opinions and services rendered by it fees ranging from \$1,000 to approximately \$5,000,000. MCO and Moody's Investors Service also maintain policies and procedures to address the independence of Moody's Investors Service credit ratings and credit rating processes. Information regarding certain affiliations that may exist between directors of MCO and rated entities, and between entities who hold credit ratings from Moody's Investors Service and have also publicly reported to the SEC an ownership interest in MCO of more than 5%, is posted annually at <a href="https://www.moodys.com">www.moodys.com</a> under the heading "Investor Relations — Corporate Governance — Director and Shareholder Affiliation Policy."

Additional terms for Australia only: Any publication into Australia of this document is pursuant to the Australian Financial Services License of MOODY'S affiliate, Moody's Investors Service Pty Limited ABN 61 003 399 657AFSL 336969 and/or Moody's Analytics Australia Pty Ltd ABN 94 105 136 972 AFSL 383569 (as applicable). This document is intended to be provided only to "wholesale clients" within the meaning of section 761G of the Corporations Act 2001. By continuing to access this document from within Australia, you represent to MOODY'S that you are, or are accessing the document as a representative of, a "wholesale client" and that neither you nor the entity you represent will directly or indirectly disseminate this document or its contents to "retail clients" within the meaning of section 761G of the Corporations Act 2001. MOODY'S credit rating is an opinion as to the creditworthiness of a debt obligation of the issuer, not on the equity securities of the issuer or any form of security that is available to retail investors.

Additional terms for Japan only: Moody's Japan K.K. ("MJKK") is a wholly-owned credit rating agency subsidiary of Moody's Group Japan G.K., which is wholly-owned by Moody's Overseas Holdings Inc., a wholly-owned subsidiary of MCO. Moody's SF Japan K.K. ("MSFJ") is a wholly-owned credit rating agency subsidiary of MJKK. MSFJ is not a Nationally Recognized Statistical Rating Organization ("NRSRO"). Therefore, credit ratings assigned by MSFJ are Non-NRSRO Credit Ratings. Non-NRSRO Credit Ratings are assigned by an entity that is not a NRSRO and, consequently, the rated obligation will not qualify for certain types of treatment under U.S. laws. MJKK and MSFJ are credit rating agencies registered with the Japan Financial Services Agency and their registration numbers are FSA Commissioner (Ratings) No. 2 and 3 respectively.

MJKK or MSFJ (as applicable) hereby disclose that most issuers of debt securities (including corporate and municipal bonds, debentures, notes and commercial paper) and preferred stock rated by MJKK or MSFJ (as applicable) have, prior to assignment of any credit rating, agreed to pay to MJKK or MSFJ (as applicable) for credit ratings opinions and services rendered by it fees ranging from JPY100,000 to approximately JPY550,000,000.

MJKK and MSFJ also maintain policies and procedures to address Japanese regulatory requirements.



S&P Global Market Intelligence

## RatingsXpress® Credit Research

## Texas Department of Housing & Community Affairs; Multifamily Multiple MBS; Single Family Multiple MBS

01-Jul-2022

Credit Profile		
US\$150.0 mil residential mtg rev bnds (f	Non-AMT) (Social Bonds) ser 2022B d	ue 07/01/2034
Long Term Rating	AA+/Stable	New
Texas Dept of Hsg & Comnty Affairs SF	MULTMBS	
Long Term Rating	AA+/Stable	Affirmed
Texas Dept of Hsg & Comnty Affairs (Re	sid Mtg Rev Bnd Trust Indenture)	
Long Term Rating	AA+/Stable	Affirmed
Texas Dept of Hsg & Comnty Affairs Tex	as Dept of Hsg & Comnty Affairs resid	l mtg rev bnds ser 88A
Long Term Rating	AA+/Stable	Affirmed
Texas Dept of Hsg & Comnty Affairs resi	id mtg rev bnds ser 1998 B dtd 11/01/	1998 due 01/01 & 07/01/2022
Long Term Rating	AA+/Stable	Affirmed
Texas Dept of Hsg & Comnty Affairs resi 07/01/2002 2018 2029 2030 & 01/01/203		998 due 01/01 & 07/01/2003-2010
Long Term Rating	AA+/Stable	Affirmed
Texas Dept of Hsg & Comnty Affairs resi 07/01/2015-2016 2022 2033	id mtg rev bnds ser 2001AB&C dtd 10	/01/2001 due 01/01/2003-2012 2033 &
Long Term Rating	AA+/Stable	Affirmed
Texas Dept of Hsg & Comnty Affairs resi	id mtg rev rfdg bnds ser 2003A dtd 07/	/01/2003 due 07/01/2013
Long Term Rating	AA+/Stable	Affirmed
Texas Dept of Hsg & Comnty Affairs resi	dential mtg rev bnds	
Long Term Rating	AA+/Stable	Affirmed
Texas Dept of Hsg & Comnty Affairs resi	dential mtg rev bnds	
Long Term Rating	AA+/Stable	Affirmed
Texas Dept of Hsg & Comnty Affairs resi	idential mtg rev bnds ser 2021A due 0	1/01/2052
Long Term Rating	AA+/Stable	Affirmed
Texas Dept of Hsg & Comnty Affairs resi	idential mtg rev bnds ser 2021B due 0	7/01/2042
Long Term Rating	AA+/Stable	Affirmed
Texas Dept of Hsg & Comnty Affairs sing 07/01/2011-2019 2024 2029 2034 2039	gle fam bnds ser 2009A dtd 08/18/200	9 due 01/01/2012-2019 2039
Long Term Rating	AA+/Stable	Affirmed
Texas Dept of Hsg & Comnty Affairs sing 07/01/2010 2014 2016-2019 2022	gle fam bnds ser 2009B dtd 08/18/200	9 due 01/01/2010-2014 2018
Long Term Rating	AA+/Stable	Affirmed
Texas Dept of Hsg & Comnty Affairs sing	gle fam bnds ser 2009C-3 due 07/01/2	041
Long Term Rating	AA+/Stable	Affirmed
Texas Dept of Hsg & Comnty Affairs sing	gle fam mtg rev bnds ser 2020A due 0	9/01/2050
Long Term Rating	AA+/Stable	Affirmed
T D : (!! 00 : 10"		

Texas Dept of Hsg & Comnty Affairs single fam mtg rev rfdg bnds

about:blank 1/4

Long Term Rating AA+/Stable Affirmed

Texas Dept of Hsg & Comnty Affairs single fam mtg rev rfdg bnds ser 2020B due 09/01/2050

\*\*Long Term Rating\*\*

AA+/Stable\*\*

Affirmed

#### **Rating Action**

S&P Global Ratings assigned its 'AA+' rating and stable outlook to **Texas Department of Housing & Community Affairs'** (TDHCA) series 2022B residential mortgage revenue bonds (RMRBs) and affirmed its 'AA+' rating on all bonds under the RMRB indenture. The outlook is stable.

TDHCA will issue the series 2022B bonds, with an expected par amount of \$150 million, to purchase Ginnie Mae mortgage-backed securities (MBS).

The series 2022B senior-lien bonds are a limited obligation of TDHCA and payable solely from, and secured by, all funds pledged under the indenture. The bonds will be on parity with approximately \$283.2 million of senior-lien bonds outstanding, as of Jan. 1, 2022. TDHCA also has \$10 million in subordinate-lien notes outstanding.

#### **Credit overview**

The rating reflects our opinion of:

- The indenture's very strong resolution cash flows, showing an opening assets-to-liabilities (A/L) parity ratio of 109.63% and projected stressed low A/L parity ratio of 103.59% when including the subordinate lien loans;
- · The bond program's cash-flow sufficiency and overcollateralization;
- The high-quality MBS assets, virtually all of which are either Ginnie Mae or Fannie Mae guaranteed; and
- The very high quality of indenture investments.

The stable outlook reflects S&P Global Ratings' opinion that the indenture will likely perform at the current rating level-specifically regarding the A/L parity ratio, asset quality, and risk profile--during the two-year outlook.

#### Environmental, social, and governance

We have analyzed environmental, social, and governance (ESG) risks relative to TDHCA's legal and operational-risk frameworks and cash-flow assumptions; we view these risks as neutral in our credit rating analysis. The rating incorporates our view of social risks, specifically health-and-safety dangers posed by COVID-19 and the related economic events that affected all affordable-housing lenders during the past two years. However, we think offsetting these risks are the overcollateralization in TDHCA's RMRB indenture and strong credit quality of its resolution collateral.

#### **Stable Outlook**

#### Downside scenario

While we find it unlikely, we could lower the rating if the indenture's A/L parity ratio were to deteriorate to near or below 100%, where full and timely payment on the bonds becomes uncertain. In addition, a negative rating action on the U.S. government could result in a lower rating on the bonds.

#### Upside scenario

We could raise the rating if, through overcollateralization, the indenture's A/L parity ratio were to increase to levels capable of satisfying our stressed loss-coverage requirements for a 'AAA' rating. In addition, a positive rating action on the U.S. government could result in a positive rating action on the bonds.

#### **Credit Opinion**

#### The indenture

TDHCA created the RMRB trust indenture in 1987 as a whole-loan indenture. As of Jan. 1, 2022, the indenture was entirely MBS with \$288.7 million of MBS assets. As of Jan. 1, 2022, the indenture's consolidated A/L parity ratio was strong with an opening parity ratio of 109.63% and a projected stressed low parity ratio of 103.59%.

about:blank 2/4

#### Legal and operational-risk framework requirements

The transaction meets the legal framework set forth in our criteria "Global Framework For Assessing Operational Risk In Structured Finance Transactions," published Oct. 9, 2014, on RatingsDirect, which focuses on the underlying security and collateral, bankruptcy risk, eligible investments, flow of funds, additional bonds, redemptions, events of default, reserves, and trustee responsibilities. The transaction also meets eligibility conditions for key transaction participants (KTP), as set forth under our criteria for assessing operational risk. The maximum potential rating for the bonds is 'AAA' based on our view of moderate severity risk of the potential effect of a disruption in KTP services on the issuer's cash flows and low portability risk, or the likelihood KTP could be replaced, if needed.

#### Federal enhancement

All underlying mortgage collateral supporting the bonds outstanding in the resolution is in the form of MBS, all of which are 'AA+' eligible under our criteria, based on full credit enhancement through a guarantee from a U.S. federal agency, such as Ginnie Mae, and U.S. government-sponsored enterprise, such as Fannie Mae and Freddie Mac.

#### Cash-flow analysis

We have analyzed consolidated indenture cash flows, which assumed S&P Global Ratings' stressed reinvestment earnings commensurate with the rating on the bonds (0.05% for the 'AA' rating category) and include a variety of stress scenarios, including nonorigination, a \$15 million withdrawal from the indenture, and several different prepayment speeds. Cash flows have a basis date of Jan. 1, 2022, excluding downpayment-assistance second-mortgage loans. In our view, cash flows demonstrate TDHCA's ability to pay full and timely debt service on the bonds through maturity or earlier redemption. The lowest A/L parity ratio, calculated in any consolidated cash-flow scenarios, is approximately 103.59% for consolidated cash flows, which is more than the 100.25% threshold, as set forth in our criteria "U.S. Federally Enhanced Housing Bonds," published Nov. 12, 2019; this is in-line with the low parity ratio calculation of 102.31% from earlier in March 2021.

#### Related Research

Through The ESG Lens 3.0: The Intersection Of ESG Credit Factors And U.S. Public Finance Credit Factors, March 2, 2022

Primary Credit Analyst: Sam Krouse, Dallas (1) 214-871-1409;

sam.krouse@spglobal.com

Secondary Contact: Joan H Monaghan, Denver + 1 (303) 721 4401;

Joan.Monaghan@spglobal.com

No content (including ratings, credit-related analyses and data, valuations, model, software or other application or output therefrom) or any part thereof (Content) may be modified, reverse engineered, reproduced or distributed in any form by any means, or stored in a database or retrieval system, without the prior written permission of Standard & Poor's Financial Services LLC or its affiliates (collectively, S&P). The Content shall not be used for any unlawful or unauthorized purposes. S&P and any third-party providers, as well as their directors, officers, shareholders, employees or agents (collectively S&P Parties) do not guarantee the accuracy, completeness, timeliness or availability of the Content. S&P Parties are not responsible for any errors or omissions (negligent or otherwise), regardless of the cause, for the results obtained from the use of the Content, or for the security or maintenance of any data input by the user. The Content is provided on an "as is" basis. S&P PARTIES DISCLAIM ANY AND ALL EXPRESS OR IMPLIED WARRANTIES, INCLUDING, BUT NOT LIMITED TO, ANY WARRANTIES OF MERCHANTABILITY OR FITNESS FOR A PARTICULAR PURPOSE OR USE, FREEDOM FROM BUGS, SOFTWARE ERRORS OR DEFECTS, THAT THE CONTENT'S FUNCTIONING WILL BE UNINTERRUPTED, OR THAT THE CONTENT WILL OPERATE WITH ANY SOFTWARE OR HARDWARE CONFIGURATION. In no event shall S&P Parties be liable to any party for any direct, incidental, exemplary, compensatory, punitive, special or consequential damages, costs, expenses, legal fees, or losses (including, without limitation, lost income or lost profits and opportunity costs or losses caused by negligence) in connection with any use of the Content even if advised of the possibility of such damages.

Credit-related and other analyses, including ratings, and statements in the Content are statements of opinion as of the date they are expressed and not statements of fact. S&P's opinions, analyses, and rating acknowledgment decisions (described below) are not recommendations to purchase, hold, or sell any securities or to make any investment decisions, and do not address the suitability of any security. S&P assumes no obligation to update the Content following publication in any form or format. The Content should not be relied on and is not a substitute for the skill, judgment and experience of the user, its management, employees, advisors and/or clients when making investment and other business decisions. S&P does not act as a fiduciary or an investment advisor except where registered as such. While S&P has obtained information from sources it believes to be reliable, S&P does not perform an audit and undertakes no duty of due diligence or independent verification of any information it receives. Rating-related publications may be published for a variety of reasons that are not necessarily dependent on action by rating committees, including, but not limited to, the publication of a periodic update on a credit rating and related analyses.

To the extent that regulatory authorities allow a rating agency to acknowledge in one jurisdiction a rating issued in another jurisdiction for certain regulatory purposes, S&P reserves the right to assign, withdraw, or suspend such acknowledgement at any

about:blank 3/4

time and in its sole discretion. S&P Parties disclaim any duty whatsoever arising out of the assignment, withdrawal, or suspension of an acknowledgment as well as any liability for any damage alleged to have been suffered on account thereof.

S&P keeps certain activities of its business units separate from each other in order to preserve the independence and objectivity of their respective activities. As a result, certain business units of S&P may have information that is not available to other S&P business units. S&P has established policies and procedures to maintain the confidentiality of certain nonpublic information received in connection with each analytical process.

S&P may receive compensation for its ratings and certain analyses, normally from issuers or underwriters of securities or from obligors. S&P reserves the right to disseminate its opinions and analyses. S&P's public ratings and analyses are made available on its Web sites, <a href="https://www.spglobal.com/ratings">www.spglobal.com/ratings</a> (free of charge) and <a href="https://www.spglobal.com/subscription">www.spglobal.com/ratings</a> (free of charge) and <a href="https://www.spglobal.com/subscription">www.spglobal.com/subscription</a>) and may be distributed through other means, including via S&P publications and third-party redistributors. Additional information about our ratings fees is available at <a href="https://www.spglobal.com/usratingsfees">www.spglobal.com/usratingsfees</a>.

Any Passwords/user IDs issued by S&P to users are single user-dedicated and may ONLY be used by the individual to whom they have been assigned. No sharing of passwords/user IDs and no simultaneous access via the same password/user ID is permitted. To reprint, translate, or use the data or information other than as provided herein, contact Client Services, 55 Water Street, New York, NY 10041; (1) 212-438-7280 or by e-mail to: research\_request@spglobal.com.

Copyright © 2022 by S&P Global Market Intelligence, a division of S&P Global Inc. All Rights Reserved.

about:blank 4/4

## 2e

## BOARD REPORT ITEM FINANCIAL ADMINISTRATION DIVISION NOVEMBER 10, 2022

Report on the Department's 4th Quarter Investment Report in accordance with the Public Funds Investment Act

#### BACKGROUND

The Department's investment portfolio consists of two distinct parts. One part is related to bond funds under trust indentures that are not subject to the Public Funds Investment Act (PFIA), and the remaining portion is related to accounts excluded from the indentures but covered by the PFIA. The Department's total investment portfolio is \$2,111,177,200 of which \$2,054,111,896 is not subject to the PFIA. This report addresses the remaining \$57,065,304 (see page 1 of the Internal Management Report) in investments covered by the PFIA. These investments are deposited in the General Fund, Housing Trust Fund, Compliance, and Housing Initiative accounts, which are all held at the Texas Treasury Safekeeping Trust Company (TTSTC), primarily in the form of overnight repurchase agreements. These investments are fully collateralized and secured by U.S. Government Securities. A repurchase agreement is the daily purchase of a security with an agreement to repurchase that security at a specific price and date, which in this case was September 1, 2022, with an effective interest rate of 2.21%. These investments safeguard principal while maintaining liquidity. The overnight repurchase agreements, subject to the PFIA, earned \$225,532 in interest during the quarter.

Below is a description of each fund group and its corresponding accounts.

- The General Fund accounts maintain funds for administrative purposes to fund expenses related to the Department's ongoing operations. These accounts contain balances related to bond residuals, fee income generated from the Mortgage Credit Certificate (MCC) Program, escrow funds, single family and multifamily bond administration fees, and balances associated with the Below Market Interest Rate (BMIR) Program.
- The State Housing Trust Fund accounts maintain funds related to programs set forth by the Housing Trust Fund funding plan. The Housing Trust Fund provides loans and grants to finance, acquire, rehabilitate, and develop decent and safe affordable housing.
- The Compliance accounts maintain funds from compliance monitoring fees and asset management fees collected from multifamily developers. The number of low income units and authority to collect these fees is outlined in the individual Land Use Restriction Agreements (LURAs) that are issued to each Developer. These fees are generated for the purpose of offsetting expenses incurred by the Department related to the monitoring and administration of these properties.

- The Housing Initiative accounts maintain funds from fees collected from Developers in connection with the Department's Tax Credit Program. The majority of fees collected are application fees and commitment fees. The authority for the collection of these fees is outlined in the Department's Multifamily Rules. These fees are generated for the purpose of offsetting expenses incurred by the Department related to the administration of the Tax Credit Program.
- The Ending Homelessness Trust Fund account maintains funds from donations collected from individuals through the Texas Department of Motor Vehicles in connection with the Department's Ending Homelessness Program. The authority for the collection of these donations is outlined in Tex. Transp. Code §502.415. These donations are collected and disbursed for the purpose of providing grants to counties and municipalities to combat homelessness.

This report is in the format required by the Public Funds Investment Act. It shows in detail the types of investments, their maturities, their carrying (face amount) values, and fair values at the beginning and end of the quarter. The detail for investment activity is on Pages 1 and 2.

During the 4<sup>th</sup> Quarter, as it relates to the investments covered by the PFIA, the carrying value increased by \$1,752,789 (see page 1) for an ending balance of \$57,065,304. The change is described below by fund groups.

General Fund: The General Fund increased by \$680,425. This consists primarily of \$1,137,705 received in multifamily bond fees, \$113,900 in MCC Fees, \$675,000 transferred from the Residential Mortgage Revenue Bond Program and \$190,000 transferred from the Single Family Bond Program, offset by disbursements including \$1,405,193 to fund the operating budget.

The State Housing Trust Fund: The Housing Trust Fund increased by \$445,712. This consists primarily of \$1,136,814 received in loan repayments offset by disbursements including \$906,568 for loans, grants, and escrow payments.

Compliance: Compliance funds decreased by \$308,992. This consists primarily of \$1,831,315 received in compliance fees offset by disbursements of \$2,183,345 transferred to fund the operating budget.

Housing Initiative: Housing Initiative funds increased by \$992,038. This consists primarily of \$2,473,983 received in fees related to tax credit activities offset by disbursements of \$1,444,570 transferred to fund the operating budget.

Ending Homelessness Fund: Ending Homelessness funds decreased by \$56,394. This consists of \$68,217 in donations and interest earnings on current investment balances, offset by disbursements of \$127,367 for grants.

## TEXAS DEPARTMENT OF HOUSING AND COMMUNITY AFFAIRS HOUSING FINANCE DIVISION

PUBLIC FUNDS INVESTMENT ACT
INTERNAL MANAGEMENT REPORT (SEC. 2256.023)
QUARTER ENDING August 31, 2022

#### Texas Department of Housing and Community Affairs Non-Indenture Investment Summary For Period Ending August 31, 2022

		Current	Current	Current	Beginning	Beginning					Ending	Ending	Change	
Investment		Interest	Purchase	Maturity	<b>Carrying Value</b>	<b>Market Value</b>	Accretions/	Amortizations/			<b>Carrying Value</b>	Market Value	In Market	Recognized
Туре	Issue	Rate	Date	Date	5/31/2022	5/31/2022	Purchases	Sales	Maturities	Transfers	8/31/2022	8/31/2022	Value	Gain
Repo Agmt	General Fund	2.21	08/31/22	09/01/22	824,384.35	824,384.35	14,663.13	0.00	0.00		839,047.48	839,047.48 -		0.00
Repo Agmt	General Fund	2.21	08/31/22	09/01/22	0.02	0.02	0.00	0.00	0.00		0.02	0.02 -		0.00
Repo Agmt	General Fund	2.21	08/31/22	09/01/22	108,390.83	108,390.83	0.00	(41,533.58)	0.00		66,857.25	66,857.25 -		0.00
Repo Agmt	General Fund	2.21	08/31/22	09/01/22	1,178,070.97	1,178,070.97	0.00	(41,083.01)	0.00		1,136,987.96	1,136,987.96 -		0.00
Repo Agmt	General Fund	2.21	08/31/22	09/01/22	2,918,114.65	2,918,114.65	548,892.16	0.00	0.00		3,467,006.81	3,467,006.81 -		0.00
Repo Agmt	General Fund	2.21	08/31/22	09/01/22	407,876.30	407,876.30	1,444.96	0.00	0.00		409,321.26	409,321.26 -		0.00
Repo Agmt	General Fund	2.21	08/31/22	09/01/22	239,967.94	239,967.94	191,507.44	0.00	0.00		431,475.38	431,475.38 -		0.00
Repo Agmt	General Fund	2.21	08/31/22	09/01/22	750,755.28	750,755.28	3,071.09	0.00	0.00		753,826.37	753,826.37 -		0.00
Repo Agmt	General Fund	2.21	08/31/22	09/01/22	75.45	75.45	3,462.38	0.00	0.00		3,537.83	3,537.83 -		0.00
	General Fund Total				6,427,635.79	6,427,635.79	763,041.16	(82,616.59)	0.00	0.00	7,108,060.36	7,108,060.36	0.00	0.00
Repo Agmt	Housing Trust Fund	2.21	08/31/22	09/01/22	333,182.82	333,182.82	52,363.18	0.00	0.00		385,546.00	385,546.00 -		0.00
Repo Agmt	Housing Trust Fund	2.21	08/31/22	09/01/22	4,224.04	4,224.04	4,102.02	0.00	0.00		8,326.06	8,326.06 -		0.00
Repo Agmt	Housing Trust Fund	2.21	08/31/22	09/01/22	994,116.48	994,116.48	40,036.46	0.00	0.00		1,034,152.94	1,034,152.94 -		0.00
Repo Agmt	General Revenue Appn	2.21	08/31/22	09/01/22	29,141.40	29,141.40	29,052.76	0.00	0.00		58,194.16	58,194.16 -		0.00
Repo Agmt	General Revenue Appn	2.21	08/31/22	09/01/22	1,527,957.57	1,527,957.57	99,048.27	0.00	0.00		1,627,005.84	1,627,005.84 -		0.00
Repo Agmt	General Revenue Appn	2.21	08/31/22	09/01/22	209,635.30	209,635.30	816,686.00	0.00	0.00		1,026,321.30	1,026,321.30 -		0.00
Repo Agmt	General Revenue Appn	2.21	08/31/22	09/01/22	189,829.10	189,829.10	255,795.92	0.00	0.00		445,625.02	445,625.02 -		0.00
Repo Agmt	General Revenue Appn	2.21	08/31/22	09/01/22	228,497.90	228,497.90	0.00	0.00	0.00		228,497.90	228,497.90 -		0.00
Repo Agmt	Housing Trust Fund-GR	2.21	08/31/22	09/01/22	122,557.52	122,557.52	0.00	0.00	0.00		122,557.52	122,557.52 -		0.00
Repo Agmt	Boostrap -GR	2.21	08/31/22	09/01/22	198,000.00	198,000.00	0.00	0.00	0.00		198,000.00	198,000.00 -		0.00
Repo Agmt	Housing Trust Fund-GR	2.21	08/31/22	09/01/22	167,702.42	167,702.42	0.00	0.00	0.00		167,702.42	167,702.42 -		0.00
Repo Agmt	Housing Trust Fund-GR	2.21	08/31/22	09/01/22	207,667.39	207,667.39	0.00	(97,610.00)	0.00		110,057.39	110,057.39 -		0.00
Repo Agmt	Boostrap -GR	2.21	08/31/22	09/01/22	2,356,500.00	2,356,500.00	0.00	(495,000.00)	0.00		1,861,500.00	1,861,500.00 -		0.00
Repo Agmt	Boostrap -GR	2.21	08/31/22	09/01/22	4,991,098.14	4,991,098.14	0.00	0.00	0.00		4,991,098.14	4,991,098.14 -		0.00
Repo Agmt	Housing Trust Fund-GR	2.21	08/31/22	09/01/22	1,774,122.35	1,774,122.35	0.00	(258,762.25)	0.00		1,515,360.10	1,515,360.10 -	0.00	0.00
	Housing Trust Fund Total				13,334,232.43	13,334,232.43	1,297,084.61	(851,372.25)	0.00	0.00	13,779,944.79	13,779,944.79	0.00	0.00
Repo Agmt	Low Income Tax Credit Prog.	2.21	08/31/22	09/01/22	10,090,002.14	10,090,002.14	0.00	(278,488.69)	0.00		9,811,513.45	9,811,513.45 -		0.00
Repo Agmt	Multi Family	2.21	08/31/22	09/01/22	993,994.28	993,994.28	50,026.98	0.00	0.00		1,044,021.26	1,044,021.26 -		0.00
Repo Agmt	Multi Family	2.21	08/31/22	09/01/22	1,213,415.22	1,213,415.22	0.00	(80,530.48)	0.00		1,132,884.74	1,132,884.74 -		0.00
	Compliance Total				12,297,411.64	12,297,411.64	50,026.98	(359,019.17)	0.00	0.00	11,988,419.45	11,988,419.45	0.00	0.00
Repo Agmt	Low Income Tax Credit Prog.	2.21	08/31/22	09/01/22	35,625.00	35,625.00	1,875.00	0.00	0.00		37,500.00	37,500.00 -		0.00
Repo Agmt	Low Income Tax Credit Prog.	2.21	08/31/22	09/01/22	2,449,331.12	2,449,331.12	0.00	(16,331.68)	0.00		2,432,999.44	2,432,999.44 -		0.00
Repo Agmt	Low Income Tax Credit Prog.	2.21	08/31/22	09/01/22	17,615,114.33	17,615,114.33	1,013,817.40	0.00	0.00		18,628,931.73	18,628,931.73 -		0.00
Repo Agmt	Low Income Tax Credit Prog.	2.21	08/31/22	09/01/22	341,095.11	341,095.11	1,253.65	0.00	0.00		342,348.76	342,348.76 -		0.00
Repo Agmt	Asset Management	2.21	08/31/22	09/01/22	2,078,207.07	2,078,207.07	0.00	(8,576.89)	0.00		2,069,630.18	2,069,630.18 -		0.00
	Housing Initiatives Total			·-	22,519,372.63	22,519,372.63	1,016,946.05	(24,908.57)	0.00	0.00	23,511,410.11	23,511,410.11	0.00	0.00
Repo Agmt	Homelessness - HB4102	2.21	08/31/22	09/01/22	733,862.59	733,862.59	0.00	(56,393.69)	0.00		677,468.90	677,468.90 -		0.00
	Homelessness - HB4102 Total				733,862.59	733,862.59	0.00	(56,393.69)	0.00	0.00	677,468.90	677,468.90	0.00	0.00
	Total Non-Indenture Related Inv	estment Sur	nmary		55,312,515.08	55,312,515.08	3,127,098.80	(1,374,310.27)	0.00	0.00	57,065,303.61	57,065,303.61	0.00	0.00

## TEXAS DEPARTMENT OF HOUSING AND COMMUNITY AFFAIRS HOUSING FINANCE DIVISION PUBLIC FUNDS INVESTMENT ACT Internal Management Report (Sec. 2256.023) Quarter Ending August 31, 2022

	Investment Type	FAIR VALUE (MARKET) @ 05/31/22	CARRYING VALUE @ 05/31/22	ACCRETION / PURCHASES	AMORTIZATION/ SALES	MATURITIES	TRANSFERS	CARRYING VALUE @ 08/31/22	FAIR VALUE (MARKET) @ 08/31/22	CHANGE IN FAIR VALUE (MARKET)	ACCRUED INT RECVBL @ 08/31/22	RECOGNIZED GAIN
NON-INDENTURE RELATED:					·			<u> </u>				
General Fund	Repurchase Agreements	6,427,635.79	6,427,635.79	763,041.16	(82,616.59)			7,108,060.36	7,108,060.36		436.37	
Housing Trust Fund	Repurchase Agreements	13,334,232.43	13,334,232.43	1,297,084.61	(851,372.25)		-	13,779,944.79	13,779,944.79		846.22	
Compliance	Repurchase Agreements	12,297,411.64	12,297,411.64	50,026.98	(359,019.17)			11,988,419.45	11,988,419.45	-	735.96	
Housing Initiatives	Repurchase Agreements	22,519,372.63	22,519,372.63	1,016,946.05	(24,908.57)			23,511,410.11	23,511,410.11		1,443.54	
Ending Homelessness Trust Fu	nd Repurchase Agreements	733,862.59	733,862.59		(56,393.69)	-		677,468.90	677,468.90	0.00	41.59	
NON-INDENTURE RELATED TO	TAL	55,312,515.08	55,312,515.08	3,127,098.80	(1,374,310.27)	0.00	0.00	57,065,303.61	57,065,303.61	0.00	3,503.68	0.00

(b) (8) The Department is in compliance with regards to investing its funds in a manner which will provide by priority the following objectives: (1) safety of principal, (2) sufficient liquidity to meet Department cash flow needs, (3) a market rate of return for the risk assumed, and (4) conformation to all applicable state statutes governing the investment of public funds including Section 2306 of the Department's enabling legislation and specifically, Section 2256 of the Texas Government Code, the Public Funds Investment Act.

Per Section 2256.007(d) of the Texas Government Code, the Public Funds Investment Act:
Scott Fletcher completed 5.0 hrs. of training on the Texas Public Funds Investment Act on August 5, 2022

—DocuSigned by:

O1FD6B9939154A Scott Fletcher Date: 11/2/2022

Director of Bond Finance

# **ACTION ITEMS**

# **ORAL PRESENTATION**

### **BOARD ACTION REQUEST**

### ASSET MANAGEMENT DIVISION

### **NOVEMBER 10, 2022**

Presentation, discussion, and possible action regarding a Material Amendment to the Housing Tax Credit Application for Hughes House (HTC #21017)

### **RECOMMENDED ACTION**

WHEREAS, Hughes House (Development) received an award of 9% Housing Tax Credits (HTCs) in 2021 for the reconstruction of 210 multifamily units in Fort Worth, Tarrant County;

**WHEREAS,** FW Hughes House, LP (Development Owner or Owner) requests approval for a reduction in the number of units from 210 to 162 with the elimination of 48 market-rate units without affecting the number of the affordable units;

**WHEREAS,** the Owner also requests approval for a reduction in the site area from 8.3969 to 4.888 acres, representing a reduction of 3.5089 acres and a 32.52% increase in residential density from 25.01 per units per acre to 33.14 units per acre;

**WHEREAS**, the Owner also requests approval for a reduction in the Common Area from 40,929 to 30,060 square feet, representing a reduction of 10,869 square feet or 26.56% from the original design represented at Application;

WHEREAS, Board approval is required for a significant modification of the site plan, reduction to the number of units, a reduction of the common area of at least 3%, and a modification of the residential density of at least 5% as directed in 10 TAC §10.405(a)(4)(A), (B), (D), (E), and (F), and in Tex. Gov't Code §2306.6712(d)(1), (2), (4), (5), and (6), and the Owner has complied with the amendment requirements therein;

WHEREAS, Board approval of this amendment does not constitute a waiver of any of the rules or statutes applicable to the 2021 9% HTC Application, including but not limited to the accessibility requirements stated in Chapter 1, Subchapter B; and

**WHEREAS**, the requested changes do not negatively affect the Development, impact the viability of the transaction, impact the scoring of the Application, or affect the amount of the tax credits awarded;

### NOW, therefore, it is hereby

**RESOLVED**, that the requested amendment for Hughes House is approved as presented at this meeting, and the Executive Director and his designees are each hereby authorized, directed, and empowered to take all necessary action to effectuate the foregoing.

### **BACKGROUND**

Hughes House received a 9% HTC award in 2021 for the reconstruction of 210 multifamily units in Fort Worth, Tarrant County. The Development was granted a reallocation of credits under force majeure at the June 2022 Board meeting. In a letter dated August 31, 2022, Mary-Margaret Lemons, the representative for the Development Owner, requested approval for a material amendment to reduce the number of units from 210 to 162 by eliminating 48 of the 65 market-rate units originally proposed, reduce the common area, and reduce the Development site acreage.

As originally proposed, the Development would be on three adjacent blocks that totaled 8.3969 acres with 11 residential buildings containing 81 one-bedroom units, 115 two-bedroom units, 10 three-bedroom units, and four four-bedroom units. 145 units will be HTC units, with 15 units at 30% Area Median Income (AMI), 58 units at 50% AMI, and 72 units at 60% AMI. The remaining 65 units were proposed to be market rate units. The proposed amendment requests a reduction in the total number of units while still maintaining the same number of HTC units and income targeting.

The proposed reduction in units eliminates a total of 48 units, all of which are market units, and include two-, three-, and four-bedroom units in nine residential buildings. These units would have been built in five townhome buildings and four walk-up buildings. The amendment request letter states that, while the development team is aware that eliminating large family units is not ideal, the developers do not believe it is best practice to house large families in mixed-use, corridor buildings where space may be insufficient for children. Also, the developers plan to construct the large family units in subsequent HTC phases of the Stop Six Choice Neighborhood revitalization project of which this Development is part. In addition to the reduction in units, because the units being eliminated were all proposed to be on the southeastern block, also known as Block C, that portion of the Development site is proposed to be eliminated from the Development site, decreasing the site acreage from 8.3969 to 4.888 acres. Additionally, the common area of the Development has decreased by more than 26% since application, from 40,929 to 30,060 square feet. The Owner pointed out that the majority of the reduction was to elevator lobbies, stairs, and corridors. Amenity spaces and other common area available to residents actually increased by approximately 3,964 square feet. Some spaces like the community and fitness rooms were reduced; however, the reductions were used to create other amenity space including a game room, package locker room, community porch, and building reception areas. However, as a result of the reduction to the number of units, the Development will be required to provide enough

common amenities to qualify for 18 points, and not 22 as required for the proposal in the original Application.

The table below compares the changes between the original and amended site plans.

	t Code §2306.6712(d)(1), (2), (4), (5), and (6) 1)(A), (B), (D), (E), and (F)
Application	Amendment
Acres: 8.3969	Acres: 4.888
Residential Density: 25.01 units/acre	Residential Density: 33.14 unit/acre (32.52% change)
Unit Mix:  1BR/1BA - 81 units  2BR/2BA - 115 units  3BR/2BA - 1 unit  3BR/2.5BA - 9 units  4BR/2BA - 1 unit  4BR/2.5BA - 3 units  Total: 210 units (145 affordable, 65 market rate)	Unit Mix:  1BR/1BA - 93 units  2BR/1BA - 44 units  2BR/2BA - 25 units  Total: 162 units (145 affordable, 17 market rate)
Net Rentable Area: 178,872 s.f.	Net Rentable Area: 127,704 s.f. (a 28.61% or 51,168 s.f. reduction)
Total Common Area: 40,929 s.f.	Revised Common Area: 30,060 s.f. (10,869 s.f. or 26.56% reduction)
Original Site Plan	Revised Site Plan
ELOCK E	E ROSECULE ST.  BLOCK A ST.  BL

The Owner believes that reducing the development scope is the best way to address construction price increases. The Owner indicated that the Development went out to bid to subcontractors on January 26, 2022, and the bid date was extended three times until April 21, 2022. However, bid responses were dismal, and specific trades had double digit percentage increases in overall project costs as well as much longer overall construction times. Additionally, recent interest rate increases by the Federal Reserve have impacted the project's borrowing capacity. The Owner indicates that the 210-unit Development is not financially feasible, and the development team did not and could not have reasonably foreseen the necessity to request a material amendment.

The Development was re-underwritten based on the proposed amendment and revised financial exhibits provided. The results of the analysis indicate the Development is still feasible with the changes to the costs and financing structure. The analysis does not result in a change to the previously awarded HTC amount of \$2 million annually.

Staff confirmed that the revised design plans and parking will continue to meet accessibility requirements. Additionally, staff reviewed the original application and scoring documentation against this amendment request and has concluded that none of the changes would have resulted in selection or threshold criteria changes that would have affected the selection of the Application in the competitive round.

Staff recommends approval of the requested material amendment to the Application.



# Real Estate Analysis Division October 13, 2022

	Add	endum to Underwritin	g Report								
TDHCA Application #:	21017	21017 Program(s): 9% HTC									
Hughes House											
Address/Location: 4830 E. Rosedale Street and 4908 E. Rosedale Street											
City: For	t Worth	County:	Tarrant	Zip:	76105						
		APPLICA	ATION HISTORY								
Report Date	PURPOSE										
10/13/22	Amendment I	Memo									
06/10/21	Original Underv	Original Underwriting Report									

### **ALLOCATION**

	Pre	evious Al	location		RECOMMENDATION					
TDHCA Program	Amount	Rate	Amort	Term	Amount	Rate	Amort	Term	Lien	
LIHTC (0% Credit)	\$2,000,000				\$2,000,000					

### **CONDITIONS STATUS**

- 1 Receipt and acceptance by Commitment:
  - Receipt of MAP Invitation Letter for FHA 221(d)(4) loan, or letter from Lender indicating the date that the HUD concept meeting was held, and confirmation that based on that meeting the Lender intends to proceed with submitting the application to HUD.

**Status:** HUD correspondence was submitted indicating that the concept meeting was held on 7/29/2021 with an invitation to proceed with a Firm Application.

### Condition cleared.

- 2 Receipt and acceptance by Cost Certification:
  - Certification that subsurface environmental investigation was performed as specified in the ESA, and if necessary, that any recommended mitigation measures were fully implemented.

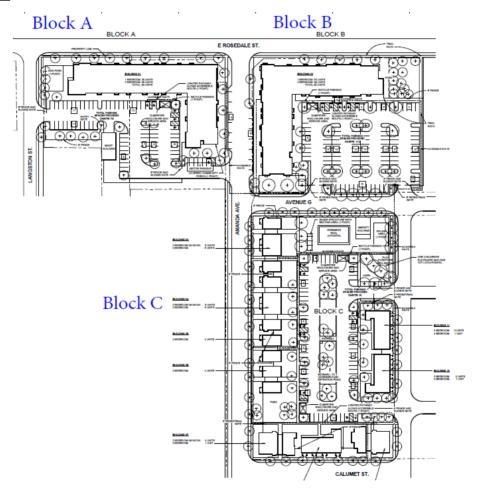
Should any terms of the proposed capital structure change or if there are material changes to the overall development plan or costs, the analysis must be re-evaluated and adjustment to the credit allocation and/or terms of other TDHCA funds may be warranted.

# **SET-ASIDES**

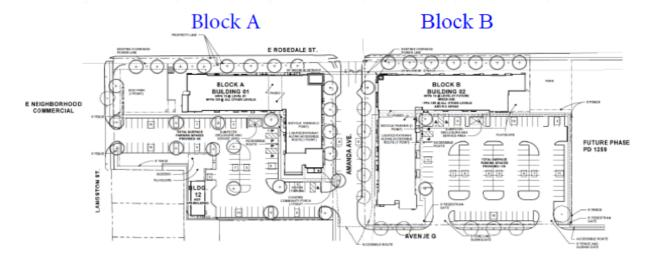
TDHCA SET-ASIDES for HTC LURA										
Income Limit	Rent Limit	Number of Units								
30% of AMI	30% of AMI	15								
50% of AMI	50% of AMI	58								
60% of AMI	60% of AMI	72								

# ANALYSIS

# Original Site Plan



### **Amended Site Plan**



Applicant is proposing changes to the application and requesting an Amendment in an effort to reduce building costs. Design of the project has been changed by reducing the total number of units from 210 to 162 units, reducing the common area of the development from 40,929 to 30,060 square feet, and reducing the development site acreage from 8.396 to 4.888 acres (eliminating Block C). The LURA will encumber 4.888 acres.

While the number of units is being reduced, the number of restricted units remains the same.

### **Operating Pro Forma**

Applicant updated original Rent Pro Forma using Program Rents updated as of 5/05/2022.

Applicant originally assumed higher market unit rents equal to the net project-based voucher rents. However, Per TDHCA rules, Underwriter changed Applicant's market unit rent assumptions to equal gross HTC 60% rents since they make up less than 15% of the mix.

Underwriter also changed Applicant's assumption of a 6.25% Vacancy & Collection Loss to 7.50% since the project is not 100% covered by rental assistance.

Applicant's updated Annual Operating Expense schedule no longer reflects previously listed franchise tax.

With the proposed changes, the project still remains feasible with a projected 1.18 DCR and projected 15 year cash flow of \$1.6M after repayment of the deferred developer fee in year 10.

### **Development Cost**

Block A and Block B will remain as part of the development, but Block C will no longer be part of the plan. Consequently, the number of parking spaces for the project has been reduced from 252 to 204 (1.3/unit), which still exceeds what is required under the approved zoning.

Building Cost increased by \$5M from the original Application due to inflation and worker shortage caused by the pandemic. Soft Costs were decreased by \$465K, which partially offset the increase.

As presented, eligible Developer Fee is overstated by \$101K.

### **Sources of Funds**

The capital structure has been revised to cover the increase in development costs. Applicant has obtained significantly more funding from the City of Fort Worth and Fort Worth Housing Solutions with 40 year, non-amortizing loans at 0.00% interest. That increased funding source has enabled a reduction in the primary permanent loan and has enabled the project to remain feasible with the lower projected NOI being generated from less units.

The allocation of 9% HTC remained the same and the equity price remained unchanged at \$0.85.

As an additional offset to increased development costs, Applicant has increased Deferred Developer Fee by \$1.9M.

Underwriter recommends no change in the original \$2,000,000 credit allocation.

Underwriter:	Deborah Willson
Manager of Real Estate Analysis:	Gregg Kazak
Director of Real Estate Analysis:	Jeanna Adams

# UNIT MIX/RENT SCHEDULE

Hughes House, Fort Worth, 9% HTC #21017

LOCATION DATA								
CITY:	Fort Worth							
COUNTY:	Tarrant							
Area Median Income	\$92,300							
PROGRAM REGION:	3							
PROGRAM RENT YEAR:	2022							

UNIT DISTRIBUTION									
# Beds	# Units	% Total	Assisted	MDL					
Eff	•	0.0%	0	0					
1	93	57.4%	31	0					
2	69	42.6%	42	0					
3	•	0.0%	0	0					
4	•	0.0%	0	0					
5	•	0.0%	0	0					
TOTAL	162	100.0%	73	-					

Pro Forma ASSUMPTIONS								
Revenue Growth	2.00%							
Expense Growth	3.00%							
Basis Adjust	130%							
Applicable Fraction	89.33%							
APP % Acquisition	4.00%							
APP % Construction	9.00%							
Average Unit Size	788 sf							

53%	Income	20%	30%	40%	50%	60%	70%	80%	MR	TOTAL
Average	# Units	-	15		58	72	-	-	17	162
Income	% Total	0.0%	9.3%	0.0%	35.8%	44.4%	0.0%	0.0%	10.5%	100.0%

								UNIT M	IIX / MON	ITHLY R	ENT SC	HEDULE									
нт	C	RENT AS			UNIT MIX			APPLICABLE PROGRAM RENT			I		CANT'S MA RENT	s	TDHCA	PRO FOR	MA RE	NTS	MA	RKET RE	NTS
Туре	Gross Rent	Туре	Gross Rent	# Units	# Beds	# Baths	NRA	Gross Rent	Utility Allow	Max Net Program Rent	Delta to Max	Rent psf	Net Rent per Unit	Total Monthly Rent	Total Monthly Rent	Rent per Unit	Rent psf	Delta to Max	Under	written	Mkt Analyst
TC 30%	\$508	PSH PBV	\$1,237	13	1	1.0	668	\$1,237	\$67	\$1,170	\$0	\$1.75	\$1,170	\$15,210	\$15,210	\$1,170	\$2	\$0	\$1,017	\$1.52	\$1,064
TC 30%	\$508	PBV	\$1,237	2	1	1.0	668	\$1,237	\$67	\$1,170	\$0	\$1.75	\$1,170	\$2,340	\$2,340	\$1,170	\$2	\$0	\$1,017	\$1.52	\$1,064
TC 50%	\$848	PBV	\$1,237	16	1	1.0	668	\$1,237	\$67	\$1,170	\$0	\$1.75	\$1,170	\$18,720	\$18,720	\$1,170	\$2	\$0	\$1,017	\$1.52	\$1,064
TC 60%	\$1,017	0		53	1	1.0	668	\$1,017	\$67	\$950	\$0	\$1.42	\$950	\$50,350	\$50,350	\$950	\$1	\$0	\$1,017	\$1.52	\$1,064
MR		0		9	1	1.0	668	\$0	\$67		NA	\$1.52	\$1,017	\$9,153	\$9,153	\$1,017	\$2	NA	\$1,017	\$1.52	\$1,064
TC 50%	\$1,017	PBV	\$1,474	28	2	2.0	945	\$1,474	\$79	\$1,395	\$0	\$1.48	\$1,395	\$39,060	\$39,060	\$1,395	\$1	\$0	\$1,221	\$1.29	\$1,269
TC 60%	\$1,221	0		12	2	2.0	945	\$1,221	\$79	\$1,142	\$0	\$1.21	\$1,142	\$13,704	\$13,704	\$1,142	\$1	\$0	\$1,221	\$1.29	\$1,269
MR		0		4	2	2.0	945	\$0	\$79		NA	\$1.29	\$1,221	\$4,884	\$4,884	\$1,221	\$1.29	NA	\$1,221	\$1.29	\$1,269
TC 50%	\$1,017	PBV	\$1,474	14	2	2.0	960	\$1,474	\$79	\$1,395	\$0	\$1.45	\$1,395	\$19,530	\$19,530	\$1,395	\$1	\$0	\$1,221	\$1.27	\$1,269
TC 60%	\$1,221	0		7	2	2.0	960	\$1,221	\$79	\$1,142	\$0	\$1.19	\$1,142	\$7,994	\$7,994	\$1,142	\$1	\$0	\$1,221	\$1.27	\$1,269
MR		0		4	2	2.0	960	\$0	\$79		NA	\$1.27	\$1,221	\$4,884	\$4,884	\$1,221	\$1	NA	\$1,221	\$1.27	\$1,269
TOTALS/AVE	RAGES:			162			127,704				\$0	\$1.46	\$1,147	\$185,829	\$185,829	\$1,147	\$1.46	\$0	\$1,104	\$1.40	\$1,151

ANNUAL POTENTIAL GROSS RENT: \$2,229,948 \$2,229,948

# **STABILIZED PRO FORMA**

		STABILIZED FIRST YEAR PRO FORMA														
		COMPA	RABLES			AP	PLICANT		PRIOR F	REPORT		TDHC	A		VAF	RIANCE
	Datab	ase	Local Comps		% EGI	Per SF	Per Unit	Amount	Applicant	TDHCA	Amount	Per Unit	Per SF	% EGI	%	\$
POTENTIAL GROSS RENT						\$1.46	\$1,147	\$2,229,948	\$2,951,592	\$3,011,508	\$2,229,948	\$1,147	\$1.46		0.0%	\$0
Laundry, Vending, Deposit Forfeitures						•	\$5.00	\$9,720	13,424				-	•		
Total Secondary Income							\$5.00			13,424	\$9,720	\$5.00			0.0%	\$0
POTENTIAL GROSS INCOME								\$2,239,668	\$2,965,016	\$3,024,932	\$2,239,668		•		0.0%	\$0
Vacancy & Collection Loss							7.5% PGI	(167,975)	(222,376)	(226,870)	(167,975)	7.5% PGI			0.0%	-
Rental Concessions								ı							0.0%	-
EFFECTIVE GROSS INCOME								\$2,071,693	\$2,742,640	\$2,798,062	\$2,071,693				0.0%	\$0
General & Administrative	\$85,748	\$529/Unit	\$86,640	\$535	3.96%	\$0.64	\$506	\$82,046	\$113,096	\$115,949	\$85,748	\$529	\$0.67	4.14%	-4.3%	(3,702)
Management	\$73,204	3.6% EGI	\$68,259	\$421	3.09%	\$0.50	\$395	\$63,928	\$96,990	\$97,932	\$72,509	\$448	\$0.57	3.50%	-11.8%	(8,581)
Payroll & Payroll Tax	\$218,562	\$1,349/Unit	\$222,399	\$1,373	10.98%	\$1.78	\$1,404	\$227,380	\$287,980	\$287,980	\$227,380	\$1,404	\$1.78	10.98%	0.0%	-
Repairs & Maintenance	\$113,479	\$700/Unit	\$126,744	\$782	6.50%	\$1.06	\$832	\$134,740	\$143,094	\$136,500	\$105,300	\$650	\$0.82	5.08%	28.0%	29,440
Electric/Gas	\$38,936	\$240/Unit	\$22,643	\$140	5.14%	\$0.83	\$657	\$106,434	\$36,444	\$36,444	\$106,434	\$657	\$0.83	5.14%	0.0%	-
Water, Sewer, & Trash	\$117,774	\$727/Unit	\$153,333	\$946	5.18%	\$0.84	\$663	\$107,406	\$154,523	\$198,765	\$117,774	\$727	\$0.92	5.68%	-8.8%	(10,368)
Property Insurance	\$58,953	\$0.46 /sf	\$67,311	\$416	11.73%	\$1.90	\$1,500	\$243,000	\$105,000	\$105,000	\$243,000	\$1,500	\$1.90	11.73%	0.0%	-
Property Tax (@ 0%) 2.7432	\$177,436	\$1,095/Unit	\$158,521	\$979	0.00%	\$0.00	\$0	\$0	\$0	\$0	\$0	\$0	\$0.00	0.00%	0.0%	-
Reserve for Replacements					2.74%	\$0.44	\$350	\$56,700	\$73,500	\$73,500	\$56,700	\$350	\$0.44	2.74%	0.0%	-
Supportive Services					0.00%	\$0.00	\$0	\$0	\$0	\$0	\$0	\$0	\$0.00	0.00%	0.0%	-
TDHCA Compliance fees (\$40/HTC unit)					0.31%	\$0.05	\$40	\$6,480	\$5,800	\$5,800	\$5,800	\$36	\$0.05	0.28%	11.7%	680
Security					0.00%	\$0.00	\$0	\$0	\$101,228	\$101,228	\$0	\$0	\$0.00	0.00%	0.0%	-
Franchise Tax					0.00%	\$0.00	\$0	\$0	\$0	\$0	\$0	\$0	\$0.00	0.00%	0.0%	-
Annual Ground Lease					0.00%	\$0.00	\$1	\$100	\$100	\$100	\$100	\$1	\$0.00	0.00%	0.0%	-
Supportive Service Staff Payroll					0.99%	\$0.16	\$127	\$20,600	\$72,372	\$72,372	\$20,600	\$127	\$0.16	0.99%	0.0%	-
TOTAL EXPENSES					50.63%	\$8.21	\$6,474	\$1,048,814	\$1,117,755	\$1,159,198	\$1,041,345	\$6,428	\$8.15	50.27%	0.7%	\$ 7,469
NET OPERATING INCOME ("NOI")					49.37%	\$8.01	\$6,314	\$1,022,879	\$1,624,885	\$1,638,864	\$1,030,347	\$6,360	\$8.07	49.73%	-0.7%	\$ (7,469)

CONTROLLABLE EXPENSES	\$4,062/Unit	\$3,967/Unit
-----------------------	--------------	--------------

#### CAPITALIZATION / TOTAL DEVELOPMENT BUDGET / ITEMIZED BASIS

									DEBT / GRA	NT SOURC	ES						
			APPLI	CANT'S PROP	OSED DEBT	GRANT ST	TRUCTURE				AS UNDERWRITTEN DEBT/GRANT STRUCTURE						
		Cumulat	tive DCR						Prior Und	lerwriting						Cur	nulative
DEBT (Must Pay)	Fee	UW	Арр	Pmt	Rate	Amort	Term	Principal	Applicant	TDHCA	Principal	Term	Amort	Rate	Pmt	DCR	LTC
Mason Joseph FHA 221(d)(4)	0.35%	1.19	1.18	867,428	4.65%	40	40	\$14,800,000	\$25,421,000	\$25,421,000	\$14,800,000	40	40	4.65%	\$867,428	1.18	26.8%
City of Fort Worth CDBG		1.19	1.18		0.00%	0	0	\$0	\$500,000	\$500,000	\$0	0	0	0.00%		1.18	0.0%
City of Fort Worth HOME		1.19	1.18		0.00%	0	40	\$1,000,000	\$500,000	\$500,000	\$1,000,000	40	0	0.00%		1.18	1.8%
Fort Worth Housing Solutions (CNI)		1.19	1.18		0.00%	0	40	\$10,000,000	\$5,757,472	\$5,757,472	\$10,000,000	40	0	0.00%		1.18	18.1%
CASH FLOW DEBT / GRANTS																	
Fort Worth Housing Solutions		1.19	1.18		0.00%	0	0	\$9,608,515	\$2,500	\$2,500	\$9,608,515	0	0	0.00%		1.18	17.4%
City of Fort Worth UDAG		1.19	1.18		0.00%	0	40	\$150,000	\$150,000	\$150,000	\$150,000	40	0	0.00%		1.18	0.3%
Fort Worth HFC PSH		1.19	1.18		0.00%	0	40	\$325,000	\$325,000	\$325,000	\$325,000	40	0	0.00%		1.18	0.6%
FWHS		1.19	1.18		0.00%	0	0	\$0	\$380,000	\$380,000	\$0	0	0	0.00%		1.18	0.0%
Cavile PFC		1.19	1.18		3.35%	0	40	\$529,729	\$530,000	\$530,000	\$529,729	40	0	3.35%		1.18	1.0%
•				\$867,428	TOTAL	DEBT / GRA	ANT SOURCES	\$36,413,244	\$33,565,972	\$33,565,972	\$36,413,244		TOTAL D	EBT SERVICE	\$867,428	1.18	65.9%
NET CASH ELOW		\$162 010	\$155 <i>A</i> 51								ΔΡΡΙ ΙΟΔΝΤ	NET OPERA	TING INCOME	\$1,022,870	\$155.451	NET CASE	LELOW

						EQUITY SOURCES								
	APPLICANT'S P	APPLICANT'S PROPOSED EQUITY STRUCTURE						AS UNDERWRITTEN EQUITY STRUCTURE						
		Annual Credit				Prior Underwriting			Credit			Annual Credits		
EQUITY / DEFERRED FEES	DESCRIPTION	% Cost	Credit	Price	Amount	Applicant	TDHCA	Amount	Price	Annual Credit	% Cost	per Unit	Allocation	on Method
Enterprise	LIHTC Equity	30.7%	\$2,000,000	0.85	\$16,996,600	\$17,398,260	\$17,398,260	\$16,996,600	\$0.85	\$2,000,000	30.7%	\$12,346	Applicar	nt Request
FWAI, Inc. and MBS, Inc.	Deferred Developer Fees	3.8%	(31%	Deferred)	\$2,104,547	\$244,725	\$244,725	\$1,876,249	(28% D	eferred)	3.4%	Total Develo	per Fee:	\$6,670,270
Additional (Excess) Funds Req'd		0.0%						\$0			0.0%			
TOTAL EQUITY SOURCES		34.5%			\$19,101,147	\$17,642,985	\$17,642,985	\$18,872,849			34.1%			
TOTAL CAPITALIZATION					\$55,514,391	\$51,208,957	\$51,208,957	\$55,286,093			15-Yr	Cash Flow after De	eferred Fee:	\$1,574,885

						DEVEL OF	MENT COS	T/ITEMI7E	D DAGIC					
		ADDI ICAN	T COST / P	ASIS ITEMS		DEVELOR	WENT COS	I / II CIVIIZE		COST / BASI	e ITEME		COST	/ARIANCE
	Eligible		1 0031 / 6/	HOIO II EIVIO		Prior Und	onwriting		IDHCA	COST / BASI	Eligibl	. Pacie	C031 V	ARIANCE
	Eligibii	New Const.	ł			Prior Und	erwriting				New Const.	e Dasis		
	Acquisition	Rehab		Total Costs	1	Applicant	TDHCA		<b>Total Costs</b>		Rehab	Acquisition	%	\$
Land Acquisition		-		\$3,270 / Unit	\$529,729	\$910,000	\$910,000	\$529,729	\$3,270 / Unit				0.0%	\$0
Building Acquisition	\$0			\$ / Unit	\$0	\$0	\$0	\$0	\$ / Unit			\$0	0.0%	\$0
Off-Sites				\$ / Unit	\$0	\$0	\$0	\$0	\$ / Unit				0.0%	\$0
Site Work		\$3,175,588		\$19,602 / Unit	\$3,175,588	\$4,590,000	\$4,590,000	\$3,175,588	\$19,602 / Unit		\$3,175,588		0.0%	\$0
Site Amenities		\$544,524		\$3,361 / Unit	\$544,524	\$473,000	\$473,000	\$359,855	\$2,221 / Unit		\$359,855		51.3%	\$184,669
Commercial Space (12,404 sf)		\$0		\$9,185 / Unit	\$1,488,000	\$960,070	\$960,070	\$1,488,000	\$9,185 / Unit		\$0		0.0%	\$0
Building Cost		\$28,662,402	\$224.44 /sf	\$176,928/Unit	\$28,662,402	\$23,652,400	\$24,830,129	\$28,847,072	\$178,068/Unit	\$225.89 /sf	\$28,847,072		-0.6%	(\$184,670)
Contingency		\$1,074,333	3.32%	4.80%	\$1,625,564	\$1,612,757	\$1,612,757	\$1,625,564	4.80%	3.32%	\$1,074,333		0.0%	\$0
Contractor Fees		\$4,263,170	12.74%	12.65%	\$4,491,568	\$4,028,798	\$4,028,798	\$4,491,568	12.65%	12.74%	\$4,263,170		0.0%	\$0
Soft Costs	0	\$3,838,054		\$28,186 / Unit	\$4,566,085	\$5,031,150	\$5,031,150	\$4,566,085	\$28,186 / Unit		\$3,838,054	\$0	0.0%	\$0
Financing	0	\$871,167		\$12,793 / Unit	\$2,072,404	\$2,212,268	\$2,212,268	\$2,072,404	\$12,793 / Unit		\$871,167	\$0	0.0%	\$0
Developer Fee	\$0	\$6,465,616	15.24%	15.04%	\$6,688,816	\$5,892,514	\$5,892,514	\$6,670,270	15.00%	15.00%	\$6,364,386	\$0	0.3%	\$18,546
Reserves				9 Months	\$1,459,958	\$1,846,000	\$1,846,000	\$1,459,958	9 Months				0.0%	\$0
TOTAL HOUSING DEVELOPMENT COST (UNADJUSTED BASIS	\$0	\$48,894,854		\$341,387 / Unit	\$55,304,638	\$51,208,957	\$52,386,686	\$55,286,094	\$341,272 / Unit		\$48,793,625	\$0	0.0%	\$18,545
Acquisition Cost	\$0				\$0	\$0								
Contingency		\$0			\$0	\$0								
Contractor's Fee		\$0			\$0	\$0								
Financing Cost		\$0												
Developer Fee	\$0	(\$101,230)	15.00%	15.00%	(\$18,546)	\$0								
Reserves					\$0	\$0								
ADJUSTED BASIS / COST	\$0	\$48,793,624		\$341,272/unit	\$55,286,093	\$51,208,957	\$52,386,686	\$55,286,094	\$341,272/unit		\$48,793,625	\$0	0.0%	(\$1)
TOTAL HOUSING DEVELOPMENT COSTS (Applicant's Uses are within 5% of TDHCA Estimate)						\$55,28	6,093							

### CAPITALIZATION / DEVELOPMENT COST BUDGET / ITEMIZED BASIS ITEMS

		CREDIT CALCULATI	ON ON QUALIFIED I	BASIS		
	Арр	licant	TDHCA			
	Acquisition	Construction Rehabilitation	Acquisition	Construction		
ADJUSTED BASIS	\$0	\$48,793,624	\$0	\$48,793,625		
Deduction of Federal Grants	\$0	\$0	\$0	\$0		
TOTAL ELIGIBLE BASIS	\$0	\$48,793,624	\$0	\$48,793,625		
High Cost Area Adjustment		130%		130%		
TOTAL ADJUSTED BASIS	\$0	\$63,431,711	\$0	\$63,431,713		
Applicable Fraction	89.33%	89.33%	89%	89%		
TOTAL QUALIFIED BASIS	\$0	\$56,660,576	\$0	\$56,660,577		
Applicable Percentage	4.00%	9.00%	4.00%	9.00%		
ANNUAL CREDIT ON BASIS	0	\$5,099,452	\$0	\$5,099,452		
CREDITS ON QUALIFIED BASIS	\$5.0	99.452	\$5.0	99.452		

	ANNUAL CREDIT	CALCULATION BASED	FINAL	ANNUAL L	IHTC ALLOCATION		
	ON APF	PLICANT BASIS	Credit Price	\$0.8498	Variance t	o Request	
Method	Annual Credits	Proceeds	Credit Alle	ocation	Credits	Proceeds	
Eligible Basis	\$5,099,452	\$43,336,671					
Needed to Fill Gap	\$2,220,779	\$18,872,849					
Applicant Request	\$2,000,000	\$16,996,600	\$2,000,	000	\$0	\$0	

	BUII	LDING COS	T ESTIMAT	E	
CATE	GORY	FACTOR	UNITS/SF	PER SF	
Base Cost:	Comb	ination	127,704 SF	\$111.13	14,191,418
Adjustments					
Exterior Wall I	Finish	5.08%		5.64	\$720,587
Elderly		0.00%		0.00	0
9-Ft. Ceilings		3.63%		4.04	515,816
Roof Adjustme	ent(s)			1.90	243,000
Subfloor				0.22	28,414
Floor Cover				3.82	487,370
Enclosed Corr	ridors	\$102.68	13,586	10.92	1,394,976
Balconies		\$27.60	2,914	0.63	80,428
Plumbing Fixt	ures	\$1,610	75	0.95	120,750
Rough-ins		\$600	324	1.52	194,400
Built-In Applia	nces	\$2,950	162	3.74	477,900
Exterior Stairs		\$2,460	4	0.08	9,840
Heating/Coolin	ng			2.34	298,827
Storage Space	Э	\$102.68	1,374	1.10	141,079
Carports		\$12.25	0	0.00	0
Garages			0	0.00	0
Common/Sup	port Area	\$115.99	13,848	12.58	1,606,284
Elevators		\$132,900	2	2.08	265,800
Metal Package:				5.84	745,165
Fire Sprinklers	3	\$2.59	156,512	3.17	405,366
SUBTOTAL				171.71	21,927,419
Current Cost Mu	Itiplier	1.00		0.00	0
Local Multiplier		1.00		0.00	0
Reserved					0
TOTAL BUILDIN	IG COSTS			171.71	\$21,927,419
Plans, specs, surv	ey, bldg permits	3.30%		(5.67)	(\$723,605)
Contractor's OH	& Profit	11.50%		(19.75)	(2,521,653)
NET BUILDING	COSTS		\$115,322/unit	\$146.29/sf	\$18,682,161

# **Long-Term Pro Forma**

	Growth Rate	Year 1	Year 2	Year 3	Year 4	Year 5	Year 10	Year 15	Year 20	Year 25	Year 30	Year 35	Year 40
EFFECTIVE GROSS INCOME	2.00%	\$2,071,693	\$2,113,127	\$2,155,389	\$2,198,497	\$2,242,467	\$2,475,865	\$2,733,555	\$3,018,065	\$3,332,188	\$3,679,005	\$4,061,919	\$4,484,686
TOTAL EXPENSES	3.00%	\$1,048,814	\$1,079,639	\$1,111,376	\$1,144,052	\$1,177,696	\$1,361,453	\$1,574,080	\$1,820,135	\$2,104,895	\$2,434,475	\$2,815,957	\$3,257,548
NET OPERATING INCOME ("NO	OI")	\$1,022,879	\$1,033,488	\$1,044,013	\$1,054,445	\$1,064,771	\$1,114,412	\$1,159,475	\$1,197,931	\$1,227,293	\$1,244,530	\$1,245,961	\$1,227,138
EXPENSE/INCOME RATIO		50.6%	51.1%	51.6%	52.0%	52.5%	55.0%	57.6%	60.3%	63.2%	66.2%	69.3%	72.6%
MUST -PAY DEBT SERVICE													
TOTAL DEBT SERVICE		\$867,428	\$866,973	\$866,495	\$865,995	\$865,472	\$862,456	\$858,652	\$853,854	\$847,804	\$840,173	\$830,550	\$818,412
DEBT COVERAGE RATIO		1.18	1.19	1.20	1.22	1.23	1.29	1.35	1.40	1.45	1.48	1.50	1.50
													,
ANNUAL CASH FLOW		\$155,451	\$166,515	\$177,518	\$188,449	\$199,300	\$251,957	\$300,823	\$344,077	\$379,490	\$404,357	\$415,412	\$408,726
Deferred Developer Fee Balance	)	\$1,720,798	\$1,554,283	\$1,376,765	\$1,188,316	\$989,016	\$0	\$0	\$0	\$0	\$0	\$0	\$0
<b>CUMULATIVE NET CASH FLOV</b>	V	\$0	\$0	\$0	\$0	\$0	\$166,650	\$1,574,885	\$3,211,419	\$5,041,680	\$7,018,558	\$9,079,765	\$11,144,741

Attn: Rosalio Banuelos, Director Multifamily Asset Division Texas Department of Housing & Community Affairs

221 E. 11<sup>th</sup> Street Austin. TX 78701-2410



Re: Hughes House (21017) - Request for Material Amendment to Reduce Total Number of Units

Dear Mr. Banuelos:

Please accept this letter and the attached documentation on behalf of FW Hughes House, LP as a formal request for a material amendment pursuant to Section 10.405(a) of the Post Award and Asset Management Requirements.

By way of background, Fort Worth Housing Solutions (FWHS) and McCormack Baron Salazar, Inc. (MBS) received a \$2MM 9% housing tax credit allocation in 2021 for Hughes House, a proposed 210-unit development in the Stop Six Neighborhood of Fort Worth. Hughes House is the second of six phases of the Stop Six Choice Neighborhood Initiative (CNI), for which a \$35M Choice Neighborhood Implementation grant from the US Department of Housing and Urban Development (HUD) was awarded FWHS to redevelop the former Cavile Public Housing site into a mixed-income community. The amount set aside from the CNI grant for the development of new rental housing is \$24,500,000, which will be allocated across multiple mixed-income phases.

### Summary of Requested Amendment

Given unprecedented market conditions in the construction industry, Hughes House was granted a Force Majeure at the June 2022 TDHCA Board Meeting, which extended the Placement in Service deadline to December 31, 2024 following a swap of the 2021 9% tax credit award for 2022 tax credits. The Development Team has been diligently working to close the Hughes House deal as proposed and awarded. However, given circumstance with market conditions, we are respectfully requesting a material amendment to the application to reduce the total number of units from 210 to 162 units, to reduce the common area of the development, and to reduce the development site acreage.

### **Development Summary & Description of Request**

Summary of Original Proposal

Below are the Unit and Income Distributions for the 210-unit development as originally awarded, per the underwriting report issued on June 10, 2021.

Table 1 – Hughes House 2021 Tax Credit Application

U	NIT DISTRIBL		IN	ICOME DISTRIBU	TION
# Beds	# Units	% Total	Income	# Units	% Total
Eff	-	0%	20%	-	0%
1	81	39%	30%	15	7%
2	115	55%	40%	-	0%
3	10	5%	50%	58	28%
4	4	2%	60%	72	34%
			70%	-	
			80%	-	
			MR	65	31%
TOTAL	210	100%	TOTAL	210	100%

Hughes House originally proposed a majority of one- and two-Bedroom units and only 14 three- and four-Bedroom units. Additionally, 145 units were LIHTC units, with 15 units at 30% AMI, 58 units at 50% AMI, and 72 units at 60% AMI. The remaining 65 units were market rate units.

Additionally, the tax credit application proposed to construct Hughes House on three adjacent (3) blocks that totaled 8.3969 acres. The proposed development was comprised of two (2), mixed-use, elevator served buildings, four (4) walk up buildings, and five (5) townhome buildings.

### Amendment Request

The amendment respectfully requests a reduction in the total number of units from 210 to 162 units. Please note that Hughes House will maintain the same number of affordable LIHTC units, 145, and the number of units at each income level will not change. Below is a proposed Unit and Income Distribution table showing the change.

Table 2 – Hughes House 2022 Amendment Request

UI	NIT DISTRIBL	JTION	ll I	NCOME DISTRIBL	JTION
# Beds	# Units	% Total	Income	# Units	% Total
Eff	-	0%	20%	-	0%
1	93	57%	30%	15	9%
2	69	43%	40%	-	0%
3	0	0%	50%	58	36%
4	0	0%	60%	72	44%
			70%	-	
			80%	-	
			MR	17	11%
TOTAL	162	100%	TOTAL	162	100%

The reduction in units eliminates a total of 48 units, all of which are market units, and which are comprised of two, three, and four-bedroom units. These units would have been built in the five (5) townhome and four (4) walk up buildings on Block C. While the development team is aware that eliminating large family units is not ideal, neither FWHS nor MBS believe is best practice to house large families in mixed-use, corridor buildings where space may be insufficient for children. However, it is important to note that FWHS and MBS will construct the large family units in subsequent tax credit phases of the Stop Six Choice Neighborhood. The development as proposed will reduce the number of market rate units from 65 to 17 units.

Because the units being eliminated were all on the southeastern block, also known as Block C, that portion of the development site is proposed to be eliminated from the LURA encumbered development site. The original site acreage was 8.3969, and now is proposed to be 4.888 acres.

Additionally, the common area of the development has decreased by more than 3% since application, from 40,929 to 30,060. However, as detailed in Table 3 below, the majority of the reduction was to elevator lobbies, stairs, and corridors. Amenity spaces and other common area available to residents actually increased by approximately 3,964 square feet. Specifically, amenity spaces for residents were redesigned to add amenity space into Building 2. Some spaces like the community and fitness rooms were reduced; however, the reductions were used to create other amenity space including a game room, package locker room, community porch, a paseo and building reception areas.

Table 3 – Common Area Reduction Summary

Reduction Summary - Common Area	Change	Original Application	Amendment
Elevator Lobbies - Buildings 1 and 2	(2,399)	4,635	2,236
Stairs - Buildings 1 and 2	(1,049)	3,101	2,052
Corridors - Buildings 1 and 2	(4,194)	17,688	13,494
Corridors - Buildings 3-9 (Bldgs Eliminated)	(5,461)	5,461	-
Amenity Building - Block C (Block Eliminated from Site)	(1,454)	1,454	-
Other Spaces - Employee Space	(273)	2,222	1,949
Other Spaces - Resident Space/Amenities	3,964	6,367	10,331
Total Common Area	(10,869)	40,929	30,060

Finally, the reduced total number of units, 162, requires a lesser level of Common Amenities pursuant to Section 11.101(b)(5) of the Qualified Allocation Plan (QAP). Therefore, we request acknowledgment that the development will be required to provide enough amenities to qualify for 18 points, and not 22 as required for the proposal in the original application.

### Reason and Good Cause for Amendment Request

While requesting a material amendment is not the development team's preferred approach, FWHS and MBS believe that reducing the development scope is the best way to address construction price increases felt industry wide. As noted in the Force Majeure request, Hughes House went out to bid to subcontractors on January 26, 2022. The bid date was extended three (3) times until April 21, 2022; however, bid responses were dismal and specific trades had double digit percentage increases in overall project costs as well as much longer overall construction times. Construction cost increases are a direct result of labor and material shortages occurring on a national and global level. Price inflation has also added additional stress to construction pricing. Lastly, recent interest rate increases by the Federal Reserve have impacted the project's borrowing capacity.

Prior to submitting this amendment request, the development team, including the project architect and general contractor spent a substantial amount of time value engineering to reduce construction costs. However, the industry conditions mentioned above proved too great a challenge and significantly impacted the original project's financial feasibility. Prior to submitting a LIHTC application in 2021, the General Contractor provided construction estimates for Hughes House. The 210-unit development was financially feasible. The development team did not and could not have reasonably foreseen the necessity to request a material amendment.

Both FWHS and MBS believe the best course is to reduce the unit count and deliver a smaller development. While not ideal, by reducing the unit count by 48 units and eliminating nine (9) smaller buildings, the project team will still be able to deliver the 145 affordable units originally committed and can continue to deliver a mixed-income development by providing 17 market rate units to the Stop Six Neighborhood. Additionally, although Common Area as defined by TDHCA decreased, actual space available to residents increased.

### Project Documents for Amendment Consideration

The following revised application documents are included for staff's consideration:

- 1. Amendment Fee \$2,500 A check for the Amendment Fee was mailed to TDHCA, and a copy of the check and a payment receipt are attached.
- 2. Architectural Item
  - a. Architectural Plans
  - b. Architect Certifications
- 3. Financing Exhibits

- a. Rent Schedule
- b. Utility Allowance Schedule
- c. Annual Operating Expenses
- d. 15 Year Rental Housing Operating Pro Forma
- e. Development Cost Schedule
- f. Schedule of Sources of Funds
- 4. Financing Letters Provided for all sources. Where a source has changed since the original application, an updated commitment letter is provided.
- 5. Survey Original survey provided showing the original site and outlining which portion of the site is proposed to be eliminated from the development plan.

FWHS and MBS are excited about the opportunity to bring new, high-quality mixed-income housing to assist in the revitalization of the historic Stop Six neighborhood. We are appreciative of TDHCA's consideration of these changes that will permit the delivery of this needed housing. If you have any questions or need any additional information, please feel free to contact me at (817) 333-3401 or mmlemons@fwhs.org.

Sincerely,

Mary-Margaret Lemons

President



October 26, 2022

Mr. Bobby Wilkinson Executive Director Texas Department of Housing & Community Affairs 221 E. 11th Street Austin, TX 78748

Re: Letter of Support for Hughes House (21017) - Request for Material Amendment to Reduce Total Number of Units

Dear Mr. Wilkinson,

I am writing to express my strong support for the August 19, 2022 Request for Material Amendment to Reduce Total Number of Units for Hughes House, as submitted by Fort Worth Housing Solutions (FWHS).

As you know, the City of Fort Worth has partnered with Fort Worth Housing Solutions (FWHS) on the implementation of a HUD Choice Neighborhood Initiative (CNI) for the Stop Six neighborhood. This important community-driven initiative plans to make over \$345 million in critical transformative investments in mixed-income housing, economic development, and supportive services that will significantly improve the lives of Stop Six residents. The Housing component of the CNI will result in over 900 new units of mixed-income housing to be built in multiple phases. Phase 1 -Cowan Place Senior Living, which is presently under construction, will provide 174 new affordable apartments. Occupancy for Cowan is expected to commence in June 2023.

Today's unprecedented market conditions in the construction industry have severely impacted the Hughes House development phase. The project was granted a Force Majeure at the June 2022 TDHCA Board Meeting that extended the Placement in Service deadline to December 31, 2024, following a swap of the 2021 9% tax credit award for 2022 tax credits. FWHS and the Hughes House Development Team have continued to diligently work to close the Hughes House transaction as proposed and awarded. However, with market conditions severely impacting construction costs, labor and material shortages and more recently, increased interest rates, the requested reduction in units from 210 to 162 units is needed for this Hughes House phase of Stop Six.

The City of Fort Worth and the Stop Six residents, business community, and other stakeholders are all extremely excited and supportive of the opportunity to bring new, high-quality, mixed-income housing to assist in the revitalization of the historic Stop Six neighborhood. We are appreciative of TDHCA's consideration of the FHWS Request for Material Amendment for Hughes House and reiterate the City's commitment and support of FWHS' efforts to deliver this much-needed housing.

Sincerely,

Mattie Parker Mayor

Mattie facker

### **BOARD ACTION REQUEST**

#### **LEGAL DIVISION**

### **NOVEMBER 10, 2022**

Presentation, discussion, and possible action regarding the adoption of an Agreed Final Order concerning Mission Pointe Club f/k/a Country Villa (HTC 91040 / CMTS 958)

### **RECOMMENDED ACTION**

WHEREAS, Mission Pointe Club, owned by related organizations ACA Mission, LLC and PA Mission Pointe, LLC (collectively the "Owner"), has uncorrected compliance findings relating to the applicable land use restriction agreement and the associated statutory and rule requirements;

**WHEREAS**, representatives of Owner signed prior Agreed Final Orders in 2017 and 2021;

**WHEREAS**, Owner violated both prior Agreed Final Orders and paid administrative penalties of \$1,250 and \$5,000, respectively;

**WHEREAS**, all noncompliance under both Agreed Final Orders has now been resolved, with the exception of one unit formerly occupied by an over-income household that has now moved out;

WHEREAS, TDHCA identified additional noncompliance for the 2021 file monitoring review relating to 202 gross rent overcharges caused by a miscalculated utility allowance;

**WHEREAS**, the gross rent overcharges were not included in the 2021 Agreed Final Order because they were under a corrective action deadline that was extended to April 22, 2022;

WHEREAS, the LURA will expire on December 31, 2022;

WHEREAS, on September 22, 2022, Owner participated in an informal conference with the Enforcement Committee and agreed, subject to Board approval, to enter into an Agreed Final Order assessing no administrative penalty, but agreeing to refund overcharged tenant rents totaling \$115,462.86 on or before December 12, 2022, as outlined at Exhibit 1, and submit evidence of refunds to the Department;

**WHEREAS**, the Enforcement Committee recommends this settlement because of the impending LURA expiration and the technical nature of the noncompliance;

WHEREAS, if Owner violates any provision of the Agreed Final Order or does not sign the Order, the Enforcement Committee will recommend debarment under 10 TAC §2.401(a)(5); and

WHEREAS, staff has based its recommendations for an Agreed Final Order on the Department's rules for administrative penalties and an assessment of each and all of the statutory factors to be considered in assessing such penalties, applied specifically to the facts and circumstances present in this case.

# NOW, therefore, it is hereby

**RESOLVED**, that an Agreed Final Order, assessing no administrative penalty for noncompliance at Mission Pointe Club f/k/a Country Villa (HTC 91040 / CMTS 958) and requiring tenant rent refunds totaling \$115,462.86 to be paid on or before December 12, 2022, substantially in the form presented at this meeting, and authorizing any non-substantive technical corrections, is hereby adopted as the order of this Board.

### **BACKGROUND**

ACA Mission, LLC and PA Mission Pointe, LLC (collectively, "Owner") are the Owners of Mission Pointe Club f/k/a Country Villa ("Property"), an apartment complex composed of 260 units, located in Tarrant County. Records of the Texas Secretary of State list the following members and/or agents for both organizations: Philip Cascavilla and Asa Cascavilla. Asa Cascavilla is the primary owner contact in CMTS. The property is self-managed. Owner has no other TDHCA properties and their portfolio is located primarily in Oklahoma.

The Property is subject to a Land Use Restriction Agreement (LURA) signed by a prior owner in 1993, and the Owner has low-income housing tax credit (LIHTC) allocation in the annual amount of \$315,350. PA Mission Pointe, LLC acquired the Property in 2009, and transferred 50% ownership to a related entity, ACA Mission, LLC.

Notably, there is a lengthy penalty referral history. Owner was first referred for an administrative penalty in 2012. Corrections were submitted after an administrative penalty informal conference was set. Noncompliance was resolved and the referrals were closed informally.

Then, in 2017, an Agreed Final Order for a \$1,250 administrative penalty was signed. Owner submitted corrections, but did not fully comply and the full penalty was paid. All findings were subsequently resolved.

Further, in 2021, an Agreed Final Order (2021 AFO) for a \$5,000 administrative penalty was signed. Although the prior Order had been violated, the Enforcement Committee recommended this settlement to incentivize voluntary correction prior to LURA termination on December 31, 2022, and because of improvements in management procedures and training. Owner again submitted corrections, but did not fully comply and the full penalty was paid. One violation remains unresolved, but the over-income household that caused the noncompliance moved out and Owner is working with the Compliance Division to submit documentation for a new replacement household.

Among other violations, the 2021 AFO included seven gross rent overcharges caused by a utility allowance miscalculation. While reviewing corrections, Compliance identified the same findings for an additional 202 units; their additional findings were within the corrective action period when the 2021 AFO was signed. Although required refunds were provided to the seven units per the 2021 AFO and rents were reduced appropriately for the additional 202 units, the Owner disagreed with refund calculations for the 202 additional units and refused to issue refunds.

Consequently, the 202 rent overcharges were referred for a penalty, and the violations are complicated and technical. 10 TAC §10.622(a) limits rents for LIHTC households; the amount of rent paid by a household plus an allowance for utilities, plus any mandatory fees, cannot exceed the limit published by TDHCA. 10 TAC §10.614 requires all developments to establish a utility allowance, and 10 TAC §10.623(b)(7) defines how a utility allowance is calculated for LIHTC properties; after the Compliance Period, utilities paid to the Owner are accounted for in the utility allowance. Any overcharged rents must be refunded per 10 TAC §10.622(d). Owner

has technically overcharged rents according to those rules as demonstrated in the spreadsheet at Exhibit 1. However, the Owner disagrees that they have overcharged.

The disagreement relates to the utility allowance calculation, which admittedly, is technical and complicated. Since the Property is Post-15 and chose the public housing authority utility allowance methodology at 10 TAC §10.614(c)(3)(A), TDHCA does not analyze actual utility billing. Instead, the utility allowance must include the public housing authority's estimated costs for electricity, water, sewer, and trash. The residents pay electricity to the utility company, and the Property pays water, sewer and trash. Then, the Owner allocates the costs of water, sewer, and trash to residents as a monthly fee. Therefore, the Property erroneously used a utility allowance that only included electricity, incorrectly omitting water, sewer, and trash as required under 10 TAC §10.614(b)(7), 10 TAC §10.614(c)(3)(A), and 10. TAC §10.623(b)(7).

Owner argues that the utility allowance should only include electricity because they bill for water, sewer, and trash as part of the rent amount. However, their leases do not support that conclusion due to drafting errors by property management. While Owner states that their intention was for leases to be all-inclusive, the leases actually include a base rent amount and an overriding special provision section adding a fee for utilities and a mandatory pest control fee. The following table compares the two calculations for sample unit 101 for March 2021. The TDHCA calculation shows an overcharge. The Owner calculation shows an undercharge.

	Tenant Paid Rent	+	Utility Allowance	+	Mandatory Fees	=	Gross Rent	Rent Limit	Overcharge
TDHCA Calculation	\$1000 (per lease)	+	\$118 (electricity, water, sewer, trash)	+	\$12.50 (\$5 pest control and \$7.50 insurance)	=	\$1130.50	\$1101	\$29.50
Owner Calculation	\$920 (per ledger)	+	\$51 (electricity only)	+	\$87.50 (\$75 water/sewer /trash, \$5 pest control and \$7.50 insurance)	=	\$1058.50	\$1101	-\$42.50

On June 9, 2022, TDHCA staff held a teleconference with Owner and management to discuss overcharge calculations again. TDHCA staff agreed to re-check the calculations, and requested a sample of ten leases to verify refund calculations for the period before November 1, 2021, when rents were adjusted below the limit.

On June 28, 2022, Owner uploaded sample leases that the Department alleges were electronically altered to show lower rent amounts.

On August 10, 2022, TDHCA staff reviewed tenant files onsite, confirming the lease alterations. The original lease versions showing a higher rent amount were in the onsite tenant files. The altered versions that had been uploaded to TDHCA were not in the files. An informal conference was set for the Enforcement Committee to consider administrative penalties for the

202 overcharged gross rents, and debarment for submitting altered documentation to the Department. During the informal conference, Owner representatives admitted that altered leases were submitted on June 28, 2022, and stated that their decision to upload altered leases was made as a team. The only acceptable practice for this type of document alteration would have been to strike through the old rent amounts, then initial and date the changes.

Owner uploaded ledgers in September to support their calculations. The ledgers demonstrate that actual billed numbers are not above the limit. Sample households in units 101 and 103 also confirmed actual billing practices; the former in writing and the latter on the phone to TDHCA. The tenant confirmations are compelling, however, the Compliance Division is uncertain which ledgers to trust given that multiple ledger versions have been submitted and the leases submitted to TDHCA on June 28, 2022, were altered. Furthermore, actual billed utility figures are not something that TDHCA reviews for a post-15 property that chose the Public Housing Authority methodology to calculate the utility allowance; accepting the alternate calculations proposed by Owner in September would require suspension of 10 TAC §10.623(7), and trusting ledgers submitted by the Owner, despite concerns regarding altered documents.

Owner has agreed to sign an Agreed Final Order with the following terms:

- 1. A \$0 administrative penalty and no debarment, subject to requirements indicated below;
- Owner must refund overcharged rents as calculated by TDHCA at Exhibit 1<sup>1</sup> and submit evidence of refunds in the total amount of \$115,462.86 on or before December 12, 2022; and
- 3. If Owner violates any provision of the Agreed Final Order or does not sign the Order, the Enforcement Committee will recommend debarment under 10 TAC §2.401(a)(5).

The Committee voted to incentivize tenant rent refunds by assessing no penalty if the Owner refunds rents. The LURA will expire on December 31, 2022; the TDHCA's priority is to disburse refunds to affected tenants as soon as possible, and the Owner has agreed to pay refunds totaling \$115,462.86.

If the Owner fails to comply, TDHCA will pursue debarment.

Per TDHCA's Enforcement Committee, an Agreed Final Order with no administrative penalty is recommended, but stipulating that violations occurred, and requiring rent refunds of \$115,462.86 to be paid to affected households on or before December 12, 2022. This will be a reportable item of consideration under previous participation for any new award to the principals of the Owner, and violating the Order will result in the Enforcement Committee recommending debarment under 10 TAC §2.401(a)(5).

\_

<sup>&</sup>lt;sup>1</sup> Exhibit 1 spreadsheet is based upon TDHCA staff analysis of the Unit Status Report, a sample selection of leases, and Department rules for utility allowances and gross rents during the Extended Use Period.

ENFORCEMENT ACTION AGAINST	§	BEFORE THE
PA MISSION POINTE LLC AND	§ §	TEXAS DEPARTMENT OF
ACA MISSION, LLC	§	HOUSING AND COMMUNITY
WITH RESPECT TO	§ §	AFFAIRS
MISSION POINTE CLUB (FKA) COUNTRY	§	
VILLA (HTC FILE # 91040 / CMTS # 958)	§	
VILLY (ITTETTLE III 91040 / CIVITS II 930)	§	

### **AGREED FINAL ORDER**

### General Remarks and official action taken:

On this 10<sup>th</sup> day of November, 2022, the Governing Board (Board) of the Texas Department of Housing and Community Affairs (TDHCA or Department) considered the matter of whether enforcement action should be taken against **PA MISSION POINTE LLC**, a Texas limited liability company and **ACA MISSION, LLC**, a Texas limited liability company (collectively, Respondent).

This Agreed Order is executed pursuant to the authority of the Administrative Procedure Act (APA), Tex. Gov't Code §2001.056, which authorizes the informal disposition of contested cases. In a desire to conclude this matter without further delay and expense, the Board and Respondent agree to resolve this matter by this Agreed Final Order. The Respondent agrees to this Order for the purpose of resolving this proceeding only and without admitting or denying the findings of fact and conclusions of law set out in this Order.

Upon recommendation of the Enforcement Committee, the Board makes the following findings of fact and conclusions of law and enters this Order:

### **WAIVER**

Respondent acknowledges the existence of their right to request a hearing as provided by Tex. Gov't Code §2306.044, and to seek judicial review, in the District Court of Travis County, Texas, of any order as provided by Tex. Gov't Code §2306.047. Pursuant to this compromise and settlement, the Respondent waives those rights and acknowledges the jurisdiction of the Board over Respondent.

## **FINDINGS OF FACT (FOF)**

### Jurisdiction:

- 1. During 1993, Tarrant Country Villa Associates, LP ("Prior Owner") was awarded an allocation of Low Income Housing Tax Credits by the Board, in an annual amount of \$315,351 to acquire, rehabilitate and operate Mission Pointe Club (fka) Country Villa (Property) (HTC file No. 91040 / CMTS No. 958).
- 2. Prior Owner signed a Declaration of Land Use Restrictive Covenants for Low-Income Housing Credits ("LURA") regarding the Property. The LURA was effective February 26, 1993, and filed of record at Volume 10964, Page 0298 on March 2, 1993, of the Official Public Records of Real Property of Tarrant County, Texas ("Records").
- 3. PA Mission Pointe, LLC purchased the Property on June 24, 2009 and transferred 50% of the Property to related entity, ACA Mission, LLC, on July 30, 2010. Respondent is bound to the terms of the LURA in accordance with Section 2 thereof.
- 4. In accordance with Section 2 of the LURA, the LURA is a restrictive covenant/deed restriction encumbering the Property and binding on all successors and assigns for the full term of the LURA.
- 5. Respondent is subject to the regulatory authority of TDHCA.

## Compliance Violations<sup>2</sup>:

- 6. The Owners have a long has a history of violations and previously signed prior Agreed Final Orders in 2017 and 2021 related to the Property. Respondent violated both prior Agreed Final Orders and paid administrative penalties of \$1,250 and \$5,000, respectively. All noncompliance under both Agreed Final Orders has now been resolved, with the exception of one over-income household that has now moved out, leaving the affected unit vacant.
- 7. An on-site monitoring review was conducted on February 22, 2021, to determine whether Respondent complied with LURA requirements to lease units to low income households and maintain records demonstrating eligibility. The monitoring review found violations of the LURA and TDHCA rules, including a miscalculated utility allowance. The utility allowance only included electricity, incorrectly omitting water, sewer, and trash. After Respondent implemented the correct utility allowance, the TDHCA Compliance Division performed a gross rent test and identified 202 units with gross rents that exceeded program limits. Failure to implement a properly calculated utility allowance is a violation of 10 TAC §10.614 (Utility Allowances), which requires all developments to

Page 2 of 27

<sup>&</sup>lt;sup>2</sup> Within this Agreed Final Order, all references to violations of TDHCA Compliance Monitoring rules at 10 TAC Chapter 10 refers to the versions of the code in effect at the time of the compliance monitoring reviews and/or inspections that resulted in recording each violation. All past violations remain violations under the current code and all interim amendments.

establish a utility allowance that is updated annually. It is also a violation of 10 TAC §10.623(b)(7) (Monitoring Procedures for Housing Tax Credit Properties After the Compliance Period), which requires utilities paid to an owner<sup>3</sup> to be accounted for in the utility allowance for housing tax credit properties after the end of the Compliance Period. Failure to appropriately restrict rents is a violation of 10 TAC §10.622(a) (Special Rules Regarding Rents and Rent Limit Violations), which limits rents for LIHTC households; the amount of rent paid by a household plus an allowance for utilities, plus any mandatory fees, cannot exceed the limit published by TDHCA. Failure to refund overcharged rents is a violation of 10 TAC §10.622(d) (Special Rules Regarding Rents and Rent Limit Violations). Exhibit 1 outlines required rent refunds.

8. The above violations remain outstanding at the time of this order.

### **CONCLUSIONS OF LAW**

- 1. The Department has jurisdiction over this matter pursuant to Tex. Gov't Code §§2306.041-.0503 and 10 TAC Chapter 2.
- 2. Respondent is a "housing sponsor" as that term is defined in Tex. Gov't Code §2306.004(14).
- 3. Pursuant to IRC §42(m)(1)(B)(iii), housing credit agencies are required to monitor for noncompliance with all provisions of the IRC and to notify the Internal Revenue Service of such noncompliance.
- 4. Pursuant to Tex. Gov't Code Chapter 2306, Subchapter DD and Tex. Gov't Code §2306.185, TDHCA is authorized to make Housing Tax Credit Allocations for the State of Texas and is required to monitor to ensure compliance.
- 5. Respondent violated 10 TAC §10.614 and 10 TAC §10.623(b)(7) in 2021, by failing to implement a properly calculated utility allowance.
- 6. Respondent violated 10 TAC §10.622 and 10 TAC §10.623(b)(7) in 2021, by collecting gross rents that exceeded applicable limits.
- 7. Because Respondent is a housing sponsor with respect to the Property, and has violated TDHCA rules, the Board has personal and subject matter jurisdiction over Respondent pursuant to Tex. Gov't Code §2306.041 and §2306.267.

\_

<sup>&</sup>lt;sup>3</sup> Respondent currently pays all utilities except for electricity, and charges households a monthly utility fee allocated by unit.

- 8. Because Respondent is a housing sponsor, TDHCA may order Respondent to perform or refrain from performing certain acts in order to comply with the law, TDHCA rules, or the terms of a contract or agreement to which Respondent and TDHCA are parties, pursuant to Tex. Gov't Code §2306.267.
- 9. Because Respondent has violated rules promulgated pursuant to Tex. Gov't Code §2306.053 and has violated agreements with the Agency to which Respondent is a party, the Agency may impose an administrative penalty pursuant to Tex. Gov't Code §2306.041.
- 10. It is appropriate to assess no administrative penalty in accordance with the policies situated at 10 TAC Chapter 2.

Based upon the foregoing findings of fact and conclusions of law, and an assessment of the factors set forth in Tex. Gov't Code §2306.042 to be considered in assessing such penalties as applied specifically to the facts and circumstances present in this case, the Governing Board of the Texas Department of Housing and Community Affairs orders the following:

**IT IS HEREBY ORDERED** that Respondent not be assessed an administrative penalty.

**IT IS FURTHER ORDERED** that Respondent shall pay and is hereby directed to pay rent refunds to affected residents in the total amount of \$115,462.86, as calculated and instructed at Exhibit 1.

IT IS FURTHER ORDERED that complete evidence of rent refunds, as calculated and instructed at Exhibit 1, must be uploaded on or before December 12, 2022, to the attention of Ysella Kaseman via the Compliance Monitoring and Tracking System (CMTS) by following the instructions at this link: <a href="http://www.tdhca.state.tx.us/pmcdocs/CMTSUserGuide-AttachingDocs.pdf">http://www.tdhca.state.tx.us/pmcdocs/CMTSUserGuide-AttachingDocs.pdf</a>.

**IT IS FURTHER ORDERED** that if Respondent timely and fully complies with the terms and conditions of this Agreed Final Order, correcting all violations as required, the Enforcement Committee will not recommend debarment under 10 TAC §2.401(a)(5).

**IT IS FURTHER ORDERED** that if Respondent fails to satisfy any conditions or otherwise violates any provision of this order, then the Enforcement Committee will recommend debarment under 10 TAC §2.401(a)(5).

**IT IS FURTHER ORDERED** that Respondent shall follow the requirements of 10 TAC §10.406, a copy of which is included at Exhibit 2, and obtain approval from the Department prior to consummating a sale of the Property, if contemplated.

**IT IS FURTHER ORDERED** that the terms of this Agreed Final Order shall be published on the TDHCA website.

Approved by the Governing Board of TDHCA on November 10, 2022.

	Ву:
	Name: Leo Vasquez
	Title: Chair of the Board of TDHCA
	Ву:
	Name: <u>James "Beau" Eccles</u>
	Title: Secretary of the Board of TDHCA
THE STATE OF TEXAS	<b>§</b> §
	§
COUNTY OF TRAVIS	§
	ersigned notary public, on this 10th day of November 2022, personally
	uez, proved to me to be the person whose name is subscribed to the
	t and acknowledged to me that he executed the same for the purposes and
consideration thereir	າ expressed.
(G 1)	
(Seal)	
	Notary Public, State of Texas
THE STATE OF TEVAS	· c
THE STATE OF TEXAS	,
COUNTY OF TRAVIS	<b>9</b>
COUNTY OF TRAVIS	g
Refore me the undo	ersigned notary public, on this 10th day of November, 2022, personally
	au" Eccles, proved to me to be the person whose name is subscribed to the
• •	t and acknowledged to me that he executed the same for the purposes and
consideration thereir	
consideration thereir	
consideration thereir (Seal)	
	n expressed.

STATE OF TEXAS §	
COUNTY OF §	
this day personally appeared Philip Casca <sup>,</sup> personally known / driver's license / pass <sub>k</sub> foregoing instrument, and acknowledge	notary public in and for the State of, on villa, known to me or proven to me through <u>circle one:</u> bort to be the person whose name is subscribed to the ed to me that (he/she) executed the same for the bressed, who being by me duly sworn, deposed as
<ol> <li>"My name is Philip Cascavilla, I am of personally acquainted with the facts he</li> </ol>	f sound mind, capable of making this statement, and erein stated.
representative of ACA Mission, LLC, the	tor for ACA Mission, LLC. I am an authorized e co-Owner of the Property, which is subject to a Land I by the TDHCA in the State of Texas, and I am duly this document.
	enters into this Agreed Final Order, and agrees with ice of the foregoing Agreed Order by the Board of the munity Affairs."
RESF	PONDENT:
	MISSION, LLC, kas limited liability company
	By:  Name: Philip Cascavilla  Title: Manager / Director
Given under my hand and seal of office th	nis day of, 2022.
Signature of Notary Public	
Printed Name of Notary Public	
NOTARY PUBLIC IN AND FOR THE STATE C	DF
My Commission Expires:	

	§ §
	§ 3
this day personally appeared Philip Ca personally known / driver's license / p foregoing instrument, and acknowle	, a notary public in and for the State of, on ascavilla, known to me or proven to me through <u>circle one:</u> <u>bassport</u> to be the person whose name is subscribed to the edged to me that (he/she) executed the same for the expressed, who being by me duly sworn, deposed as
<ol> <li>"My name is Philip Cascavilla, I ampersonally acquainted with the fac</li> </ol>	m of sound mind, capable of making this statement, and its herein stated.
representative of PA Mission Point	rector for PA Mission Pointe, LLC. I am an authorized te, LLC, the co-Owner of the Property, which is subject to a monitored by the TDHCA in the State of Texas, and I am execute this document.
- ·	tarily enters into this Agreed Final Order, and agrees with service of the foregoing Agreed Order by the Board of the Community Affairs."
	RESPONDENT:
	PA MISSION POINTE LLC, a Texas limited liability company
	Ву:
	Name: Philip Cascavilla
	Title: Manager / Director
Given under my hand and seal of offic	ce this day of, 2022.
Signature of Notary Public	
Printed Name of Notary Public	
NOTARY PUBLIC IN AND FOR THE STA	TE OF
My Commission Expires:	

### Exhibit 1

To correct the gross rent findings, Respondent must refund rents to each affected tenant per the calculations in the attached spreadsheet, then upload evidence of the refunds as instructed below via CMTS by 12/12/2022.

- 1. For each affected tenant currently living at the Property or each affected tenant that has moved out but can be located, evidence of refunds may include any of the following:
  - a. Copy of refund check and a signed and dated document where the tenant acknowledges receipt of the check; OR
  - b. Copy of cancelled refund checks that cleared Respondent's bank, proving that tenants received the refund amount and cashed the check; OR
  - c. An affected tenant may choose to have the entire overcharged amount credited to their household account<sup>4</sup>. For this, Respondent must submit a letter from the household confirming their election to either (A) receive a full refund check, or (B) have the entire overcharged amount credited to their household account. The letter must acknowledge that the tenant is aware of both options, and Property cannot require tenants to take account credits instead of refunds.
- 2. For affected tenants that have moved out and cannot be located, the refund must be deposited into a trust account per 10 TAC §10.622(e), and evidence of the trust account must be uploaded to TDHCA. Owner may set up a single account<sup>4</sup> with all unclaimed funds, but all unclaimed property remissions to the Comptroller must be broken out by individuals and particular amounts. The account must remain open for the shorter of a four year period, or until all funds are claimed. If funds are not claimed after the four year period, the unclaimed funds must be remitted to the Texas Comptroller of Public Accounts Unclaimed Property Holder Reporting Section to be disbursed as required by Texas unclaimed property statutes.
- 3. Respondent may not require tenants to accept credits instead of refunds and TDHCA may contact any tenants who elect to receive credits instead of refunds to verify their choice.

[Remainder of page intentionally blank]

<sup>&</sup>lt;sup>4</sup> An amendment to 10 TAC §10.622 is pending adoption at the November 10, 2022, Board meeting, expanding owner options for refunding rents. Early implementation of the refund options for all multifamily properties was approved on October 18, 2022, per the authority granted by 10 TAC §10.627.

Exhibit 1 Gross Rent Refund Calculations

	Total Refund Due		248.5			465				498.14			171			2,3	74	· -		0	9		329			13			295	8	-			118			1948			965			203
	Refund Due	236 12.5	0 0	264	00		121.94 85.4	244.32	35.4 11.08		72	۰.	- 0	72	) ←	o {	; o	⊂	001	<b>.</b> 0	329	00	o =	: 23	⊃ ←	0 %	6U 234	0+	- 0	0 -	o <u>\$</u>	105	> ←	0 %	1120	00	0	460 504	0	- 0	72 130		- 0
	of Months	æ40 ÷	7.62	3 3	ъ.	-	<b>~</b> ₹	4	<b>⇔</b> ←	. 1	12	ω,	-	12	) <del>-</del>	٢		<b>√</b>	4	<del>-</del> -	r- u	- c	۷.	. 67 1	o –	ç	2 6	το -	-	m ←	ç	<u>7</u> 45 1	o <del>-</del>	c	s =	<b>℃</b> ←		₽ 6	5	-	12	ı co +	-
	vercharge #	29.5	-145	22 67	φo	-145	17.42	61.08	7.08	-110.92	6 26	ტ,	-121	o °	° –	-121	o 97	-121	က် (	-145	74	? 0	-145	ı (o (	ņ -	-121	9 26	φ.	-121	ფ ←	-121	- 52	" <del>-</del>	-121	112	00	-145	46 56	ņ	-121	9,8	·Ϋ́,	-121
	Rent Limit Overcharge # of Months	555	1246	101	1101	1246	917	917	917	1039	917	917	1039	917	917	1039	917	917	1101	1101	1101	1101	1246	917	917	1039	917	917	1039	917	1039	917	917	1039	1101	1101	1246	917	917	917 1039	917	517	1039
	¥	1130.5	1101	1123	1096	1101	934.42 934.08	978.08	924.08 928.08	928.08	923 943	914	918	923	918	918	914	918	1096	5 10	1148	1101	919	923	918	918	923 943	914	918	914 918	918	938	918	918	1213	1101	1101	963 973	914	918 918	923	914	918
Mandatory Fee = Pest Control and Renters		12.5 7.5 8						15.08						5		ц	7				w с			o Q			ലെ					כוע כ			2 ₽			מו מו			io io		
	A A	2 1 1 8 1 2 8 1	123	118	138	23 23	888	8 8	98	92	8 8	88 8	92	8 8	92	8 32	3 88	92	118	2 2	118	123	123	88	92	92	88	88	92	88 92	92	3 88 8	92	92	118	118	123	8 8	88	92	88	888	92 92
	Tenant Paid Rent	1000 978 976	978	1000	978	978	830	875	826 826	826	830 850	826	826 826	830	826	826	82e	826 826	978	8/6 8/8	1025	978	978	830	826 826	826	830 850	826 826	826	826 826	826	845	878 878	826	1085	978 978	978	880	826	826 826	830	826	826 826
	# of Beds	2 Bed		2Bed			1Bed				1Bed			1Bed		1004	200		2Bed		2Bed		1Red	1Bed		1	1Red			1Bed	1000	200		5000	pagz			1Bed			1Bed		
	Corrected Date																																										
	Noncompliance Date	01 Rent Decrease 11/01/2021	Rent Limit Change 04/01/2022	12 07/28/20 Rent Increase on 8/1/2021	Rent Decrease 11/01/2021	Illy Allow ance Change 04/01/2022 Rent Limit Change 05/01/2022	103 07/15/20 Change in Penters Insurance 02/2021	Rent Increase on 7/1/2021	Rent Decrease 11/01/2021 Utility Allowance Change 04/01/2022	Rent Limit Change 05/01/2022	07/06/20 ase on 7/1/2021	Rent Decrease 11/01/2021	ange 05/01/2022	35 Rent Incease 11/01/2020	Utility Allowance Change 04/01/2022	Rent Limit Change U5/U1/2U22	First Rent Month 03/01/2022	Utility Allowance Change 04/01/2022 Rent Limit Change 05/01/2022	First Rent Month 12/1/2021	Utility Allowance Change 04/01/2022 Rent Limit Change 05/01/2022	04/01/21 Pent Decrease 11/01/2021	Utility Allowance Change 04/01/2022	Rent Limit Change 05/01/2022 203 nr. 1 nr. 1 nr. 1 nr. 2013	08/13/21	Herit Decrease 11/01/2021 Utility Allowance Change 04/01/2022	Rent Limit Change 05/01/2022	15 U4/U1/2U Rent Increase 02/01/2021	Rent Decrease 11/01/2021	Rent Limit Change 05/01/2022	206 First Rent Month 1/1/2022 Utility Allowance Change 04/01/2022	Rent Limit Change 05/01/2022	Rent Increase 6/1/2021	Refit Decrease 11/01/2021 Utility Allowance Change 04/01/2022	Rent Limit Change 05/01/2022	Rent Increase 01/01/2021	Rent Decrease 11/01/2021 Utility Allowance Change 04/01/2022	Rent Limit Change 05/01/2022	0 03/11/20 Rent Increase 02/01/2021	Rent Decrease 11/01/2021	Utility Allowance Change 04/01/2022 Rent Limit Change 05/01/2022	1 Rent Increase 6/1/2020 Rent Increase 06/01/2021	Rent Decrease 11/01/2021	Rent Limit Change 05/01/2022
	Unit #	Rent Decre	Rent Limit Cr	102 Rent Increa	Rent Decre	Rent Limit Ch	103 Change in Pente	Rent Incres	Rent Decre	Rent Limit Cr	104 Rent Increa	Rent Decre	Rent Limit Ch	105 R	Utility Allowance	Kent Limit Cr	106 Fire	Utility Allowance Rent Limit Ch	201 Fir	Offility Allow ance Rent Limit Ch	202 Pent Decre	Utility Allowance	Rent Limit Ch 203	204	Nerit Decre	Rent Limit Cr	205 Rent Increa	Rent Decre	Rent Limit Ch	206 Fil Utility Allowance	Rent Limit Ch	Sent Inc	Utility Allowance	Rent Limit Ch	Rent Incre	Rent Decre Utility Allowance	Rent Limit Cr	110 Rent Increa	Rent Decre	Utility Allowance Rent Limit Ch	111 F Rent Incres	Rent Decre	Rent Limit Ch
	Cuit #	101		102			103				104			105		201	200		201		202		2003	204		100	5002			206	2002	207		100	SO .			110			111		
	* Z	TX9100223														Dormor Luco	Current-Henderson		Current-Poudel				Former-Duncan							Current-Pratigya				1000000 AT	1.591.00224								

Exhibit 1 Gross Rent Refund Calculations

Total Refund Due				873				, c	1561				409		399		~				1170	0		(	373					516				286			73			49			19			234		
one.		3 0	0	0	847	714	0	0	0,	132	2/0	· -	0	99	333	<b>-</b>		561	809	0 -		322	0	← (		200	252	0	0	0 (	086	0 0	0	0	72	) <del>-</del> -	0 0	<del>}</del> •	-	0 5	<u> </u>	· ←	0 ]	106 124	0	4 0	42	0
# of Months	œ	o vo	-		1	7	κo	+	Ç,	12	ס ער:	) <del>-</del>		9	თ (	m <del>-</del>	-	1	ထ	wo ·	=	7	Q.	-		40	7 9	ı vo	-	¢	တ ဣ	2 40	-	!	12	) <del>-</del>	o	o vo	-	d	יט פי	· <del></del>	7	– ব	ιο :	ব	7	ĸO.
Overcharge		φ	0	-145	77	102	40	0;	-145	- 4	0 oʻ	? <b>-</b>	-121	11	=======================================	η.	-121	51	92	ტ.	-121	46	ကု	- 5	-121	<b>-</b> 6	727	ļφ	0	-136	7 8	4 40	0	-145	တ္ ကို	) <del>-</del>	-121	pφ	-	-121	စကို	-	-121	31	ტ.	-121	9	φ.
RentLimit		101	1101	1246	1101	1101	1101	1101	1246	- F2	716	917	1039	917	917	710	1039	917	917	917	1039	917	917	917	1039	4404	1101	1101	1101	1246		101	1101	1246	917	917	1039	917	917	1039	917	917	1039	917	917	917	917	917
Gross Rent	1218	1096	1101	1101	1178	1203	1096	1101	1101	928	914	918	918	928	1028	914	918	896	993	914	918	963	914	918	818	77.00	11/3	1096	1101	1110	1123	1096	1101	1101	923	918	918	914	918	918	923	918	918	10.23 948	914	918	923	914
Mandatory Fee = Pest Control and Renters Insurance	40	o			5	2			ı	o u	5			5	105			5	ю			40				4	n w	,			e ve	,		,	S		ц	,		ч	n		1	- 2 2			40	0
	118	= =	123	123	118	118	118	123	123	888	8 88	8 6	92	88	8 :	88	2 6	8 8	88	8 8	26	3 88	88	92	2.6	440	= <del>=</del> =	118	123	123	2 20	2 = =	123	123	8 8	95	92	8 8	92	92	8 8	92	92	8 8	88	92	8	88
Tenant Paid Rent	1095	978	978	978	1055	1080	978	978	978	0 00	826	826	826	835	835	978	826	875	006	826	978 876	870	826	826	978	4000	1000	978	978	987	9/6 1001	978	978	978	830 826	826	826	826	826	826	826	826	826	830	826	826 826	830	928
# of Beds	78				2Bed					1Bed				1Bed				1Bed				1Bed				000	pag7				2Bed			,	1Bed		1000	700		2 0	need		1	1Bed			1Bed	
Corrected Date	a																								No Lodger	No Leager																						
Noncompliance Date		Rent Decrease 11/01/2021	Utility Allowance Change 04/01/2022	t Change 05/01/2022	04/01/20	Rent Increase 04/01/2021	Rent Decrease 11/01/2021	Utility Allow ance Change 04/01/2022	t Change U5/01/2022	U 04/U1/2U	Rent Degreese 11/01/2021	ance Change 04/01/2022	Rent Limit Change 05/01/2022	01/01/21	MTM fee added 7/1/2021	FIRST Rent Month 1/1/2022	Rent Limit Change 05/01/2022	04/01/20	icrease 03/01/2021	ecrease 11/01/2021	Utility Allow ance Change 04/01/2022  Pent Limit Change 05/01/2022	04/01/21	Rent Decrease 11/01/2021	Utility Allow ance Change 04/01/2022	r Change US/U1/2022	06/22/20	03/U1/20 Dent Increase 05/01/2021		Utility Allow ance Change 04/01/2022	t Change 05/01/2022	6 04/01/20 Pent Increase 10/01/2020	Rent Decrease 11/01/2021	Utility Allowance Change 04/01/2022	It Change 05/01/2022	11/01/20 ecrease 11/01/2021	Utility Allowance Change 04/01/2022	t Change 05/01/2022	ecrease 11/01/2021	ance Change 04/01/2022	t Change 05/01/2022	20 U//15/21 Rent Decrease 11/01/2021	Utility Allowance Change 04/01/2022	It Change 05/01/2022	1 Rent Increase + M IM Fee Rent Increase 07/01/2021	Rent Decrease 11/01/2021	Utility Allow ance Change 04/01/2022 Rent Limit Change 05/01/2022	04/01/21	Rent Decrease 11/01/2021
C #	Rent In	Rent De	Utility Allows	Rent Lim.	209	Rent Ir.	Rent D	Utility Allows	Rent Lim.	210 Dept le	Rent De	Utility Allows	Rent Lim	211	MTM	HISTR HIMP Allows	Rent Limi	212	Rent Ir	Rent D	Otility Allow	213	Rent D.	Utility Allows	Nent Cimi	214	Dentin	Rent De	Utility Allows	Rent Lim.	116 Pent In	Rent De	Utility Allowa	Rent Lim	117 Rent De	Utility Allows	Rent Lim.	Rent De	Utility Allow a	Rent Lim	120 Rent De	Utility Allows	Rent Lim	121 Rent In	Rent D	Utility Allow: Rent Limi	122	Rent D
Unit #					209				0,0	210				211				212				213			244	214	011			6.75	116				117		5	-		000	170		3.7	27			122	
** <u>Z</u>														Former - Durga		Current-Sakolinskly										TV040000E	12910022																					

Exhibit 1 Gross Rent Refund Calculations

	Total Refund Due			0	00			15.0	3			31	231				13				430				846				1759				1075				423			28		156			(	808			655	200	781			7 200	274
	Total R																												,																										
	Refund Due	88	0	<b>-</b>	) i	- - - - -	0 0	0 0	- F	3 =	o -	- =	231	12	0	- 1	o ;	414	0	4	o ;	444	7	0	. 0	1298.5	3.75	5.75	0	414	990	o •	- =	146	276	o +		28	0 (	<b>&gt;</b> 0	49	107	36U 44B	0	- (	0 98c	368	0	□	781	0	1179.75	76.25	00	Ξ
	# of Months	4	ω	- 7	ı	~ u	. ·	-	ų	י ער	) <del>-</del>	7	11	2	ю	-	c	V 0	-	4	0	27 6	o ka	) <del>-</del>		14	4 K	· -		o.	무 '	٠ ب م	7	-	9	£0 ≁		4	ю·	-	7	- 4	2 ∞	υ	-	11	_ 00	c.	-	1	m	Ξο	o 40	-	
	Overcharge #	22	ψ	J ,	-140	77	7 0	145	5 9	, c	7 +	-121	21	9	ņ	- !	-121	9 48	ကု	-	-121	, c	5 19	, 0	-145	92.75	112.75	5.75	-145	46	99	ņ,	-121	146	46	ტ,	-121	~	ųρ	-145	7	107	36	۲ (P	- 3	121-	46	က္	-121	71	0	107.25	15.25	0	20
	Rent Limit	1101	110	1101	1246	5	5 5	1011	917	- 1-6	- 20	1039	917	917	917	917	1039	710	917	917	1039	54	1101	5	1246	1101	1101	1101	1246	917	917	917	1039	917	917	7-10	1039	1101	1101	1246	1101	1101	7 L6	917	917	1039	917	917	917	1101	1101	1101	101	1101	11.271.00
	Bross Rent	1123	1096	5 5	1011	1006	1101	101	923	917	1 0 0	0 00	938	923	914	918	918	963	914	918	918	1138	1096	1101	1101	1193.75	1213.75	1106.75	1101	898	983	914	0 10	1063	963	914	0 00	1108	1096	5 5	1108	1208	953	914	918	978	963	914	918	1172	1101	1208.25	1116.25	1101	
Mandatory Fee = Pest Control and Renters	Insurance	ψ	0		ı	n			ĸ	o c	<b>-</b>		- KO	rD.	0		ц	ם נס	0		-1	אס	o C			10.75	10.75 5.75	5.75			40 (				ς,			c,					o vo				ס אס						20.25		
	Ą	•		25.00										88			92		88			Ξ <u>τ</u>			2000		<del>2</del> 5 00 00 00 00 00 00 00 00 00 00 00 00 0					888	26		88		26				118													123	
	Tenant Paid Rent	000	978	8 / C	8/6	0001	070	970	070	908	876	826	845	830	826	826	826	870	826	826	826	1015	978	978	978	1065	1085 978	978	978	870	068	826	826	870	870	826	979 826	982	978	978	985	985	088 880	826	826	826	870	826	826 826	1049	978	1065	978	978	
	22	2Bed				pagz			1Bed					1Bed			000					2Bed				2Bed				1Bed				1Bed				2Bed			2Bed		1Red			1Bed				2Bed		2Bed			
	Corrected Date																																																						
	Noncompliance Date	First Month Rent 7/1/2021	Rent Decrease 11/01/2021	Utility Allow ance Change 04/01/2022	Kelit Lilling Change 03/01/2022	16 Deat Decrees 11/01/0031	Relic Decrease 11/01/2021	Inty Allow affice Criange 04/01/2022	1 Criange 03/01/2022	Rent Decrease 11/01/2021	Hillity Allowance Chance 04/01/2021	ince crimings 04/01/2022	218 04/01/21	First Month Rent 9/1/2021	Rent Decrease 11/01/2021	Utility Allow ance Change 04/01/2022	Rent Limit Change U5/U1/2022	Rent Increase 6/1/2021	Rent Decrease 03/01/2022	Utility Allowance Change 04/01/2022	Rent Limit Change U5/U1/2022	/ Rent Increase 6/1/2020	Rent Decrease 11/01/2021	ance Change 04/01/2022	Rent Limit Change 05/01/2022	05/01/20	Rent Increase 06/01/2021 Rent Decrease 11/01/2021	Utility Allowance Change 04/01/2022	Rent Limit Change 05/01/2022	04/01/20	Rent Increase 02/01/2021	Kent Decrease 11/01/2021	Inty Anow ance Change 04/01/2022 Rent Limit Change 05/01/2022	4/1/2021 + MTM Feer	MTM Fee removed 05/01/2021	Rent Decrease 11/01/2021	Cullity Allow affice Crialige 04/01/2022 Rent Limit Change 05/01/2022	Rent Increase 7/1/2021	Rent Decrease	Utility Allow ance Change 04/01/2022 Rent Limit Change 05/01/2022	04/01/21	MTM ree added 11/1/2021	04/01/20 Rent Increase 2/1/2021	Rent Decrease 11/01/2021	Utility Allowance Change 04/01/2022	Refit Limit Criange Us/01/2022	Rent Increase 3/1/2021	Rent Decrease 11/01/2021	Utility Allowance Change 04/01/2022 Rent Limit Change 05/01/2022	12/04/20	Rent Decrease 11/01/2021	18 04/01/20	Rent Decrease 11/01/2021	Utility Allow ance Change 04/01/2022	The second secon
	Unit #	215	Kent D	Other Allow	Kelli Ulli	216	Itility Allows	Culling Allows	217	Rent Dr	Hillity Allows	Rent I im	218	222	Rent Dr	Utility Allow 2	Hent Lim	Rent	Rent De	Utility Allowa	Rent LIM.	12/ Dent I	Rent De	Utility Allowa	Rent Limi	128	Rent Ir	Utility Allowa	Rent Limi	129	Rent Ir	Kent D	Rent Limi	130	MTM Fee	Rent D.	Dunity Allow.	223	ď	Rent Limi	224	MTM fe	225 Rent l	Rent De	Utility Allows	226	Rent I	Rent D(	Utility Allow? Rent I imi	227	Rent De	228	Rent De	Utility Allows	-
	Unit #	215			0.70	216			247				218	222			900	971				12/				128				129				130				223			224	1.00	272			226	077			227		228			
	* NE	Current-Saldana											Former-Chaudhary	Current-Pokharel			TVOTODOOG	173100220																							Former-Ramirez									Former-Sanchez					

	Total Refund Due			į	840			845			14			073			500	770		Č	48			on on	5			299		0				593			432		258				2704.12			435		197	-
	Refund Due	396	448	· <del>5-</del> ·	396	448	0 +	- 0	14	0	00	679	0	00	522	0	00	2	0	0 (	- F	243	0	0 0	128	171	o c	. 0	0 0		170	423		0 8	168		0 0	144	<u>+</u> 0	571.62	773.28	138.3	- 0	435	00	0 %	98 130	D + C	
	# of Months	11	00 40		1	. 00	<b>ئ</b> ئ	<del>, </del>	7	ۍ ک	-	7	40	-	9	ro.	-	12	ch Ch	<b>-</b>	4	_ n	Ł0	-	4	en 4	o -		,	-21	10	ס אנו	) <del>-</del>	ç	7 4	Ð	-	12	л 4	r~ ;	2 00	o uo	-	io i	o –	,	Ξ (α)	o <del>-</del> -	
	Overcharde	36	3 26	· !	36	56	ტ,	-121	2	φ,	-145	97	-5	-175	87	ارا د	145	2.	-5	0;	-145	27	ę,	-145	32 2	57	? <b>⊂</b>	-145	φę	-145	17	47	0	-145	42 22	-ç-	-145	12	, s	81.66	101.55 96.66	27.66	-121	87	Ŷ 0	-145	ه 26	5 ← <u>2</u>	
	Rent I imit	917	917	917	917	917	917	1039	1101	1101	1101	1101	1101	1101	1101	1101	1101	1101	1101	1101	1246	1101	1101	1101	1101	1101	1101	1246	1101	1246	1101	1101	1101	1246	1 1	1101	1101	1101	1101	917	917 719	917	917	1101	1101	1246	917	917 917 1039	
	Gross Rent	953	973	918	923	973	914	918	1103	1096	<u>5</u> 5	1198	1096	<u>1</u>	1188	1096	101	1108	1096	1101	1101	1128	1096	E E	1133	1158	1101	1101	1096	10	1118	1148	1101	1101	1123	1096	E E	1113	1096	998.66	1018.66	944.66	918 918	1188	1096	1101	943	918 918 818	
Mandatory Fee = Pest Control			დ ⊂		ю	ų,	0		ю	0		£	0		5	0		40	0		ч	מו כ	0		ch Ch	un o	<b>-</b>		0		ro.	- C	)	ı	o vo	. 0		40 4		35.66	35,66 30,66	30.66		uo (	<b>D</b>		י מו מ	D	
Man = Pe			88 88	92	2 88	88	886	92	118	118	123	118	118	123	118	118	123	118	118	123	123	9 = =	118	123	118	118	123	123	118	123	118	<del>-</del> 18	123	123	118	118	123	118	2 1 2 8 1 2	888	8 8	8 88	92 92	118	118 123	123	881	8 6 8	
	Tenant Paid Rent	960	826	826	826 860	880	826	926 826	086	978	978	1075	978	978	1065	978	978	982	978	978	9/8	1005	978	978	1010	1035	9/6	978	978	978	995	1025 978	978	978	1000	978	978 978	990	978	875	0 0 0 0 0 0 0 0	826	826 826	1065	978	978	820	826 826 826	
	# of Beds Ten	١.			1Bed				2Bed			2Bed			2Bed			2Bed			2Bed	nanz			2Bed				2Bed		2Bed				pag7			2Bed		1Bed				2Bed		ğ	Deg.		
	Corrected Date #																																																
	Correct																	/2020											1021									20								ş	72		
	Noncompliance Day	04/01/20	/01/2021	ge 04/01/2022	04/01/20	/01/2021		ge 04/01/2022 05/01/2022	04/01/21		ge 04/01/2022 05/01/2022	04/01/21		ge 04/01/2022 05/01/2022	04/16/21	1/01/2021	ge 04/01/2022 05/01/2022		1/01/2021	ge 04/01/2022	05/01/2022	/01/2021	1/01/2021	ge 04/01/2022 05/01/2022	04/01/21	/01/2021	ase ae 04/01/2022	05/01/2022	First Month Rent 11/1/202	05/01/2022	04/01/20	701/2021	ge 04/01/2022	05/01/2022	U4/2U/2U V01/2021	1/01/2021	ge 04/01/2022 05/01/2022	Rent increase 9/1/2020	1/01/2021	04/01/20	701/2020 ease 03/2021	1/01/2021	ge 04/01/2022 05/01/2022	06/01/20	I/01/2021 ge 04/01/2022	05/01/2022	Rent Increase #1/2020 ease 06/01/2021	Jul/2021 ge 04/01/2022 05/01/2022	
			Rent Increase 03/01/2021	Utility Allowance Change 04/01/20	Z30 04/01/20 05/01/20	Rent Increase 03/01/2021	Rent Decrease 11/01/2021	Rent Limit Change 05/01/2022	5	Rent Decrease 11/01/2021	Utility Allowance Change 04/01/20 Rent Limit Change 05/01/2022	5	Rent Decrease	Utility Allow ance Change 04/01/20 Pent Limit Change 05/01/2022		Rent Decrease 11/01/2021	Utility Allow ance Change 04/01/20	Rent Inc	Rent Decrease 11/01/2021	Utility Allow ance Change 04/01/20	Rent Limit Change US/U1/2022	Rent Increase 02/01/2021	Rent Decrease 11/01/2021	Utility Allow ance Change 04/01/20 Rent Limit Change 05/01/2022	6	Rent Increase 08/01/2021	Utility Allow ance Change 04/01/20	Rent Limit Change 05/01/2022	First Mor	Rent Limit Change 05/01/2022		Rent Increase U2/U1/2U21	Utility Allowance Change 04/01/20	Rent Limit Change 05/01/2022	5 Rent Increase 05/01/2021	Rent Decrease 11/01/2021	Utility Allowance Change 04/01/20 Rent Limit Change 05/01/2022	l6 Rent increase 9	Rent Decrease 11/01/2021		Renter Increase 11/01/2020 Renter Insurance increase 03/2021	Rent Decrease 11/01/2021	Utility Allow ance Change 04/01/2022 Rent Limit Change 05/01/2022		Rent Decrease 11/01/2021 Utility Allowance Change 04/01/20	Rent Limit Change 05/01/2022	Rent Increase 06/01/2021	Rent Decrease 11/01/2021 Utility Allow ance Change 04/01/20 Rent Limit Change 05/01/2022	STATE OF THE PERSON NAMED IN COLUMN TWO IS NOT THE PERSON NAMED IN COLUMN TWO IS NAMED IN CO
	Linit &	229	å å	Utility Al	230 230	Re	A H	Rent	131	Re	Utility A. Rent	133		Utility A.	134	Re	Utility Al	135	Re	Utility A	Yen 136	2	Re	Utility A. Rent	232	R	Utility Al	Rent	233	Rent	234	řã	Utility Al	Rent	235 Re	Re	Utility A. Rent	236	ž ēž	138	Renter	A.	Utility A	140	Re Utility Al	Rent	. Re	Utility Al Rent	
	Unit #	229			230				131			133			134			135			136	2			232				233		234				687			236		138				140		77.7	4		
	2 2								TX9100227																				Current-Lawrence									Former-Giri		TX9100228									

3 2 0	3 1 1	3 2 2	Noncommission Date	open C best of the C	# 6 6 7 8	Tonnat Dail	5	= Pest Control and Renters	100	- tuo 0	Constitution	of Manth	oren de la company	Total Bodinal Diss
Former-Sharma	237	297	Dent Increase 11/1/2020	confered Date	# OI Deus	BAN REIN	5 8		GOS LEIR	017	מל	# OI MOTIUES	130	197
Current-Charles	ò	)	First Month Rent 02/01/2022	2		826	8 8	0 @	914	917	· "	2 2	- 0	1
	238	238	08/28/20		1Bed	870	88	Ю	963	917	46	14	644	
		Rent D	Rent Decrease 11/01/2021			826	88	0	914	917	ņ	40	0	
		Utility Allowa	Utility Allowance Change 04/01/2022			826	92		918	917	-	-	-	
		Rent Lim	Rent Limit Change 05/01/2022			826	92		918	1039	-121		0	645
Former-Ghimire	239	239	07/27/20		2Bed	1049	118	40	1172	1101	71	12	852	
		MTM	MTM fee added 8/1/2021			1049	118	105	1272	1101	171	4	684	1536
Current-Hollins			First Rent Month 01/01/2022	2		826	118	0	1096	1101	9	m	0	
		Utility Allowa	ance Change 04/01/2022			978	123		1101	1101	0	-	0	
		Rent Lim	Rent Limit Change 05/01/2022			928	123		1101	1246	-145		0	0
	240	240	05/19/20		2Bed	1065	19	18.42	1201.42	1101	100.42	Ξ	1104.62	
		Renter Insur	Renter Insurance Change 04/01/2021			1065	138	16.44	1199.44	1101	98.44	5	196.88	
		Kenti	Kent Increase Us/U1/2U21			1089	38	16.44	1219.44	1101	118.44	o i	592.2	
		Tall Yell D	Kent Detrease 17/01/2021			0 0	0 0	- 44 - 44	1107.44	500	6.44	ο,	32.2	
		Don't lim	Dow't imit Change 04/0 1/2022			0 00	3 5			1011	0 4	-	<b>&gt;</b> 0	40050
	244	241	04/01/20		1 Doc	0.00	3 8	ч	053	017	0 4 <u>7</u>	α	080	6.6261
		T the C	Rent Increase 01/01/2021		2	880	8 8	οur	973	- 1-0	26	) <u>†</u>	616	
		Dant D	Pent Decrease 11/01/2021			908	8 8	) C	2.0	710	) (	· v	) -	
		I Hilthy Allows	ance Change 04/01/2020			826	8 8	5	1 00	- 1-0	? -	) <del>-</del>	o <del>-</del> -	
		Pent I in	Pent I init Change 05/01/2022			928	4 6		2 0	1030	101	-	- c	905
	070	240	Dont Increase 0(1/0000		1000	020	700	ч	0 0 0	647	112	ć,	193	2006
	747	Don't	Dent Increase 9/1/0001		200	200	8 8	יא כ	920	- 50	- 4 - 3	<u>4</u> c	113	
		Rent D	Rent Decrease 11/01/2021			928	8 8	) C	010	- 5	3 "	4 fč	7	
		Hilliby Allows	ance Change 04/01/2022			908	8 8	,	2 0	- 1-		) <del>-</del>	· -	
		Rent Lim	Rent Limit Channe 05/01/2022			826	2.6		2.6	1039	-121	-	- c	245
	243	243	Rent Increase 06/01/2021		2Red	1010	118	u:	1133	1101	32	40	160	2
		Rent D	Rent Decrease 11/01/2021			978	118	0	1096	1101	-5-	rO.	0	
		Utility Allow a	Utility Allowance Change 04/01/2022			978	123		1101	1101	0	•	0	
		Rent Lim	Rent Limit Change 05/01/2022			978	123		1101	1246	-145		0	160
Former-Mpongo	244	244	04/01/21		2Bed	982	118	0	1103	1101	2	10	20	20
ormer-DeLaurencio	145	145	04/01/20		2Bed	1005	118	40	1128	1101	27	ю	135	
		Rentir	Rent Increase 09/01/2020			1030	118	co.	1153	1101	52	12	624	
		Rentir	Rent Increase 09/01/2021			1049	118	105	1272	1101	171	2	342	1101
Current-Wilhite		HIST Re	First Rent Month 02/01/2022			8/6	198	0	1096	1101	ç,	7	D :	
		Ounity Alidwa	Utility Allow ance Change 04/01/2022			8/6	123		1101	1101	D ;	-	<b>&gt;</b> •	
	440	Well Cill	Relic Citiality Conditions	Man Landson		0 0	671		2	1240	04-0		> 0	
	04.	04.	1470000	IAG Fedder	000	0007	0.4	ц	0011	4404	- E	* *	0 0	
	147	14/ Dept D	11/6/2UZ		pag7	1000		о 4	1123	1911	77	<u> </u>	242	c,c
	0,40	1100	cuedae 11/01/2021		000	9/00		D 4	101	1101	⊃ 5	n 0	- c	747
	0	1400	Dept Increase 2/1/2020		pagz	1000	5 0	пч	1140	1101	7.7	n 0	243	
		Dent	Dent Decrease 11/01/2021			070	2 0	o c	1006	1101	, u	n u	2,7	
		Hillity Allows	ance Change 04/01/2022			82.5	123		1101	1101	? =	) <del>-</del>	) C	
		Rent I im	Rent Limit Change 05/01/2022			078	123		100	1246	-145		) C	999
	245	245	04/01/20		DBad	1065	277	u	1188	1101	2 7	o	783	200
	C47	Dent Ir	U4/U1/20 U4/U1/20 Dent Increase 01/01/2021		nagz	1085	0 17	יא כי	1208	1101	107	<i>v</i>	1070	
		Dent	Dent Derrease 11/01/2021			978	0.7	) C	1096	1101	<u> </u>	2 ⊂	200	
		LIMITA Allow	Hillia Allow and Change 04/01/2021			070	- 6	<b>-</b>	1404	1101	? -	o +	o c	
		Don't lim	ance change 04/01/2022			0 70	2 6			1011	146	-	<b>&gt;</b> 0	4080
	0.00	Kerii Liiii	Refit Limit Criange 03/01/2022		0.00	0/6	27	1	101	1240	- 140	2	0 6	1000
	246	246	04/01/20		7Bed	0201	D :	n ı	901	500	6	Ξ (	627	
			Rein increase 03/01/2021			000	D 0	D 0	000	1017	ò	D 4	960	
		O HEAT WILLIAM	etiedse i i/o i/zuz i			0 00	0 0	5	1090	5 6	? 0		<b>-</b>	
		Dont Line	Don't I imit Change 04/0 1/2022			0 0	57		101	1000	) 145	-	> 0	4000
	747	247	Dent Increase 05/01/2020		DBad	975	277	u	1001	1101	1 0	13	0 0	0201
		Rent Ir	Rent Increase 05/01/2021		3	1000	170	υr	1123	1101	000	<u> </u>	132	
			Rent Decrease			978	110	o c	1096	1101	7 4	) kc	7 0	
		Hilliby Allows	CCOCATON Papage Change 04/01/01/02			0 0	- 0	0	200		0 0	,		
			1			C > 5							_	

Exhibit 1 Gross Rent Refund Calculations

	Total Refund Due			88			00000	14			1	148					905	3				295			183	3			43				170				43			37		579		-	255			13			55				67			83	
		88	<b>-</b> -		14	0	0	0	147	0	← 1	0,00	192	136	200	· •		09	234	0	-	0	182	<b>.</b>		42	; 0	· <del></del>	0	24	153	0 :	← c	42	0	- (	0 5	36		. 0	186	393	<b>-</b>	. 0	255	Z	. –	0	25 ⊂	·	0	æ 5	<u>.</u>	← (	900	52	o	0	
	of Months	4	o <del>-</del>	-	7	2	-		7	ç,	-	c	7 7	₽ +	- u	· -		10	60	5	-		7	ο,	-	7	- 40			4	е .	ю.	-	7	5	-	,	o r	, <del>-</del>	:5	9	თ (	.7 -	ч	ro c	ν и:	· -		o д	-		თ ≺	t ro		5	2	÷ +		
	vercharge #	22	ņ c	-145	2	ψ.	0	-145	21	ņ	<b>←</b> !	-121	96	36 38	90	? +	-121	9	26	ကု	-	-121	26	η,	121	2 9	, eņ	· -	-121	9	51	e7 .	- ;	9	e,	<b>-</b> !	-121	ر اب ص	? -	-121	31	131	7 -	-121	51	ې م	-	-121	<u>ه</u> و	·	-121	9 %	3 9	- 5	171-	26	ņ ←	-121	
	Rent Limit O	1101	5	1246	1101	1101	1101	1246	917	917	917	1039	20 c	- 10	- 10	- 1-	1039	917	917	917	917	1039	917	/ L0	1039	917	917	917	1039	917	917	917	1030	917	917	716	1039	917	716	1039	917	716	917	1039	917	- 60	917	1039	917	917	1039	917	917	917	917	917	917	1039	
	oss Rent F	1123	1096	1101	1103	1096	1101	1101	938	914	918	918	1013	900	014	1 0 0	918	923	943	914	918	918	943	414	918	973	914	918	918	923	896	914	918	923	914	918	918	923	418	918	948	1048	914	918	896	923	918	918	923	918	918	923	914	918	923	943	914	918	
Mandatory Fee = Pest Control and Renters	O	υ			5				ю				601						ю				un o								Q.			co.	0			νo c				105				n c			ъ с			y cy				10 (			
		118	178	123	118	118	123	123	88	88	92	92	88	8 8	8 8	8 8	20	88	88	88	92	92	88	00 00	26 68	7 88	8 88	92	92	88	88	88	92	88	88	92	92	88 88	8 6	92	88	88	8 6	92	888	00 00	92	92	8 8	35	92	88 88	8 88	92	76	8:	98	92	
	Tenant Paid Rent	1000	9/0	978	086	978	978	978	845	826	826	826	078	000	936	978	929	830	850	826	826	826	850	826	826 836	830	826	826	826	830	875	826	826	830	826	826	826	830	828	826	855	855	826 826	826	775	826	826	826	830 826	826	826	830	826	826	970	850	826 826	826	
	# of Beds				2Bed				1Bed				pagi					1Bed					1Bed			1Bed				1Bed				1Bed				1Bed			1Bed				1Bed				1Bed			1Bed			1Bed				
	Corrected Date																																																										
	Noncompliance Date	First Month Rent 07/01/2021	Refit Decrease 1 (VII) 2021	Rent Limit Change 05/01/2022	04/01/21	Rent Decrease 11/01/2021	Utility Allowance Change 04/01/2022	Rent Limit Change 05/01/2022	04/01/21	Rent Decrease 11/01/2021	Utility Allowance Change 04/01/2022	Rent Limit Change 05/01/2022	U4/U1/2U	07/01/2020 MTM fee added	Dent Decrease 11/01/2021	IIIIIIII Allowance Change 04/01/2022	Dent Limit Change 05/01/2022	04/01/20	Rent Increase 02/01/2021	Rent Decrease 11/01/2021	Utility Allowance Change 04/01/2022	Rent Limit Change 05/01/2022	04/01/21	Refit Decrease 1 /0 1/2021	Utility Allowance Change 04/01/2022	0401721	Rent Decrease 11/01/2021	owance Change 04/01/2022	Rent Limit Change 05/01/2022	04/01/21	Rent Increase 08/01/2021	Rent Decrease 11/01/2021	Utility Allowance Change 04/01/2022	04/01/21	Rent Decrease 11/01/2021	Utility Allowance Change 04/01/2022	Imit Change U5/U1/2U22	51 Rent Increase 5/1/2021 Pent Decreased 11/1/2021	Utility Allowance Change 04/01/2021	Rent Limit Change 05/01/2022	02/22/21	MTM Fee added 08/01/2021	FIRST MONTH Rent 2/1/2022  Allowance Change 04/01/2022	Rent Limit Change 05/01/2022	MTM Fee added 02/01/2021	First Morial Refit 09/01/2021 Rent Decreased 11/1/2021	Utility Allowance Change 04/01/2022	Rent Limit Change 05/01/2022	56 02/01/21 Rent Decrease 11/01/2021	Utility Allowance Change 04/01/2022	Rent Limit Change 05/01/2022	04/01/21	Rent Decrease 11/01/2021	Utility Allowance Change 04/01/2022	Rent Limit Criarige 05/01/2022 161 04/01/21	Rent Increase 9/01/2021	Rent Decrease 11/01/2021 Utility Allowance Change 04/01/2022	Rent Limit Change 05/01/2022	
	Cnit *	248	LHIRA A HO	Rent	250	Rent	Utility Allo	Rent L	151	Rent	Utility Allo	Rent L	701	0/20	Dent	I Hilly Allo	Dent I	153	Ren	Reni	Utility Allo	Rent	154	Tax .	Utility Alic	155	Rent	Utility Allo	Rent L	156	Ren	Reni	Utility Alik	157	Rent	Utility Alic	Hent	251 Dent	Utility Allo	Rent	254	M-W W-W	IIIIII Allo	Rent L	255	Rent	Utility Allc	Rent L	256 Rent	Utility Allc	Rent L	257 Pe	Rent	Utility Alic	161	Re	Reni Utility Allo	Rent L	
	Unit #	248			250				151			0.5	701					153					154			155	3			156				157				251			254				255				256			257			161				
	* NIB	Current-Shretha							TX9100230																																Former-Bhattarei	1	Current-Bodde		Former-Sidgel	Current-Foreman			Former-Jnawali										

Exhibit 1 Gross Rent Refund Calculations

	Total Refund Due				423					40.6	261			553	322			231				988	2000			242			156				48			5				829			88			218			1222				
	one	192 230	0	_	0	0	132	62	<b>,</b>	← 0	552	3 0	. —	0	322	230	o -	- 0	368	616	o +		242	7 0	0	0 ;	6	o +	- 0	· vo	42	> ←	- 0	06	o ,		132	122	100	3 0	8 0		0	217	> ←	. 0	636	101	0	78	12	0	-
	5	<u>7</u> 4	o co	-			12	2	o,	-	13	g (a)	-		7	40 4	n -	3	80	= 1	ω ~	<del>n</del> š	11	. 40	-	ı	n w	n +	-	5	2 1	o <del>-</del>		15	ro.	-	9	1	o -		4 4	n		r .	o <del>-</del>		o r	) <del>-</del>	i S	€ +	- 2	40	-
	Overcharge #	5 4	? e?	-	-121	0	F	91	η,	- 0	-121	? e9	' <del></del>	-121	46	46	? -	-121	46	56	ტ 4	121	121-	14	0	-145	- c	ņ +	-121	-	21	7 +	-121	ဖ	ტ,	-121	22	122	g (2	3 4	22	? o	-145	£ '	? <del>-</del>	-121	106 97	<u>=</u>	-21	9 10	9	ကု	-
	Ħ	917	917	917	1039		917	917	917	917	917	917	917	1039	917	917	7 10	1039	917	917	917	1030	1101	1101	1101	1246	- L	- 10	1039	917	917	0 0	1039	917	716	917 1039	1101	1101	1101	1246	1101	1101	1246	917	9 6 7 7	1039	917	917	1039	917	917	917	917
ı	Gross Rent	900	914	918	918	0	928	948	914	919	963	914	918	918	963	963	4 0	919	963	973	914	20 0 20 0	1123	1096	11011	1101	940	4 0	9 6 0 8	918	938	2 G	918	923	914	919	1123	1223	1796	1201	1123	1101	1101	948	918	918	1023	1018	1018	923	923	914	918
Mandatory Fee = Pest Control and Renters	Insurance	יא כ	0				ĸo:	ស	<b>-</b>		ų.	. 0			40	4O 0	5		ю	יסי	0		ч	. 0		ı	n c	5		rO.	ın o	0		40	0		ю	105	8 5	<u> </u>	4O C	<b>5</b>		ио (	0		9 10	9	100	5		0	
	A &	8 8	8 88	92	92		88	88	8 8	250	97 88	8 88	92	92	88	88 8	8 8	92	88	88	888	2 6	118	110	123	123	8 8	0 0	92	88	888	8 6	92	88	88 8	26.6	118	118	138	123	118	123	123	88 8	8 6	92	88 88	92	92	88 88	8 8	88	00
	Tenant Paid Rent	258	826	826	826		835	855	826	978	870 870	826	826	826	870	870	970	826	870	880	826 936	826 836	1000	978	978	978	655	979	826 826	825	845	826	826	830	826	826 826	1000	1000	9/8 82 82 82	978	1000	978	978	855	826 826	826	830	826	826	830	830	826	908
	# of Beds	2001					1Bed				1Red	200			1Bed	1Bed			1Bed				DRPd	222			IRed			1Bed				1Bed			2Bed				2Bed			1Bed			1Bed		9	1Bed			
	Corrected Date	5				No Ledger									21																																						
	Noncompliance Date	11/2021	/1/2021	04/01/2022	5/01/2022	08/01/20	08/01/20	11/2021	11/2021	5.04/01/2022	10/10/1/2022	11/2021	04/01/2022	5/01/2022	Rent 07/01/202	04/01/21	0.07071	5/01/2022	04/01/20	11/2020	71/2021	5/01/2022	12/01/20	11/2021	9 04/01/2022	5/01/2022	12/11/21	000010000	5/01/2022	04/01/21	1/2021	04/01/2022	5/01/2022	07/21/20	01/2021	9 U4/U1/2U22	04/01/20	01/2021	71/2021 • 04/01/2022	5/01/2022	07/01/21	04/01/2022	5/01/2022	03/17/21	04/01/2022	5/01/2022	04/01/21	04/01/2022	5/01/2022	06/29/20 B/01/2021	3/01/2021		• NA/N1/2022
	Noncon	Pent Increase 06/01/2021	Rent Decreased 11/1/2021	Utility Allowance Change 04/01/2022	Rent Limit Change 05/01/2022	0	0	Rent Increase 08/01/2021	Rent Decrease 11/01/2021	Utility Allowance Change 04/01/20	761 10/109/20 10/109/20	Rent Decrease 11/01/2021	Utility Allowance Change 04/01/2022	Rent Limit Change 05/01/2022	First Month Rent 07,		Reflicted to 1701/2021	Rent Limit Change 05/01/2022		Rent Increase 12//01/2020	Rent Decreased 11/1/2021	Utility Allowance Change 04/01/20	5 - AB   B   C   AB   B   C   AB   B   C   AB   B   C   AB   C   A	Rent Decrease 11/01/2021	Utility Allowance Change 04/01/2022	Rent Limit Change 05/01/2022	USV Dent Decreases	Hilliby Allowance Change 04/01/2020	Rent Limit Change 05/01/2022	,	Rent Increase 09/01/2021	Utility Allowance Change 04/01/2021	Rent Limit Change 05/01/2022	0	Rent Decrease 11/01/2021	Utility Allow ance Change 04/01/2022 Rent Limit Change 05/01/2022	0	MTM Fee added 10/01/2021	Rent Decreased 11/1/2021	Rent Limit Change 05/01/2022	11 Deat Destace 11/1/2021	Utility Allowance Change 04/01/2022	Rent Limit Change 05/01/2022		Utility Allowance Change 04/01/2022	Rent Limit Change 05/01/2022	13 04/01/21 Pent Decreased 11/1/2021	Utility Allowance Change 04/01/2022	Rent Limit Change 05/01/2022	104 06/29/20 MTM Fee added 08/01/2021	MTM fee removed 09/01/2021	Rent Decreased 11/1/2021	Litility & Ilow and Change 04/01/00
	Unit #	Rent	Rent	Utility Allo	Rent	163	164	Ren	Keni	Offility Alic	761 261	Rent	Utility Allo	Rent L	262	263	Litility Allo	Rent	264	Ren	Keni Hitti	Utility Alic	301	Rent	Utility Allo	Rent L	302	LITITIA A IIO	Rent L	303	Ren	Utility Allo	Rent	307	Rent	Utility Alic Rent L	308	MTM	Reni Hillih/ Allo	Rent L	401	Utility Allo	Rent L	402	Utility Allo	Rent	403 Pent	Utility Allo	Rent L	404 MTM	MTM	Rent	HHIIIV Allo
	Cuit #	701				163					261	2			262	263			264				301			0	302			303				307			308				401			402			403			404			
	* 2														Former-Montoya								TX 100214	1700000																													

	Total Refund Due			73	2			97		282	1		0					27		724						1669	000					The second second	1346				638	)			44	70		c	0		965	3				330	7.00			113				151
	Refund Due	42	o •	- c	98	2 ⊏	) <del>-</del>	- c	• •	282	-	) C	0	0	324	95 45 6	<b>&gt;</b> 0	<b>.</b> .	220	504	0	247	2 0	<u></u>	o c	o c	2 6	402	672	187	0	0	0	176	462	<b>&gt;</b> C	o e	24		0	0	70	0	0 0	0.00	0,0	95	} =	72	182	0	← 0	113	7 -	) <del>(</del>	0	72	e «	<b>)</b> +	
	# of Months	7	ω 4	=	ā	2 u	) <del>-</del>		0	1 (5		1 ←		cy.	12	N 1	o <del>-</del>	-	10	12		*	_ o	υ	) <del>,</del>	7	ц	) (C	) (g	· <del>-</del>	ю	~		ω;	_ 4	D +	-	0	4 40	-		10	4	-	ç	2 4	t <del>-</del>		12	~	9	<del>.</del> .	r	~ <b>L</b> C	) <del>-</del>		12	o, i	o -	£
	Overcharge #	ဖ	ņ,	- 151	. (4	o "	, -	-121	9 67	47	Α,	) c	-145	ņ	27	7,	o o	17.0	22	42		7.7	100	- - - -	? c	175	1 1	- 19	112	187	ΨĢ	0	-145	22	42	7 c	-145	22	5.	0	-145	7	ή	0 ,	-140	` u	95	-145	9	26	တု	← <u>ç</u>	121	2 m	) <del>-</del>	-121	9	26	η -	-121
	ij	917	917	1030	917	917	- 10	1039	1101	1101	1101	1101	1246	1101	1101	1101	5 5	1246	1101	1101		4404	1	100	1 2	1246	1101	1101	1101	1101	1101	1101	1246	101	5 5	101	1246	1101	1101	1101	1246	1101	1101	1101	1246	1101	1101	1246	917	917	917	917	917	- 10	917	1039	917	917	917 710	1039
	<b>Bross Rent</b>	923	914	0 0 0	803	917	20.0	918	1098	1148	1096	1101	1101	1098	1128	1148	1096	55	1123	1143		1170	1200	1006	1101	101	1110	1168	1213	1288	1096	1101	1101	1123	1000	1101	1101	1123	1096	1101	1101	1108	1096	110	1101	1096	1196	1101	923	943	914	918	0 00	000	918	918	923	943	914	918
9 - v	nce i	ω.	0		u	o c	)		VC	40	) C	0		S.	D.	e c	<b>-</b>		ıco	rC		ч	אכ				ų	ט ער.	o un	40	0			י כטי	00	<b>-</b>		47	0			D.	0		L	0 0	100	0	ĸ	2	0		u	o =	,		rQ.	un (	-	
		88	88 8	26	1 00	3 8	8 6	20	118		0 00	23.0	123	138	9		0 0	23	118	118		0.7	0 0	9 0	2 6	3 6	200	0 00			18	123	123	2	0 0	9 8	2.5	118		123	123	118	118	123	57	D 00		23	88	88	88	95	25	8 8	92	92	88	æ 8	8 8	92
	Tenant Paid Rent																																											978																
	S	1Bed			1Bed				2Bed					2Bed					2Bed			200	nagz				2000	7007						2Bed				2Red	200			2Bed			000	Dag7			1Bed				1Bod	000			1Bed			
	Corrected Date																																																											
	Noncompliance Date	03/01/21	Rent Decreased 11/1/2021	Dent I imit Change 05/01/2022	Dent Increase 7/1/0000	Dent Decreased 11/1/2021	Hilliby Allowance Change 04/01/2022	Rent Limit Change 05/01/2022	04/01/21	Rent Increase 06/01/2021	First Month Rent 02/01/2022	Utility Allowance Change 04/01/2022	Rent Limit Change 05/01/2022	04/01/20	Rent Increase 09/01/2020	ncrease U9/U1/2U21	Jecreased 17 1/2021	alice Change 04/01/2022	04/01/20	Rent Increase 03/01/2021	First Month Rent not charged as of 3/1/2022		Dant Increased 03/01/20	Dent Decreased 11/1/2001	Hillips Allowance Change 04/01/0000	III Allow after Charles 04/01/2022	04/01/00	Z 04/01/20 Rent Increase 11/01/2020	Rent Increase 04/01/2021	Rent Increase 10/01/2021	Rent Decreased 11/1/2021	Utility Allowance Change 04/01/2022	Rent Limit Change 05/01/2022	04/01/20	Refulliciedse 12/01/2020	Helity Allowance Change 04/01/2022	Rent Limit Change 05/01/2022	08/13/21	Rent Decreased 11/1/2021	Utility Allowance Change 04/01/2022	Rent Limit Change 05/01/2022	04/21/20	First Month Rent 12/01/2021	Utility Allowance Change 04/01/2022	Refit Limit Criarige US/U1/2022	12 Rent Decreased 11/1/2021	MTM fee added 03/01/2022	7/1/2022	04/01/20	Rent Increase 04/01/2021	Rent Decreased 11/1/2021	Utility Allow ance Change 04/01/2022	Rein Linn Change 03/01/2022	Rent Decreased 11/1/2021	Utility Allowance Change 04/01/2022	Rent Limit Change 05/01/2022	08/01/20	Rent Increase 08/01/2021	Rent Decreased 11/1/2021	Rent Limit Change 05/01/2022
	Unit #	405	Kent	Dent Lin	407	- Dant	Liftiity Allow	Rent Lin	408	Rent	First M	Liftifix Allow	Rent Lin	309	Rent	Kent	Tan total	Rent Lin	310	Rent	First Month Re.	04.4	- Tradi	Trad	LININA Allow	Dent Lin	040	Rent	Rent	Rent	Rent L	Utility Allow	Rent Lir	409	- YEI	HHIRV Allow	Rent Lin	410	Rent	Utility Allow	Rent Lin	411	First M	Utility Allow	Net I	Rent	MTMf		315	Rent	Rent	Utility Allow	216 216	Dio Dio	Utility Allow	Rent Lin	317	Rent	Hillihy Allow	Rent Lin
	Unit #	405			707	5			408					309					310			2 40					010	2						409				410	ŗ			411			077	214			315				316	5			317			
	# NIB								Former-Pandey		Current, Thomas			TX100215					Former-Kangar		Current-Shrestha																					Former-Esquivel	Current-Dhakal			Louiner		Current - Bah	TX100216											

* Z								Mandatory Fee = Pest Control and Renters						
	Unit #	Unit *	Noncompliance Date	Corrected Date	# of Beds	Tenant Paid Rent	δ.	Insurance	Gross Rent	RentLimit	Overcharge	# of I	Refund Due	Total Refund Due
	318	318 Rent Der	18 06/14/21 Rent Decreased 11/1/2021		1Bed	830 826	8 8	- C	923	917	ဖက္	4 rc	24	
		Utility Allowar	Utility Allowance Change 04/01/2022			826	92		918	917	-	-	ı <del></del>	
č	6	RentLimit	Change 05/01/2022		ţ	826	95	i.	918	1039	-121	(	o (	52
Current-Taylor	<u>.</u>	First Mor	First Month Rent 1/01/2022		200	826	8 8	30	914	917	8 9	νm	Ž 0	7.1
		Utility Allowar	Utility Allowance Change 04/01/2022			826	92		918	917	- !	-	- 1	37
	990	Hent Limit	Change Us/U1/2022		1004	826	35	ų	918	1039	-121	0	U 2	J
	320	Sent Der	rent increase 10/01/2020		000	826	8 8	, c	913	716	o eņ	<u>.</u> 40	0 ⊂	
		Utility Allow ar	nce Change 04/01/2022			826	92	)	918	917	· –	) <del>-</del>	) <del>-</del>	
	34000	Rent Limit	Change 05/01/2022		16 10000	826	92	36	918	1039	-121	2	0	79
	321	321	21 07/15/21		2Bed	900	2 9	vo o	1123	1101	22	2 1	44	
		THIIN Allowar	DEADER TIMES			9/6	123	>	1101	<u> </u>	? <b>-</b>	n <del>←</del>	o c	
		Rent Limit	Rent Limit Change 05/01/2022			978	123		101	1246	-145	3	. 0	44
	322	322	05/27/20		2Bed	1000	118	co.	1123	1101	22	12	264	
		Rent Inc	Rent Increase 06/01/2021			1020	9 5		1143	1101	42	un u	210	
		II Hilify Allowar	ore Change 04/01/2027			970	0 0	<b>-</b>	1101	101	7	n <del>-</del>	<b>)</b> C	
		Rent Limit	Change 05/01/2022			978	123		1101	1246	-145	-	. 0	474
	415	415	Rent Increase 02/01/2021		1Bed	835	88	9	928	917	Ξ	o	66	
		Rent De	preased 11/1/2021			826	88	0	914	917	ကု	чо	0	
		Utility Allowar	nce Change 04/01/2022			826	95		918	917	← ç	-	← 0	700
Formar Gunna	416	A16	Citatige 03/01/2022		Lag-	979	7 0	ų	0 0	1039	7 9	43	D C2	3
D	<u>-</u>	MTM fe	e added 7/1/2021		200	830	8 8	105	1023	917	106	7 40	530	602
Current-Freitas		First Mon	th Rent 02/01/2022			826	88	0	914	917	6-	2	0	
		Utility Allowar	Utility Allowance Change 04/01/2022			826	92		816	917	- ç	<u>.</u>	← 0	
	417	A17	Pent Increase 12/01/2020		1Bpd	070	2 88	ų	0 00	917	11	Ŧ	131	-
		Rent Dec	reased 11/1/2021			826	8 88	. 0	914	917	. m	. vo	0	
		Utility Allowar	Utility Allowance Change 04/01/2022			826	92		918	917	-	-	•	
	440	Kent Limit	Change U5/U1/2U22		1Dod	826	95	ц	919	1039	-121	ć.	0 %	122
	<u>1</u>	Rent Der	Rent Decreased 11/1/2021		000	826	8 88	, c	914	210	D 07	<u>'</u> 4:	7 -	
		Utility Allow ar	nce Change 04/01/2022			826	92		918	917	-	-	~	
		Rent Limit	Change 05/01/2022			826	92		918	1039	-121		0	73
Former-Mekhall	419	419	419 WTM Fee added 02/01/2021		1Bed	770	88	105	963	917	46	r~ 0	322	322
Current-Pitchiora		Dent De	Plist Mullili Relit 9/1/2021			030	8 8	0 0	923	- t	٥ م	νu	2 c	
		Utility Allowar	nce Change 04/01/2022			826 826	95		1 8 6	- 20	? -	) <del>-</del>	o (-	
		Rent Limit	Rent Limit Change 05/01/2022			826	92		918	1039	-121		0	13
	420	420	08/01/20		1Bed	830	8	5	923	917	9	12	72	
		Rent Der	Rent Increase Us/U1/2021 Rent Decreased 11/1/2021			826	8 8	o c	943 212	- L- C-	9 6-	n u	10° C	
		Utility Allowar	nce Change 04/01/2022			826	95	o	918	917	, <del>-</del>	) <del>-</del>	) -	
		Rent Limit	Change 05/01/2022			826	92		918	1039	-121		0	151
Former-Bhusal	421	421 Dent Increase	421 04/01/20 Dent Increase 10/01/2003 and MTM fee		2Bed	086	118	ę.	1103	1101	2	ဖ	12	
		2000	added			1000	118	105	1223	1101	122	13	1586	
Current-Murry		First Mon	th Rent 01/01/2022			978	118	0	1096	1101	9	თ	0	
		Utility Allowar Rent Limit	Utility Allow ance Change U4/U1/2U22 Rent Limit Change 05/01/2022			9/6 8 82 8 82	123		1101	1101	-145		<b>)</b> C	1598
	422	422	04/01/21		2Bed	1020	118	20	1143	1101	42	7	294	
		Rent Dec	Rent Decreased 11/1/2021			978	118	0	1096	1101	-5	40	0	
		Utility Allowar	Utility Allow ance Change 04/01/2022  Bent I init Change 05/01/2022			978	123		1101	1101	145	-	0.0	No.
TX100217	324	324	04/01/20		1Bed	870	2 88	9	963	917	46	2	460	
		Rent Ir	Rent Increase 3/1/2021 Rent Decreased 11/1/2021			830 826	88	o ۵	983	917	98	00 KD	528 0	
		Utility Allowar	Utility Allowance Change 04/01/2022			826	95	)	918	917	· –	) <del>-</del>	) <del>-</del>	

Exhibit 1 Gross Rent Refund Calculations

	Total Refund Due				1015	0				1919	2			1670	2			865				439	0					1382				300	906		909	200			7198				1055			090	600		857	0202020
	Refund Due	552	462	<b>&gt;</b> -	- =	74	804	435	0 0	<b>&gt;</b> c	609	1070	0	00	360	504	0 -	- 0	208	230	o •	- c	360	299	252	10.	10	0	156	497	0	← 0	0 00	969	0 0	969	1177	9329	. 0	460	594	) <del></del>	0	506 462		≂ €	460	396	o c	C
	# of Months	12	۲ - ۱	n <del>-</del>	<del>-</del> 80	2	12	ųo i	νo -	-	7	10	ю.	<b>5</b>	10	on on	ĸ.	-	13	Ф	φ, 4	-	10	~	2 7	4 ←	েশ্ব		യറ	4 I~	യ	<b>∑</b> #	o	0 40	<del>-</del>	00	Ξ.	o ←	7/1	10	on 4c	· —		7	- vo	~	10	9 4	) <del>-</del> -	
	Overcharge	46	99	? -	-121	37	67	67	ψ	145	87	107	φ,	145	36	56	ლ.	-121	16	46	ო,	-121	36	18	126	5 5	1 5	-21	26 126	71	ဇှ	← <u>ç</u>	-121	6 49	0	87	107	00L	-145	46	99 %	, –	-121	46 66	<b>9</b>	- 5	46	99	5 ← <u>1</u>	200000000000000000000000000000000000000
	RentLimit	917	917	917	1039	1101	1101	1101	1101	1346	1101	1101	1101	1101	917	917	917	1039	917	917	917	1039	917	917	917	91.7	917	1039	512	917	917	917	1039	=======================================	1101	1101	1101		1246	917	917	917	1039	917	917	917	917	917	91.7 1039	000000000000000000000000000000000000000
	Gross Rent	963	983	4 0	0 00	1138	1168	1188	1096	5 5	1188	1208	1096	1101	953	973	914	918	933	963	914	0 0 0 0 0	953	866	1043	1019	1018	1018	943	988	914	918	918	1096	1101	1188	1208	1101	1101	963	983	918	918	963	914	918	963	983	9 6 6 4 8 6	1000000000
Mandatory Fee = Pest Control and Renters	Insurance	S.	s o	5		5	-CD	KD I	0		9	· Φ	0		49	ю	0		5	c)	0		5	Đ.	to cu	105	<u>5</u> 2	100	5 2	5 5	0		ų			rb	KD (	<b>5</b>		£0.	ے مہ	)		o vo	0 0		ф	40 0	<b>-</b>	
∑ "	Ą	88	88	8 6	92	118	118	118	118	2,33	118	118	118	123	2 88	88	8 1	92	88	88	88 8	26	88	88	88	8 8	95	92	8 8	8 8	8	92	97	2 = =	123	118	118	1188	123	88	88 88	92	92	8 8	88	92	88	888	8 6 8 8	1000000
	Tenant Paid Rent	870	890	970	826	1015	1045	1065	978	9/6	1065	1085	978	978	860	088	826	826 826	840	870	826	979	860	902	950	979 836	826	826	850	895	826	826	826 1065	978	978	1065	1085	8/8	978	870	890 826	826	826	89U	826	826	870	068	826 826 876	100000000000000000000000000000000000000
	# of Beds	1Bed				2Bed					2Bed				1Bed				1Bed				1Bed						1Bed				2000	nag7		2Bed				1Bed				1Bed			1Bed			
	Corrected Date																																																	
	Noncompliance Date	04/01/20	Rent Increase 04/01/2021	Refit Decreased 11/1/2021	Rent Limit Change 05/01/2022	04/01/20	Rent Increased 06/1/2020	Rent Increase 06/01/2021	Rent Decreased 11/1/2021	Dent Limit Change 04/01/2022	04/01/20	Rent Increase 11/01/2020	Rent Decreased 11/1/2021	Utility Allowance Change 04/01/2022  Dent Limit Change 05/01/2022	04/01/20	Rent Increase 02/01/2021	Rent Decreased 11/1/2021	Rent Limit Change 05/01/2022	Rent Increase 5/1/2020	Rent Increase 06/01/2021	Rent Decreased 11/1/2021	Rent Limit Change 05/01/2022	04/01/20	Rent Increase 02/01/2021	Rent Increase 09/01/2021	Kent Decreased 11/1/2021 MTM fee added 03/01/2022	Utility Allowance Change 04/01/2022	Rent Limit Change 05/01/2022	25 04/01/20 MTM fee added 02/01/2021	Rent Increase 04/01/2021	Rent Decreased 11/1/2021	Utility Allowance Change 04/01/2022	Rent Limit Change US/01/2022	Rent Decreased 11/1/2021	Utility Allowance Change 04/01/2022	04/01/20	Rent Increase 12/01/2020	Kefit Decreased 11/1/2021 Utility Allowance Change 04/01/2022	Rent Limit Change 05/01/2022	04/01/20	Rent Increase 02/01/2021 Pent Decreased 11/1/2021	Utility Allowance Change 04/01/2022	Rent Limit Change 05/01/2022	9 U4/18/20 Rent Increase 04/01/2021	Rent Decreased 11/1/2021	Utility Allowance Change 04/01/2022	06/06/20	Rent Increase 05/01/2021	Utility Allowance Change 04/01/2022 Rent Limit Change 05/01/202	
	Unit #	325	Rent In	Hillity Allowa	Rent Limit	326	Rent In	RentIn	Rent De	Oullily Allowa Pent Limit	327	Rent Inc	Rent De	Utility Allowa.	328	Rent In	Rent De	Rent Limit	329	Rent In	Rent De	Dent Limit	424	Rent In	Rent In	MTM fee	Utility Allowai	Rent Limit	425 MTM fee	Renting	Rent De	Utility Allowa.	Kent Limit	428 Rent De	Utility Allowa,	427	Rent In	Utility Allow as	Rent Limit	428	Rent In	Utility Allowa	Rent Limit	429 Rent Inc	Rent De	Utility Allowa.	331	Rent In	Utility Allowal	STREET STREET STREET STREET
	Unit #	325				326					327				328				329				424						425				907	0.24		427				428				429			331			
	* Z																																														TX100218			

	Total Refund Due				790				345	3				700		÷	-			461			767	707			40			1352				70				1	1858					1508			22	6	1640	
	Refund Due	2/9	6 0	· <del>-</del>	0	252	92	۰,	- c	147	552	0	<u>-</u>	0	0	⊂	460	0	-	0	286	368	- 61	7 0	35	0 (		912	430	₽ °	0 %	2 0	0	0	1104	610	0	0	130	87-	918	0	0	0	77 0	. 0	0	176	1464	
	# of Months	v -		-		12	6 1	ųo •	-	7	12	ر د	-		2	-	10	) u:	-		Ξ	00 e	o -		ъ	ф.	-	12	ъ	co.	10	ე სე	5	i	2 5	<u>V</u> 40	45	-		4 a	၁၈	·ΨΩ	-	3	- v.	·		ω ;	7 0	4 —
	Overcharge	5 4	. m	-	-121	21	46	.,	151	21	46	ကို	-	-121	ņ	- 5	46	9 07	-	-121	26	46	407	-121	_	ι, ch	-145	92	98	2	7	- 4º	0	-145	7.8	122	9-	0 !	-145	252	102	-5	0	-145	77	0	-145	22	122	0
	RentLimit	917	917	917	1039	917	917	917	1030	917	917	917	917	1039	917	917	917	917	917	1039	917	917	- 10	1039	1101	1101	1101	917	917	1101	1101	1101	1101	1246	1161	100	1101	1101	1246	1101	1101	1101	1101	1246	5 5	1101	1246	1101	1101	1101
	Gross Rent	20 C	914	918	918	938	963	914	9 o	0.00	963	914	918	918	914	918	963	914	918	918	943	963	0101	918	1108	1096	1111	993	1003	1103	1100	1096	1101	1101	11/3	1223	1096	1101	1101	1133	1203	1096	1101	1101	1123	1101	1101	1123	1096	1101
= Pest Control and Renters	Insurance	пч				£.	י כא	0		ut	. 40	0			0		40				4D	es a	501	200	5	0		5	D.	105	ų	. 0			e u	מא כ	0		ч	n w	ם איכ	0		0	n c	)		ស្ដូ	9 -	o
		8 8	8 88	92	92	88	8 8	8 8	25 65	7 00	88	88	92	92	88	6 25	88 88	8 8	92	92	88	88 8	B 8	35	118	118	123	118	118	##	110	- 4	123	123	5 5	19	118	123	123	- <del>-</del>	100	118	123	123	- E	123	123	118	= <del>-</del>	123
	Tenant Paid Rem	0000	826	826	826	845	870	826	826 876	845	870	826	826	826	826	826 826	870	826	826	826	820	870	978	826 826	985	978	978	870	980	880	200	978	826	978	1050	1100	978	978	978	1010	1080	978	978	978	978	978	978	1000	978	978
	# of Beds	ומפס				1Bed				1Bed					1Bed		1Bed	1			1Bed				2Bed			1Bed			Podic	nagz		ļ	7Red				e d	pag7					Dag7			2Bed		
,	Corrected Date																																												5,					
	Noncompliance Date	04/01/20	1/1/2021	e 04/01/2022	5/01/2022	Rent Increase 09/01/2020	01/2021	1/1/2021	6 U4/U1/2U22 5/01/2002	04/01/20	01/2020	01/2021	e 04/01/2022	5/01/2022	04/01/21	e 04/01/2022 5/01/2022	01/01/21	1/1/2021	e 04/01/2022	5/01/2022	04/01/20	31/2021	M1/2021	7707110	Rent Increase 06/01/2021	1/1/2021	6 U4/U1/2U22 5/01/2022	04/01/20	11/2021	V01/2021	Dept Increase 04/04/0004	5	e 04/01/2022	5/01/2022	04/01/20	01/2021	1/1/2021	e 04/01/2022	05/01/2022	07/01/20	11/2021	1/1/2021	e 04/01/2022	5/01/2022	-Irst Month Rent Tu/U1/202 errease 11/01/2021	e 04/01/2022	5/01/2022	04/01/20	/U1/2U2U	e 04/01/2022
	Unit # Nonco	332 U4/U1/2	Rent Decreased 11/1/2021	Utility Allowance Change 04/01/2022	Limit	333 Rent Incr	Rent Increase 09/01/2021	Rent Decreased 11/1/2021	Utility Allow ance Change 04/01/2022 Pent Limit Change 05/01/2022	336	ent Increase 11	Rent Decrease 11/01/2021	Utility Allowance Change 04/01/2022	Rent Limit Change 05/01/2022	431	Utility Allowance Change 04/01/2022	437	ent Decreased 1	Utility Allowance Change 04/01/2022	Rent Limit Change 05/01/2022	433	Dent Decrease 03/01/2021	MTM fee added 02/01/2021	4/28/2022	434 Rent Incr	Rent Decreased 11/1/2021	Utility Allow ance Change U4/U1/2U22 Rent I imit Change 05/01/2022	436	Rent Increase 04/01/2021	MTM Fee added 10/01/2021	997 Not trialged left yet	ent De	Utility Allowance Change 04/01/2022	Limit Change	339 U4/U1/20 Dent Increase 06/01/2000	Rent Increase 06/01/2021	Rent Decreased 11/1/2021	Utility Allowance Change 04/01/2022	Rent Limit Change 05/01/2022	ent Increase 08	Rent Increase 02/01/2021	Rent Decreased 11/1/2021	Utility Allowance Change 04/01/2022	٥	Rent Decrease 11/01/2021	Utility Allowance Change 04/01/2022	Rent Limit Change 05/01/2022	342	First Month Rent 01/01/2020	Utility Allowance Change 04/01/2022
	#≿	332		٦		333				336			ر		431		432		ے		433				434		_	436			202	100			988			٠	070	340			ر		- 45	٥		342		<u> </u>
	* Z 0														Current-Martinez						Former-Figueroa			Current - Ramirez				Former-Khadka		Adoption by	Current-Mccomp	V100213													current-n augain			Former-Ataala	CurrentBurke	

	lotal Kerung Due			174	0				963				109				1318				1133				883	344	2	-					1800				771				1669	84		401		599	
	Kerund Due	174	. 0	.00	927	254	385	0 (	<b>.</b> 0	21	8 0	o	. 0	744	9/4 U	. 0	<b>-</b>	329 804	50	0	0	330	30	· <del>-</del> .	0	344	-	0 %	8 4	730	485	101	0	506	264	0 +	- 0	1104	560	- 4a	0	28 %	71	0	298	) <del>-</del> 0	
99	or Months	1 67 4	) <del>-</del>		12	2 62	Ф	un •	-	ო	4 4	n <del>-</del>		12	~ 47.	ı <del>-</del>	1	- 61	<u>4</u> 40	-		7 4	3 40	-		4 4	-	Ç	o :	_ ro	ro O	*		11	4	ro Ł	=	12	ശ	o ←		12	⊃ ←		<u>ç</u> v	· <del>-</del>	
	Jvercharge 7	87	? 0	-145	D C	127	77	rģ (	-145	7	22	Ç ⊂	-145	62	7 4	0	-145	67	; ų	0	-145	46	3 %	-	-121	g	-	-121	= =	146	76	101	-21	JE	99	ო -	-121	92	112	⊃ 40	-140	٦- ح	7 20	-74	46	-121	
	1101	<u> </u>	1 5	1246	1101	101	1101	110	1101	1101	1101	1101	1246	1101	<u> </u>	1101	1246	1101	1101	1101	1246	917	917	917	1039	917	917	1039	917	9 7	917	917	1039	017	917	917	1039	1101	1101	5 1	1246	1101	1 5	1246	917	917	
9	1208	1188	1101	1101	1128	1228	1178	1096	1101	1108	1123	1101	1101	1163	1096	1101	1101	1148	1096	1101	1101	963	914	918	918	914	918	918	928	1063	1014	1018	1018	696	983	914	918	1193	1213	1106	1106	1108	1172	1172	963	918	
Mandatory Fee = Pest Control and Renters	Insurance G	l to c	,		ų	105	NO.	0		ю	KD C	<b>5</b>		rO r	n c			טי ט	. 0		39	יט עי	, 0			SO 0		ı	ro r	106	01	100	100	ų	o vo	0		10	Q .	ם אם	· vo	ro O		,	o ⊂	,	
		= = =		123	0.	= ==	118	£ 5	123	118	118	123	123	2 2 2	- = =	123	123	5 5	2 = 2	123	123	88 88	8 88	92	92	8 8	92	92	88 8	8 88	88	92	92	oc oc	8 88	888	92	118	118	123	123	2 10	123	123	88 88	35 28	
0 0 0 1	l enant Pald Kent	1065	978	978	1005	1005	1055	978	8/8 8/8	985	1000	978	978	1040	978	978	8/6	1025	978	978	978	870	826 826	826	826	826	826	826	835	870	826	826	826	870	880	826	826 826	1065	1085	9/8	978	985	1049	1049	870 826	826 826	
	# Off Beds				Dado	300				2Bed				2Bed				5Red				1Bed			į	- Red		į	1Bed					1Bod	20			2Bed				2Bed			1Bed		
	Corrected Date				No Ledger																																										
Monocompliano	Rent Increase 05/01/2021	First Month Rent 9/1/2021	Utility Allow ance Change 04/01/2022	Rent Limit Change 05/01/2022	07/10/20	MTM fee added 04/01/2021	Rent Increase 06/01/2021	Rent Decreased 11/1/2021	Utility Allow ance Change 04/01/2022 Rent Limit Change 05/01/2022	04/01/21	Rent Increase 7/1/2021	Utility Allowance Change 04/01/2022	Rent Limit Change 05/01/2022	3 04/01/20	Rent Decreased 11/1/2021	Utility Allowance Change 04/01/2022	It Change US/U1/2022	4 U4/01/20 Pent Increase 11/01/2001	Rent Decreased 11/1/2021	Utility Allowance Change 04/01/2022	Rent Limit Change 05/01/2022	5 05/28/20 Pent locrease 06/01/2021	Rent Decreased 11/1/2021	Utility Allowance Change 04/01/2022	Rent Limit Change 05/01/2022	First Manth Rent 12/01/2021	Utility Allowance Change 04/01/2022	Rent Limit Change 05/01/2022	9 04/01/20 Dent Increase 07/01/000	se with MTM 07/01/2021	Rent Decreased 11/1/2021 MTM fee	Utility Allowance Change 04/01/2022	Rent Limit Change 05/01/2022	07/11/70	Rent Increase 07/01/2021	Rent Decreased 11/01/2021	Rent Limit Change 05/01/2022	06/01/20	Rent Increase 06/01/2021	Refl Decreased 1701/2021 ty Allowance Change 04/01/2022	Rent Limit Change 05/01/2022	09/17/20	Utility Allow ance Change 04/01/2022	Rent Limit Change 05/01/2022	46 09/18/20 Rent Decreased 11/01/2021	Utility Allow ance Change 04/01/2022 Rent Limit Change 05/01/2022	
3	439	First	Utility Allow	Rent Lim	440	MTM fe	Rentli	Rent D	Rent Lim	442	Rent	Utility Allows	Rent Lim	343	Rent D.	Utility Allow:	Hent Lim	344 Dent Ir	Rent D	Utility Allow:	Rent Lim	345 Pent Ir	Rent D	Utility Allow	Rent Lim	346	Utility Allow:	Rent Lim	349 Dent Ir	Rent Increa	Rent Decre	Utility Allows	Rent Lim	350	Rent II	Rent D(	Rent Lim	443	Rent II	Utility Allow?	Rent Lim	444	Utility Allow:	Rent Lim	446 Rent De	Utility Allow.	
7 22 22	<b>Unit</b> #				440	Ī				442				343				344			88	345			0	346		9,0	349					950	0			443				444		!	446		
3 2 0	Former-Diallo	Current-Saad												TX 100220											1	Current-Walker																Former-Mankin	Cull ell - Imusiliai				

	Fotal Refund Due	844	-		-			0	650			900			185				1	717			675	)		17						329			0	172			47		25			6.2
	one 1	202	-	-	0 (	£ 68	g 0	← 0	D 2	56	0	← ⊂	184	o -	- 0	72	971	0	← 0	260	414	0		16	0	- □	72	126	130	0	<del></del>	0	552	280 0	← 0	172	46	<b>&gt;</b> -	0 ,	<del>5</del> 70	- ⊂	506	336	· — C
	f of Months	71	ım	-	. 4	n ⊊	2 აი	-	ć	7 -	5		4	ю.	-	12	- m	o ko		11	· 6	· 02	-	80		-	12	-	9	9	-		12	o vo	-	2	- 1	o –	10	<u>y</u>	-	Ξ,	o un	-
	Overcharge	146	ိုကု	-	-121	77	? m	- ç	-121	56	ဗှ	101	46	ņ,	-121	9	97.	ကို	- 5	26	46	φ.	-121	. 2	φ.	-121	9	126	26	ņ	-	-121	46	96 6,	- Ş	171-	46	7-	-121	Λώ	-121	46	89	· - Ş
	RentLimit	917	917	917	1039	716	917	917	1039	917	917	917	917	917	1039	917	917	917	917	917	917	917	917 / 1039	917	917	1039	917	917	917	917	917	1039	917	917	917	917	917	917	1039	917	917	917	917	917
	Gross Rent	963	914	918	918	933	914	918	0.00	973	914	918	696	914	918	923	943	914	818	0.0	963	914	20 G	919	914	0 0 0 0	923	1043	943	914	918	918	963	973 914	918	1003	963	918	918	919	918	963	973 914	918
w =	Insurance	105	3 0	0		o v			ц	ם עם	0		ю	0		ر ا	<u> </u>	0		40	Q.	0		10	0		ю	105	Q.	0			2	o 0		105	ю (	<b>-</b>	ų	5		ko i	. o	
		8 8	8 8	92	92	8 8	8 8	35	92	8 8	88	92	8	88	35 35	88	8 &	88	92	2 88	8	8	82	8	8	92	88	88	88	88	92	92	88	88	92	88	8	92 88	92	88	92	188	8 8	92
	Tenant Paid Rent	0/8	826	826	826	870	826	826	826	088	826	826	870	826	826 826	830	850	826	826	850	870	826	826 876	826	826	826 826	830	850	850	826	826	826	870	880 826	826	826 810	870	826 826	826	826	826 826	870	880 826	826
	# of Beds	Ded				1Red			4004	000			1Bed			1Bed				1Rpd				1Bed			1Bed						1Bed			1Bed			1004	000		1Bed		
	Corrected Date																																											
	Noncompliance Date	49 US/23/20 MTM fee added 10/01/2021	First Month Rent 02/01/2022	04/01/2022 UA change	Rent Limit Change 05/01/2022	U 04/01/20 Rept Increase 01/01/2021	Rent Decreased 11/01/2021	Utility Allowance Change 04/01/2022	nange ub/U1/2022	Rent Increase 10/01/2021	Rent Decrease 11/01/2021	Utility Allowance Change 04/01/2022	06/11/21	ease 11/01/2021	Utility Allowance Change 04/01/2022 Rent Limit Change 05/01/2022	07/101/20	MTM removed 08/01/2021	Rent Decrease 11/01/2021	Utility Allowance Change 04/01/2022	71ange 00/01/2022	Rent Increase 02/01/2021	Rent Decreased 11/01/2021	Utility Allow ance Change 04/01/2022 Rent Limit Change 05/01/2022	04/01/21	Pest Control 11/01/2021	te Change 04/01/2022	04/01/20	and MTM fee added	moved 06/01/2021	eased 11/01/2021	Utility Allowance Change 04/01/2022	hange 05/01/2022	05/28/20	Rent Increase U6/01/2021 Rent Decreased 11/01/2021	Utility Allowance Change 04/01/2022	MTM fee added 6/1/2021	Rent 10/01/2021	Rent Decreased 11/01/2021 Utility Allowance Change 04/01/2022	Change 05/01/2022	Pest Control 11/01/2021	Utility Allowance Change 04/01/2022 Rent Limit Change 05/01/2022	05/08/20	Rent Increase Us/U1/2021 Rent Decreased 11/01/2021	Utility Allowance Change 04/01/2022
	Unit #	MTM fee	First Month	04/01/2	Rent Limit (	45U Rent Incr	Rent Decr	Utility Allowant	Kent Limit C	Rent Incr	Rent Deci	Utility Allowant	352	Rent Deci	Utility Allowant Rent Limit C	353	MTM rem	Rent Decr	Utility Allowant	356	Rentince	Rent Decr	Offility Allowant Rent Limit C	357	Cease Charging	Utility Allowant Rent Limit C	358	Rent Increase	MTM fee re	Rent Decr	Utility Allowand	Rent Limit C	451	Rent Decr	Utility Allowant	452	First Month	Rent Decr Utility Allowand	Rent Limit C	Cease Charging	Utility Allowant Rent Limit C	455	Rent Decr	Utility Allowant
	Unit #	8449			400	450			740				352			353				356				357			358						451			452			450	200		455		
	* Z	rormer-barzaga	Current-William						10,400004	17100771														Current-Avarez												Former-Masaka	Current-Barrera		Current Mitchell	Callell-Milmiell				

Exhibit 1 Gross Rent Refund Calculations

							Mandatory Fee = Pest Control and Renters						
* Z	Unit #	Unit # Noncompliance Date	Corrected Date # 01	# of Beds	Tenant Paid Rent	Y o	Insurance	Gross Rent	Rent Limit (	RentLimit Overcharge # of Months	of Months	Refund Due	Total Refund Due
	}	Rent Increase and MTM fee added			870	8 88	105	1063	917	146	-	146	
		MTM fee removed 07/01/2021			870	88	5	963	917	46	4	184	
		Rent Decreased 11/01/2021			826	88	0	914	917	ကု	S	0	
		Utility Allowance Change 04/01/2022			826	92		918	917	-	-	-	
		Rent Limit Change 05/01/2022			826	92		918	1039	-121		0	397
Current-Watson	458 Cease Charg	58 04/01/21 Cease Charging Pest Control 11/01/2021 Utility Allow ance Change 04/01/2022 Rent Limit Change 05/01/2022	~	1Bed	826 826 826 826	88 88 92 92	(O)	919 918 918	917 917 1039	2 e − £ 2 − 5 − 5 − 5 − 5 − 5 − 5 − 5 − 5 − 5 −	8 -	50-0	17
TX 100222	326	359 10/05/20 Cease Charging Pest Control 11/01/2021 Rent Decreased 03/01/2022 Utility Allowance Change 04/01/2022 Rent Unit Change 05/01/2022	2	2Bed	1049 1049 978 978	11 8 1 1 8 1 1 8 1 1 8 1 1 8 1 1 3 1 1 3 1 1 1 1	600	1172 1167 1096 1101	1101 1101 1101 1246	71 66 -5 0 -145	€ 4	923 264 0 0	1187
Former-Gnawali Current-Rocha	360	360 05/01/20 MTM Fee added 05/01/2021 First Month Rent 02/01/2022 Utility Allowance Change 04/01/2022		1Bed	840 870 826 826	98 88 92 88	5 105 0	933 1063 914	917 917 917	16 146 1-3	27 9 2 1	192 876 1	1068
	361	Rent Limit Change 6501/2022   3611 Limit Change 6501/2022   3611 Limit Change 601/01/2021   Rent Increase 601/01/2021   Rent Decrease 11/02/2021   Right Americ Change 6401/2022   Dent I init Channe 6401/2022   Dent	-	Bed	826 860 880 870 826 826	2 3 8 8 8 8 2 8	0000	918 953 914 918	917 917 917 917 917	-121 36 56 46 -3	o − o o −	324 56 414 0	- or
	362	362 04/01/20 Rent Increase 06/01/2020 Rent Increase 06/01/2021 Rent Decrease 11/01/2021 Utility Allowance Change 04/01/2022 Rent Limit Change 06/01/2022		2Bed	975 1000 1020 978 978	11 1 1 1 1 1 1 1 1 1 1 1 1 1 1 1 1 1 1	105 5 0	1123 1123 1101 1101	1011 1011 1011 1045	97 22 42 42 0 0 -145	4 <del>1</del> 8 8 -	388 264 0 0	822
	362	Rent Increase 1 ant Decrease 11 Ilowance Chan t Limit Change	NO LEGIS	1Bed	850 870 826 826 826	88 88 89 92 92	0 40 0	9 9 9 9 9 9 9 9 9 9 9 9 9 9 9 9 9 9 9	917 917 917 917	26 46 13 121	e 6 e -	234 460 1	69 93
Former-Danal Current-Bashyal	365	365 08/20/20 MTM Fee added 11/01/2021 First Morth Rent 02/01/2022 Utility Allowance Change 04/01/2022 Rent Innit Channe 05/01/2022	<del>,</del>	IBed	8 8 8 70 8 8 8 8 8 8 8 8 8 8 8 8 8 8 8 8	88888	0000	963 1058 918 918	917 917 917 9139	94 t 5 t 5 t 5 t 5 t 5 t 5 t 5 t 5 t 5 t	<u>4</u> - 00 -	444 440 - 0	785
	998	366 04/01/20 Rent Increase O7/01/2020 Rent Increase and MTM fee added 07/01/2021 Rent Decrease and MTM fee added 11/01/2021 MTM fee removed Utility Allowance Change 04/01/2022	2	2Bed	985 1010 1049 978 978	2 2 2 2 2 2 2 2 2 3 2 3 3 3 3 3 3 3 3 3	146 1146 109.6	1117.6 1142.6 1281.6 1205.6 1096		16.6 41.6 180.6 104.6 -5	3 4 4 22 3	499.2 722.4 313.8 0	
		Rent Limit Change 05/01/2022			978	123		1101	1246	-145		0	1585.2
Former-Pandey Former-Nzangele Current-Doskabulova	459 460	459 12/03/20 460 12/20/20 First Morth Rent 02/01/20/2 Utilty allowance increase 4/1/20/22 Rent Limit Change 05/01/20/22	Ω —	2Bed 1Bed	1049 870 826 826 826	118 88 92 92	0000	1172 963 914 918	1101 917 917 1039	71 46 -3 1	15 - 2	1065 506 0 1	1065 506 1

	Ref								0	0 294												
	Rent Limit Overcharge # of Months	12	2	40	-		7	Q.	*		7	12	9	-				00	1	Ф	-	
	Overcharg	-	46	က္	-	-121	42	-5	0	-145	17	27	-5	0	-145	0	0	32	62	φ	0	
	Rent Limit	917	917	917	917	1039	1101	1101	1101	1246	1101	1101	1101	1101	1246			1101	1101	1101	1101	
	Gross Rent									1101												
Mandatory Fee = Pest Control and Renters	Insurance	5	ų,	0			20	0			5	40	0					9	9	0		
_ "	Ą	88	88	88	92	92	118	118	123	123	118	118	118	123	123			118	118	118	123	
	Tenant Paid Rent	825	870	826	826	826	1020	978	978	978	995	1005	978	978	978			1010	1040	978	978	
	# of Beds	1Bed					2Bed				2Bed							2Bed				
	Corrected Date															No Ledger	No Ledger					
	Noncompliance Date	09/01/20	Rent Increase 09/01/2021	Rent Decrease 11/01/2021	e Change 04/01/2022	Rent Limit Change 05/01/2022	04/01/21	Rent Decreased 11/01/2021	e Change 04/01/2022	Rent Limit Change 05/01/2022	04/01/20	Rent Increase 11/01/2020	Rent Decreased 11/01/2021	e Change 04/01/2022	Rent Limit Change 05/01/2022	04/01/20	04/01/20	04/01/20	Rent Increase 12/01/2020	Rent Decrease 11/01/2021	Utility Allowance Change 04/01/2022	)
	Unit #	461	Rent Incre	Rent Decre	Utility Allowance	Rent Limit C.	462	Rent Decre	Utility Allowance	Rent Limit C.	463	Rent Incre	Rent Decre	Utility Allowance	Rent Limit C.	464	465	466	Rent Incre	Rent Decre	Utility Allowance	CONTRACTOR DESCRIPTION OF THE PROPERTY OF THE
	Cuit #	461					462				463					464	465	466				
	* Z																					

### Exhibit 2

### **Texas Administrative Code**

TITLE 10 COMMUNITY DEVELOPMENT

PART 1 TEXAS DEPARTMENT OF HOUSING AND COMMUNITY AFFAIRS

CHAPTER 10 UNIFORM MULTIFAMILY RULES

SUBCHAPTER E POST AWARD AND ASSET MANAGEMENT REQUIREMENTS

RULE §10.406 Ownership Transfers (§2306.6713)

- (a) Ownership Transfer Notification. All multifamily Development Owners must provide written notice and a completed Ownership Transfer packet, if applicable, to the Department at least 45 calendar days prior to any sale, transfer, or exchange of the Development or any portion of or Controlling interest in the Development. Except as otherwise provided herein, the Executive Director's prior written approval of any such transfer is required. The Executive Director may not unreasonably withhold approval of the transfer requested in compliance with this section.
- (b) Exceptions. The exceptions to the ownership transfer process in this subsection are applicable.
- (1) A Development Owner shall be required to notify the Department but shall not be required to obtain Executive Director approval when the transferee is an Affiliate of the Development Owner with no new Principals or the transferee is a Related Party who does not Control the Development and the transfer is being made for estate planning purposes.
- (2) Transfers that are the result of an involuntary removal of the general partner by the investment limited partner do not require advance approval but must be reported to the Department as soon as possible due to the sensitive timing and nature of this decision. In the event the investment limited partner has proposed a new general partner or will permanently replace the general partner, a full Ownership Transfer packet must be submitted.
- (3) Changes to the investment limited partner, non-Controlling limited partner, or other non-Controlling partners affiliated with the investment limited partner do not require Executive Director approval. A General Partner's acquisition of the interest of the investment limited partner does not require Executive Director approval, unless some other change in ownership is occurring as part of the same overall transaction.
- (4) Changes resulting from foreclosure do not require advance approval but acquiring parties must notify the Department as soon as possible of the revised ownership structure and ownership contact information. (c) General Requirements.
- (1) Any new Principal in the ownership of a Development must be eligible under §11.202 of Subchapter C (relating to Ineligible Applicants and Applications). In addition, Persons and Principals will be reviewed in accordance with Chapter 1, Subchapter C of this title (relating to Previous Participation and Executive Award Review and Advisory Committee).
- (2) Changes in Developers or Guarantors must be addressed as non-material amendments to the application under §10.405 of this subchapter (relating to Amendments and Extensions).
- (3) To the extent an investment limited partner or its Affiliate assumes a Controlling interest in a Development Owner, such acquisition shall be subject to the Ownership Transfer requirements set forth herein. Principals of the investment limited partner or Affiliate will be considered new Principals and will be reviewed as stated under paragraph (1) of this subsection.
- (4) Simultaneous transfer or concurrent offering for sale of the General Partner's and Limited Partner's control and interest will be subject to the Ownership Transfer requirements set forth herein and will trigger a Right of First Refusal, if applicable.
- (d) Transfer Actions Warranting Debarment. If the Department determines that the transfer, involuntary removal, or replacement was due to a default by the General Partner under the Limited Partnership Agreement, or other detrimental action that put the Development at risk of failure or the Department at risk for financial exposure as a result of non-compliance, staff will refer the matter to the Enforcement

Committee for debarment consideration pursuant to §2.401 of this title (relating to Enforcement, Debarment from Participation in Programs Administered by the Department). In addition, a record of transfer involving Principals in new proposed awards will be reported and may be taken into consideration in accordance with Chapter 1, Subchapter C of this title (relating to Previous Participation and Executive Award Review and Advisory Committee), prior to recommending any new financing or allocation of credits.

- (e) Transfers Prior to 8609 Issuance or Construction Completion. Prior to the issuance of IRS Form(s) 8609 (for Housing Tax Credits) or the completion of construction (for all Developments funded through other Department programs), an Applicant may request an amendment to its ownership structure to add Principals. The party(ies) reflected in the Application as having Control must remain in the ownership structure and retain Control, unless approved otherwise by the Executive Director. A development sponsor, General Partner or Development Owner may not sell the Development in whole or voluntarily end their Control prior to the issuance of 8609s.
- (f) Nonprofit Organizations. If the ownership transfer request is to replace a nonprofit organization within the Development ownership entity, the replacement nonprofit entity must adhere to the requirements in paragraph (1) or (2) of this subsection.
- (1) If the LURA requires ownership or material participation in ownership by a Qualified Nonprofit Organization, and the Development received Tax Credits pursuant to §42(h)(5) of the Code, the transferee must be a Qualified Nonprofit Organization that meets the requirements of §42(h)(5) of the Code and Tex. Gov't Code §2306.6706, if applicable, and can demonstrate planned participation in the operation of the Development on a regular, continuous, and substantial basis.
- (2) If the LURA requires ownership or material participation in ownership by a nonprofit organization or CHDO, the Development Owner must show that the transferee is a nonprofit organization or CHDO, as applicable, that complies with the LURA. If the transferee has been certified as a CHDO by TDHCA prior to 2016 or has not previously been certified as a CHDO by TDHCA, a new CHDO certification package must be submitted for review. If the transferee was certified as a CHDO by TDHCA after 2016, provided no new federal guidance or rules concerning CHDO have been released and the proposed ownership structure at the time of review meets the requirements in 24 CFR Part 92, the CHDO may instead submit a CHDO Self-Certification form with the Ownership Transfer package.
- (3) Exceptions to paragraphs (1) and (2) of this subsection may be made on a case by case basis if the Development (for MFDL) is past its Federal Affordability Period or (for HTC Developments) is past its Compliance Period, was not reported to the IRS as part of the Department's Nonprofit Set Aside in any HTC Award year, and follows the procedures outlined in §10.405(b)(1) (5) of this subchapter. The Board must find that:
- (A) The selling nonprofit is acting of its own volition or is being removed as the result of a default under the organizational documents of the Development Owner;
- (B) The participation by the nonprofit was substantive and meaningful during the full term of the Compliance Period but is no longer substantive or meaningful to the operations of the Development; and
- (C) The proposed purchaser is an affiliate of the current Owner or otherwise meets the Department's standards for ownership transfers.
- (g) Historically Underutilized Business (HUB) Organizations. If a HUB is the general partner or special limited partner of a Development Owner and it determines to sell its ownership interest, after the issuance of IRS Form(s) 8609, the purchaser of that partnership interest or the general or special limited partner is not required to be a HUB as long as the LURA does not require it or the procedure described in §10.405(b)(1) of this subchapter has been followed and approved. The removal of a HUB requirement prior to filing of IRS Form(s) 8609 is subject to the procedure described in §10.405(b)(2) of this subhapter.
- (h) Documentation Required. A Development Owner must submit documentation requested by the Department to enable the Department to understand fully the facts and circumstances pertaining to the transfer and the effects of approval or denial. Documentation must be submitted as directed in the Post Award Activities Manual, which includes but is not limited to:
- (1) A written explanation outlining the reason for the request;

- (2) Ownership transfer information, including but not limited to the type of sale, terms of any new financing introduced as a result of the transfer, amount of Development reserves to transfer in the event of a property sale, and the prospective closing date;
- (3) Pre and post transfer organizational charts with TINs of each organization down to the level of natural persons in the ownership structure as described in §11.204(13)(B) of Subchapter C of this title (relating to Required Documentation for Application Submission);
- (4) A list of the names and contact information for transferees and Related Parties;
- (5) Previous Participation information for any new Principal as described in §11.204(13)(C) of this title (relating to Required Documentation for Application Submission);
- (6) Agreements among parties associated with the transfer;
- (7) Owners Certifications with regard to materials submitted as further described in the Post Award Activities Manual;
- (8) Detailed information describing the organizational structure, experience, and financial capacity of any party holding a controlling interest in any Principal or Controlling entity of the prospective Development Owner;
- (9) Evidence and certification that the tenants in the Development have been notified in writing of the proposed transfer at least 30 calendar days prior to the date the transfer is approved by the Department. The ownership transfer approval letter will not be issued until this 30-day period has expired; and
- (10) Any required exhibits and the list of exhibits related to specific circumstances of transfer or Ownership as detailed in the Post Award Activities Manual.
- (i) Once the Department receives all necessary information under this section and as required under the Post Award Activities Manual, staff shall initiate a qualifications review of a transferee, in accordance with Chapter 1, Subchapter C of this title (relating to Previous Participation and Executive Award Review and Advisory Committee), to determine the transferee's past compliance with all aspects of the Department's programs, LURAs and eligibility under this chapter and §11.202 of this title (relating to Ineligible Applicants and Applications).
- (j) Credit Limitation. As it relates to the Housing Tax Credit amount further described in §11.4(a) of this title (relating to Tax Credit Request and Award Limits), the credit amount will not be applied in circumstances described in paragraphs (1) and (2) of this subsection:
- (1) In cases of transfers in which the syndicator, investor or limited partner is taking over ownership of the Development and not merely replacing the general partner; or
- (2) In cases where the general partner is being replaced if the award of credits was made at least five years prior to the transfer request date.
- (k) Penalties, Past Due Fees and Underfunded Reserves. The Development Owner must comply with any additional documentation requirements as stated in Subchapter F of this chapter (relating to Compliance Monitoring) and Subchapter G of this chapter (relating to Affirmative Marketing Requirements and Written Policies and Procedures). The Development Owner on record with the Department will be liable for any penalties or fees imposed by the Department (even if such penalty can be attributable to the new Development Owner) unless an ownership transfer has been approved by the Department. In the event a transferring Development has a history of uncorrected UPCS violations, ongoing issues related to keeping housing sanitary, safe, and decent, an account balance below the annual reserve deposit amount as specified in §10.404(a) of this subchapter (relating to Replacement Reserve Accounts), or that appears insufficient to meet capital expenditure needs as indicated by the number or cost of repairs included in a PNA or SCR, the prospective Development Owner may be required to establish and maintain a replacement reserve account or increase the amount of regular deposits to the replacement reserve account by entering into a Reserve Agreement with the Department. The Department may also request a plan and timeline relating to needed repairs or renovations that will be completed by the departing and/or incoming Owner as a condition to approving the Transfer. A PNA or SCR may be requested if one has not already been received under §10.404 of this subchapter.

(I) Ownership Transfer Processing Fee. The ownership transfer request must be accompanied by the corresponding ownership transfer fee as outlined in §11.901 of this title (relating to Fee Schedule).

Source Note: The provisions of this §10.406 adopted to be effective February 3, 2022, 47 TexReg 266

## 6a

## BOARD ACTION REQUEST BOND FINANCE DIVISION NOVEMBER 10, 2022

Presentation, discussion, and possible action regarding Resolution No. 23-006 authorizing the implementation of Texas Department of Housing and Community Affairs Mortgage Credit Certificate Program 103, approving the form and substance of the program manual and the program summary, authorizing the execution of documents and instruments necessary or convenient to carry out Mortgage Credit Certificate Program 103, and containing other provisions relating to the subject

### **RECOMMENDED ACTION**

Adopt attached Resolution.

### **BACKGROUND**

Mortgage Credit Certificates (MCCs) make homeownership more affordable for low and moderate income homebuyers. An MCC allows homebuyers to claim, on an annual basis, a direct reduction to federal income tax liability equal to the annual mortgage loan interest paid times the MCC Credit Rate (established by the Department and described herein), subject to an annual maximum of \$2,000 if the MCC Credit Rate exceeds 20%. Because the MCC reduces the homebuyer's federal income tax liability, the credit amount may be used to effectively increase the homebuyer's net income for loan qualification purposes. Mortgage loan interest paid by the homebuyer that exceeds the credit claimed may be included as an itemized deduction on the homebuyer's annual federal income tax return.

To be eligible for an MCC, homebuyers must meet Internal Revenue Service (IRS) requirements for mortgage revenue bonds. With few exceptions, MCC recipients must be first-time homebuyers (cannot have had an ownership interest in a primary residence within the last three years), must be within IRS income and purchase price limits, and must occupy the residence as their primary residence. MCCs cannot be issued for mortgage loans that are funded with tax-exempt bond proceeds.

MCCs require an allocation of state ceiling, also known as volume cap. The Department can exchange \$1 of single family mortgage revenue bond volume cap for \$0.25 of MCC issuance authority. The par amount of mortgage loans that can receive an MCC is determined by dividing the MCC issuance authority by the MCC Credit Rate, which is established by the Department. The IRS requires the MCC Credit Rate to be between 10% and 50%.

The Department offers two MCC program options. The first is a stand-alone MCC, where the Department issues an MCC for a mortgage loan that was originated and funded by a third party

lender. The second option is a "combo" loan, where the Department issues an MCC for a mortgage loan that was originated and funded through the Department's Taxable Mortgage Program.

Program 96, the Department's most recent MCC program, was released November 6, 2020, ends on December 31, 2022; and used \$800 million of volume cap.

Publication of the required Public Notice for Mortgage Credit Certificate Program for Program 103 was completed on July 22, 2022, and Program 103 is scheduled for release in January 2023. The attached resolution seeks authorization for the conversion of \$300 million of single family volume cap to MCC Authority (see Volume Cap Conversion below) and the issuance of new MCCs. The resolution also seeks approval of (i) the Program Manual and Program Summary, (ii) initial MCC Credit Rates of 20% for all loans, and (iii) the use of up to \$250,000 of Department funds to pay the costs of implementing Program 103.

	MCC I	Example - 20% Cred	lit Rate
	Loan Amount		\$225,000
	Mtg Int Rate		6.50%
	Mortgage	Calculated Tax	Schedule A Mtg
Year	Interest	<b>Credit Amount</b>	Int Deduction
1	\$14,551	\$2,910	\$11,641
2	\$14,383	\$2,877	\$11,506
3	\$14,203	\$2,841	\$11,362
4	\$14,011	\$2,802	\$11,209
5	\$13,806	\$2,761	\$11,045

Through Program 103, the Department expects to provide MCCs for approximately \$375 million in mortgage loans, using \$300 million in volume cap:

	Volume Cap Conversion
Single Family Bond Volume Cap	300,000,000 = Par Amount of Bond Loans that can be originated
Exchange \$1 for \$0.25	75,000,000 = MCC Issuance Authority
Divide by MCC Credit Rate (20%)	375,000,000 = Max Par Amount of Loans that can receive MCCs

The following chart details the Department's recent MCC issuance activity from FY 2019 – FY 2022.

			Mortga	ge Loans f	or v	which TDHCA is	sued an N	ΛС	С	
			MCC Comb	os		Stand Alone N	/ICCs		Total Loans with	n MCCs
F	iscal Year	l	Loan Amount	# of Loans		Loan Amount	# of Loans		Loan Amount	# of Loans
	FY2022	\$	178,175,959	818	\$	180,019,660	789	\$	358,195,619	1607
	FY2021	\$	324,549,018	1631	\$	250,633,432	1181	\$	575,182,450	2812
	FY2020	\$	307,639,110	1690	\$	293,737,291	1488	\$	601,376,401	3178
	FY2019	\$	379,366,248	2258	\$	251,942,261	1362	\$	631,308,509	3620

### **RESOLUTION NO. 23-006**

RESOLUTION AUTHORIZING THE IMPLEMENTATION OF TEXAS DEPARTMENT OF HOUSING AND COMMUNITY AFFAIRS MORTGAGE CREDIT CERTIFICATE PROGRAM 103; APPROVING THE FORM AND SUBSTANCE OF THE PROGRAM MANUAL AND THE PROGRAM SUMMARY; AUTHORIZING THE EXECUTION OF DOCUMENTS AND INSTRUMENTS NECESSARY OR CONVENIENT TO CARRY OUT MORTGAGE CREDIT CERTIFICATE PROGRAM 103; AND CONTAINING OTHER PROVISIONS RELATING TO THE SUBJECT

WHEREAS, the Texas Department of Housing and Community Affairs (the "Department") has been duly created and organized pursuant to and in accordance with the provisions of Chapter 2306, Texas Government Code, as amended from time to time (the "Act"), for the purpose, among others, of providing a means of financing the costs of residential ownership, development and rehabilitation that will provide decent, safe, and affordable living environments for persons and families of low and very low income (as defined in the Act) and families of moderate income (as described in the Act and determined by the Board of the Department (the "Board") from time to time) at prices they can afford; and

WHEREAS, the Act authorizes the Department: (a) to make, acquire and finance, and to enter into advance commitments to make, acquire and finance, mortgage loans and participating interests therein, secured by mortgages on residential housing in the State of Texas (the "State"); (b) to issue its bonds, for the purpose, among others, of obtaining funds to acquire or finance such mortgage loans, to establish necessary reserve funds and to pay administrative and other costs incurred in connection with the issuance of such bonds; and (c) to pledge all or any part of the revenues, receipts or resources of the Department, including the revenues and receipts to be received by the Department from such single family mortgage loans or participating interests, and to mortgage, pledge or grant security interests in such mortgages or participating interests, mortgage loans or other property of the Department, to secure the payment of the principal or redemption price of and interest on such bonds; and

WHEREAS, Section 103 and Section 143 of the Internal Revenue Code of 1986, as amended (the "Code"), provide that the interest on obligations issued by or on behalf of a state or a political subdivision thereof the proceeds of which are to be used to finance owner-occupied residences shall be excludable from gross income of the owners thereof for federal income tax purposes if such issue meets certain requirements set forth in Section 143 of the Code; and

WHEREAS, Section 146(a) of the Code requires that certain "private activity bonds" (as defined in Section 141(a) of the Code) must come within the issuing authority's private activity bond limit for the applicable calendar year in order to be treated as obligations the interest on which is excludable from the gross income of the holders thereof for federal income tax purposes; and

WHEREAS, the private activity bond "State ceiling" (as defined in Section 146(d) of the Code) applicable to the State is subject to allocation, in the manner authorized by Section 146(e) of

the Code, pursuant to Chapter 1372, Texas Government Code, as amended (the "Allocation Act"); and

WHEREAS, pursuant to a separate resolution adopted as of the date hereof, the Board has authorized the filing of one or more applications with the Texas Bond Review Board to obtain a reservation of a portion of the State ceiling private activity bond volume cap for qualified mortgage bonds in the amount of \$300,000,000 (the "Reservation"); and

WHEREAS, the Department desires to convert an amount not to exceed \$300,000,000 of the Reservation to mortgage credit certificates ("MCCs"), to be used for the Department's Mortgage Credit Certificate Program to be designated as Program 103 ("MCC Program 103"); and

WHEREAS, the Board desires to approve the Program Manual (the "Program Manual") in substantially the form attached hereto, setting forth the terms and conditions upon which MCCs will be issued by the Department; and

WHEREAS, the Board desires to approve the Program Summary (the "Program Summary") in substantially the form attached hereto setting forth the terms of MCC Program 103; and

WHEREAS, the Board desires to approve an initial range for the mortgage credit certificate rate; and

WHEREAS, the Board desires to approve the use of an amount not to exceed \$250,000 of Department funds to pay the costs of implementing MCC Program 103; and

WHEREAS, the Board desires to approve the forms of the Program Manual and the Program Summary, in order to find the form and substance of such documents to be satisfactory and proper and the recitals contained therein to be true, correct and complete; and has determined to implement MCC Program 103 in accordance with such documents by authorizing MCC Program 103, the execution and delivery of such documents and the taking of such other actions as may be necessary or convenient to carry out MCC Program 103; NOW, THEREFORE,

BE IT RESOLVED BY THE BOARD OF THE TEXAS DEPARTMENT OF HOUSING AND COMMUNITY AFFAIRS THAT:

### ARTICLE 1

### USE OF PRIVATE ACTIVITY BOND VOLUME CAP

Section 1.1. <u>Authorization of Certain Actions</u>. The Board authorizes the Executive Director of the Department, the staff of the Department as designated by the Executive Director and Bracewell LLP, Bond Counsel to the Department ("Bond Counsel") to take such actions on its behalf as may be necessary to carry out the actions authorized in this Resolution.

Section 1.2. <u>MCC Authority</u>. The Department shall take such steps as are necessary to convert \$300,000,000 of its authority to issue qualified mortgage bonds under the Reservation to authority to issue MCCs in order to implement MCC Program 103.

### ARTICLE 2

### APPROVAL OF MCC DOCUMENTS

- Section 2.1. <u>Approval of Program Manual and Program Summary</u>. The form and substance of the Program Manual and Program Summary are hereby authorized and approved.
- Section 2.2. <u>Mortgage Credit Certificate Rate</u>. The initial mortgage credit certificate rate under the Program shall be 20%, but shall be subject to adjustment as specified by the Department from time to time; provided that the maximum mortgage credit certificate rate shall not exceed 40%.
- Section 2.3. Execution and Delivery of Other Documents and Waiver, Reduction or Increase of Fees. The Authorized Representatives of the Department named in this Resolution are each hereby authorized to execute, attest, affix the Department's seal to and deliver such other agreements, advance commitment agreements, assignments, bonds, certificates, contracts, documents, instruments, releases, financing statements, letters of instruction, notices of acceptance, written requests, public notices and other papers, whether or not mentioned herein, as may be necessary or convenient to carry out or assist in carrying out the purposes of this Resolution, the Program Manual and the Program Summary. The staff of the Department is authorized to waive, reduce or increase the fees described in the Program Manual from time to time for marketing purposes.
- Section 2.4. <u>Power to Revise Form of Documents</u>. Notwithstanding any other provision of this Resolution, the Authorized Representatives are each hereby authorized to make or approve such revisions in the form of the documents attached hereto as exhibits as, in the judgment of such Authorized Representative, and in the opinion of Bond Counsel, may be necessary or convenient to carry out or assist in carrying out the purposes of this Resolution, such approval to be evidenced by the delivery of such documents by the Authorized Representatives.
- Section 2.5. <u>Exhibits Incorporated Herein</u>. All of the terms and provisions of each of the documents listed below as an exhibit shall be and are hereby incorporated into and made a part of this Resolution for all purposes:

Exhibit A - Program Manual Exhibit B - Program Summary

Section 2.6. <u>Authorized Representatives</u>. The following persons are hereby named as authorized representatives of the Department for purposes of executing, attesting, affixing the Department's seal to, and delivering the documents and instruments referred to in this Article 2: the Chair or Vice Chair of the Board, the Executive Director of the Department, the Director of Administration of the Department, the Director of Financial Administration of the Department, the Director of the Department, the Director of Multifamily Bonds of the Department, the Director

of Texas Homeownership of the Department, and the Secretary or any Assistant Secretary to the Board. Such persons are referred to herein collectively as the "Authorized Representatives." Any one of the Authorized Representatives is authorized to act individually as set forth in this Resolution.

Section 2.7. <u>Department Contribution and Fees</u>. The Department authorizes the contribution of Department funds in an amount not to exceed \$250,000 to pay certain costs of implementing MCC Program 103.

### ARTICLE 3

### **GENERAL PROVISIONS**

- Section 3.1. <u>Purposes of Resolution</u>. The Board of the Department has expressly determined and hereby confirms that the implementation of MCC Program 103 contemplated by this Resolution accomplishes a valid public purpose of the Department by providing for the housing needs of individuals and families of low, very low and extremely low income and families of moderate income in the State.
- Section 3.2. <u>Notice of Meeting</u>. This Resolution was considered and adopted at a meeting of the Board that was noticed, convened, and conducted in full compliance with the Texas Open Meetings Act, Chapter 551 of the Texas Government Code, and with §2306.032 of the Texas Government Code, regarding meetings of the Governing Board.
- Section 3.3. <u>Effective Date</u>. This Resolution shall be in full force and effect from and upon its adoption.

PASSED AND APPROVED this 10th day of November, 2022.

# 6b

## BOARD ACTION REQUEST BOND FINANCE DIVISION NOVEMBER 10, 2022

Presentation, discussion, and possible action on Resolution No. 23-007 authorizing the filing of one or more applications for reservation with the Texas Bond Review Board with respect to qualified mortgage bonds and containing other provisions relating to the subject

### **RECOMMENDED ACTION**

Adopt attached resolution.

### **BACKGROUND**

The Texas Bond Review Board administers the annual private activity bond authority, known as volume cap, for the State of Texas. In 2022, the State of Texas received over \$3 billion in volume cap for all private activity purposes, of which \$349 million was set-aside for the Department for single family activity. The Department may also receive volume cap through the application of unused authority from other statewide issuers, or through the assignment of volume cap from local housing finance corporations. Under certain circumstances, issuers can carry forward, for future use, volume cap received but not used by December 31 of that calendar year.

An allocation of private activity bond authority is required for the issuance of tax-exempt, single family mortgage revenue bonds and for the issuance of mortgage credit certificates (MCCs). Staff is requesting authorization to submit one or more applications for a maximum reservation of \$300 million of volume cap to be used for MCC Program 103. Staff expects that MCC Program 103 will use volume cap received in 2021 and carried forward for this purpose.

Final approval of MCC Program 103 is being considered by the Board under item 6a.

### **RESOLUTION NO. 23-007**

RESOLUTION AUTHORIZING THE FILING OF ONE OR MORE APPLICATIONS FOR RESERVATION WITH THE TEXAS BOND REVIEW BOARD WITH RESPECT TO QUALIFIED MORTGAGE BONDS; AND CONTAINING OTHER PROVISIONS RELATING TO THE SUBJECT

WHEREAS, the Texas Department of Housing and Community Affairs (the "Department") has been duly created and organized pursuant to and in accordance with the provisions of Chapter 2306, Texas Government Code, as amended from time to time (the "Act"), for the purpose, among others, of providing a means of financing the costs of residential ownership, development and rehabilitation that will provide decent, safe, and affordable living environments for persons and families of low and very low income (as defined in the Act) and families of moderate income (as described in the Act and determined by the Governing Board of the Department (the "Board") from time to time) at prices they can afford; and

WHEREAS, the Act authorizes the Department: (a) to make, acquire and finance, and to enter into advance commitments to make, acquire and finance, mortgage loans and participating interests therein, secured by mortgages on residential housing in the State of Texas (the "State"); (b) to issue its bonds, for the purpose, among others, of obtaining funds to acquire or finance such mortgage loans, to establish necessary reserve funds and to pay administrative and other costs incurred in connection with the issuance of such bonds; and (c) to pledge all or any part of the revenues, receipts or resources of the Department, including the revenues and receipts to be received by the Department from such single family mortgage loans or participating interests, and to mortgage, pledge or grant security interests in such mortgages or participating interests, mortgage loans or other property of the Department, to secure the payment of the principal or redemption price of and interest on such bonds; and (d) to issue its revenue bonds for the purpose of refunding any bonds theretofore issued by the Department; and

WHEREAS, Section 103 and Section 143 of the Internal Revenue Code of 1986, as amended (the "Code"), provide that the interest on obligations issued by or on behalf of a state or a political subdivision thereof the proceeds of which are to be used to finance owner-occupied residences will be excludable from gross income of the owners thereof for federal income tax purposes if such issue meets certain requirements set forth in Section 143 of the Code; and

WHEREAS, Section 146(a) of the Code requires that certain "private activity bonds" (as defined in Section 141(a) of the Code) must come within the issuing authority's private activity bond limit for the applicable calendar year in order to be treated as obligations the interest on which is excludable from the gross income of the holders thereof for federal income tax purposes; and

WHEREAS, the private activity bond "State ceiling" (as defined in Section 146(d) of the Code) applicable to the State is subject to allocation, in the manner authorized by Section 146(e) of the Code, pursuant to Chapter 1372, Texas Government Code, as amended (the "Allocation Act"); and

WHEREAS, the Allocation Act requires the Department, in order to reserve a portion of the State ceiling for qualified mortgage bonds (the "Reservation") and satisfy the requirements of Section 146(a) of the Code, to file an application for reservation (the "Application for Reservation") with the Texas Bond Review Board (the "Bond Review Board"), stating the maximum amount of the bonds requiring an allocation, the purpose of the bonds and the section of the Code applicable to the bonds; and

WHEREAS, the Allocation Act and the rules promulgated thereunder by the Bond Review Board (the "Allocation Rules") require that the Application for Reservation be accompanied by a certified copy of the resolution of the issuer authorizing the filing of the Application for Reservation; and

WHEREAS, the Board has determined to authorize the filing of one or more Applications for Reservation in the maximum aggregate amount of \$300,000,000 with respect to qualified mortgage bonds;

NOW, THEREFORE, BE IT RESOLVED BY THE GOVERNING BOARD OF THE TEXAS DEPARTMENT OF HOUSING AND COMMUNITY AFFAIRS THAT:

### ARTICLE I

### APPROVAL OF CERTAIN ACTIONS

Section 1.1--Applications for Reservation. The Board hereby authorizes Bracewell LLP, as Bond Counsel to the Department, to file on its behalf with the Bond Review Board one or more Applications for Reservation in the maximum aggregate amount of \$300,000,000 with respect to qualified mortgage bonds, together with any other documents and opinions required by the Bond Review Board as a condition to the granting of one or more Reservations.

<u>Section 1.2--Authorization of Certain Actions</u>. The Authorized Representatives of the Department named in this Resolution are hereby authorized to take such actions on behalf of the Department as may be necessary to carry out the purposes of this Resolution, including the submission of any carryforward designation requests for such Reservations.

<u>Section 1.3--Authorized Representatives</u>. The following persons are hereby named as authorized representatives of the Department for purposes of executing, affixing the Department's seal to, and delivering the documents and instruments and taking the other actions referred to in this Article 1: the Chair or Vice Chair of the Board, the Executive Director of the Department, the Director of Bond Finance of the Department, the Director of Multifamily Bonds of the Department, the Manager

of Single Family Finance of the Department, and the Secretary or any Assistant Secretary to the Board. Such persons are referred to herein collectively as the "Authorized Representatives." Any one of the Authorized Representatives is authorized to act individually as set forth in this Resolution.

### ARTICLE II

### **GENERAL PROVISIONS**

Section 2.1--Notice of Meeting. This Resolution was considered and adopted at a meeting of the Board that was noticed, convened, and conducted in full compliance with the Texas Open Meetings Act, Chapter 551 of the Texas Government Code, and with Section 2306.032 of the Texas Government Code, regarding meetings of the Board.

<u>Section 2.2--Effective Date</u>. This Resolution shall be in full force and effect from and upon its adoption.

PASSED AND APPROVED this 10th day of November, 2022.

# 6c

# TO BE POSTED NOT LATER THAN THE THIRD DAY BEFORE THE DATE OF THE MEETING

## 6d

## BOARD ACTION REQUEST BOND FINANCE DIVISION NOVEMBER 10, 2022

Presentation, discussion, and possible action on Resolution No. 23-009 authorizing the filing of one or more applications for reservation with the Texas Bond Review Board with respect to qualified mortgage bonds, authorizing state debt application, and containing other provisions relating to the subject

### **RECOMMENDED ACTION**

Adopt the attached resolution.

### **BACKGROUND**

The Texas Bond Review Board administers the annual private activity bond authority, known as volume cap, for the State of Texas. In 2022, the State of Texas received over \$3 billion in volume cap for all private activity purposes, of which \$349 million was set-aside for the Department for single family activity. The Department may also receive volume cap through the application of unused authority from other statewide issuers, or through the assignment of volume cap from local housing finance corporations. Under certain circumstances, issuers can carry forward, for future use, volume cap received but not used by December 31 of that calendar year.

An allocation of private activity bond authority is required for the issuance of tax-exempt, single family mortgage revenue bonds and for the issuance of mortgage credit certificates (MCCs). To begin the issuance of tax exempt single family mortgage revenue bonds, the Department must submit an application to the Texas Bond Review Board to draw down volume cap. Staff is requesting authorization to submit one or more applications for a maximum reservation of \$205,200,000 of volume cap to be used for the issuance of Single Family Mortgage Revenue Bonds, 2022 Series B (the 2022B Bonds). Staff expects that 2022B Bonds will use bond authority that has been carried forward for this purpose.

Final approval of the issuance of the 2022B Bonds is being considered by the Board under item 6c.

### **RESOLUTION NO. 23-009**

RESOLUTION AUTHORIZING THE FILING OF ONE OR MORE APPLICATIONS FOR RESERVATION WITH THE TEXAS BOND REVIEW BOARD WITH RESPECT TO QUALIFIED MORTGAGE BONDS; AUTHORIZING STATE DEBT APPLICATION; AND CONTAINING OTHER PROVISIONS RELATING TO THE SUBJECT

WHEREAS, the Texas Department of Housing and Community Affairs (the "Department") has been duly created and organized pursuant to and in accordance with the provisions of Chapter 2306, Texas Government Code, as amended from time to time (the "Act"), for the purpose, among others, of providing a means of financing the costs of residential ownership, development and rehabilitation that will provide decent, safe, and affordable living environments for persons and families of low and very low income (as defined in the Act) and families of moderate income (as described in the Act and determined by the Governing Board of the Department (the "Board") from time to time) at prices they can afford; and

WHEREAS, the Act authorizes the Department: (a) to make, acquire and finance, and to enter into advance commitments to make, acquire and finance, mortgage loans and participating interests therein, secured by mortgages on residential housing in the State of Texas (the "State"); (b) to issue its bonds, for the purpose, among others, of obtaining funds to acquire or finance such mortgage loans, to establish necessary reserve funds and to pay administrative and other costs incurred in connection with the issuance of such bonds; and (c) to pledge all or any part of the revenues, receipts or resources of the Department, including the revenues and receipts to be received by the Department from such single family mortgage loans or participating interests, and to mortgage, pledge or grant security interests in such mortgages or participating interests, mortgage loans or other property of the Department, to secure the payment of the principal or redemption price of and interest on such bonds; and (d) to issue its revenue bonds for the purpose of refunding any bonds theretofore issued by the Department; and

WHEREAS, Section 103 and Section 143 of the Internal Revenue Code of 1986, as amended (the "Code"), provide that the interest on obligations issued by or on behalf of a state or a political subdivision thereof the proceeds of which are to be used to finance owner-occupied residences will be excludable from gross income of the owners thereof for federal income tax purposes if such issue meets certain requirements set forth in Section 143 of the Code; and

WHEREAS, Section 146(a) of the Code requires that certain "private activity bonds" (as defined in Section 141(a) of the Code) must come within the issuing authority's private activity bond limit for the applicable calendar year in order to be treated as obligations the interest on which is excludable from the gross income of the holders thereof for federal income tax purposes; and

WHEREAS, the private activity bond "State ceiling" (as defined in Section 146(d) of the Code) applicable to the State is subject to allocation, in the manner authorized by Section 146(e) of the Code, pursuant to Chapter 1372, Texas Government Code, as amended (the "Allocation Act"); and

WHEREAS, the Allocation Act requires the Department, in order to reserve a portion of the State ceiling for qualified mortgage bonds (the "Reservation") and satisfy the requirements of Section 146(a) of the Code, to file an application for reservation (the "Application for Reservation") with the Texas Bond Review Board (the "Bond Review Board"), stating the maximum amount of the bonds requiring an allocation, the purpose of the bonds and the section of the Code applicable to the bonds; and

WHEREAS, the Allocation Act and the rules promulgated thereunder by the Bond Review Board (the "Allocation Rules") require that the Application for Reservation be accompanied by a certified copy of the resolution of the issuer authorizing the filing of the Application for Reservation; and

WHEREAS, the Board has determined to authorize the filing of one or more Applications for Reservation in the maximum aggregate amount of \$205,200,000 with respect to qualified mortgage bonds; and

WHEREAS, the Board further desires to approve an application to the Bond Review Board for approval of state bonds;

NOW, THEREFORE, BE IT RESOLVED BY THE GOVERNING BOARD OF THE TEXAS DEPARTMENT OF HOUSING AND COMMUNITY AFFAIRS THAT:

# ARTICLE 1

### APPROVAL OF CERTAIN ACTIONS

- Section 1.1 <u>Applications for Reservation</u>. The Board hereby authorizes Bracewell LLP, as Bond Counsel to the Department, to file on its behalf with the Bond Review Board one or more Applications for Reservation in the maximum aggregate amount of \$205,200,000 with respect to qualified mortgage bonds, together with any other documents and opinions required by the Bond Review Board as a condition to the granting of one or more Reservations.
- Section 1.2 <u>State Debt Application</u>. The Board hereby authorizes and approves the submission of the application for approval of state bonds to the Bond Review Board on behalf of the Department in accordance with Chapter 1231, Texas Government Code.
- Section 1.3 <u>Authorization of Certain Actions</u>. The Authorized Representatives of the Department named in this Resolution are hereby authorized to take such actions on behalf of the Department as may be necessary to carry out the purposes of this Resolution, including the submission of any carryforward designation requests for such Reservations.
- Section 1.4 <u>Authorized Representatives</u>. The following persons are hereby named as authorized representatives of the Department for purposes of executing, attesting, affixing the Department's seal to, and delivering the documents and instruments and taking the other actions referred to in this Article 1: the Chair or Vice Chair of the Board, the Executive Director of the Department, the Director of Financial Administration of the Department, the Director of Bond Finance of the Department, the Director of Multifamily Bonds of the Department, the Manager of Single Family Finance of the Department, and the Secretary or any Assistant Secretary to the Board. Such persons are referred to herein collectively as the "Authorized"

Representatives." Any one of the Authorized Representatives is authorized to act individually as set forth in this Resolution.

# ARTICLE 2

# **GENERAL PROVISIONS**

Section 2.1 <u>Notice of Meeting</u>. This Resolution was considered and adopted at a meeting of the Board that was noticed, convened, and conducted in full compliance with the Texas Open Meetings Act, Chapter 551 of the Texas Government Code, and with Section 2306.032 of the Texas Government Code, regarding meetings of the Board.

Section 2.2 <u>Effective Date</u>. This Resolution shall be in full force and effect from and upon its adoption.

PASSED AND APPROVED this 10th day of November, 2022.

# 6e

# BOARD ACTION REQUEST BOND FINANCE DIVISION NOVEMBER 10, 2022

Presentation, discussion, and possible action regarding Resolution No. 23-010 authorizing request for Unencumbered State Ceiling and containing other provisions relating to the subject

# **RECOMMENDED ACTION**

Adopt attached resolution.

# **BACKGROUND**

Each year, state agencies or issuers created to act on behalf of the state with authority to issue tax exempt bonds may request that the Texas Bond Review Board ("BRB") assign as carryforward any volume cap that has not been reserved or designated as carryforward for other issuers and for which no application for carryforward is pending on the last business day of the year ("Unencumbered State Ceiling"). The Texas Department of Housing and Community Affairs has requested and received carryforward designations from the Unencumbered State Ceiling in calendar years 2010, 2011, 2013, 2014, 2015, 2016, and 2018. Staff is requesting authorization to request carryforward in an amount not to exceed \$200 million of unreserved 2022 volume cap, to the extent available, from the Unencumbered State Ceiling. All volume cap assigned pursuant to this request will be used for future issuance of single family mortgage revenue bonds (new origination and refunding) or for future Mortgage Credit Certificate programs. Carried forward volume cap must be used within three years.

At this time, staff is not seeking, nor is the Board granting, approval of any specific issue or progam.

### **RESOLUTION NO. 23-010**

# RESOLUTION AUTHORIZING REQUEST FOR UNENCUMBERED STATE CEILING; AND CONTAINING OTHER PROVISIONS RELATING TO THE SUBJECT

WHEREAS, the Texas Department of Housing and Community Affairs (the "Department") has been duly created and organized pursuant to and in accordance with the provisions of Chapter 2306, Texas Government Code, as amended from time to time (the "Act"), for the purpose of providing a means of financing the costs of residential ownership, development and rehabilitation that will provide decent, safe, and affordable living environments for persons and families of low and very low income and families of moderate income (as described in the Act as determined by the Governing Board of the Department (the "Board") from time to time) at prices they can afford; and

WHEREAS, Section 146(a) of the Internal Revenue Code of 1986, as amended (the "Code") requires that certain "private activity bonds" (as defined in Section 141(a) of the Code) must come within the issuing authority's private activity bond limit for the applicable calendar year in order to be treated as obligations the interest on which is excludable from the gross income of the holders thereof for federal income tax purposes; and

WHEREAS, the private activity bond "State ceiling" (as defined in Section 146(d) of the Code) applicable to the State is subject to allocation, in the manner authorized by Section 146(e) of the Code, pursuant to Chapter 1372, Texas Government Code, as amended (the "Allocation Act"); and

WHEREAS, the Allocation Act provides that on the last business day of the year the Texas Bond Review Board (the "Bond Review Board") may assign as carryforward to state agencies at their request any State ceiling that is not reserved or designated as carryforward and for which no application for carryforward is pending (referred to herein as "Unencumbered State Ceiling"); and

WHEREAS, the Governing Body desires to request that Unencumbered State Ceiling for the year 2022 be assigned to the Department as carryforward;

NOW, THEREFORE, BE IT RESOLVED BY THE GOVERNING BOARD OF THE TEXAS DEPARTMENT OF HOUSING AND COMMUNITY AFFAIRS THAT:

## ARTICLE I

# approval of documents and certain actions

<u>Section 1.1--Assignment of Unencumbered State Ceiling</u>. The Department is authorized to submit a request to the Bond Review Board for assignment as carryforward to the Department of all remaining Unencumbered State Ceiling for the year 2022 in an aggregate amount not to exceed \$200,000,000.

Section 1.2--Authorization of Certain Actions. The Authorized Representatives of the Department named in this Resolution are hereby authorized to take such actions on behalf of the Department as may be necessary to carry out the purposes of this Resolution.

Section 1.3--Authorized Representatives. The following persons are hereby named as authorized representatives of the Department for purposes of executing, attesting, affixing the Department's seal to, and delivering the documents and instruments and taking the other actions referred to in this Article 1: the Chair or Vice Chair of the Board, the Executive Director of the Department, the Director of Financial Administration of the Department, the Director of Bond Finance of the Department, the Director of Multifamily Bonds of the Department, the Manager of Single Family Finance of the Department, and the Secretary or Assistant Secretary to the Board. Such persons are referred to herein collectively as the "Authorized Representatives." Any one of the Authorized Representatives is authorized to act individually as set forth in this Resolution.

### ARTICLE II

# certain findings and determinations

<u>Section 2.1--Purposes of Resolution</u>. The Board has expressly determined and hereby confirms that the Department's receipt of Unencumbered State Ceiling will accomplish a valid public purpose of the Department by providing for the housing needs of persons and families of low, very low and extremely low income and families of moderate income in the State.

### ARTICLE III

# general provisions

Section 3.1--Notice of Meeting. This Resolution was considered and adopted at a meeting of the Governing Board that was noticed, convened, and conducted in full compliance with the Texas Open Meetings Act, Chapter 551 of the Texas Government Code, and with Section 2306.032 of the Texas Government Code, regarding meetings of the Governing Board.

<u>Section 3.2--Effective Date</u>. This Resolution shall be in full force and effect from and upon its adoption.

PASSED AND APPROVED this 10th day of November, 2022.

# 7a

# TO BE POSTED NOT LATER THAN THE THIRD DAY BEFORE THE DATE OF THE MEETING

# 7b

# TO BE POSTED NOT LATER THAN THE THIRD DAY BEFORE THE DATE OF THE MEETING

# **BOARD ACTION REQUEST**

## **MULTIFAMILY FINANCE DIVISION**

# **NOVEMBER 10, 2022**

Presentation, discussion, and possible action on the timely appeal of termination of HTC application 22106, Mariposa Apartment Homes at Plano Parkway, and waiver of 10 TAC §11.901(6) under the Department's Multifamily Program Rules

# **RECOMMENDED ACTION**

WHEREAS, the appeal relates to Competitive Housing Tax Credit (HTC) Application Mariposa Apartment Homes at Plano Parkway, which was submitted to the Department by the Full Application Delivery Date;

**WHEREAS,** the Department recommended the Application for an award of Housing Tax Credits on July 28, 2022;

**WHEREAS,** following that award, the Department issued a Commitment Notice to the Applicant on August 25, 2022, and timely received documentation submitted in response to the Commitment Notice for the Application on September 26, 2022;

WHEREAS, staff reviewed documentation submitted in response to the Commitment Notice and determined that the materials related to zoning do not satisfy the conditions of the Commitment Notice, which required that evidence of final approval of any zoning that is required be submitted no later than September 26, 2022, and subsequently terminated the Application subject to the Applicant's ability to appeal;

WHEREAS, the Applicant timely filed an appeal and simultaneously requested a waiver of 10 TAC §11.901(6), related to the Commitment Notice Fee, should the appeal be denied; and

WHEREAS, the Executive Director denied the appeal;

NOW, therefore, it is hereby

**RESOLVED,** that the appeal for Mariposa Apartment Homes at Plano Parkway (22106) is hereby denied; and

**FURTHER RESOLVED,** the waiver of 10 TAC §11.901(6), related to the Housing Tax Credit Commitment Fee is hereby granted.

# **BACKGROUND**

Mariposa Apartment Homes at Plano Parkway is a 2022 competitive 9% Housing Tax Credit Application that was submitted to compete within the Urban 3 subregion, and requested \$2,000,000 in annual Housing Tax Credits to construct 200 units, including 125 affordable units, serving the elderly population in Plano, Texas.

The Department recommended the Application for an award of Housing Tax Credits on July 28, 2022, and subsequently issued a Commitment Notice to the Applicant on August 25, 2022. The Department timely received documentation submitted in response to the Commitment Notice for the Application on September 26, 2022. Staff reviewed that documentation and determined that the materials related to zoning did not satisfy the conditions of the Commitment Notice, which required that evidence of final approval of any zoning must be submitted no later than September 26, 2022. The City of Plano Zoning Ordinance requires that the Developer obtain a Specific Use Permit in order to construct an independent living facility at the Development Site, and the request for this permit was unanimously denied by the Plano Planning and Zoning Commission on June 20, 2022. Accordingly, staff terminated the Application on October 10, 2022.

The Applicant timely appealed the termination notice on October 17, 2022, stating that, while the Development Site does not have a Specific Use Permit, the Application did not propose a change in zoning or need a change in zoning for the Development Site, and asserts that a Specific Use Permit is not a change in zoning, and therefore the approval of the Specific Use Permit is not required to meet the conditions of the Commitment Notice.

Contrary to the assertion that a Specific Use Permit should not be considered a change in zoning, the current Plano Zoning Ordinance, section 6.100.2, defines Specific Use Permits as follows:

The purpose and intent of a specific use permit is to authorize and regulate a use not normally permitted in a district which could be of benefit in a particular case to the general welfare, provided adequate development standards and safeguards are established for such use during the review of a specific use permit application.

From this definition, the City of Plano's zoning ordinance considers the proposed development "not normally permitted" within the zoned district unless the specific use permit was approved. The City of Plano's website further describes Specific Use Permits: "A specific use permit (SUP) is also a specialized form of zoning. An SUP allows a use that may be appropriate in some locations in a given district but not all. SUPs are used for day care centers, private club permits, arcades, and several other uses."

Because the appeal does not establish that, per 10 TAC §11.906(c)(4), documentation evidencing "final zoning that was proposed or needed to be changed pursuant to the Development plan" was timely submitted by the Commitment deadline, and because the lack of a City of Plano Specific Use Permit appears to leave the Development with no ability to progress towards placement in service and, per 10 TAC §11.906, the Commitment has expired, the appeal was denied by the Executive Director. Subsequently, staff recommends the Board deny the appeal.

The appeal also requests that, if the Application remain terminated, the full Housing Tax Credit Commitment Fee of \$80,000 be refunded by the Department. The Housing Tax Credit Commitment Fee is described in 10 TAC §11.901(6), which states, "If the Development Owner has paid the fee and returns the credits by November 1 of the current Application Round, then a refund of 50% of the Commitment Fee may be issued upon request." In the event that the Board denies the appeal related to the Commitment Notice and upholds the termination of the Application, staff recommends the Board approve the waiver of 10 TAC §11.901(6) to allow the Department to fully refund the Housing Tax Credit Commitment Fee.



# TEXAS DEPARTMENT OF HOUSING AND COMMUNITY AFFAIRS

www.tdhca.state.tx.us

BOARD MEMBERS

Leo Vasquez, Chair Kenny Marchant, Vice Chair Brandon Batch, Member Anna Maria Farías, Member Ajay Thomas, Member

October 31, 2022

Writer's direct dial: (512) 475-3296 Email: bobby.wilkinson@tdhca.state.tx.us

Mr. Stuart Shaw Chief Executive Officer **Bonner Carrington** 901 S. MoPac Express South, Building V Suite 100 Austin, Texas 78746

> APPEAL TO EXECUTIVE DIRECTOR FOR 2022 9% HOUSING TAX CREDIT APPLICATION RE: #22106 Mariposa Apartment Homes at Plano Parkway (the Development)

Mr. Shaw:

Greg Abbott

**GOVERNOR** 

The Texas Department of Housing and Community Affairs (the Department) recommended the Application named above for an award of Housing Tax Credits on July 28, 2022. The Application was submitted to compete within the Urban 3 subregion and requested \$2,000,000 in Housing Tax Credits to construct 200 units, including 125 affordable units, serving the elderly population in Plano, Texas.

Following that award, the Department issued a Commitment Notice to the Applicant on August 25, 2022, and timely received documentation submitted in response to the Commitment Notice for the Application on September 26, 2022. The Department reviewed the documentation and determined that the materials related to zoning do not satisfy the conditions of the Commitment Notice, which required that evidence of final approval of any zoning that is required be submitted no later than September 26, 2022, and terminated the Application on October 10, 2022.

The Applicant timely appealed the termination notice on October 17, 2022, stating that, while the Development Site does not have a Specific Use Permit, the Application did not propose a change in zoning nor need a change in zoning for the Development Site.

The portion of the City of Plano Zoning Ordinance submitted with the Commitment Notice specifies that an Independent Living Facility requires a Specific Use Permit in order to be a permitted use of the Development Site. Contrary to the assertion that a Specific Use Permit should not be considered a change in zoning, the current Plano Zoning Ordinance, section 6.100.2, defines Specific Use Permits as follows:



Mariposa Apartment Homes at Plano Parkway October 31, 2022 Page 2

.2 The purpose and intent of a specific use permit is to authorize and regulate a use not normally permitted in a district which could be of benefit in a particular case to the general welfare, provided adequate development standards and safeguards are established for such use during the review of a specific use permit application.

Thus, it appears from this definition, that the City of Plano considers the proposed development "not normally permitted" within the zoned district unless the specific use permit was approved. To this point, the City of Plano's website (at <a href="https://www.plano.gov/1019/Zoning-Process">https://www.plano.gov/1019/Zoning-Process</a>)describes its Special Use Permit is "a specialized form of zoning":

# Specific Use Permits (SUP)

A specific use permit (SUP) is also a specialized form of zoning. An SUP allows a use that may be appropriate in some locations in a given district but not all. SUPs are used for day care centers, private club permits, arcades, and several other uses.

Public records show that, on June 20, 2022, the City of Plano Planning and Zoning Commission voted unanimously to deny the issuance of the required Specific Use Permit. I have reviewed the information contained within the appeal and find that, due to the lack of a Specific Use Permit from the City of Plano, the conditions of the Commitment Notice were not met, the lack of a Specific Use Permit appears to leave the Development with no ability to progress towards placement in service, and, per 10 TAC §11.906, the Commitment has expired. Accordingly, your appeal is denied and will be presented to the Department's Governing Board at its meeting of November 10, 2022, as an appeal of this determination that, per 10 TAC §11.906(c)(4), documentation evidencing final zoning that was proposed or needed to be changed pursuant to the Development plan was not timely submitted by the Commitment deadline.

Your appeal requests that, should the Application remain terminated, the full Commitment Fee of \$80,000 be refunded. Should the Board deny your appeal, staff will present this request at the same meeting.

If you have any questions or concerns, please contact me at 512-475-3296 or by email at <a href="mailto:bobby.wilkinson@tdhca.state.tx.us">bobby.wilkinson@tdhca.state.tx.us</a>.

Sincerely,

Bobby Wilkinson Executive Director

RDWil I

Texas Department of Housing and Community Affairs 221 East 11th Street Austin, Texas 78701

Termination Response #22106

Mr. Wilkinson,

This is an appeal to the termination notice received on October 10<sup>th</sup> 2022. This appeal is on the grounds that the termination is not based on any conditions in the underwriting report and in our original application we did not propose a change in zoning nor do we need a change in zoning.

The various zoning codes utilized by the municipalities and counties throughout the state have many unique features and requirements. The proposed development site needs a Specific Use Permit, but not a change in zoning. If a zoning change were required that would be a condition in the underwriting report. This is a wrinkle in the rules that, while somewhat bothersome, should not be changed. There are other examples of zoning approvals that are not zoning changes including but not limited to site plan approval and variances. These approvals would have to be treated the same as the SUP and that is problematic because many of these processes are going to be necessary for many applications and it would be difficult to analyze every zoning code to make these distinctions.

If this appeal is denied we request that our commitment fee be fully refunded because this is a condition that was not on our underwriting report but was utilized to terminate our application. Had this been a condition on our underwriting report we would have been able to better analyze whether to move forward with this application.

Thank you,

Zachary Krochtengel Applicant's Representative



# **TEXAS DEPARTMENT OF HOUSING AND COMMUNITY AFFAIRS**

www.tdhca.state.tx.us

BOARD MEMBERS

Leo Vasquez, *Chair*Kenny Marchant, *Vice Chair*Brandon Batch, Member
Anna Maria Farías, Member
Ajay Thomas, Member

October 10, 2022

Writer's direct dial: (512) 475-1676 Email: cody.campbell@tdhca.state.tx.us

Mr. Stuart Shaw
Chief Executive Officer
Bonner Carrington
901 MoPac Expressway South, Building V Suite 100
Austin, Texas 78746

RE: Termination of 9% Housing Tax Credit Application

#22106 Mariposa Apartment Homes at Plano Parkway (The Development)

Mr. Shaw:

Greg Abbott GOVERNOR

The Texas Department of Housing and Community Affairs (Department) received documentation submitted with the Commitment Notice for the Application named above on September 26, 2022. The Department has reviewed the documentation and has determined that the materials related to zoning do not satisfy the conditions of the Commitment Notice, which required that evidence of final approval of any zoning that is required be submitted no later than September 26, 2022.

The City of Plano Zoning Ordinance submitted with the Commitment Notice specifies that an Independent Living Facility requires a Special Use Permit in order to be a permitted use of the Development Site. Public records show that, on June 20, 2022, the City of Plano Planning and Zoning Commission voted unanimously to deny the issuance of such permit, which appears to leave the Development with no ability to progress towards placement in service. Regrettably, this Application is terminated, subject to your ability to appeal this decision as described below.

An appeal process exists for the Housing Tax Credit Program. The restrictions and requirements related to the filing of an appeal can be found in 10 TAC §11.902 of the 2022 Qualified Allocation Plan. Should you choose to appeal this decision to the Executive Director, you must file your appeal, in writing, with the Department not later than seven calendar days after the date of this letter. If you are not satisfied with the decision of the Executive Director or if the Executive Director does not respond, you may file a further appeal with the Board of Directors of the Texas Department of Housing and Community



Termination of #22106 Mariposa Apartment Homes at Plano Parkway October 10, 2022 Page 2

Affairs. Please review §11.902 of the 2022 Qualified Allocation Plan for full instructions on the appeals process.

A Commitment Fee in the amount of \$80,000 has been paid by the Owner related to this allocation of credits. 10 TAC §11.901(6) allows for a refund of 50% of the Commitment Fee should the credits be returned by November 1<sup>st</sup>. In consideration of the circumstances of this termination, should you choose to request a waiver of this rule to allow the full Commitment Fee to be refunded, staff will recommend approval of this waiver to the Governing Board at the earliest available meeting.

If you have any questions or concerns, please contact me at 512-475-1676 or by email at cody.campbell@tdhca.state.tx.us.

Sincerely,

Cody Campbell
Director of Multifamily Programs

The property owner

# The Zoning Process

When a property owner submits a rezoning request to the city, several actions are taken:

- 1. The applicant places a sign on the property advertising the requested zoning change.
- 2. The request is reviewed and discussed with the applicant as to its conformance with the Comprehensive Plan, Thoroughfare Plan, Park Plan and other adopted guidelines of the city. Staff then formulates a recommendation to the Planning and Zoning Commission for approval or denial based on this review.
- 3. Written notices of the public hearing before the Planning and Zoning Commission, which include a response letter that can be sent back registering support or opposition, are sent to:
  - all property owners within 200 feet of the area to be rezoned, as required by state law;
  - all property owners within 500 feet of the area to be rezoned, as required by city ordinance;
     and
  - all known homeowner associations within 1,500 feet of the area to be rezoned.
  - The zoning request is also posted on the <u>Active Zoning Petitions</u> page and on the online <u>zoning case response map</u> for anyone to respond.
- 4. The Planning and Zoning Commission holds a public hearing at their regular meeting where anyone can speak for or against the case. The Commission may recommend approval, denial, or to table a zoning request. If the Commission recommends approval, the case is automatically scheduled for a public hearing before the City Council. If the Commission denies a request, the applicant has 30 days to appeal this decision to the City Council.
- 5. Notice of the public hearing before the City Council is published in the newspaper at least 15 days in advance of the hearing. Written notice is not mailed again to individual property owners. The City Council will hold the public hearing, and may approve, deny, or table the applicant's request.

# **Special Types of Zoning**

# Planned Development (PD)

A planned development (PD) district is most often used when an applicant's proposal does not fit neatly into the existing Zoning Ordinance. The creation of a planned development district results in special restrictions or allowances that are only applicable within that particular planned development.

# Specific Use Permits (SUP)

A specific use permit (SUP) is also a specialized form of zoning. An SUP allows a use that may be appropriate in some locations in a given district but not all. SUPs are used for day care centers, private club permits, arcades, and several other uses.

# Heritage Resource (H)

**Disclaimer** - Uses listed by zoning district are provided as a convenience but should not be relied upon as the most current and accurate source of information. Please contact the City of Plano Planning Department to verify a specific use.

# **RC - Regional Commercial Permitted Uses**

Accessory and Incidental Uses	
Accessory Building or Use	P, 8
Caretaker's/Guard's Residence	P
Construction Yard (Temporary)	9, 35
Field Office	9, 35

Commercial, Manufacturing, and Industrial Uses	
Concrete/Asphalt Batching Plant (Temporary)	36
Manufacturing (Light-intensity)	P

Educational, Institutional, Public, and Special Uses	
Accessory Housing Shelter (Temporary)	P, 45
Assembly Hall	P
Assisted Living Facility	S, 52
Cemetery/Mausoleum	S
College/University	P, 5
Community Center	P
Continuing Care Facility	S, 52
Farm, Ranch, Garden, or Orchard	P
Fire Station/Public Safety Building	P
Fraternal Organization, Lodge, or Civic Club	P
Golf Course/Country Club	S
Helistop	S, 4
Hospital	P, 5
Independent Living Facility	S, 52
Long-term Care Facility	S, 52

City of Plano, Texas Page 1 of 4

**P** = Permitted Use; **S** = Specific Use Permit Required; **R** = Refer to Residential Adjacency Standards; **4** = See Sec. 15.600; **5** = See Sec. 13.300.2; **8** = See Sec. 13.900; **9** = For construction yard, field offices, and other temporary buildings, see Sec. 15.300; **27** = Allowed by specific use permit only for single-unit trucks with enclosed beds; maximum 2 axles; **36** = Concrete Plant: Issuance of temporary permit by City Engineer and removal as directed; Asphalt Plant: Issuance of temporary permit by resolution of City Council; **45** = Permitted only as an accessory use to a religious facility. See definition of Temporary Accessory Housing Shelter in Section 8.200; **52** = See Sec. 15.900.

Educational, Institutional, Public, and Special Uses	
Open Storage	24
Park/Playground	P, 52
Post Office (Government and Private)	P
Private Recreation Facility	P
Religious Facility	P, 5
School (Private)	P, 5, 52
School (Public or Parochial)	P, 5
Trade Schools	P

Office and Professional Uses	
Medical Office	P
Office (Professional/General Administrative)	P
Research and Development Center	P

Primary Residential	
Mid-Rise Residential	S, 52

Retail Uses	
Building Material Sales	S
Compact Construction & Transportation Equipment Sales & Service	S
Convenience Store	R, 33
Farmers Market	P
Food/Grocery Store	P
Furniture, Home Furnishings, and Equipment Store	P
Garden Center	R
Hardware Store	P
Retail Store	P
Shopping Center	P
Superstore	P

City of Plano, Texas Page 2 of 4

**P** = Permitted Use; **S** = Specific Use Permit Required; **5** = See Sec. 13.300.2; **24** = Permitted as an accessory use to a primary use on the same lot. See Article 19. (ZC2017-014 & ZC06-17; Ord. No. 2017-7-9 & Ord. No. 2006-9-33); **33** = Fuel dispensing and/or car washing facilities associated with this use may be prohibited when in proximity to residential districts. See Residential Adjacency Standards of Article 21; **52** = See Sec. 15.900.

Service Uses	
Arcade	S, 12
Artisan's Workshop	P
Artist, Musician, Photographer, Radio, and/or TV Studio	P
Bank, Savings and Loan, or Credit Union	P
Body Piercing	37
Business Service	P
Commercial Amusement (Indoor)	P
Commercial Amusement (Outdoor)	S
Commercial Pet Sitting/Kennel (Indoor Pens)	P
Dance, Gymnastics, and/or Martial Arts Studio	P
Data Center	S
Day Care Center	P, 13, 52
Day Care Center (Accessory)	P, 52
Food Truck Park	S, R
Health/Fitness Center	P
Licensed Massage Therapy	P
Mortuary/Funeral Parlor	P
Motel/Hotel	20
Personal Service Shop	P
Print Shop (Minor)	P
Private Club	S, 19
Restaurant (Drive-in)	P, R
Restaurant/Cafeteria	P

City of Plano, Texas Page 3 of 4

**P** = Permitted Use; **S** = Specific Use Permit Required; **R** = Refer to Residential Adjacency Standards; **12** = See Sec. 15.1000; **13** = See Article 8 and Secs. 15.400, 16.700 and 16.1400; **19** = See Sec. 15.1000; **20** = Permitted when the building is a minimum of 200 feet from the nearest residential district boundary; **33** = Fuel dispensing and/or car washing facilities associated with this use may be prohibited when in proximity to residential districts. See Residential Adjacency Standards of Article 21; **37** - Permitted as an accessory use to a personal service shop and allowed in districts where that use is permitted; allowed by specific use permit as a primary use in the R, CC, LC, LI-1, and LI-2 districts. See Section 15.1500; **52** = See Sec. 15.900.

Service Uses	
Small Engine Repair Shop	R
Tattooing and Permanent Cosmetics	37
Theater (Neighborhood)	P
Theater (Regional)	S
Veterinary Clinic	P
Winery	S

Transportation, Utility, and Communications Uses	
Antenna	34
Antenna Support Structure (Commercial and Amateur)	34
Electrical Substation	S
Private Utility (other than listed)	S
Transit Center/Station	S
Transportation and Utility Structures/Facility	P
Utility Distribution/Transmission Line	P

Wholesale Uses	
Office ( Showroom/Warehouse)	P

Vehicle and Related Uses	
Car Wash	R, 33
Truck/Bus Leasing	27
Vehicle Dealer (New)	S, R
Vehicle Leasing/Renting	S, R
Vehicle Parking Lot/Garage (Commercial)	P
Vehicle Parts Sales (Inside)	P
Vehicle Repair (Minor/Fueling Station)	R, 33

City of Plano, Texas Page 4 of 4

**P** = Permitted Use; **S** = Specific Use Permit Required; **R** = Refer to Residential Adjacency Standards; **20** = Permitted when the building is a minimum of 200 feet from the nearest residential district boundary; **33** = Fuel dispensing and/or car washing facilities associated with this use may be prohibited when in proximity to residential districts. See Residential Adjacency Standards of Article **21**; **34** = See Section **15.200**; **35** = Subject to temporary permit and removal at completion of project; **37** = Permitted as an accessory use to a personal service shop and allowed in districts where that use is permitted; allowed by specific use permit as a primary use in the R, CC, LC, LI-1, and LI-2 districts. See Section **15.1500**